

**Engineers, Planners & Landscape Architects** 

#### **Engineering**

Land/Site Development

Municipal Infrastructure

Environmental/ Water Resources

Traffic/

Transportation

Recreational

#### **Planning**

Land/Site Development

**Planning Application** Management

Municipal Planning

Urban Design

**Expert Witness** (LPAT)

Wireless Industry

#### Landscape **Architecture**

Streetscapes & **Public Amenities** 

Open Space, Parks &

Recreation

Community & Residential

Commercial &

Institutional

Environmental Restoration

## 254 Argyle Avenue

Servicing and Stormwater Management Report

## 254 Argyle Avenue City of Ottawa

## **Servicing and Stormwater Management Report**

## Prepared By:

#### **NOVATECH**

Suite 200, 240 Michael Cowpland Drive Ottawa, Ontario K2M 1P6

Issued: May 17, 2024
Revised: September 06, 2024
Revised: December 13, 2024

Novatech File: 123062 Ref: R-2024-031



December 13, 2024

City of Ottawa Planning, Infrastructure and Economic Development Department Planning and Infrastructure Approvals Branch 110 Laurier Avenue West, 4<sup>th</sup> Floor Ottawa ON, K1P 1J1

Attention: Eric Forhan, Planner, Development Review

Reference: 254 Argyle Avenue

**Servicing and Stormwater Management Report** 

Our File No.: 123062

Please find enclosed the 'Servicing and Stormwater Management Report' for the above-noted development located in the City of Ottawa. This report is being submitted in support of the site plan application for the proposed development.

Should you have any questions or require additional information, please contact the undersigned.

Yours truly,

**NOVATECH** 

Greg MacDonald, P. Eng.

Director, Land Development and Public Sector Infrastructure

## **Table of Contents**

1.0	INTRODUCTION	1
1.1	Existing Conditions	1
1.2	Proposed Development	1
2.0	SITE CONDITIONS	1
3.0	WATER SERVICING	3
3.1	Watermain Design Parameters	3
3.2	Fire Demand	4
3.3	Water Demand	4
4.0	SANITARY SERVICING	5
5.0	STORM SERVICING	6
6.0	STORM DRAINAGE AND STORMWATER MANAGEMENT	7
6.1	Design Criteria	7
6.2	Foundation Flows	8
6.3	Quantity Control	8
6.4	Major Overland Flow Route	11
6.5	Cistern Operation and Maintenance	11
7.0	EROSION AND SEDIMENT CONTROL	11
8.0	CONCLUSIONS AND RECOMMENDATIONS	12
9.0	CLOSURE	13
Appe	ndices Appendix A Legal Plan	14
	Appendix B Pre - Consultation Meeting Minutes, and City Correspondence	
	Appendix C Water Servicing	
	Appendix D Sanitary Servicing	17
	Appendix E Storm Servicing	18
Table		_
Table	3.1: Watermain Design Parameters and Criteria	تک ک
	3.3: Maximum Flow to be considered from a given hydrant	
	3.4: Water Boundary Conditions and Hydraulic Analysis Summary	
Table	4.1: Sanitary Sewer Design Parameters	<del>6</del>
Table Table	4.1: Sanitary Sewer Design Parameters5.1: Storm Sewer Design Parameters	6 7
Table Table Table	4.1: Sanitary Sewer Design Parameters	6 7 10

## **Figures**

Figure 1 Key Plan

Figure 2 Existing Conditions Figure 3 Proposed Site Plan

Novatech Page ii

#### 1.0 INTRODUCTION

Novatech has been retained to prepare a Servicing and Stormwater Management Report for the proposed site plan located at 254 Argyle Avenue within the City of Ottawa. The site is denoted as Lot 16 (South Argyle Avenue) on Registered Plan 30, a copy of the Legal Plan is included in **Appendix A** for reference. **Figure 1** Key Plan shows the site location.

#### 1.1 Existing Conditions

The subject site is approximately 0.09 hectares (ha.) and presently contains the Holy Korean Martyrs Parish. The existing brick church has been noted as a site of historical significance by the City of Ottawa. Presently the site contains the existing building with an approximate footprint of 331m², a small gravel parking area along the Argle Avenue frontage, with the remainer of the site composed of grassed, asphalt, concrete and unit pavers. The site is primarily flat and drainage splits near the middle of the lot directing flows to the north and south property lines. **Figure 2** shows the existing site conditions.

#### 1.2 Proposed Development

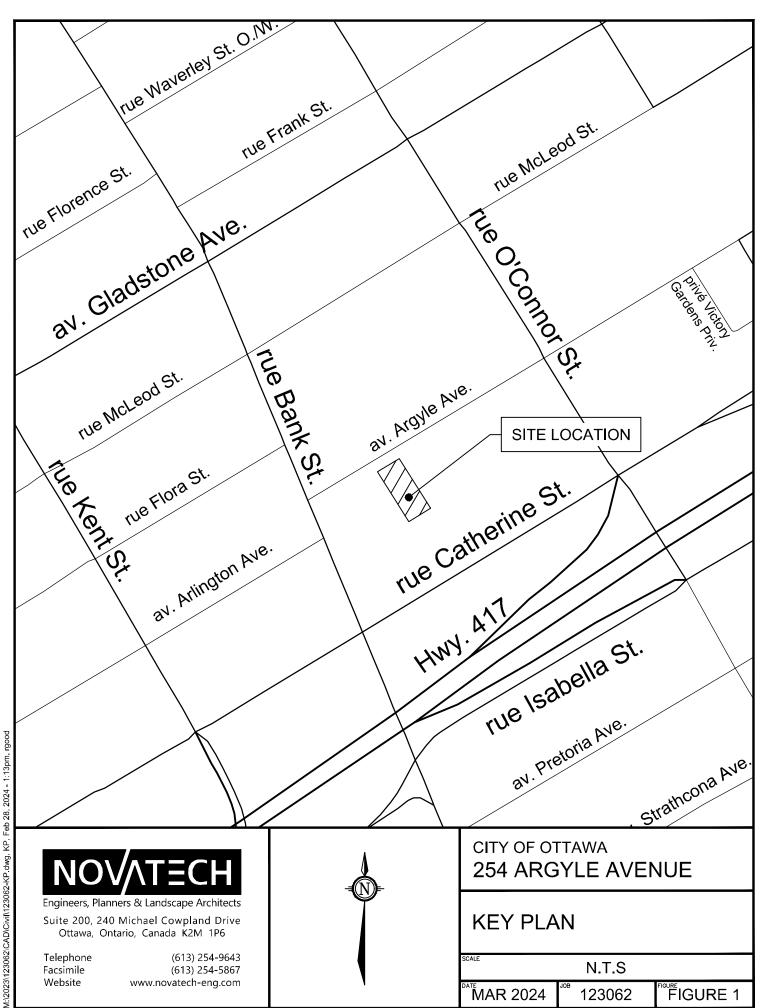
It is proposed to develop the site with a nine (9) storey apartment building with two (2) levels of underground parking. As the existing church on the property is of historical significance the existing building is to be incorporated into the ground level of the proposed structure as a wine bar, which will be open to the public. The proposed building will have a ground floor footprint of 556.9m², a total of 84 residential units, a gym, bike workshop, and a pet wash station. Vehicular and pedestrian access to the site will be provided from Argle Street. **Figure 3** shows the concept plan for the proposed development. Correspondence from the City pre-consultation meeting for the proposed development is also included in **Appendix B** for reference.

#### 2.0 SITE CONDITIONS

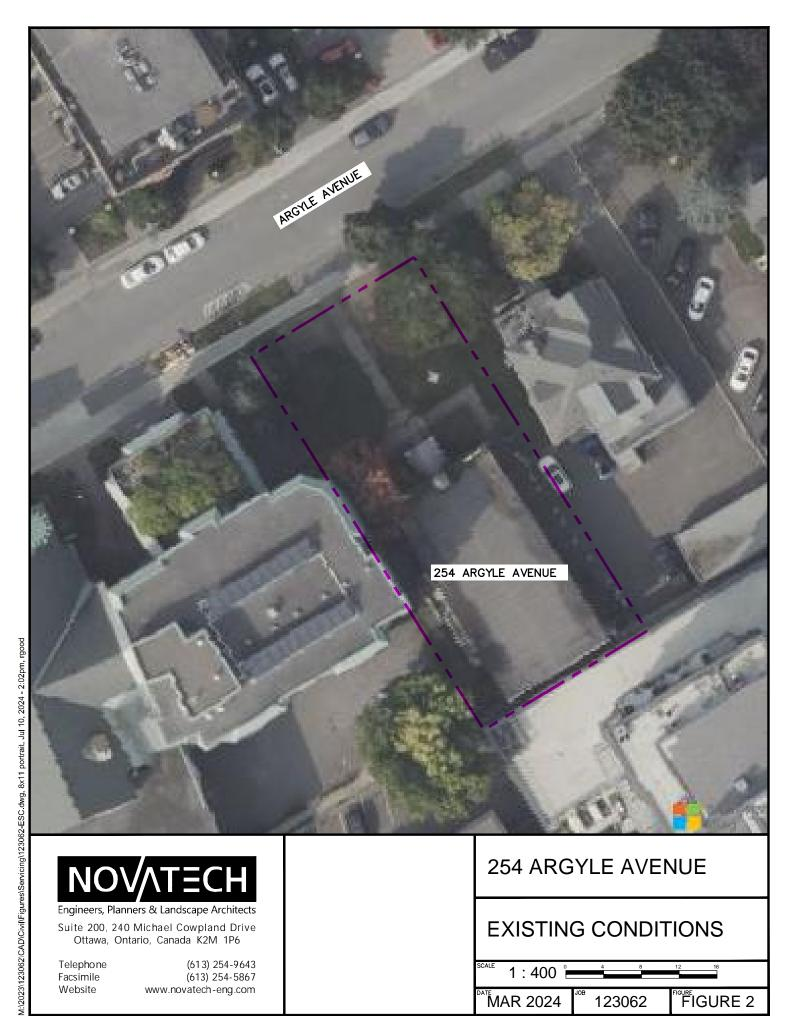
As noted above the existing building on the site is considered historically significant and as such the façade of the building shall be maintained. As a result, the existing building is proposed to be incorporated into the proposed structure.

A Phase 1 Environmental Site Assessment was competed for the subject site and a report prepared entitled 'Phase 1- Environmental Site Assessment, 254 Argyle Avenue, Ottawa, Ontario' prepared by Paterson Group Inc. dated July 31,2024 (PE6429-1R). The Following is a summary of findings of the report:

- The Phase I Property first developed for institutional use with the exiting church building circa 1930, and has not changed since that time. No potentially contaminating activities were identified with respect to the historical use of the Phase I Property.
- No potentially contaminating activities were identified with respect to the current use of the Phase I Property.
- Paterson Group assessed the Hazardous Building Material assessment and identified asbestos containing drywall joint compound in the basement bathroom and lead based



SHT8X11.DWG - 216mmx279mm





Engineers, Planners & Landscape Architects Suite 200, 240 Michael Cowpland Drive Ottawa, Ontario, Canada K2M 1P6

Telephone Facsimile Website

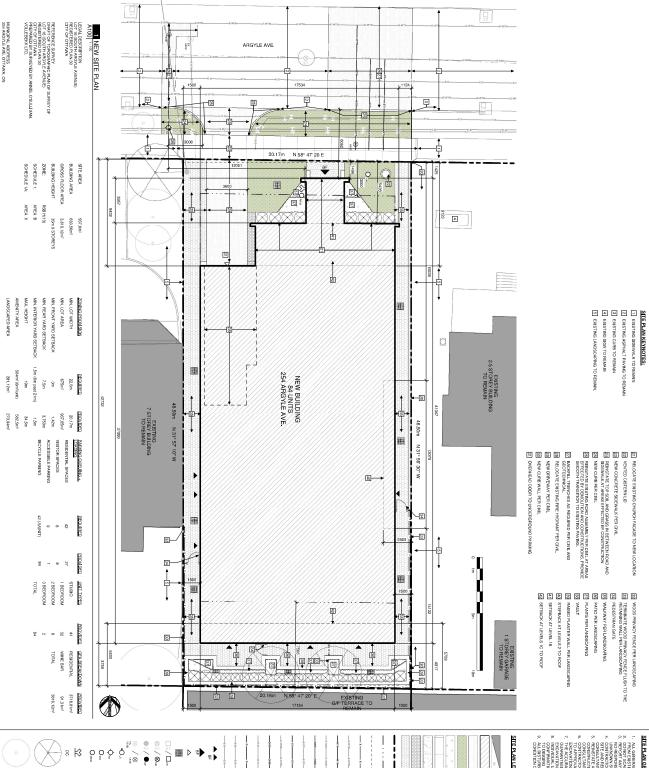
(613) 254-9643 (613) 254-5867 www.novatech-eng.com 254 ARGYLE AVENUE

**EXISTING CONDITIONS** 

1:400 MAR 2024 123062 Figure 2

SHT8X11.DWG - 216mmx279mm

#### FIGURE 3 - SITEPLAN



# SITE PLAN GENERAL NOTES:

**CSV** ARCHITECTS

- 1. ALL GREENA, SITE REFERANTENANG CONDITIONS COMMEND
  2. PROJECTION FOR SAME SUPPORT
  3. PROJECTION FOR SAME SUPPORT
  3. PROPORT ANY INSURED SENSOR TO COMMENCING WORK
  4. DESIGNED SENSOR SENSOR TO CONSIGNATION FOR
  4. COMMENCING THE REPORT ANY THE CONSIGNATION FOR
  5. COMMENCING THE REPORT ANY THE CONSIGNATION OF THE SENSOR SENSOR OF THE SENSOR OF THE SENSOR SEN

, zz bisnopsgate i, England EC2N 4BQ oice.design

STRUCTURAL ENGINEER
GCOODEVE STRUCTURAL INC.
Suite 18, 77 Aufiga Drive
Ottawa, Ontario, Canada KZE 727
(613) 228-4558
www.goodevestructural.ca

MECHANICAL ELECTRICAL ENGINEER
QUASAIT CONSULTING GROUP
Sales 400. 190 Instella Storet
Onser 400. 190 Instella Storet
(810) 519 68544
WWW.quasancq.com

NEW	NEW NEW	NEW	NEW	NEW	EXIST	
NEW CONCRETE SIDEWALK	NEW PLANTING BEDS / PLANTS PER LANDSCAPING	NEW GRASS	NEW ASPHALT PAVING	NEW BUILDING	EXISTING BUILDING & SITE ELEMENTS	

NOVATECH VOVATECH

ingineers, Planners & Landscape Architects
use 200, 240 Michael Coxylland Drive
1awa, Ontario, Ganada K2M 1P6
9) 224-9643
w.noustoch---w.roustoch----

ARCHITECTS

ARCHITECTS

ARCHITECTS

LUCROS

LU

EXTENT OF PARKING BELOW GRADE SET BACK LINE PROPERTY LINE NEW PAVER PER LANDSCAPING NEW RIVER STONE PER LANDSCAPING

LANDSCAPE ARCHITECT
MOVATECH
MOVATECH
Engineers, Planners & Landscape Archiceds
Suite 200, 240 Nothael Covigland Drive
Suite 200, 240 Nothael Covigland Prior
(618) 254-9643 (Calauda VAM 176



NEW WATER MAIN PER CIVIL

EXISTING STORM SEWAGE TO REMAIN NEW SANITARY SEWAGE PER CIVIL EXISTING SANITARY SEWAGE TO REMAIN EXISTING WATER MAIN TO REMAIN NEW FENCE PER LANDSCAPE







AND THE STATE OF THE CONTROL OF THE

EXISTING ELECTRICAL OVERHEAD SERVICE TO REMAIN NEW STORM SEWAGE PER CIVIL



ITAWA NTARIO, CANADA	URBAN DEVELOPMENTS	NO A
	ENTS	r

MAINTENANCE HOLE: EXISTING TO REMAIN / NEW PER CIVIL UTILITY POLE: EXISTING TO REMAIN / NEW PER CIVIL

VALVE AND VALVE BOX : EXISTING TO REMAIN / NEW PER CIVIL

99

CATCH BASIN: EXISTING TO REMAIN / NEW PER CIVIL NEW AREA DRAIN PER CIVIL VEHICLE ACCESS MAIN ENTRANCE ENTRANCE/ BARRIER-FREE ENTRANCE

XISTING ROGER LINE TO REMAIN

NEW GAS LINE PER CIVIL

EXISTING BELL LINE TO REMAIN EXISTING GAS LINE TO REMAIN NEW ELECTRICAL OVERHEAD SERVICE PER

LIGHT STANDARD

254 Argyle Avenue, Ottawa, Ontario

254 ARGYLE

SITE PLAN	TITLE

DRAWN:	EF / K
APPROVED:	DH
CALE	As indicated
DATE PRINTED:	10/25/2024 11:51:53 AM
ğ	DRAWING NO.

NEW TREE PER LANDSCAPING

NEW SIAMESE CONNECTION

NEW REMOTE WATER METER PER CIVIL NEW WATER METER PER CIVIL NEW FIRE HYDRANT PER CIVIL

NEW DROPPED CURB

A100

 $\boxtimes$ 

SHRUB: EXISTING TO REMAIN / NEW PER LANDSCAPING EXISTING TREE TO REMAIN paints on the surfaces throughout the building. If these materials need to be removed or disturbed, the applicable Regulation and Safety Acts must be adhered to.

 A search of the MECPs website for all drilled well records within a 250 m radius of the Phase I Property According to the well records, the overburden stratigraphy in the general area of the Phase I Property generally consists entirely of brown silty sand over top of grey clay. The water table was encountered within the overburden at depths ranging between approximately 3 m to 5 m below ground surface. Bedrock was not reported to be encountered according to the well records.

A Geotechnical investigation was competed for the subject site and a report prepared entitled 'Geotechnical Investigation, Proposed High-Rise development, 254 Argyle Avenue, Ottawa, Ontario' prepared by Paterson Group Inc. dated April 15,2024, Revision 1 (PG7026-1). The Following is a summary of findings of the report:

- Based on these observations, the long-term groundwater table can be expected to be at a depth of approximately 2 to 3 m throughout the subject site. It should be noted that groundwater levels are subject to seasonal fluctuations. Therefore, the groundwater levels could vary at the time of construction.
- Based on available geological mapping, the site is located in an area where the bedrock consists of shale of the Billings formation with a drift thickness of 15 to 25 m.
- A temporary Ministry of the Environment, Conservation and Parks (MECP) permit to take water (PTTW) may be required for this project if more than 400,000 L/day of ground and/or surface water is to be pumped during the construction phase. A minimum 4 to 5 months should be allowed for completion of the PTTW application package and issuance of the permit by the MECP.
- For typical ground or surface water volumes being pumped during the construction phase, typically between 50,000 to 400,000 L/day, it is required to register on the Environmental Activity and Sector Registry (EASR). A minimum of two to four weeks should be allotted for completion of the EASR registration and the Water Taking and Discharge Plan to be prepared by a Qualified Person as stipulated under O.Reg. 63/16.

#### 3.0 WATER SERVICING

There is an existing 200mm diameter (dia.) PVC watermain, and an abandoned 125mm watermain within Argyle Avenue fronting the development site. It is proposed to service the subject development by connecting to the existing 200mm watermain.

### 3.1 Watermain Design Parameters

Water Demands have been calculated using criteria for Section 4 of the City of Ottawa Water Distribution Guidelines, and ISTB-2021-03 as follows:

Table 3.1: Watermain Design Parameters and Criteria

Domestic Demand Design Parameters	Design Parameters
Unit Population: 1-Bed Apartments	1.4 people/unit
2-bed Apartments	2.1 people/unit
3 Bed Apartments	3.1 people/unit
Basic Day Residential Demand (BSDY)	280 L/c/d
Maximum Day Demand (MXDY)	Residential: 2.5 x Basic Day (> 500 Persons)  MOE Table 3-3 (<500 Persons)
Peak Hour Demand (PKHR)	Residential: 2.2 x Max Day (> 500 Persons)  MOE Table 3-3 (<500 Persons)
Commercial Demand Design	Design Parameters
OBC Table 3.1.17.1 – Occupancy Loading	1.0 person/1.1m <sup>2</sup>
for Alcohol Serving Establishments	,
City of Ottawa Sewer Design Guidelines , 2012	125 L/person/day
City of Ottawa Sewer Design Guidelines ,	·
City of Ottawa Sewer Design Guidelines , 2012	125 L/person/day
City of Ottawa Sewer Design Guidelines , 2012 Fire Demand (FF) Design	125 L/person/day  Design Flows
City of Ottawa Sewer Design Guidelines , 2012  Fire Demand (FF) Design  Apartment Building	125 L/person/day  Design Flows per FUS 2020
City of Ottawa Sewer Design Guidelines , 2012  Fire Demand (FF) Design  Apartment Building Hydrant spacing  System Pressure Criteria Design	125 L/person/day  Design Flows  per FUS 2020  Within 45m of the building Siamese
City of Ottawa Sewer Design Guidelines , 2012  Fire Demand (FF) Design  Apartment Building Hydrant spacing  System Pressure Criteria Design Parameters	125 L/person/day  Design Flows  per FUS 2020  Within 45m of the building Siamese  Criteria

#### 3.2 Fire Demand

The required fire demand was calculated using the Fire Underwriters Survey 2020 (FUS) Guidelines and City of Ottawa ITSB-2014-02. Through correspondence with the Architect, it is understood that the proposed building is residential occupancy (Limited Combustible) and is composed of non-combustible construction, complete with 1-hour protected openings. The building will have an adequately designed fire system as per NFPA 13, complete with a standard water supply, a fully supervised system and 100% sprinkler coverage. Correspondence with the Architect is included in **Appendix C** for reference.

#### 3.3 Water Demand

The water demand and fire flow calculations are provided in **Appendix C** for reference. A summary of the water demand and required fire flow is provided in **Table 3.2**.

**Table 3.2: Domestic Water Demand Summary** 

Population	Commercial Area (m²)	Basic Day Demand (m³/day)	Ave. Daily Demand (L/s)	Max. Daily Demand (L/s)	Peak Hour Demand (L/s)	Fire Flow (L/s)
128	82.27	36.8	0.52	2.55	3.89	83

As per **ITSB 2018-02** the proposed development demand is below **50m³/day**, and thus can be serviced with a single water main feed. Therefore, it is proposed to service the proposed development with a single 150mm diameter water service connected to the existing 200mm PVC watermain within the Argyle Avenue right-of-way.

Additionally, the required site fire flow will be provided by the existing City owned fire hydrants within the Argle Avenue right-of-way. All existing hydrants within the vicinity of the development are blue top Hydrants indicating a rating of Class AA. As per **ITSB 2018-02** the fire flow allowance from the existing hydrants was assumed to be as outlined in **Table 3.3**.

Table 3.3: Maximum Flow to be considered from a given hydrant.

Hydrant Class	Distance to building	Contribution to Fire Flow			
Tryurum Oluss	(m)	(L/min)	(L/s)		
AA	≤75	5700	95		
AA	>75and ≥150	3800	63.33		
A	≤75	3800	63.33		
^	>75and ≥150	2850	47.50		
В	≤75	1900	31.67		
Ь	>75and ≥150	1500	25.00		
	≤75	800	13.33		
С	>75and ≥150	800	13.33		

As the required fire demand is **83L/s** the site fire flows can be provided by a single Class AA hydrant. There is an existing hydrant located at the northwest corner of the property within **75m** of the building that can be utilized for the fire flow. Additionally, the noted hydrant will also be within **45m** of the proposed Siamese connection. Refer to **Appendix C** for the Hydrant Coverage figure which depicts the existing hydrants and distances to the proposed building.

The water demand information was submitted to the City of Ottawa for boundary conditions from the City's water model based on a previous site plan iteration (unit count of 77). The unit increase will have a negligible impact on the available pressures from the city main. The provided City Boundary conditions are as follows:

Minimum HGL: 106.4 m Maximum HGL: 115.3 m

Max Day + Fire Flow (83 L/s): 108.1 m

These boundary conditions were used for analyzing the performance of the proposed and existing watermain systems for three theoretical conditions:

- 1) High Pressure check under Average Day conditions
- 2) Peak Hour Demand
- 3) Maximum Day + Fire Flow Demand

Refer to **Table 3.4** for a summary of the proposed boundary conditions and hydraulic analysis.

Table 3.4: Water Boundary Conditions and Hydraulic Analysis Summary

Criteria	Demand (I/s)					Pressure Requirements (psi)
Connection (200mm dia	a. Argyle Aver	nue)				
Max HGL (Avg Day)	0.52	115.3	65.3	<80psi		
Min HGL (Peak hour)	3.89	106.4	52.6	>40psi		
Max Day + Fire Flow	85.55	108.1	55.0	>20psi		

<sup>\*</sup>Pressure based on Finished Floor Elevation of 69.40m

Based on the above system pressures the existing City infrastructure has capacity to service the proposed development. Booster pumps will be utilized by the internal mechanical system to ensure adequate pressures to the upper floors. Refer to **Appendix C** for detailed water demand calculations, and excerpts from the Water Master Plan.

#### 4.0 SANITARY SERVICING

There is an existing 525mm diameter concrete 100D combined sewer built in the year 2000 running along the frontage of the site within the Argyle Avenue right-of-way. There are no other sewers within the vicinity that would facilitate a connection. As such it is proposed to service the development with a 200mm sanitary connection to the existing combined sewer.

Sanitary flows for the proposed development were calculated using criteria from Section 4 of the City of Ottawa Sewer Design Guidelines, ITSB-2018-01, and the Ontario Building Code as follows:

**Table 4.1: Sanitary Sewer Design Parameters** 

Design Component	Design Parameter				
Unit Population:					
1-Bed Apartments	1.4 people/unit				
2-bed Apartments	2.1 people/unit				
3-bed Apartments	3.1 people/unit				
Residential Flow Rate	Design = 280 L/cap/day				
Residential Flow Rate	Annual / Rare = 200 L/cap/day				
Decidential Decking Footer	Harmon Equation (min=2.0, max=4.0)				
Residential Peaking Factor	Harmon Correction Factor = 0.8m (Design)				
Commercial Flow Rate	1.0 person/1.1m <sup>2</sup> (OBC Table 3.1.17.1)				
Confinercial Flow Rate	125 L/cap/day				
Commercial Peaking Factor	Commercial Contribution < 20% Flow = 1.0				
Extraneous Flow Rate	Design = 0.33 L/s/ha				
Minimum Pipe Size	200mm (Res)				
Minimum Velocity <sup>1</sup>	0.6 m/s				
Maximum Velocity	3.0 m/s				
Minimum Pipe Cover	2.0 m (Unless frost protection provided)				

<sup>&</sup>lt;sup>1</sup>A minimum gradient of 0.65% is required for any initial sewer run with less than 10 residential connections.

The peak sanitary flow including infiltration for the development was calculated to be **1.61 L/s.** Through correspondence with the City, it is understood that there is capacity for the proposed development, refer to **Appendix B** for details. Detailed sanitary flow calculations are provided in **Appendix D** for reference.

#### 5.0 STORM SERVICING

There is an existing 525mm diameter concrete 100D combined sewer built in the year 2000 running along the frontage of the site within the Argyle Avenue right-of-way. There are no other sewers within the vicinity that would facilitate a connection. As such it is proposed to service the development with a 250mm storm connection to the existing combined sewer.

The design criteria used in sizing the storm sewers are summarized below in **Table 5.1**.

**Table 5.1: Storm Sewer Design Parameters** 

Parameter	Design Criteria
Local Roads	2 Year Return Period
Storm Sewer Design	Rational Method
IDF Rainfall Data	Ottawa Sewer Design Guidelines
Initial Time of Concentration (Tc)	10 min
Minimum Velocity	0.8 m/s
Maximum Velocity	3.0 m/s
Minimum Diameter	250 mm

Refer to **Appendix E** for detailed storm drainage area plans and storm sewer design sheets.

#### 6.0 STORM DRAINAGE AND STORMWATER MANAGEMENT

The stormwater management strategy for the site is based on the established criteria from the City of Ottawa.

#### 6.1 Design Criteria

Through correspondence with the City of Ottawa, and our knowledge of development requirements in the area, the following criteria have been adopted to control post-development stormwater discharge from the site:

- Control proposed development flows, up to and including the 100-year storm event, to a 2-year pre-development level. The pre-development run-off coefficient shall be as per existing but no more that 0.4. The time of concentration shall be calculated but shall not be less that 10.0min.
- Provide source controls which are in conformity with the City of Ottawa requirements, where possible.
- Foundation drainage is to be independently connected to sewer main unless being pumped with appropriate back up power, sufficient sized pump and back flow prevention.
- Limit ponding to 0.15 m for all rooftop storage areas and 0.30 m for all parking storage areas;
- Ensure no surface ponding during the 2-year Storm event; and
- Provide guidelines to ensure that site preparation and construction is in accordance with the current Best Management Practices for Erosion and Sediment Control.

The approach to the stormwater management design is to determine the allowable release rate for the site, calculate the uncontrolled flow, and ensure that the remaining flow, in combination with the uncontrolled flow, does not exceed the allowable release rate. All proposed

development runoff in excess of the allowable release rate, will be attenuated on-site prior to being released into the combined sewers within Argyle Avenue.

#### 6.2 Foundation Flows

Flows from the proposed buildings foundation drainage system will be pumped to the proposed storm service from the buildings sump pit. The foundation drain connection will be made downstream of any proposed stormwater controls. The exact details of the foundation drain connection will be provided by the mechanical consultant.

#### 6.3 Quantity Control

The predevelopment site coefficient was determined to be **0.68**, as the site was primarily covered by the building and existing walkways. The existing time of concentration was calculated to be under 10min. As such a coefficient of 0.4, and a time of concentration of 10.0min was utilized to determine the allowable release rate for the site. Refer to **Appendix E** for the pre-development stormwater management plan.

Utilizing the above the allowable release rate for the **0.094 ha** site was calculated to be **8.0 L/s**. Through correspondence with the City, it is understood that there is capacity for the proposed development, refer to **Appendix B** for details.

#### Design Storms

The design storms are based on City of Ottawa design storms. Design storms were used for the 2, 5, 100-year (i.e. storm events).

#### Calculation Parameters

Post-development catchments were analysed utilizing the rational method based on the proposed site plan and grading as shown on **Drawing 123062-SWM2** within **Appendix E**. The building roofs were assumed to have no depression storage.

The site has been divided into two (2) drainage areas for the post development condition. The drainage areas are as follows:

#### Area A-01

Flows from the proposed garage access, and outdoor amenity areas will be conveyed to
the cistern within the proposed parking structure. These flows will be captured by area
drains, and the vented cistern lid which will be conveyed to the proposed cistern by the
internal mechanical system.

#### Area R-01:

 Stormwater from the building roof will be captured by free-flowing roof drains and conveyed to the proposed cistern by the internal mechanical system.

#### Cistern Design

Flows from the cistern to the existing sewer in Argyle Avenue will be controlled by pump which will convey flows to the proposed storm service which will drain by gravity to the existing combined sewer system. The storm service will be equipped with a backflow prevention device to protect the building from any potential sewer back-ups. Storage will be provided for storms up to and including the 100-year event within the cistern. A 150mm internal overflow is provided at the 100-yr water elevation, and a vented lid is proposed on the tank for maintenance access and emergencies which will convey flows directly to the Argyle Avenue right-of-way. The proposed pump and back-up power system will be designed by the mechanical consultant. The pump will be designed to convey flows at a constant rate of **8.0L/s.** 

Table **6.1 on the following page** summarizes the flow, storage required, and storage provided for each of the site drainage areas.

**Table 6.1: Stormwater Management Summary** 

				2 Year Storm Event		5 Year Storm Event			100 Year Storm Event					
Area (ha)	1:5 Year Weighted Cw	1:100 Year Weighted Cw	Control Device	Outlet Location	Release (L/s)	Ponding Depth (m)	Req'd Vol (cu.m)	Release (L/s)	Ponding Depth (m)	Req'd Vol (cu.m)	Release (L/s)	Ponding Depth (m)	Req'd Vol (cu.m)	Max. Vol. Provided (cu.m.)
0.094	0.90	1.00	Pump	Argyle Avenue	8.0	0.45	6.0	8.0	0.79	10.43	8.0	2.17	28.68	35.72
	Post-D	Development	Flow		8.0	-	6.0	8.0	•	10.43	8.0	1	28.68	35.72
Total Allowable Release Rate		8.0			8.0			8.0						

Refer to **Appendix D** for Rational Method calculations and Drawing **123062 SWM2**-Stormwater Management Plan.

#### 6.4 Major Overland Flow Route

A major overland flow route will be provided for storms greater than the 100-year storm event. Stormwater will be directed to the Argyle Avenue right-of-way. The major overland system is shown on the Grading Plan (drawing 123062-GR).

#### 6.5 Cistern Operation and Maintenance

The cistern will need to undergo regular inspections (yearly) for maintenance verification. Access will be from the clean-out lid located on the south-east portion of the cistern. Below is suggested list of items to inspect during yearly maintenance verification.

**Table 6.2: Cistern Routine Inspection List** 

,	
Parameter	Inspection
Roof Drains	Remove any natural debris blocking flow to drains.
Sump	Remove all debris and sediment.
Inlet	Check for obstructions and remove debris and sediment.
Access Lid	Inspect for damage, obstruction, and accessibility
Cistern Structure	Inspect for damage or leaking.
Overflow Outlet	Check for obstructions and remove debris and sediment.

#### 7.0 EROSION AND SEDIMENT CONTROL

Temporary erosion and sediment control measures will be implemented on-site during construction in accordance with the Best Management Practices for Erosion and Sediment Control. This includes the following temporary measures:

- Filter socks (catchbasin inserts) will be placed in existing and proposed catchbasins and catchbasin manholes, and will remain in place until vegetation has been established and construction is completed;
- Silt fencing will be placed along the surrounding construction limits;
- Mud mats will be installed at the site entrances;
- Strawbale or rock check dams will be installed in swales and ditches:
- The contractor will be required to perform regular street sweeping and cleaning as required, to suppress dust and to provide safe and clean roadways adjacent to the construction site;

Erosion and sediment control measures should be inspected daily and after every rain event to determine maintenance, repair or replacement requirements. Sediments or granulars that enter site sewers shall be removed immediately by the contractor. These measures will be implemented prior to the commencement of construction and maintained in good order until vegetation has been established. Refer to the Erosion and Sediment Control Plan (drawing 123062-ESC) for additional information.

#### 8.0 CONCLUSIONS AND RECOMMENDATIONS

#### Watermain

The analysis of the existing and proposed watermain network confirms the following:

- The proposed 150mm dia. watermain service which connects to the existing 200mm watermain within Argyle Avenue can service the proposed development.
- There are adequate pressures in the existing watermain infrastructure to meet the required domestic demands for the development.
- There is adequate flow to service the proposed fire protections system.

#### Sanitary Servicing

The analysis of the existing and proposed sanitary system confirms the following:

- It is proposed to service the development with a proposed 200mm Sanitary service which will connect to the existing combined sewers within the Argyle Avenue right-of-way.
- There is adequate capacity within the existing infrastructure to service the development.

#### Stormwater Management

The following provides a summary of the storm sewer and stormwater management system:

- The proposed storm sewer system is to connect to the combined sewers within in the Argyle Avenue right-of-way.
- Stormwater control is to be provided by a cistern within the P1 parking level.
- Storm flows will be attenuated through the implementation of a pump within the cistern
- As per existing conditions a major overland flow routes have been provided to the Argyle right-of-way.

#### Erosion and Sediment control

• Erosion and sediment control measures (i.e. filter fabric, catch basin inserts, silt fences, etc.) will be implemented prior to construction and are to remain in place until vegetation is established.

#### 9.0 CLOSURE

The preceding report is respectfully submitted for review and approval. Please contact the undersigned should you have questions or require additional information.

#### **NOVATECH**

#### Prepared by:



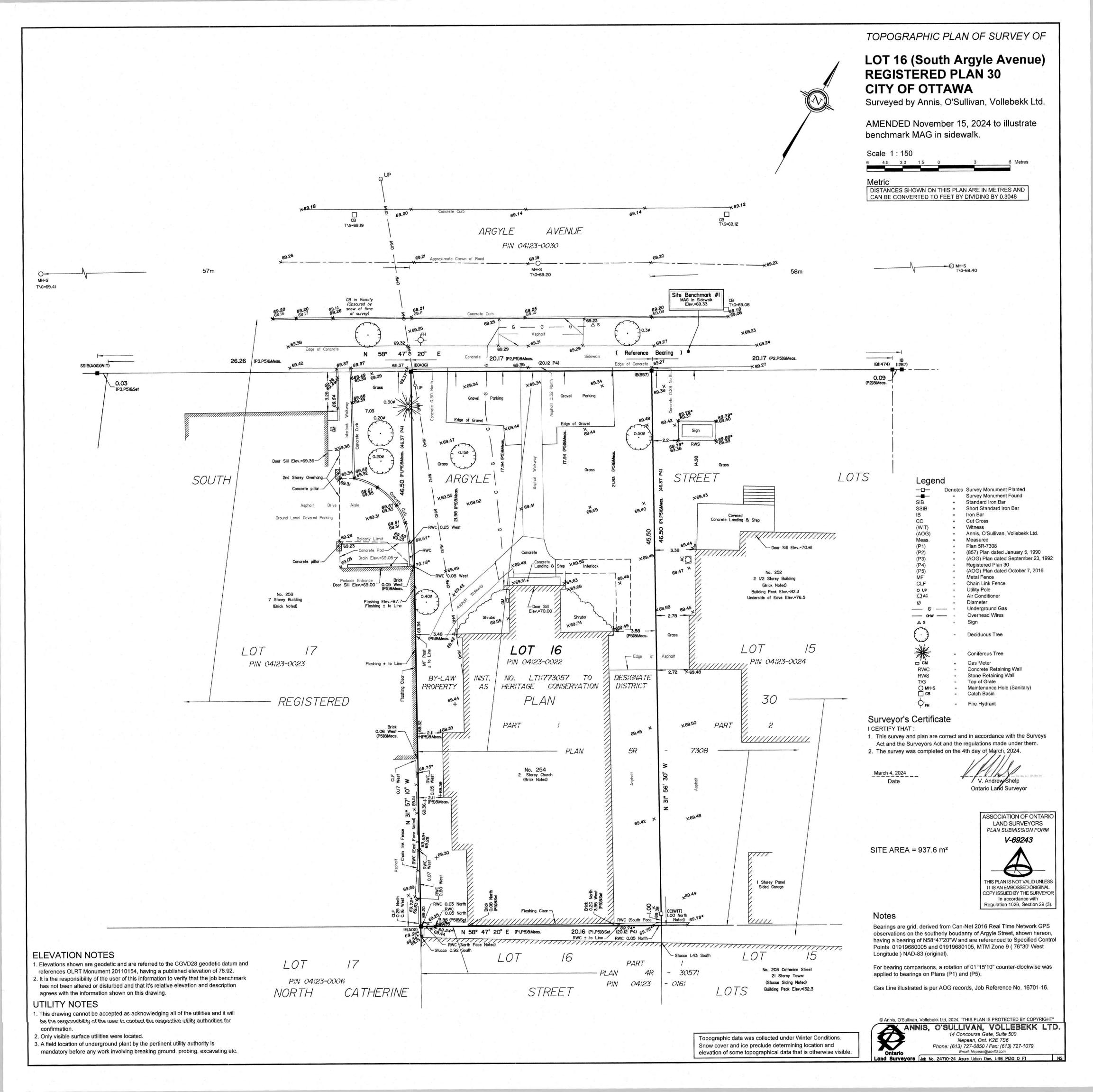
Anthony Mestwarp, P.Eng Project Manager Land Development Engineering

## Reviewed by:



Greg MacDonald, P.Eng Director, Land Development and Public Sector Infrastructure

Appendix A Legal Plan



# Appendix B Pre - Consultation Meeting Minutes, and City Correspondence

### <u>Pre-Application Consultation Meeting Minutes & Preliminary Comments</u>

Property Address: 254 Argyle Avenue

PC2023-0135: Phase 1 Pre-application Consultation Meeting (multi-phased approach)

Wednesday, June 14th, 2023, between 1:00PM to 2:00PM via Microsoft Teams

Attendees: Christopher Moise, Architect (Urban Design) – City of Ottawa

Greg MacPherson, Planner (Heritage) – City of Ottawa Taylor Quibell, Planner (Heritage) – City of Ottawa

Vincent Duquette, Infrastructure Project Manager – City of Ottawa Wally Dubyk, Transportation Project Manager – City of Ottawa

Mike Russett, Parks Planner - City of Ottawa

Mark Richardson, Forestry Planner - City of Ottawa

Eric Forhan, Development Review Planner (File Lead) - City of Ottawa

Adrian Van Wyk, Development Review Planner (Filed Lead) - City of Ottawa

Murray Chown, Novatech Simran Soor – Novatech Karen Cook – Spice Design

Team Azure (John Thomas, Cindy Mar et al)

Alice Nakanishi, resident – Centretown Community Association

**Regrets:** Mark Elliot, Environmental Planner – City of Ottawa

Sami Rehman, Environmental Planner – City of Ottawa

Subject Site: 254 Argyle Avenue

#### **Meeting notes & Preliminary Comments:**

#### 1. Discussion Minutes

- The applicant presented their conceptual design package for a 12-storey residential building with a significant heritage component, 2 levels of underground parking (40 total parking spaces) and potential amenity spaces on the rooftop and in the rear yard.
- An Official Plan Amendment and a Zoning By-Law Amendment are the required planning applications (SPC later). The applicant is proposing to amend the Secondary Plan and to introduce new site-specific zoning standards that would address various zoning deficiencies, such as lot width (for a high-rise), rear yard setback, interior side yard setback, drive aisle widths and potentially the required amenity space.
- City staff provided their comments, which have been refined and provided within this letter. The Centretown Community Association (CCA) was also in attendance and their formal comments are included in this letter.

## 2. Planning

#### General:

- Staff appreciate the uniqueness of the proposal and the design approach. The retention
  of the existing church building is supported and viewed as a positive move.
- Staff have significant concerns with the proposed height and massing of the building. In our opinion, the proposal currently represents a departure from the existing policy direction of the Official Plan and the Central and East Downtown Core Secondary Plan:
  - Within this policy context, the mid-rise built form (between 5-9 storeys) is considered the most desirable and appropriate built form to provide transition between high-rise and low-rise sites and areas.
- In Staff's opinion, a mid-rise building would be more appropriate for the subject property based on the applicable policies, the surrounding context, and the physical site constraints (e.g. lot size). The site's physical constraints evidently limit the proposal's general compliance to the applicable zoning provisions and consistency with the applicable high-rise design guidelines.

#### Policy:

- As per the City's Official Plan, the subject property is located within the Downtown Core
  Transect policy area and is designated Neighbourhood, subject to the Evolving
  Neighbourhood Overlay. The neighbourhood designation is primarily intended for lowrise development.
- The subject property is subject to the Central and East Downtown Core Secondary Plan area and falls within the Centretown policy area (Central Character Area). The subject property is further designated Local Mixed-Use, and the maximum allowable height is 9-storeys (mid-rise), as per Schedule 'C'.
- The policies of the Local Mixed-Use designation and the built form guidelines of the Centretown Community Design Plan (CDP) are applicable to development within this area. In particular:
  - Policy 4.4.9(47): Proposals for development in the Centretown Central Character Area shall be guided by the Built Form Guidelines in the Centretown CDP.

#### Preliminary Zoning and Site Plan Comments:

- Please clarify all zoning deficiencies, and, particularly, the proposed rear yard setback.
- The proposed rear yard and interior side yard setbacks should be sufficient to ensure that appropriate separation distances are being provided between the proposed building and existing and future buildings. Setbacks and separation distances should be consistent with the built form guidelines of the CDP.

- Staff recommend that the proposed parking be reconsidered due to the physical constraints of the site and its context. There also appear to be some zoning deficiencies in the underground parking garage (e.g. drive aisle width).
- Please consider alternatives to traditional vehicular parking, if proposed, including electric vehicle (EV) charges spaces and car share.
- Within the Downtown Core, bicycle parking is expected to be provided at a ratio of at least one space per unit.
- Please aim to maximize the number of large-household dwellings (3-bedroom units) through the redevelopment of this site.
- Please maximize site and building area to provide amenity space as required by the Zoning By-Law.
- Please confirm the proposed design approach to the rear yard and rooftop amenity areas.
- Please consider more vertical stepping/ built-form transition, consistent with the builtform guidelines of the CDP.

#### Planning Requirements

- Multi-phase pre-application consultation process: Please note that Council has approved a new pre-application consultation by-law which requires a multi-phased approach. All pre-applications consultations conducted prior to July 1<sup>st</sup> will be recorded as "Phase 1" in this new process. We are expecting UDRP attendance and a full response to Staff and community comments (next design submission) prior to and including the Phase 2 meeting.
- Planning Application Requirements: Official Plan Amendment and Zoning By-Law Amendment. The City will no longer be accepting concurrent applications for OPA, ZBA and Site Plan. A separate pre-consultation application process will be required for the Site Plan Control (complex) application.
- Required Planning Plans and Studies:
  - A Planning Rationale is required given the proposed applications for Official Plan Amendment and Zoning By-Law Amendment.
  - Please ensure that the Planning Rationale includes a detailed zoning analysis table, demonstrating compliance and non-compliance.
  - Please see the attached required plans and studies list.
- Community Benefit Charges (CBC) in accordance with By-law No. 2022-307, as amended.
- **High performance development standards (HPDS)** may apply at the time of Site Plan Control. We recommend these be considered earlier on through the rezoning process.

### 3. Urban Design

- The site is within a Design Priority Area and the proposal is subject to review by the City's Urban Design Review Panel prior to the application being deemed complete.
   Please contact udrp@ottawa.ca for details on submission requirements and scheduling.
- Thank-you for the material provided at pre-consultation. We have the following comments/questions relating to the material presented:
  - High-rise guidelines: These guidelines provide direction for the application and review of high-rise proposals and include criteria which should be analysed including (but not limited to) providing tower separation of 11.5m to side and rear property lines, minimum site size and floorplate maximum of 750m2.
    - Rear yard separation: High-rise not anticipated on this site so a reduced tower separation was created to the south. We recommend the project provides the full rear yard setback to allow for maximum natural light and increase the facing distance to the existing high-rise to the south.
    - How sure are we that the east and west neighbouring properties will not redevelop in a similar mid-rise or high-rise fashion? Have any agreements been proposed with Argyle neighbours to protect for future development?
  - Mid-rise: If the proposed building is nine storeys the above does not apply and the following issues shall be considered:
    - Side yard separation: We recommend consideration of replicability on the adjacent property at 252 Argyle and the impacts to this design configuration.
    - Units with primary spaces facing the side yard: Perhaps having larger units that only have secondary spaces adjacent to the side yard.
    - We note your precedent 'Carmel Place' in New York on page 24 of 27, which clearly reflects a more suitable approach to this site placing primary spaces and windows facing the front and back of the site and secondary spaces/windows facing side yards.
- A scoped Design Brief is a required submittal (and separate from any UDRP submission) for all Site Plan/Re-zoning applications and can be combined with the Planning Rationale. Please see the Design Brief Terms of Reference provided and consult the City's website for details regarding the UDRP schedule.
  - It is important to study the broader existing and future contexts.
  - It is important to explore and analyze alternative site planning and massing options. Alternative options explored and the analysis should be documented in the Design Brief.
  - Both wind and shadow studies are required. Please refer to the Terms of Reference for the <u>wind analysis</u> and <u>shadow analysis</u> to conduct the studies and evaluate the impacts.

 Note. The Design Brief submittal should have a section which addresses these pre-consultation comments.

If you have any questions, please contact Christopher Moise: <a href="mailto:christopher.moise@ottawa.ca">christopher.moise@ottawa.ca</a>

## 4. Heritage

#### Background:

- The subject property is located in the Centretown Heritage Conservation District and designated under Part V of the Ontario Heritage Act. A heritage permit is required for the proposed demolition and new construction, to be approved by City Council after consultation with the Built Heritage Committee. The heritage permit application and Planning Act applications should be submitted concurrently.
- The property is located in the Centretown HCD. The guidelines and policies of the Centretown and Minto Park HCD Plan are applicable.

#### Heritage Permit Requirements:

- The following will be required as part of the heritage permit submission:
  - Application form + applicable fees
  - o A Heritage Impact Assessment (HIA) completed by a CAHP member
  - A structural engineering report completed by an engineer with experience working with heritage strucures.
  - Coloured elevations, measured, labelled with materials and clearly demonstrating the relationship between the proposed development and neighbouring properties on Gilmour and James.
  - o Site Plan
  - Landscape Plan
  - Renderings
- The applicant is encouraged to schedule a heritage specific pre-application consultation meeting with heritage staff to discuss the specifics of their heritage permit application.
- Application fees to be confirmed.

#### Comments on the proposal:

- 1. Retention of existing church:
- Staff strongly support the retention of the existing church on site.
- The consideration of ground level designs which reveal more of the retained portions of the existing church to the exterior of the building are encouraged.

- The applicant is encouraged to consider designs with a more gradual transition between the low-scale form of the existing church and the proposed residential tower.
- The HIA should articulate how the cultural heritage value of the church is retained through the proposal and speak to the relevant policies of the Centretown and Minto Park HCD Plan.

#### 2. Materiality:

- Heritage staff are generally supportive of the materials proposed, particularly the use of brick which is characteristic of the Centretown HCD.
- The proposed decorative glazing is not a typical material in the Centretown HCD.
   Heritage staff request additional details on this material when available.

#### Heritage Impact Assessment Requirements:

Given the scale and siting of the proposed residential tower, and the potential impacts
to the existing Grade I church, the Heritage Impact Assessment submitted in support of
this application should consider both the impacts to the existing church on site and to
the adjacent properties located within the Centretown Heritage Conservation District.

#### 5. Engineering

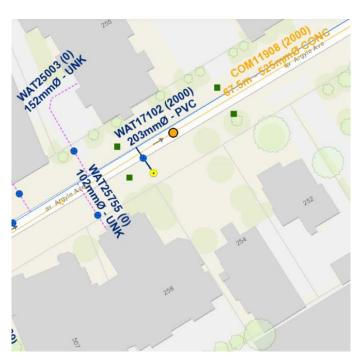
 Note: the information is considered preliminary, and the assigned Development Review Project Manager may modify and/or add additional requirements and conditions upon review of an application if deemed necessary.

#### General:

- Please note that this project will be subject to an Environmental Compliance Approval (ECA) for Private Sewage Works. (Any connection to a combined Sewer system requires the Ministry (MECP) approval)
- It is the sole responsibility of the consultant to investigate the location of existing underground utilities in the proposed servicing area and submit a request for locates to avoid conflict(s). The location of existing utilities and services shall be documented on an **Existing Conditions Plan**.
- Any easements on the subject site shall be identified and respected by any
  development proposal and shall adhere to the conditions identified in the easement
  agreement. A legal survey plan shall be provided, and all easements shall be shown
  on the engineering plans.
- **Concern** about the combined sewer capacity, please provide the new sanitary and storm sewer discharge and we'll confirm if combined sewer main has the capacity. Also provide the size of the proposed combined service.
- A deep excavation and dewatering operations have the potential to cause damages to the neighboring adjacent buildings/ City infrastructure. Document that construction activities (excavation, dewatering, vibrations associated with construction, etc.) will not have an impact on any adjacent buildings and infrastructure.

- Existing buildings require a CCTV inspection and report to ensure existing services to be re-used are in good working order and meet current minimum size requirements.
   Located services to be placed on site servicing plans.
- All underground and above ground building footprints and permanent walls need to be shown on the plans to confirm that any permanent structure does not extend either above or below into the existing property lines and sight triangles.
- Reference documents for information purposes :
  - Ottawa Sewer Design Guidelines (October 2012)
  - Technical Bulletin PIEDTB-2016-01
  - Technical Bulletins ISTB-2018-01, ISTB-2018-02 and ISTB-2018-03.
  - Ottawa Design Guidelines Water Distribution (2010)
  - Geotechnical Investigation and Reporting Guidelines for Development Applications in the City of Ottawa (2007)
  - City of Ottawa Slope Stability Guidelines for Development Applications (revised 2012)
  - City of Ottawa Environmental Noise Control Guidelines (January 2016)
  - City of Ottawa Accessibility Design Standards (2012) (City recommends development be in accordance with these standards on private property)
  - Ottawa Standard Tender Documents (latest version)
  - Ontario Provincial Standards for Roads & Public Works (2013)
  - Record drawings and utility plans are also available for purchase from the City (Contact the City's Information Centre by email at <a href="mailto:lnformationCentre@ottawa.ca">lnformationCentre@ottawa.ca</a> or by phone at (613) 580-424 x.44455).

Please note that this is the applicant responsibility to refer to the latest applicable guidelines while preparing reports and studies.



#### Disclaimer:

The City of Ottawa does not guarantee the accuracy or completeness of the data and information contained on the above image(s) and does not assume any responsibility or liability with respect to any damage or loss arising from the use or interpretation of the image(s) provided. This image is for schematic purposes only.

#### **Stormwater Management Criteria and Information:**

#### **Control Entire Site**

- Water Quantity Control: In the absence of area specific SWM criteria please control post-development runoff from the subject site, up to and including the 100-year storm event, to a 2-year pre-development level. The pre-development runoff coefficient will need to be determined as per existing conditions but in no case more than 0.4. [If 0.4 applies it needs to be clearly demonstrated in the report that the pre-development runoff coefficient is greater than 0.4]. The time of concentration (T<sub>c</sub>) used to determine the pre-development condition should be calculated. To should not be less than 10 min. since IDF curves become unrealistic at less than 10 min; T<sub>c</sub> of 10 minutes shall be used for all post-development calculations].
- Any storm events greater than the established 2-year allowable release rate, up to and
  including the 100-year storm event, shall be detained on-site. The SWM measures
  required to avoid impact on downstream sewer system will be subject to review.
- Document how any foundation drainage system will be integrated into the servicing design and show the positive outlet on the plan. Foundation drainage is to be independently connected to sewer main unless being pumped with appropriate back up power, sufficient sized pump and back flow prevention. It is recommended that the foundation drainage system be drained by a sump pump connection to the storm sewer to minimize risk of basement flooding as it will provide the best protection from the uncontrolled sewer system compared to relying on the backwater valve.
- Please note that as per *Technical Bulletin PIEDTB-2016-01 section 8.3.11.1 (p.12 of 14)* there shall be no surface ponding on private parking areas during the 5-year storm rainfall event.
- Underground Storage: Please note that the Modified Rational Method for storage computation in the Sewer Design Guidelines was originally intended to be used for above ground storage (i.e. parking lot) where the change in head over the orifice varied from 1.5 m to 1.2 m (assuming a 1.2 m deep CB and a max ponding depth of 0.3 m). This change in head was small and hence the release rate fluctuated little, therefore there was no need to use an average release rate.
   When underground storage is used, the release rate fluctuates from a maximum peak flow based on maximum head down to a release rate of zero. This difference is large
  - flow based on maximum head down to a release rate of zero. This difference is large and has a significant impact on storage requirements. We therefore require that an average release rate equal to 50% of the peak allowable rate shall be applied to estimate the required volume. Alternatively, the consultant may choose to use a submersible pump in the design to ensure a constant release rate.

In the event that there is a disagreement from the designer regarding the required storage, The City will require that the designer demonstrate their rationale utilizing dynamic modelling, that will then be reviewed by City modellers in the Water Resources Group.

Provide information on type of underground storage system including product name and model, number of chambers, chamber configuration, confirm invert of chamber system, top of chamber system, required cover over system and details, interior bottom slope (for self-cleansing), chart of storage values, length, width and height, capacity, entry ports (maintenance) etc. UG storage to provide actual 2- and 100-year event storage requirements.

In regard to all proposed UG storage, ground water levels (and in particular HGW levels) will need to be reviewed to ensure that the proposed system does not become surcharged and thereby ineffective.

Modeling can be provided to ensure capacity for both storm and sanitary sewers for the proposed development by City's Water Distribution Dept. – Modeling Group, through PM and upon request.

- Please note that the minimum orifice dia. for a plug style ICD is 83mm and the minimum flow rate from a vortex ICD is 6 L/s in order to reduce the likelihood of plugging.
- Post-development site grading shall match existing property line grades in order to minimize disruption to the adjacent residential properties. A topographical plan of survey shall be provided as part of the submission and a note provided on the plans.
- Please provide a Pre-Development Drainage Area Plan to define the pre-development drainage areas/patterns. Existing drainage patterns shall be maintained and discussed as part of the proposed SWM solution.
- If rooftop control and storage is proposed as part of the SWM solutions, sufficient details (Cl. 8.3.8.4) shall be discussed and documented in the report and on the plans. Roof drains are to be connected downstream of any incorporated ICDs within the SWM system and not to the foundation drain system. Provide a Roof Drain Plan as part of the submission.
- If Window wells are proposed, they are to be indirectly connected to the footing drains.
   A detail of window well with indirect connection is required, as is a note at window well location speaking to indirect connection.
- There must be at least 15cm of vertical clearance between the spill elevation and the
  ground elevation at the building envelope that is in proximity of the flow route or ponding
  area. The exception to this case would be at reverse sloped loading dock locations. At
  these locations, a minimum of 15cm of vertical clearance must be provided below
  loading dock openings. Ensure to provide discussion in report and ensure grading plan
  matches if applicable.

- Rear yard on grade parking to be permeable pavement. Refer to City Standard Detail Drawings SC26 (maintenance/temp parking areas), SC27 or permeable asphalt materials. No gravel or stone dust parking areas permitted.
- Argyle Avenue is currently a combined sewer area, which means that most basements
  weeping tiles are not connected to the combined/storm system and that ICDs are not
  used to control the flow into the combined system. We do not have this part of the
  combined system modelled, but due to the uncontrolled nature of the combined sewers
  it is safe to assume that the HGL becomes elevated during extreme condition. Please
  keep this situation in mind should you use underground storage for SWM. Modeling is
  required! City Dept. to provide capacity information to applicant.

#### Combined Sewer:

- A 525/600mm diameter combined sewer (2000) is available within Argyle Avenue.
- A storm sewer monitoring maintenance hole is required to be installed at the property line (on the private side of the property) as per City of Ottawa Sewer-Use By-Law 2003-514 (14) *Monitoring Devices*.
- Please provide the new storm and sanitary discharge and we will confirm if combine sewer main has the capacity.
- Please apply the wastewater design flow parameters in Technical Bulletin PIEDTB-2018-01.
- Sanitary sewer monitoring maintenance hole is required to be installed at the property line (on the private side of the property) as per City of Ottawa Sewer-Use By-Law 2003-514 (14) Monitoring Devices.
- A backwater valve is required on the sanitary service for protection.
- Include correspondence from the Architect within the Appendix of the report confirming
  the number of residential units per building and a unit type breakdown for each of the
  buildings to support the calculated building populations.

#### Water:

- A 200 mm dia. PVC watermain (2000) is available within Argyle Avenue.
- Existing residential service to be blanked at the main.
- Water Supply Redundancy: Residential buildings with a basic day demand greater than 50m³/day (0.57 L/s) are required to be connected to a minimum of two water services separated by an isolation valve to avoid a vulnerable service area as per the Ottawa Design Guidelines Water Distribution, WDG001, July 2010 Clause 4.3.1 Configuration. The basic day demand for this site not expected to exceed 50m³/day.

- Please review Technical Bulletin ISTB-2018-02, maximum fire flow hydrant capacity is provided in Section 3 Table 1 of Appendix I. A hydrant coverage figure shall be provided and demonstrate there is adequate fire protection for the proposal. Two or more public hydrants are anticipated to be required to handle fire flow.
- Boundary conditions are required to confirm that the require fire flows can be achieved as well as availability of the domestic water pressure on the City street in front of the development. Use Table 3-3 of the MOE Design Guidelines for Drinking-Water System to determine Maximum Day and Maximum Hour peaking factors for 0 to 500 persons and use Table 4.2 of the Ottawa Design Guidelines, Water Distribution for 501 to 3,000 persons. Please provide the following information to the City of Ottawa via email to request water distribution network boundary conditions for the subject site. Please note that once this information has been provided to the City of Ottawa it takes approximately 5-10 business days to receive boundary conditions.
  - Type of Development and Units
  - Site Address
  - A plan showing the proposed water service connection location.
  - Average Daily Demand (L/s)
  - Maximum Daily Demand (L/s)
  - Peak Hour Demand (L/s)
  - Fire Flow (L/min)

[Fire flow demand requirements shall be based on ISTB-2021-03]

Exposure separation distances shall be defined on a figure to support the FUS calculation and required fore flow (RFF).

Hydrant capacity shall be assessed to demonstrate the RFF can be achieved. Please identify which hydrants are being considered to meet the RFF on a fire hydrant coverage plan as part of the boundary conditions request.

#### **Snow Storage:**

Any portion of the subject property which is intended to be used for permanent or temporary snow storage shall be as shown on the approved site plan and grading plan. Snow storage shall not interfere with approved grading and drainage patters or servicing. Snow storage areas shall be setback from the property lines, foundations, fencing or landscaping a minimum of 1.5m. Snow storage areas shall not occupy driveways, aisles, required parking spaces or any portion of a road allowance. If snow is to be removed from the site, please indicate this on the plan(s).

#### Trees:

Please note that a new Tree By-law is now in effect.



### Sensitive marine clay-

If Sensitive marine clay soils are present in this area that are susceptible to soil shrinkage that can lead to foundation and building damages. All six (6) conditions listed in the Tree Planting in Sensitive Marine Clay Soils-2017 Guidelines are required to be satisfied. Note that if the plasticity index of the soil is determined to be less than 40% a minimum separation between a street tree and the proposed building foundations of 4.5m will need to be achieved. A memorandum addressing the Tree in Clay Soil Guidelines prepared by a geotechnical engineer is required to be provided to the City.

Tree Planting in Sensitive Marine Clay Soils - 2017 Guidelines (ottawa.ca)

#### Gas pressure regulating station

A gas pressure regulating station may be required depending on HVAC needs (typically for 12+ units). Be sure to include this on the Grading, Site Servicing, SWM and Landscape plans. This is to ensure that there are no barriers for overland flow routes (SWM) or conflicts with any proposed grading or landscape features with installed structures and has nothing to do with supply and demand of any product.



## **Regarding Quantity Estimates:**

Please note that external Garbage and/or bicycle storage structures are to be added to QE under Landscaping as it is subject to securities. In addition, sump pumps for

Sanitary and Storm laterals and/or cisterns are to be added to QE under Hard items as it is subject to securities, even though it is internal and is spoken to under SWM and Site Servicing Report and Plan.

# **CCTV** sewer inspection

CCTV sewer inspection required for pre and post construction conditions to ensure no damage to City Assets surrounding site.

# **Pre-Construction Survey**

Pre-Construction (Piling/Hoe Ramming or close proximity to City Assets) and/or Pre-Blasting (if applicable) Survey required for any buildings/dwellings in proximity of 75m of site and circulation of notice of vibration/noise to residents within 150 m of site. Conditions for Pre-Construction/ Pre-Blast Survey & Use of Explosives will be applied to agreements. Refer to City's Standard S.P. No. F-1201 entitled Use of Explosives, as amended.

#### Road Reinstatement

Where servicing involves three or more service trenches, either a full road width or full lane width 40 mm asphalt overlay will be required, as per amended Road Activity By-Law 2003-445 and City Standard Detail Drawing R10. The amount of overlay will depend on condition of roadway and width of roadway(s).

# **Permits and Approvals:**

 Please note that this project will be subject to an Environmental Compliance Approval (ECA) for Private Sewage Works. (Any connection to a combined Sewer system requires the Ministry (MECP) approval)

# **Required Engineering Plans and Studies:**

#### PLANS:

- Existing Conditions and Removals Plan
- Site Servicing Plan
- Grade Control and Drainage Plan
- Road Reinstatement Plan
- Erosion and Sediment Control Plan
- Roof Drainage Plan
- Foundation Drainage System Detail (if applicable)
- Topographical survey

#### REPORTS:

Site Servicing and Stormwater Management Report

- Geotechnical Study/Investigation
- Slope Stability Assessment Reports (if required, please see requirements below)
- Noise Control Study
- Phase I ESA
- Phase II ESA (Depending on recommendations of Phase I ESA)
- ECA (for the SWM system discharging to combined sewer)
- Site lighting certificate
- Wind analysis
- Shadow Study

# PLEASE NOTE THAT ONLY THE PLANS/REPORT HIGHLIGHTED IN YELLOW WILL BE REQUIRED FOR A ZONNING BY-LAW AMENDEMENT.

Please refer to the City of Ottawa Guide to Preparing Studies and Plans [Engineering]:

Specific information has been incorporated into both the <u>Guide to preparing studies and plans</u> <u>City of Ottawa</u> for a site plan. The guide outlines the requirement for a statement to be provided on the plan about where the property boundaries have been derived from.

Added to the general information for servicing and grading plans is a note that an O.L.S. should be engaged when reporting on or relating information to property boundaries or existing conditions. The importance of engaging an O.L.S. for development projects is emphasized.

#### **Phase One Environmental Site Assessment:**

- A Phase I ESA is required to be completed in accordance with Ontario Regulation 153/04 in support of this development proposal to determine the potential for site contamination. Depending on the Phase I recommendations a Phase II ESA may be required.
- The Phase I ESA shall provide all the required Environmental Source Information as required by O. Reg. 153/04. ERIS records are available to public at a reasonable cost and need to be included in the ESA report to comply with O.Reg. 153/04 and the Official Plan. The City will not be in a position to approve the Phase I ESA without the inclusion of the ERIS reports.
- Official Plan Section 10.1.6

Official Plan: Section 10. Protection of Health and Safety (ottawa.ca)

# **ECA** application

The consultant shall determine if this project will be subject to an Environmental Compliance Approval (ECA) for Private Sewage Works. It shall be determined if the exemptions set out under Ontario Regulation 525/98: Approval Exemptions are satisfied. All regulatory approvals shall be documented and discussed in the report. If the SWM works and lateral are servicing one parcel of land under one ownership an ECA would not be required. Environmental Compliance Approval (ECA) is required for stormwater works servicing more than one parcel of land or discharging to a combined sewer.

# Environmental Compliance Approval | Ontario.ca

# **Geotechnical Investigation:**

- A Geotechnical Study/Investigation shall be prepared in support of this development proposal.
- Rreducing the groundwater level in this area can lead to potential damages to surrounding structures due to excessive differential settlements of the ground. The impact of groundwater lowering on adjacent properties needs to be discussed and investigated to ensure there will be no short term and long term damages associated with lowering the groundwater in this area.
- Geotechnical Study shall be consistent with the Geotechnical Investigation and Reporting Guidelines for Development Applications.

Geotechnical Investigation and Reporting (ottawa.ca)

# **Slope Stability Assessment Reports**

- A report addressing the stability of slopes, prepared by a qualified geotechnical engineer licensed in the Province of Ontario, should be provided wherever a site has slopes (existing or proposed) steeper than 5 horizontal to 1 vertical (i.e., 11 degree inclination from horizontal) and/or more than 2 metres in height.
- A report is also required for sites having retaining walls greater than 1 metre high, that addresses the global stability of the proposed retaining walls.

Slope Stability Guidelines for Development Applications (ottawa.ca)

# **Noise Study:**

- A Transportation Noise Assessment is required as the subject development is located within 100m proximity of Bank Street and Catherine Street and within 500 m of Hwy #417.
- A Stationary Noise Assessment is required in order to assess the noise impact of the proposed sources of stationary noise (mechanical HVAC system/equipment) of the development onto the surrounding residential area to ensure the noise levels do not exceed allowable limits specified in the City Environmental Noise Control Guidelines.

https://documents.ottawa.ca/sites/default/files/documents/enviro noise guide en.pdf

# Wind analysis:

When greater than 9 storey in height Wind Study for all buildings/dwellings.

A wind analysis must be prepared, signed and stamped by an engineer who specializes in pedestrian level wind evaluation. Where a wind analysis is prepared by a company which do not have extensive experience in pedestrian level wind evaluation, an independent peer review may be required at the expense of the proponent.

Terms of Reference: Wind Analysis (ottawa.ca)

## **Shadow Study**

When greater than 9 storey in height, a Shadow Study required for all buildings/dwellings.

Terms of Reference: Shadow Analysis (ottawa.ca)

# **Exterior Site Lighting:**

Any proposed light fixtures (both pole-mounted and wall mounted) must be part of the approved Site Plan. All external light fixtures must meet the criteria for Full Cut-off Classification as recognized by the Illuminating Engineering Society of North America (IESNA or IES), and must result in minimal light spillage onto adjacent properties (as a guideline, 0.5 fc is normally the maximum allowable spillage). In order to satisfy these criteria, the please provide the City with a Certification (Statement) Letter from an acceptable professional engineer stating that the design is compliant.

# Fourth (4<sup>th</sup>) Review Charge:

Please be advised that additional charges for each review, after the 3<sup>rd</sup> review, will be applicable to each file. There will be no exceptions.

**Construction approach** – Please contact the Right-of-Ways Permit Office <u>TMconstruction@ottawa.ca</u> early in the Site Plan process to determine the ability to construct site and copy File Lead on this request.

Please note that these comments are considered <u>preliminary based on the information</u> <u>available</u> to date and therefore maybe amended as additional details become available and presented to the City. It is the responsibility of the applicant to <u>verify the above information</u>. The applicant may contact me for follow-up questions related to engineering/infrastructure prior to submission of an application if necessary.

If you have any questions, please contact Infrastructure Project Manager (IPM), Vincent Duquette: <a href="mailto:vincent.duquette@ottawa.ca">vincent.duquette@ottawa.ca</a>

# 6. Transportation Engineering

TIA Screening Form, Received May 26, 2023 Conceptual Plan. Dated May 12, 2023

#### General Comments

- Argyle Street is classified as a Local Road. There are no additional protected ROW limits identified in the OP.
- This development would generate less than 60 peak hour person trips. The TIA Safety Trigger has been met a limited scope TIA is to be submitted during the Site Plan application.

- The consultant is to address how they plan to enable and encourage travel by sustainable modes (i.e. to make walking, cycling, transit, carpooling and telework more convenient, accessible, safe and comfortable). Please complete the City of Ottawa's TDM Measures Checklist.
- The purchaser, tenant or sub-lessee acknowledges the unit being rented/sold is not provided with any on-site parking and should a tenant/purchaser have a vehicle for which they wish to have parking that alternative and lawful arrangements will need to be made to accommodate their parking need at an alternative location. The Purchaser/Tenant also acknowledges that the availability and regulations governing onstreet parking vary; that access to on-street parking, including through residential onstreet parking permits issued by the City cannot be guaranteed now or in the future; and that a purchaser, tenant, or sub-lessee intending to rely on on-street parking for their vehicle or vehicles does so at their own risk.
- The Owner acknowledges and agrees that all private accesses to Roads shall comply
  with the City's Private Approach By-Law being By-Law No. 2003-447 as amended
  https://ottawa.ca/en/living-ottawa/laws-licences-and-permits/laws/law-z/privateapproach-law-no-2003-447 or as approved through the Site Plan control process.
- No private approach shall be constructed within 0.3 metres of any adjacent property measured at the highway line, and at the curb line or roadway edge.
- The proponent is to provide an access grade that does not exceed 2% within the private property for a minimum distance of 6.0 metres from the ROW limits. This is a critical safe distance to allow a driver to stop at the top of the ramp and have a good sight angle of pedestrians.
- The concrete sidewalk should be 2.0 metres in width and be continuous and depressed through the proposed access.
- The closure of an existing private approach shall reinstate the sidewalk, shoulder, curb, and boulevard to City standards.
- The Owner shall be required to enter into maintenance and liability agreement for all pavers, plant and landscaping material placed in the City right-of-way and the Owner shall assume all maintenance and replacement responsibilities in perpetuity.

 Bicycle parking spaces are required as per Section 111 of the Ottawa Comprehensive Zoning By-law. Bicycle parking spaces should be in safe, secure places near main entrances and preferably protected from the weather.

If you have any questions, please contact Transportation Project Manager (TPM), Wally Dubyk: Wally.Dubyk@ottawa.ca

# 7. Parks

• Parks will be requesting cash-in-lieu of parkland for the proposed development.

# 8. Environment

- I don't anticipate any major environmental concerns with this proposal. I would advise
  the applicant that for the Site Plan Control application, any development over 4-storeys
  requires reviewing and incorporating design elements from the City's Bird-Safe Design
  Guidelines.
- I would also encourage them to plant as many locally appropriate native trees/shrubs/plants as possible.

# 9. Forestry

Planning Forester TCR requirements:

- Please note that all process for reviewing and approving TCRs are changing at the City

   in order to effectively review your submission in a timely manner the Planning
   Forester will need to ensure that all TCR requirements have been addressed
- a Tree Conservation Report (TCR) must be supplied for review along with the suite of other plans/reports required by the City
  - o an approved TCR is a requirement of Site Plan approval.
- Any removal of privately-owned trees 10cm or larger in diameter, or city-owned trees of any diameter requires a tree permit issued under the Tree Protection Bylaw (Bylaw 2020 – 340); the permit will be based on an approved TCR and made available at or near plan approval.
- The TCR must contain 2 separate plans:
  - Plan/Map 1 show existing conditions with tree cover information
  - Plan/Map 2 show proposed development with tree cover information
  - Please ensure retained trees are shown on the landscape plan
- the TCR must list all trees on site, as well as off-site trees if the CRZ extends into the developed area, by species, diameter and health condition
- please identify trees by ownership private onsite, private on adjoining site, city owned, co-owned (trees on a property line)
  - o Compensation may be required for the removal of city owned trees.

- The removal of trees on adjoining properties will require the permission of the landowner
- If trees are to be removed, the TCR must clearly show where they are, and document the reason they cannot be retained
- All retained trees must be shown, and all retained trees within the area impacted by the development process must be protected as per City guidelines available at <u>Tree</u> <u>Protection Specification</u> or by searching Ottawa.ca
  - o the location of tree protection fencing must be shown on the plan
  - show the critical root zone of the retained trees
- the City encourages the retention of healthy trees; if possible, please seek opportunities for retention of trees that will contribute to the design/function of the site.
- For more information on the process or help with tree retention options, contact Mark Richardson mark.richardson@ottawa.ca or on City of Ottawa

# Planning Forester LP tree planting requirements:

 Please note that all process for reviewing and approving LP tree planting has changed at the City – in order to effectively review your submission in a timely manner the Planning Forester will need to ensure that all the bullets listed below have been addressed

# 1) Minimum Setbacks

- Maintain 1.5m from sidewalk or MUP/cycle track or water service laterals.
- Maintain 2.5m from curb
- Coniferous species require a minimum 4.5m setback from curb, sidewalk or MUP/cycle track/pathway.
- Maintain 7.5m between large growing trees, and 4m between small growing trees. Park or open space planting should consider 10m spacing, except where otherwise approved in naturalization / afforestation areas. Adhere to Ottawa Hydro's planting guidelines (species and setbacks) when planting around overhead primary conductors.

# 2) Tree specifications

- Minimum stock size: 50mm tree caliper for deciduous, 200cm height for coniferous.
- Maximize the use of large deciduous species wherever possible to maximize future canopy coverage
- Tree planting on city property shall be in accordance with the City of Ottawa's Tree Planting Specification; and include watering and warranty as described in the specification (can be provided by Forestry Services).
- Plant native trees whenever possible

- o No root barriers, dead-man anchor systems, or planters are permitted.
- No tree stakes unless necessary (and only 1 on the prevailing winds side of the tree)

# 3) Hard surface planting

- Curb style planter is highly recommended
- No grates are to be used and if guards are required, City of Ottawa standard (which can be provided) shall be used.
- Trees are to be planted at grade

# 4) Soil Volume

o Please document on the LP that adequate soil volumes can be met:

Tree Type/Size	Single Tree Soil Volume (m3)	Multiple Tree Soil Volume (m3/tree)
Ornamental	15	9
Columnar	15	9
Small	20	12
Medium	25	15
Large	30	18
Conifer	25	15

Please note that these soil volumes are not applicable in cases with Sensitive Marine Clay. Sensitive Marine Clay

Please follow the City's 2017 Tree Planting in Sensitive Marine Clay guidelines

If you have any questions, please contact Mark Richardson: <a href="mark.richardson@ottawa.ca">mark.richardson@ottawa.ca</a>

# 10. City Surveyor

 The determination of property boundaries, minimum setbacks and other regulatory constraints are a critical component of development. An Ontario Land Surveyor (O.L.S.) needs to be consulted at the outset of a project to ensure properties are properly defined and can be used as the geospatial framework for the development.  Topographic details may also be required for a project and should be either carried out by the O.L.S. that has provided the Legal Survey or done in consultation with the O.L.S. to ensure that the project is integrated to the appropriate control network.

Questions regarding the above requirements can be directed to the City's Surveyor, Bill Harper, at Bill.Harper@ottawa.ca

# 11. Centretown Community Association Representatives

- Overall, we/CCA supported the City's comments regarding the need for larger units, high bicycle ratio, providing EV parking and alternative transportation options such as rideshare.
- The developer is encouraged to go above the minimum required percentage of barrier-free units and/or units that can be adapted into barrier-free units. With the Glashan Public Elementary School a block away more family sized units are needed.
- With the proposal for the church to be moved forward toward the street, what would be the nature of the public space at grade level? Will the church and/or the green space around the church be publicly accessible?
- Indoor bicycle storage is recommended instead of or in addition to outdoor bicycle storage.
- Replace the two trees that were recently removed.
- The developer needs to respect the Centretown Community Design Plan and build accordingly.
- The fritted glass that was mentioned as part of the design of the building would add visual interest and meet the required bird-safety design guidelines.

# 12. Submission requirements and fees

- Outline the submission requirements and fees.
- Additional information regarding fees related to planning applications can be found <u>here</u>.
- Plans are to be standard A1 size (594 mm x 841 mm) or Arch D size (609.6 mm x 914.4 mm) sheets, dimensioned in metric and utilizing an appropriate Metric scale (1:200, 1:250, 1:300, 1:400 or 1:500).
- All PDF submitted documents are to be unlocked and flattened.

## 13. Next steps

#### Notes for the file:

- Please review the attached required list of plans and studies and terms of references.
- We anticipate the applicant team to return for a Phase 2 pre-application consultation meeting, following attendance at the UDRP. We encourage the applicant to consider and respond (in the next submission) to the City's and the CA's comments.

• City Staff encourage the applicant to discuss the proposal with the Ward Councillor, community groups and neighbours.

All in all, City Staff have several concerns with the proposal and are happy to have follow-up discussions at your request.

Please let us know if you have any questions, comments or concerns.

Thank you,

Eric Forhan, Development Review Planner Adrian van Wyk, Development Review Planner From: Duquette, Vincent < Vincent. Duquette@ottawa.ca>

Sent: Tuesday, April 2, 2024 8:37 AM

To: Ryan Good <r.good@novatech-eng.com>

Cc: Anthony Mestwarp <a.mestwarp@novatech-eng.com>; Greg MacDonald <g.Macdonald@novatech-eng.com>

Subject: RE: 254 Argyle Avenue - Sewer Capacity - (123062)

Hi Ryan,

We checked in July last year for capacity within this combined pipe segment and there was no concern. The proposed flows we checked for were very similar (1.38L/s for sanitary and 7.7L/s for storm), so it's safe to say there is no capacity concern with the slight increase proposed.

Best Regards,

#### Vincent Duquette, E.I.T

Project Manager, Infrastructure Approvals | Gestionnaire de projet, Projets d'infrastructure

Development Review – All Ward | Direction de l'examen des projets d'aménagement - Tous les quartiers

Planning, Real Estate and Economic Development Department | Direction général de la planification, des biens immobilier et du développement économique

City of Ottawa | Ville d'Ottawa

110 Laurier Avenue West | 110 avenue Laurier Ouest

Ottawa, ON K1P 1J1

613.580.2424 ext./poste 14048, vincent.duquette@ottawa.ca

**From:** Ryan Good <<u>r.good@novatech-eng.com</u>>

Sent: April 02, 2024 7:30 AM

To: Duquette, Vincent < Vincent. Duquette@ottawa.ca >

Cc: Anthony Mestwarp <a.mestwarp@novatech-eng.com>; Greg MacDonald <g.Macdonald@novatech-eng.com>

Subject: 254 Argyle Avenue - Sewer Capacity - (123062)

CAUTION: This email originated from an External Sender. Please do not click links or open attachments unless you recognize the source. ATTENTION: Ce courriel provient d'un expéditeur externe. Ne cliquez sur aucun lien et n'ouvrez pas de pièce jointe, excepté si vous connaissez l'expéditeur.

Good morning Vincent,

We are completing our design documents for the 254 Argyle Avenue development Site Plan Application Submission. One City comment, at the Pre-Consultation Meeting, was for us to provide the site's sanitary and stormwater flows so the capacity of the Combined Sewer in Argyle Avenue can be confirmed. Please see below for the proposed development's Sanitary and Stormwater flows. If you can please confirm if the existing Combined 525mm Concrete sewer has capacity for the development we would appreciate it:

Peak Sanitary Flow = 1.39L/s Storm Flow = 8.0L/s

Let me know if you require anything further from us for this confirmation.

Thanks,

**Ryan Good,** C.E.T., Design Technologist | Land Development and Public Sector Infrastructure **NOVATECH** 

Engineers, Planners & Landscape Architects

240 Michael Cowpland Drive, Suite 200, Ottawa, ON, K2M 1P6 | Tel: 613.254.9643 Ext: 284 | Cell: 343-364-2246

The information contained in this email message is confidential and is for exclusive use of the addressee.

From: Duquette, Vincent < Vincent. Duquette@ottawa.ca>

Sent: Tuesday, July 25, 2023 5:09 PM

To: Curtis Ferguson < c.ferguson@novatech-eng.com >

Cc: Anthony Mestwarp <a.mestwarp@novatech-eng.com>; Greg MacDonald <g.Macdonald@novatech-eng.com>

Subject: RE: 254 Argyle - Comment Response Update - 2220GJM

Hi Curtis,

There is no sewer capacity concerns with respect to the proposed demand for this project.

As for the HGL, it may take 3-4 weeks before I can get back to you seeing as our asset management is backed up and there are couple of their team members currently on vacation.

Likewise, boundary conditions have also been taking 3-4 weeks to obtain, so it's best to submit them as early as possible.

Best Regards,

#### Vincent Duquette, E.I.T

Project Manager, Infrastructure Approvals

Planning, Real Estate and Economic Development Department – Direction général de la planification, des biens immobilier et du développement économique

Development Review - Central Branch

City of Ottawa | Ville d'Ottawa

110 Laurier Avenue West Ottawa, ON | 110, avenue. Laurier Ouest. Ottawa (Ontario) K1P 1J1

613.580.2424 ext./poste 14048, vincent.duquette@ottawa.ca

From: Duquette, Vincent Sent: July 19, 2023 6:23 PM

To: Curtis Ferguson < c.ferguson@novatech-eng.com >

Cc: Anthony Mestwarp <a.mestwarp@novatech-eng.com>; Greg MacDonald <g.Macdonald@novatech-eng.com>

Subject: RE: 254 Argyle - Comment Response Update - 2220GJM

Hi Curtis,

The anticipated flows from the proposed development have been submitted to our Asset Management to confirm capacity as well as the existing sewer HGL.

I will keep you posted on their response.

Best Regards,

#### Vincent Duquette, E.I.T

Project Manager, Infrastructure Approvals

Planning, Real Estate and Economic Development Department – Direction général de la planification, des biens immobilier et du développement économique

Development Review - Central Branch

City of Ottawa | Ville d'Ottawa

110 Laurier Avenue West Ottawa, ON | 110, avenue. Laurier Ouest. Ottawa (Ontario) K1P 1J1

613.580.2424 ext./poste 14048, vincent.duquette@ottawa.ca

From: Curtis Ferguson < c.ferguson@novatech-eng.com >

Sent: July 19, 2023 12:39 PM

To: Duquette, Vincent < Vincent. Duquette@ottawa.ca >

Cc: Anthony Mestwarp <a.mestwarp@novatech-eng.com>; Greg MacDonald <g.Macdonald@novatech-eng.com>

Subject: 254 Argyle - Comment Response Update - 2220GJM

CAUTION: This email originated from an External Sender. Please do not click links or open attachments unless you recognize the source.

ATTENTION : Ce courriel provient d'un expéditeur externe. Ne cliquez sur aucun lien et n'ouvrez pas de pièce jointe, excepté si vous connaissez l'expéditeur.

Hi Vincent,

I'm working on 254 Argyle Avenue site. In the pre-con minutes it was noted that we were to request confirmation of the capacity in the combined sewer.

Currently the site is proposed to have a 9-storey condo with 76 units.

Based on this, the sanitary flows from the site will be 1.38 L/s.

Based on the pre-con minutes the storm criteria is;

- Pre-development runoff coefficient = 0.4
- TC = 10 minutes
- 2-Year Storm Event

Based on this, the allowable storm flow from the site will be 7.7 L/s.

Thus, the total discharge from the site to the combined sewer will be 9.08 L/s.

Please advise if the combined sewer within Argyle Avenue has capacity for the site.

Additionally, can you please confirm the existing HGL within the 525mm concrete combined sewer within Argyle Avenue between manholes MHCH14620 and MHCH11867 / MHCH11867 and MHCH11866 as highlighted on the attached PDF.

Curtis Ferguson, B.A.Sc., E.I.T. | Land Development

#### **NOVATECH**

Engineers, Planners & Landscape Architects

240 Michael Cowpland Drive, Suite 200, Ottawa, ON, K2M 1P6 | Tel: 613.254.9643 EXT: 331

The information contained in this email message is confidential and is for exclusive use of the addressee.

Appendix C
Water Servicing

From: Elizabeth Farrell <farrell@csv.ca>
Sent: Wednesday, August 21, 2024 8:07 AM
To: Ryan Good <r.good@novatech-eng.com>

Cc: Greg MacDonald <g.Macdonald@novatech-eng.com>; Anthony Mestwarp <a.mestwarp@novatech-

eng.com>; cmar@azureurban.com; Arjan Soor <a.soor@novatech-eng.com>; Rick Kellner

<kellner@csv.ca>; Darryl Hood <hood@csv.ca>

Subject: RE: 230251 254 Argyle - City Comments - (123062)

Good morning Ryan,

The information requested follows. I will follow up with the strategy for the wine bar occupancy count once we have received confirmation from Azure concerning its expected operation.

Gross Floor Area (OBC: measured to exterior of exterior walls)

Level 1A: 556.9 m<sup>2</sup> Level 1B: 619.9 m<sup>2</sup> Level 1C: 590.0 m<sup>2</sup> Levels 2-9: 528.5 m<sup>2</sup> Penthouse: 80.2 m<sup>2</sup>

**Unit Counts:** 

1 Bedroom (including studios): 73

2 Bedroom: 9 3 Bedroom: 2

Regards,

# **Elizabeth Farrell**

Intern Architect | M.Arch

# **CSV** ARCHITECTS

190 O'Connor Street, Suite 100 Ottawa, ON K2P 2R3

T 613-564-8118 x159

www.csv.ca | sustainable design | conception écologique

**From:** Ryan Good <<u>r.good@novatech-eng.com</u>>

**Sent:** Tuesday, August 20, 2024 4:02 PM **To:** Elizabeth Farrell <a href="mailto:farrell@csv.ca">farrell@csv.ca</a>

**Cc:** Greg MacDonald <g.Macdonald@novatech-eng.com>; Anthony Mestwarp <a.mestwarp@novatech-

eng.com>; cmar@azureurban.com; Arjan Soor <a.soor@novatech-eng.com>; Rick Kellner

<<u>kellner@csv.ca</u>>; Darryl Hood <<u>hood@csv.ca</u>>

**Subject:** RE: 230251 254 Argyle - City Comments - (123062)

HI Elizabeth,

Further to my email below, can you please confirm if the architectural design has revised the unit count numbers or overall floor plan areas for each floor? These details are required for our water, sanitary, and fire flow demand calculations.

We received the attached updated plans from Arjan but it was noted only the Parking Levels, Ground Floor, and Roof Plans were finalized.

Thanks,

The current information we have for our calculations is 64 1 Bedroom Apartments and 13 2 Bedroom Apartments. The floor areas for each level were previously shared by Rick in the attached email. Can you please confirm if these are still accurate?

Thanks,

**Ryan Good,** C.E.T., Design Technologist | Land Development and Public Sector Infrastructure **NOVATECH** 

Engineers, Planners & Landscape Architects

240 Michael Cowpland Drive, Suite 200, Ottawa, ON, K2M 1P6 | Tel: 613.254.9643 Ext: 284 | Cell: 343-364-2246 The information contained in this email message is confidential and is for exclusive use of the addressee.

From: Rick Kellner < kellner@csv.ca>

Sent: Wednesday, March 6, 2024 12:09 PM

**To:** Ryan Good <r.good@novatech-eng.com>; Cindy Mar <cmar@azureurban.com> **Cc:** Elizabeth Farrell <farrell@csv.ca>; Darryl Hood <hood@csv.ca>; Greg MacDonald

<g.Macdonald@novatech-eng.com>; Anthony Mestwarp <a.mestwarp@novatech-eng.com>

**Subject:** RE: 230251 Azure 254 Argyle - Interior Scan

Hi Ryan and Cindy,

We were trying to assemble answers to all your questions prior to responding, but see below.

- Provide the ground floor area for each level. CSV: Requested floor areas to be provided by Spice Design, based on updated design.
- Confirm the building Construction Type (e.g. Non-Combustible, Modified Fire Resistive (2hrs), Fire Resistive (>3hrs)) CSV: Non-combustible.
- Confirm if the vertical openings are considered Protected or Non-Protected (minimum 1 hour fire rating between floors for protected) CSV: Protected.
- Confirm the building's sprinkler details:
  - Is the system adequately designed (NFPA13) CSV: The System has not been designed yet, but would be required to meet NFPA13. Unsure if it would be NFPA13R.
  - o Is the system "Fully Supervised (e.g on site control panel, direct fire department connection) CSV: TBD, design would meet all requirements for tall building.
  - Does the sprinkler system provide coverage to 100% of the buildings floor areas (if not what percentage is covered) CSV: 100%.
- Confirm the location of the buildings external Siamese Connection CSV: TBD. As the building has the heritage church fronting it, we'll need to devise a strategy and location to provide this. The design was reworked yesterday, so this will need to be resolved.
- Are there any hazardous or combustible occupancies/uses for the ground floor commercial areas (these can impact our calculation) CSV: No.

Please keep Darryl Hood on all project correspondence. Regards,

#### **Rick Kellner**

Director | M.Arch, OAA

# **CSV** ARCHITECTS

190 O'Connor Street, Suite 100 Ottawa, ON K2P 2R3

T 613-564-8118 x 161

www.csv.ca | sustainable design

From: Ryan Good <r.good@novatech-eng.com>

**Sent:** Monday, March 4, 2024 1:04 PM **To:** Elizabeth Farrell < farrell@csv.ca>

**Cc:** Greg MacDonald <<u>g.Macdonald@novatech-eng.com</u>>; Anthony Mestwarp <<u>a.mestwarp@novatech-</u>

eng.com>; Cindy Mar <cmar@azureurban.com>; Darryl Hood <nood@csv.ca>; Richard Gurnham

<gurnham@csv.ca>

Subject: RE: 230251 Azure 254 Argyle - Interior Scan

Hi Elizabeth,

I am putting together our Servicing Report for 254 Argyle Avenue and there are some architectural details we require for our water demand calculations. To prepare the Fire Flow calculations can you please provide the following:

- Provide the ground floor area for each level.
- Confirm the building Construction Type (e.g. Non-Combustible, Modified Fire Resistive (2hrs), Fire Resistive (>3hrs))
- Confirm if the vertical openings are considered Protected or Non-Protected (minimum 1 hour fire rating between floors for protected)
- Confirm the building's sprinkler details:
  - Is the system adequately designed (NFPA13)
  - o Is the system "Fully Supervised (e.g on site control panel, direct fire department connection)
  - Does the sprinkler system provide coverage to 100% of the buildings floor areas (if not what percentage is covered)
- Confirm the location of the buildings external Siamese Connection
- Are there any hazardous or combustible occupancies/uses for the ground floor commercial areas (these can impact our calculation)

Thank you and please let me know if you require any further details for this requested information.

Regards,

**Ryan Good**, C.E.T., Design Technologist | Land Development and Public Sector Infrastructure **NOVATECH** 

Engineers, Planners & Landscape Architects

240 Michael Cowpland Drive, Suite 200, Ottawa, ON, K2M 1P6 | Tel: 613.254.9643 Ext: 284 | Cell: 343-364-2246 The information contained in this email message is confidential and is for exclusive use of the addressee.

# **Water Demand Design Sheet**



#### **Boundary Condition Request**

Novatech Project #: 123062
Project Name: 254 Argyle Avenue

Date: 4/4/2024
Revised: 8/23/2024
Input By: Anthony Mestwarp
Reviewed By: Greg MacDonald
Drawing Reference: 123062-GP

Legend: Input by User

Calculated Cells →

No Input Required

Reference: Ottawa Design Guidelines - Water Distribution (2010 and TBs)

MOE Design Guidelines for Drinking-Water Systems (2008)

Fire Underwriter's Survey Guideline (2020) Ontario Building Code, Part 3 (2012)

Small System = YES

	# of Dwellings	Area (ha.)	Pop. Equiv.	Average Day Demand (L/s)	Maximum Day Demand (L/s)	Peak Hour Demand (L/s)	Basic Day Demand (m³/day)
Residential Input							
Singles			0.00	0.00	0.00	0.00	0.0
Semis / Townhomes			0.00	0.00	0.00	0.00	0.0
Apartments (3-BR)	2		6.20	0.02	0.12	0.18	1.2
Apartments (2-BR)	9		18.90	0.06	0.35	0.53	3.8
Apartments (1-BR)	73		102.20	0.33	1.91	2.89	20.4
Apartments (Avg)			0.00	0.00	0.00	0.00	0.0
Industrial / Commercial / In	stitutional (ICI) I	nput					
Industrial Area - Light				0.00	0.00	0.00	0.0
Industrial Area - Heavy				0.00	0.00	0.00	0.0
Commercial Area		0.0082		0.11	0.16	0.29	11.3
Institutional Area				0.00	0.00	0.00	0.0
Other Area				0.00	0.00	0.00	0.0
Totals	84	0.01	127.30	0.52	2.55	3.89	36.8

Summary									
i. Type of Development and Units:	Apartment (84 Units)								
ii. Site Address:	254 Argyle Avenue								
iii. Proposed Water Service Connection Location(s):	150mm service connection to 200mm PVC within Argyle Avenue								
iv. Average Day Flow Demand:	0.52 L/s								
v. Peak Hour Flow Demand:	3.89 L/s								
vi. Maximum Day Flow Demand:	2.55 L/s								
vii. Required Fire Flow #1:	5000 L/min								
viii. Required Fire Flow #2:	L/min								
ix. Required Fire Flow #3:	L/min								

# **Water Demand Design Sheet**



# **Design Parameters**

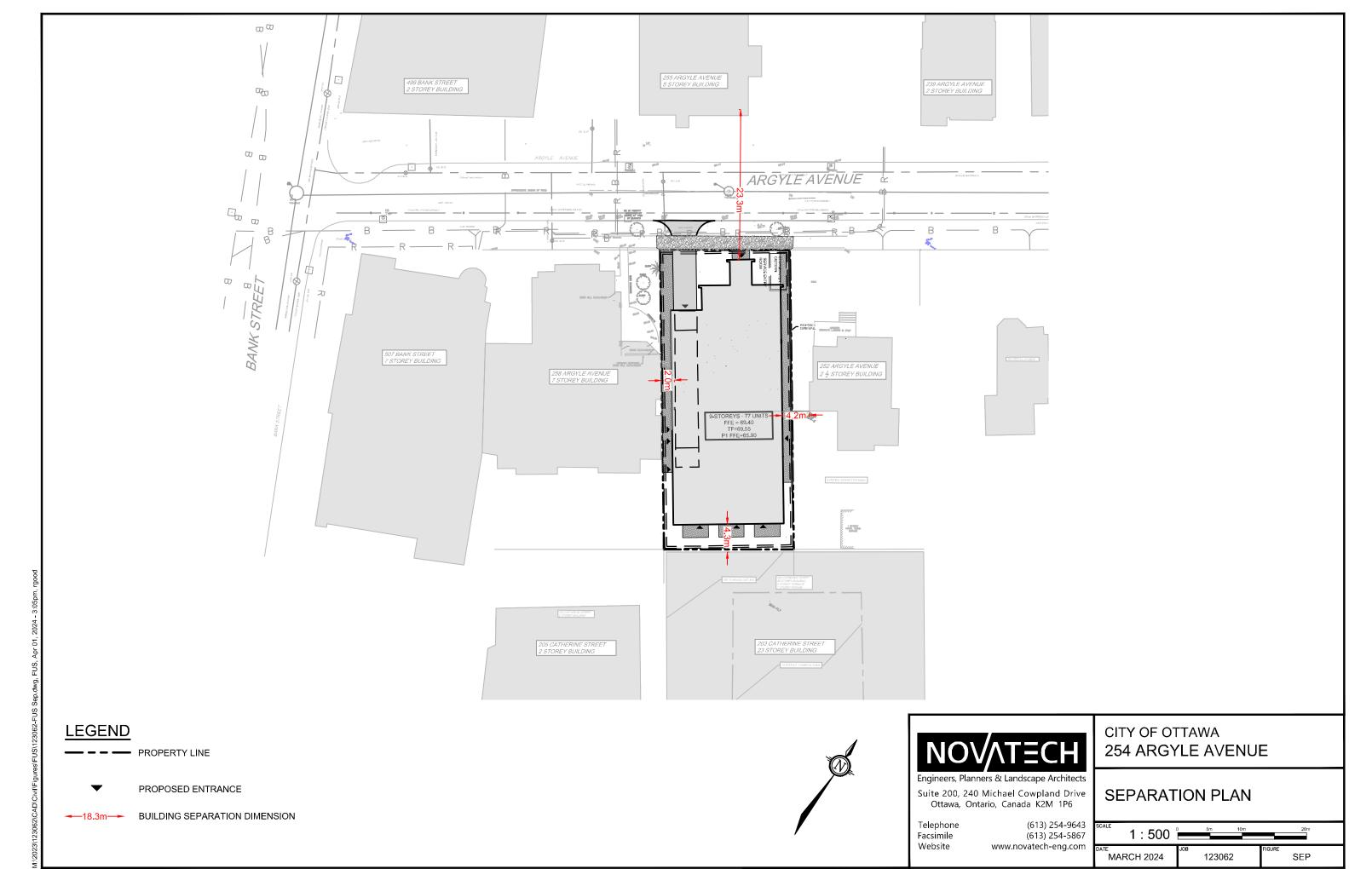
Residential										
Unit Type Population Equiv.	Singles	Semis/ Towns			Apts (1-BR)	Apts (Avg)				
Population Equiv.	3.4	2.7	3.1	2.1	1.4	1.8				
Dailly Demand			L	/per person/day						
Average Demand				280						
Basic Demand				200						

Vulnerable Service Area (VSA)
50
< 50 m³/day
> 50 m³/day

Residential Peaking Fac	ctors	Max Day (x Avg Day)	Peak Hour (x Avg Day)
	Pop.	(x Avg Day)	(x Avg Day)
	0	9.50	14.30
Small System	30	9.50	14.30
(If Applicable)	150	4.90	7.40
Modified	300	3.60	5.50
Wodmod	450	3.00	5.50
	500	2.90	5.50
Large System (Default)	> 500	2.50	5.50

	Commercial												
Use	Area (m²)	*Person/m <sup>2</sup>	**L/Person/day	*OBC Table 3.1.17.1 - Occupancy Loading for Alcoholic Serving									
Wine Bar (Cocktail Lounge)	82.27	1.1	125	Establishments **City of Ottawa Sewer Design Guidelines, 2012									

ICI Peaking Factors	Max Day (x Avg Day)	Peak Hour (x Avg Day)
	1.50	2.70



SHT11X17.DWG - 279mmX432mm

# **FUS - Fire Flow Calculations**

As per 2020 Fire Underwriter's Survey Guidelines

Novatech Project #: 123062

Project Name: 254 Argyle Avenue

Date: 3/27/2024

Revised: 12/10/2024

Input By: Ryan Good C.E.T

Reviewed By: Anthony Mestwarp, P.Eng

NOVATECH
Engineers, Planners & Landscape Architects

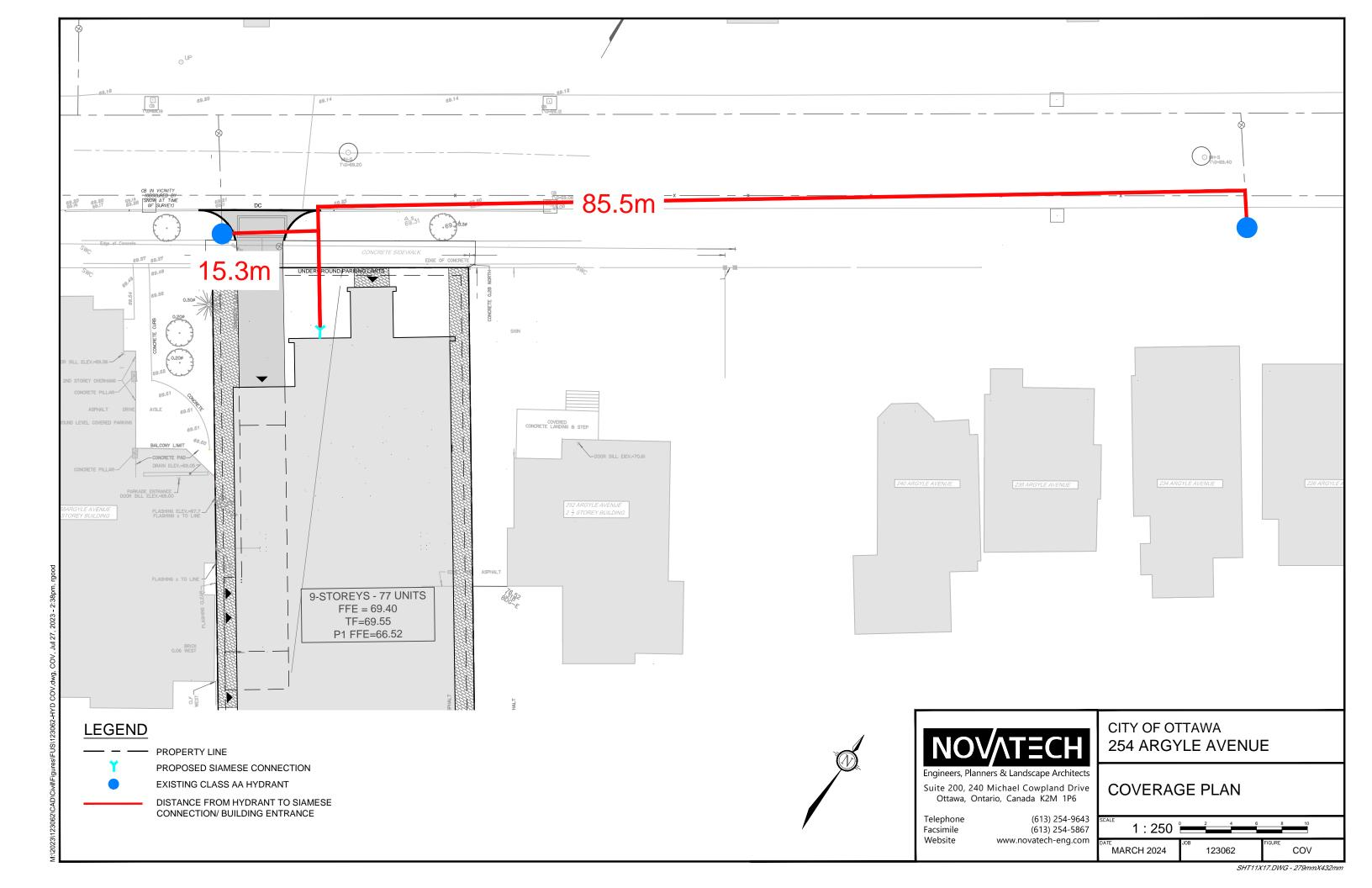
Legend Input by User

No Information or Input Required

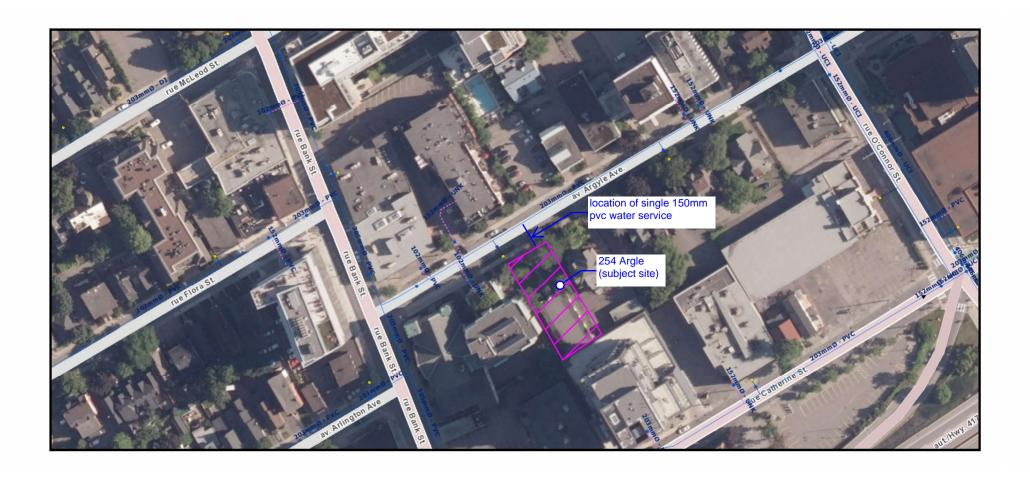
**Building Description:** 9 Storey Multifamily Residential Apartment

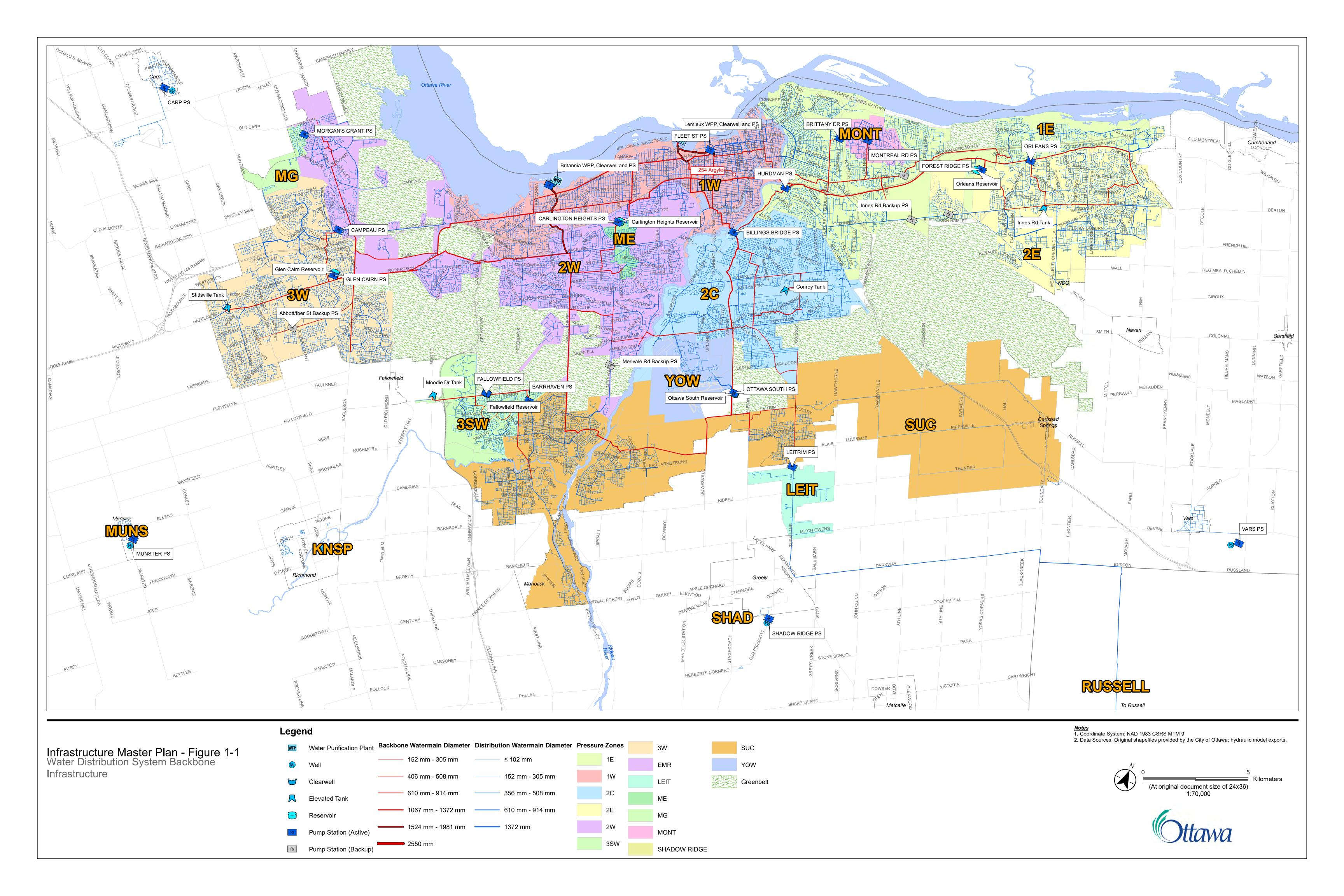
Type II - Non-combustible construction

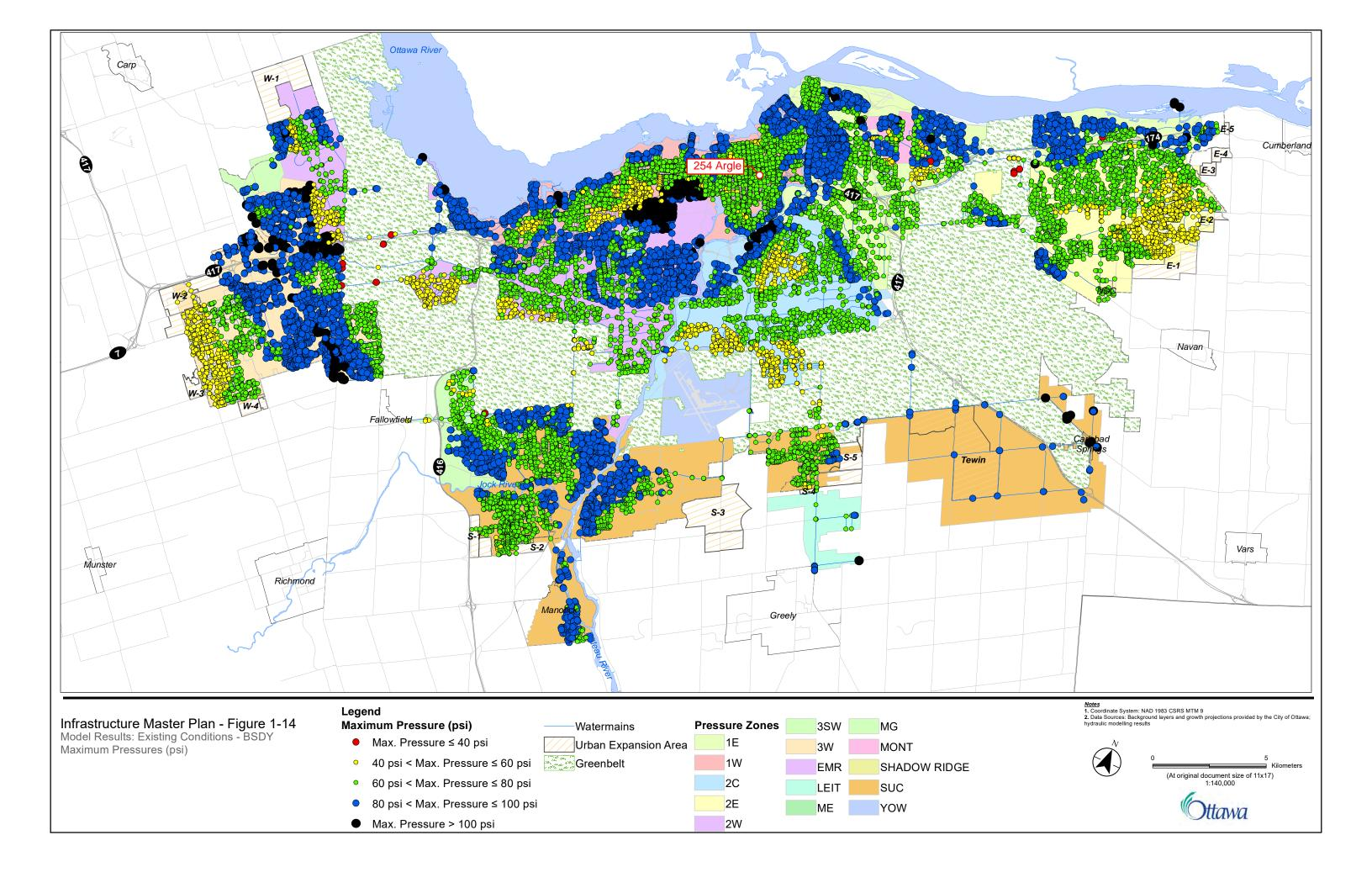
Step		Type II - Non-combustible construction	Choose		Value Used	Total Fire Flow (L/min)		
		Base Fire I	low					
	Construction Ma	iterial		Multi	Multiplier			
	Coefficient	Type V - Wood frame		1.5				
1	related to type	Type IV - Mass Timber		Varies				
	of construction	Type III - Ordinary construction		1	0.8			
	C	Type II - Non-combustible construction	Yes	0.8				
		Type I - Fire resistive construction (2 hrs)		0.6				
	Floor Area	2						
		Podium Level Footprint (m²)	631.7					
		Total Floors/Storeys (Podium)	2					
	Α	Tower Footprint (m <sup>2</sup> )	523.2	_				
2		Total Floors/Storeys (Tower)	7	_				
		Protected Openings (1 hr)	Yes					
		A, Total Effective Floor Area (m²)			920			
	F	Base fire flow without reductions				5,000		
	F	$F = 220 \text{ C } (A)^{0.5}$				5,000		
		Reductions or Su	ırcharges					
	Occupancy haza	ard reduction or surcharge	FUS Table 3	Reduction	Surcharge			
		Non-combustible		-25%	, i			
•		Limited combustible	Yes	-15%				
3	(1)	Combustible		0%	-15%	4,250		
	( )	Free burning		15%		•		
		Rapid burning		25%				
	Sprinkler Reduc		FUS Table 4	Redu	ction			
		Adequately Designed System (NFPA 13)	Yes	-30%	-30%			
		Standard Water Supply	Yes	-10%	-10%			
4		Fully Supervised System	Yes	-10%	-10%			
	(2)		Cumula	tive Sub-Total	-50%	-2,125		
		Area of Sprinklered Coverage (m²)	4925.8	100%				
		/ and or optimizer ou obtaining (iii)		mulative Total	-50%			
	Exposure Surch	arge per	FUS Table 5		Surcharge			
	Exposure Guren	North Side	20.1 - 30 m		10%			
		East Side	3.1 - 10 m		20%			
_	(0)							
5	(3)	South Side	3.1 - 10 m		20%	3,188		
5	(3)	South Side West Side	3.1 - 10 m 0 - 3 m	_	20% 25%	3,188		
5	(3)		0 - 3 m	mulative Total	25%	3,188		
5	(3)		0 - 3 m	mulative Total	25%	3,188		
5		West Side	0 - 3 m	mulative Total	25%	5,000		
6	(3)	West Side  Results  Total Required Fire Flow, rounded to ne	0 - 3 m		25% 75% L/min	5,000		
		West Side Results	0 - 3 m	mulative Total or or	25% <b>75%</b>			
		West Side  Results  Total Required Fire Flow, rounded to ne	0 - 3 m	or	25% 75% L/min	5,000 83.33		

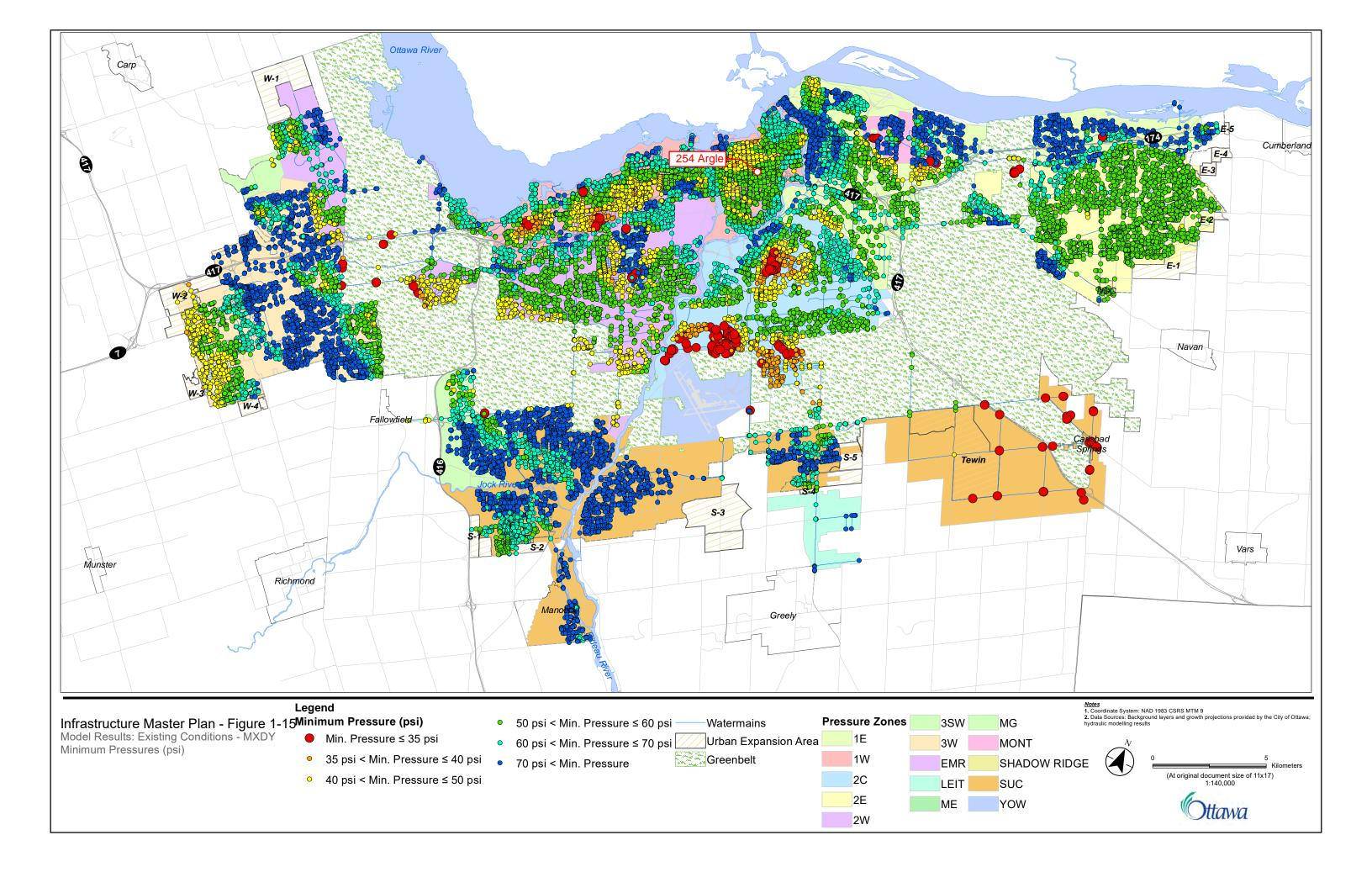


# 254 Argyle Avenue - Water Connection Location Figure









PROJECT #: 123062

PROJECT NAME: 254 Argyle Avenue LOCATION: City of Ottawa



DATE: May 17, 2023 REVISED: August 01, 2024

#### **CALCULATED WATER DEMNADS:**

#### Water Demands

Average Day (Maximum HGL)= 0.52 L/s

Maximum Day = 2.55 L/s

Peak Hour (Minimum HGL) = 3.89 L/s

Fire Flow (FUS) = 83.00 L/s

#### City of Ottawa Boundary Conditions:

Average Day (Maximum HGL)= 115.3 m Peak Hour (Minimum HGL) = 106.4 m

Max Day + Fire = 108.1 m

# Watermain Analysis

Finished Floor Elevation = 69.40 m

High Pressure Test = Max. HGL -Finished Floor Elevation x 1.42197 PSI/m < 80 PSI

High Pressure = 65.3 PSI

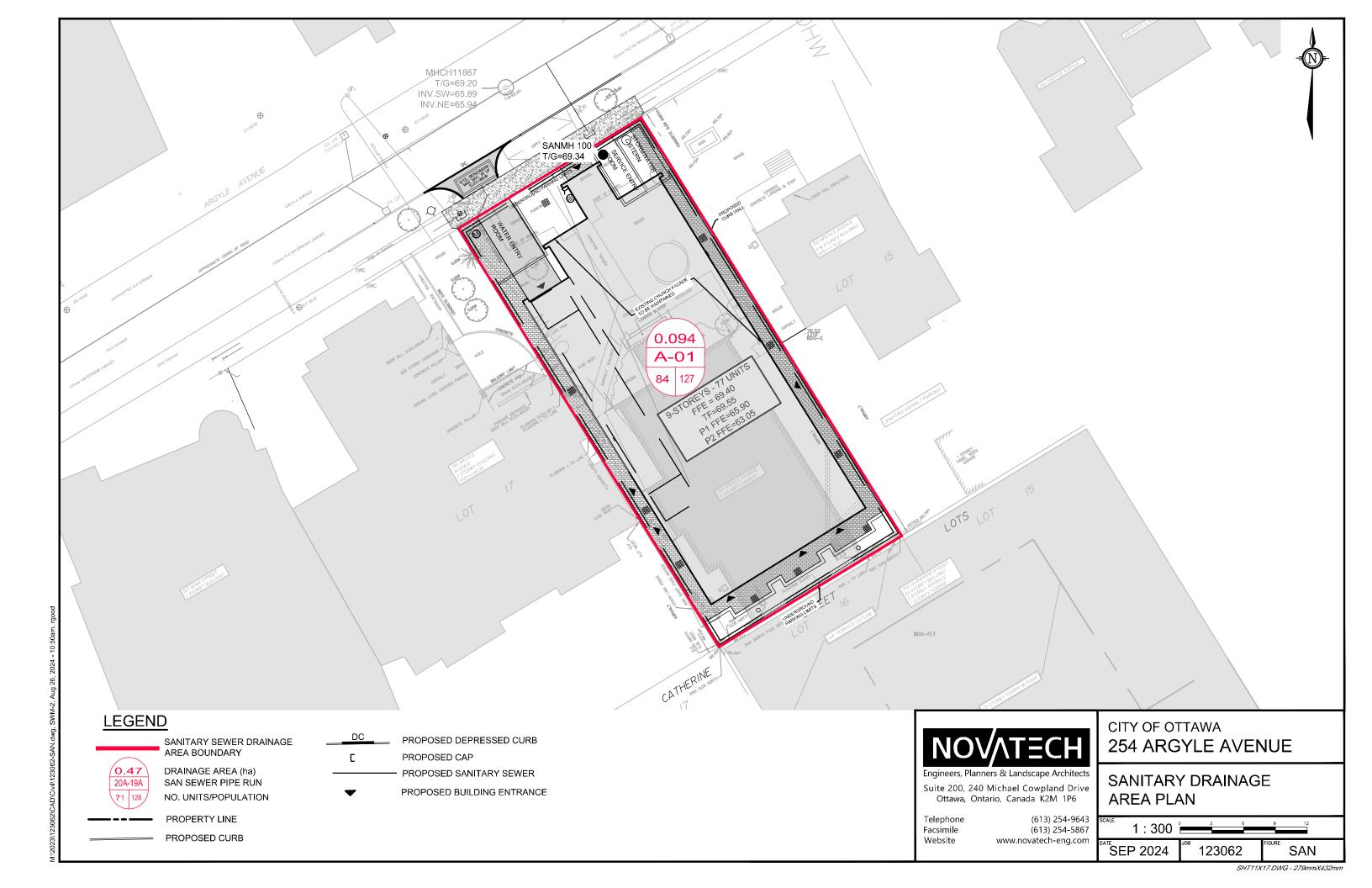
Low Pressure Test = Min. HGL - Finished Floor Elevation x 1.42197 PSI/m > 40 PSI

Low Pressure = 52.6 PSI

Max Day + Fire Test = Max Day + Fire Flow - Finished Floor Elevation x 1.42197 PSI/m > 20 PSI

Max Day + Fire (Connection #1) = 55.0 PSI

Appendix D
Sanitary Servicing



 Novatech Project #:
 123062

 Project Name:
 254 Argyle Avenue

 Date Prepared:
 3/28/2024

 Date Revised:
 8/23/2024

 Input By:
 Ryan Good, C.E.T

 Reviewed By:
 Greg MacDonald, P.Eng

 Drawing Reference:
 123062-SAN

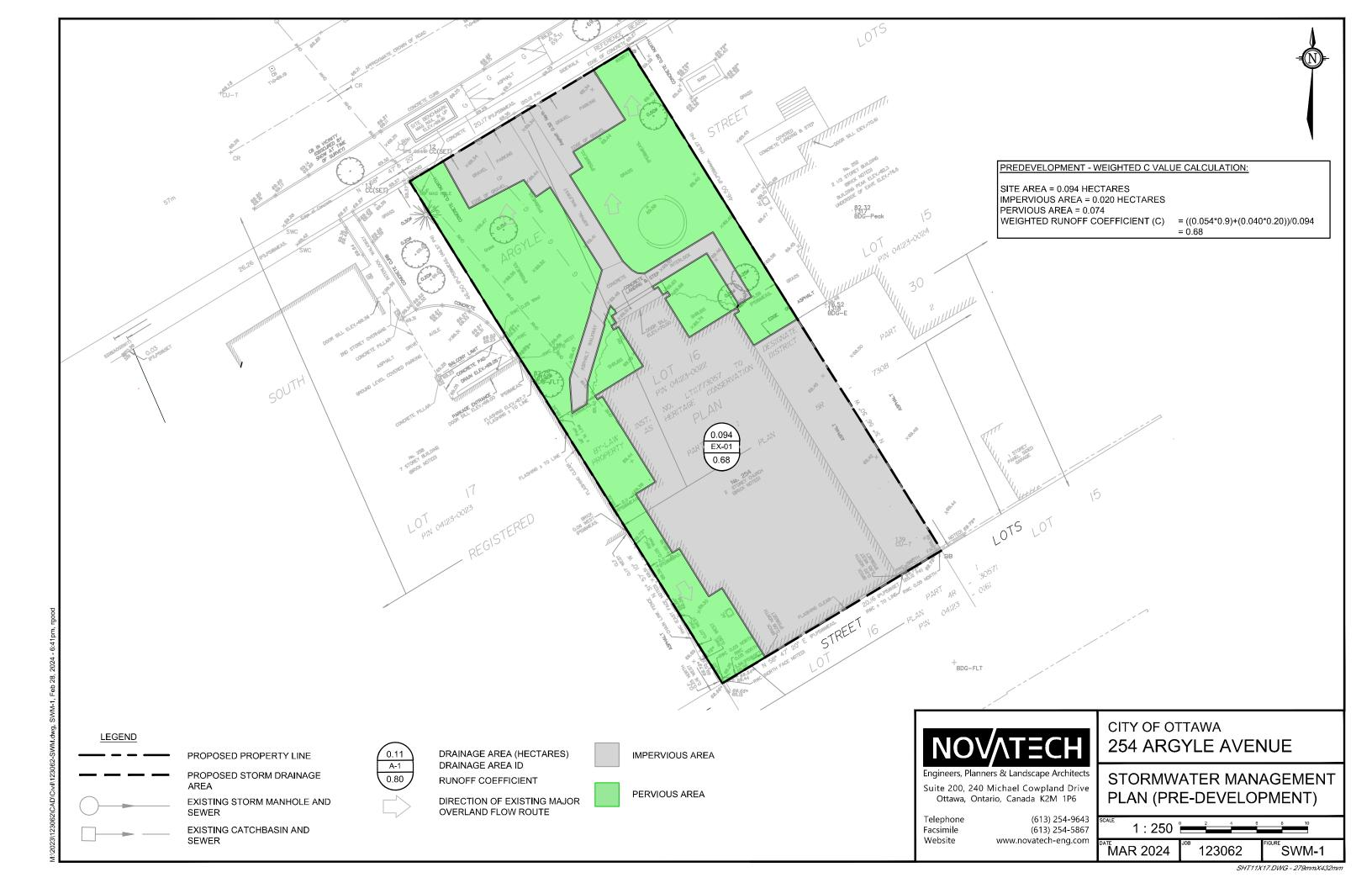
Legend: PROJECT SPECIFIC INFO
USER DESIGN INPUT
CUMULATIVE CELL
CALCULATED DESIGN CELL OUTPUT

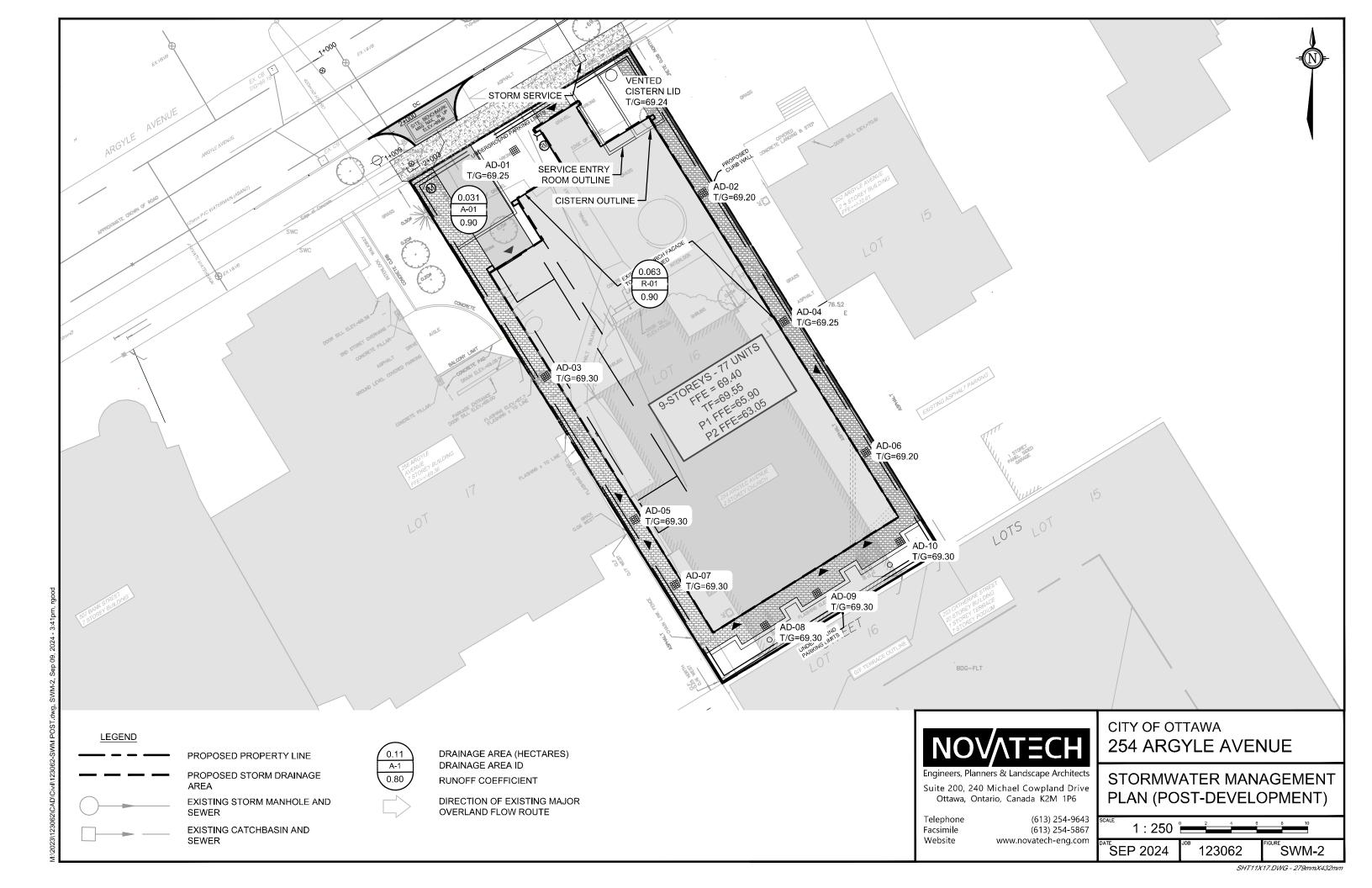


LOCAT	TION										DEMAND													DESIGN CA	PACITY	·	
						RESIDE	NTIAL FLOW						COMMERCIAL FI	LOW		EXTRANEOUS FLOW				PROPOSED SEWER PIPE SIZING / DESIGN							
AREA	FROM MH	то мн	1 Bed Apartment	2 Bed Apartment	3 Bed Apartment	POPULATION (in 1000's)	CUMULATIVE POPULATION (in 1000's)	PEAK FACTOR M	AVG POPULATION FLOW (L/s)	PEAKED DESIGN POP FLOW (L/s)	AREA (m²)	CUMULATIVE AREA (m²)	DESIGN COMMERICAL FLOW (L/s)	COMMERICAL PEAK FACTOR	PEAKED COMMERCIAL FLOW	Total Area (ha.)	Accum. Area (ha.)	DESIGN EXTRAN. FLOW (L/s)	TOTAL DESIGN FLOW (L/s)	PIPE LENGTH (m)	PIPE SIZE (mm) AND MATERIAL	PIPE ID ACTUAL (m)	ROUGH. (n)	DESIGN GRADE (%)	CAPACITY (L/s)	FULL FLOW (VELOCITY (m/s)	Qpeak Desi / Qcap
A-01	BLDG	MAIN	73	9	2	0.127	0.127	3.57	0.41	1.47	82.270	82.270	0.11	1.00	0.11	0.09	0.09	0.03	1.61		200 PVC	0.203	0.013	1.00	34.2	1.06	4.7%
																				CAPACITY	EQUATION		I				
Design Parameters:																					n) A R^(2/3)S	^(1/2)					
1. Residential Flows		,	i.																								
-1 Bed Apartment	1.4	Person/ Unit																		Whore	Q full = Cap	acity (I /e)					
-2 Bed Apartment		Person/ Unit		As per City	y of Ottawa Sewer De	esign Guidelines	s, 2012													This or a fall suppost (20)							
-3 Bed Apartment		Person/ Unit																									
Q Avg Capita Flow	280	L/cap/day	As per City of Ottawa - Technical Bulletin ISTB-2018-01																								
2. Commercial Flow								-																			
Use	Area (m²)	*=m²/person	**L/Person/day																								
Vine Bar (Cocktail Lounge)	82.27	1.1	125			Establisl	cy Loading for Alcohol Serving hments Design Guidelines, 2012		e bar is excluding t												n = Manning	coefficient	of roughne	ss (0.013)			
4. M = Harmon Formula (maximu					As per Harmon F	Formula															A = Flow are		_				
5. K =	0.8				7 to poi mannon .																R = Wetter   So = Pipe S	erimenter (	n)				
6. Commercial Peak Factor	1.0		As per City of Ottawa -																		50 = Pipe 5	ope/gradier	τ				
7. Peak Extraneous Flow =	0.22	L/sec/ha	Technical Bulletin ISTB-2018-01																								

NOVATECH
M:(2023\123062\DATA\Calculations\SAN\123062-254 Argyle-SAN.xisx

# Appendix E Storm Servicing





#### **Time of Concentration - Existing Conditions**

# **Uplands Overland Flow Method**

			Overlar	d Flow				Mannings Pipe Flow						
Area	Length	Elevation	Elevation	Slope	Velocity	Travel	Pipe Size	Length	Elevation	Elevation	Slope	Velocity	Travel	Time of
ID	Length	U/S	D/S	Slope	velocity	Time	Fipe Size	Length	U/S	D/S	Slope	velocity	Time	Concentration
	(m)	(m)	(m)	(%)	(m/s)	(min)	(mm)	(m)	(m)	(m)	(%)	(m/s)	(min)	(min)
EX 1 A	24.8	69.55	69.27	1.1%	0.60	0.69								1

# **Uplands Velocity Chart**

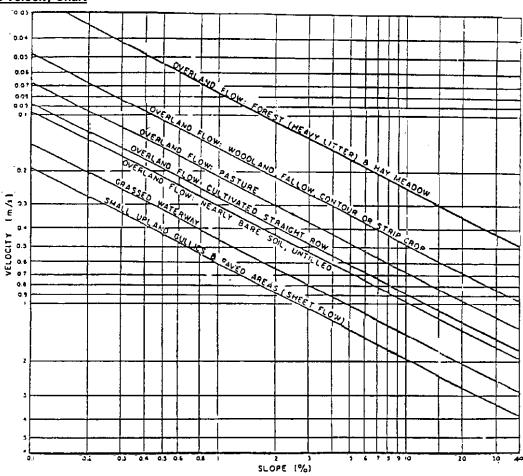


Figure A.5.2: Upland Method for Estimating Time of Concentration (SCS National Engineering Handbook, 1971)

PROJECT #: 123062 PROJECT NAME: 254 Argyle Avenue LOCATION: City of Ottawa



DATE PREPARED: March 28,2024 REVISED: MAY 17, 2024 REVISED: AUGUST 23, 2024

TABLE 2A: Existing Runoff Coefficient "C"

Area	"C"			
Total	0.68			
0.094				

#### **TABLE 2B: Exisitng Flows**

Outlet Options	Area (ha)	"C"	Tc (min)	Q <sub>2 Year</sub> (L/s)	Q <sub>ALLOW</sub> (L/s)	
Argyle Avenue Combined	0.094	0.68	10	13.6	13.6	

Time of Concentration Tc= 10 min Equations: Intensity (2 Year Event) 76.81 mm/hr I<sub>5</sub>= 104.19 Intensity (5 Year Event) mm/hr Intensity (100 Year Event) I<sub>100</sub>= 178.56 Where: mm/hr

100 year Intensity = 1735.688 / (Time in min + 6.014)  $^{0.820}$ 5 year Intensity =  $998.071 / \text{(Time in min + } 6.053)^{0.814}$ 2 year Intensity =  $732.951 / (Time in min + 6.199)^{0.810}$ 

Flow Equation Q = 2.78 x C x I x A

C is the runoff coefficient I is the rainfall intensity, City of Ottawa IDF A is the total drainage area

PROJECT #: 123062 PROJECT NAME: 254 Argyle Avenue LOCATION: City of Ottawa



DATE PREPARED: March 28,2024 REVISED: MAY 17, 2024 REVISED: AUGUST 23, 2024

TABLE 3A: Allowable Runoff Coefficient "C"

Area	"C"
Total	0.40
0.094	0.40

#### **TABLE 3B: Allowable Flows**

Outlet Options	Area (ha)	"C"	Tc (min)	Q <sub>2 Year</sub> (L/s)	Q <sub>ALLOW</sub> (L/s)	
Argyle Avenue Combined	0.094	0.40	10	8.0	8.0	

Time of Concentration 10 min Intensity (2 Year Event) 76.81 mm/hr I<sub>5</sub>= 104.19 Intensity (5 Year Event) mm/hr Intensity (100 Year Event) I<sub>100</sub>= 178.56 mm/hr

100 year Intensity = 1735.688 / (Time in min + 6.014)  $^{0.820}$ 5 year Intensity =  $998.071 / \text{(Time in min + } 6.053)^{0.814}$ 2 year Intensity =  $732.951 / (Time in min + 6.199)^{0.810}$ 

Equations: Flow Equation Q = 2.78 x C x I x A

Where:

C is the runoff coefficient I is the rainfall intensity, City of Ottawa IDF A is the total drainage area



TABLE 4A: Post-Development Runoff Coefficient "C" - A-01,R-01

			5 Year	· Event	100 Year Event		
Area	Surface	На	"C"	$C_{avg}$	"C" + 25%	*C <sub>avg</sub>	
Total	Hard	0.031	0.90		1.00		
0.094	Roof	0.063	0.90	0.90	1.00	1.00	
0.094	Soft	0.000	0.20		0.25		

#### TABLE 4B: 2 YEAR EVENT QUANTITY STORAGE REQUIREMENT - A-01,R-01

0.094 =Area (ha)

0.90 = C

Return Period	Time (min)	Intensity (mm/hr)	Flow Q (L/s)	Allowable Runoff (L/s)	Net Flow to be Stored (L/s)	Storage Req'd (m³)
	0	167.22	39.21	8.0	31.21	0.00
	5	103.57	24.28	8.0	16.28	4.88
2 YEAR	10	76.81	18.01	8.0	10.01	6.00
	15	61.77	14.48	8.0	6.48	5.83
	20	52.03	12.20	8.0	4.20	5.04

#### TABLE 4C: 5 YEAR EVENT QUANTITY STORAGE REQUIREMENT - A-01,R-01

0.094 =Area (ha)

0.90 = C

D /					Net Flow	Ctavass	
Return	Time	Intensity	Flow	Allowable	to be	Storage	
Period	(min)	(mm/hr)	Q (L/s)	Runoff (L/s)	Stored (L/s)	Req'd (m <sup>3</sup> )	
	5	141.18	33.10	8.0	25.10	7.53	
	10	104.19	24.43	8.0	16.43	9.86	
5 YEAR	15	83.56	19.59	8.0	11.59	10.43	
	20	70.25	16.47	8.0	8.47	10.16	
	25	60.90	14.28	8.0	6.28	9.42	

#### TABLE 4D: 100 YEAR EVENT QUANTITY STORAGE REQUIREMENT - A-01,R-01

40

0.094 =Area (ha) 1.00 = C

Net Flow Storage Return Time Intensity Flow Allowable to be (mm/hr) Period Q (L/s) Runoff (L/s) Stored (L/s) Req'd (m<sup>3</sup>) (min) 20 119.95 31.25 8.0 23.25 27.90 25 103.85 27.05 28.58 8.0 19.05 100 YEAR 30 91.87 23.93 8.0 15.93 28.68 21.51 19.58 35 82.58 8.0 13.51 28.37

75.15

Equations: Flow Equation Q = 2.78 x C x I x A Where:

C is the runoff coefficient I is the rainfall intensity, City of Ottawa IDF A is the total drainage area

Runoff Coefficient Equation  $C_5 = (A_{hard} \times 0.9 + A_{soft} \times 0.2)/A_{Tot}$  $C_{100} = (A_{hard} \times 1.0 + A_{soft} \times 0.25)/A_{Tot}$ 

11.58

27.78

8.0

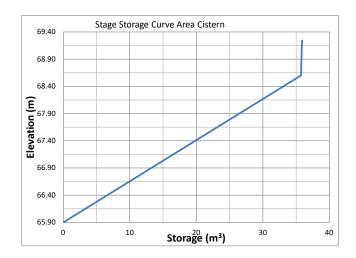


TABLE 4E: Structure information - A-01,R-01

Structures	Size Dia.(mm)	Area (m²)	T/G	Bottom of Tank
Tank	-	13.23	69.24	65.90

TABLE 4F: Storage Provided - A-01,R-01

TABLE 4F: Storage Provided - A-01,R-01											
Storag	Storage Table										
	System	Tank									
Elevation	Depth	Volume									
(m)	(m)	(m <sup>3</sup> )									
65.90	0.00	0.00									
66.000	0.10	1.32									
66.100	0.20	2.65									
66.200	0.30	3.97									
66.300	0.40	5.29									
66.400	0.50	6.61									
66.500	0.60	7.94									
66.600	0.70	9.26									
66.700	0.80	10.58									
66.800	0.90	11.91									
66.900	1.00	13.23									
67.000	1.10	14.55									
67.100	1.20	15.88									
67.200	1.30	17.20									
67.300	1.40	18.52									
67.400	1.50	19.84									
67.500	1.60	21.17									
67.600	1.70	22.49									
67.700	1.80	23.81									
67.800	1.90	25.14									
67.900	2.00	26.46									
68.000	2.10	27.78									
68.100	2.20	29.11									
68.200	2.30	30.43									
68.300	2.40	31.75									
68.400	2.50	33.07									
68.500	2.60	34.40									
68.600	2.70	35.72									
68.700	2.80	35.75									
68.800	2.90	35.78									
68.900	3.00	35.81									
69.000	3.10	35.83									
69.100	3.20	35.86									
00.000	0.00	05.00									



Top of Tank

Top of Grate

TABLE 4G: Cistern Sizing Information - A-01,R-01

3.30 3.34

69.200 69.240

Control Device					
		Volume			Outlet Dia.
Design Event	Flow	Required	Depth	Elevation	(mm)
1:2 year	8.00	6.00	0.45	66.35	250
1:5 Year	8.00	10.43	0.79	66.69	250
1:100 Year	8.00	28.68	2.17	68.07	250

35.89 35.90

DATE PREPARED: March 28,2024 REVISED: MAY 17, 2024 REVISED: AUGUST 23, 2024



Table 5: Post-Development Stormwater Management Summary

Table 5: Post-D	Table 5: Post-Development Stormwater Management Summary														
						2 Year Storm Event			5 Year Storm Event			100 Year Storm Event			
Area ID	Area (ha)	1:5 Year Weighted Cw	1:100 Year Weighted Cw	Control Device	Outlet Location	Release (L/s)	Ponding Depth (m)	Req'd Vol (cu.m)	Release (L/s)	Ponding Depth (m)	Req'd Vol (cu.m)	Release (L/s)	Ponding Depth (m)	Req'd Vol (cu.m)	Max. Vol. Provided (cu.m.)
					Argyle										
A-01,R-01	0.094	0.90	1.00	Pump	Avenue	8.0	0.450	6.00	8.0	0.790	10.43	8.0	2.170	28.68	35.72
Post-Developm	Post-Development Flow		8.0	-	6.0	8.0	-	10.4	8.0	-	28.7	35.7			
Total Allowable	Release	Rate				8.0			8.0			8.0			