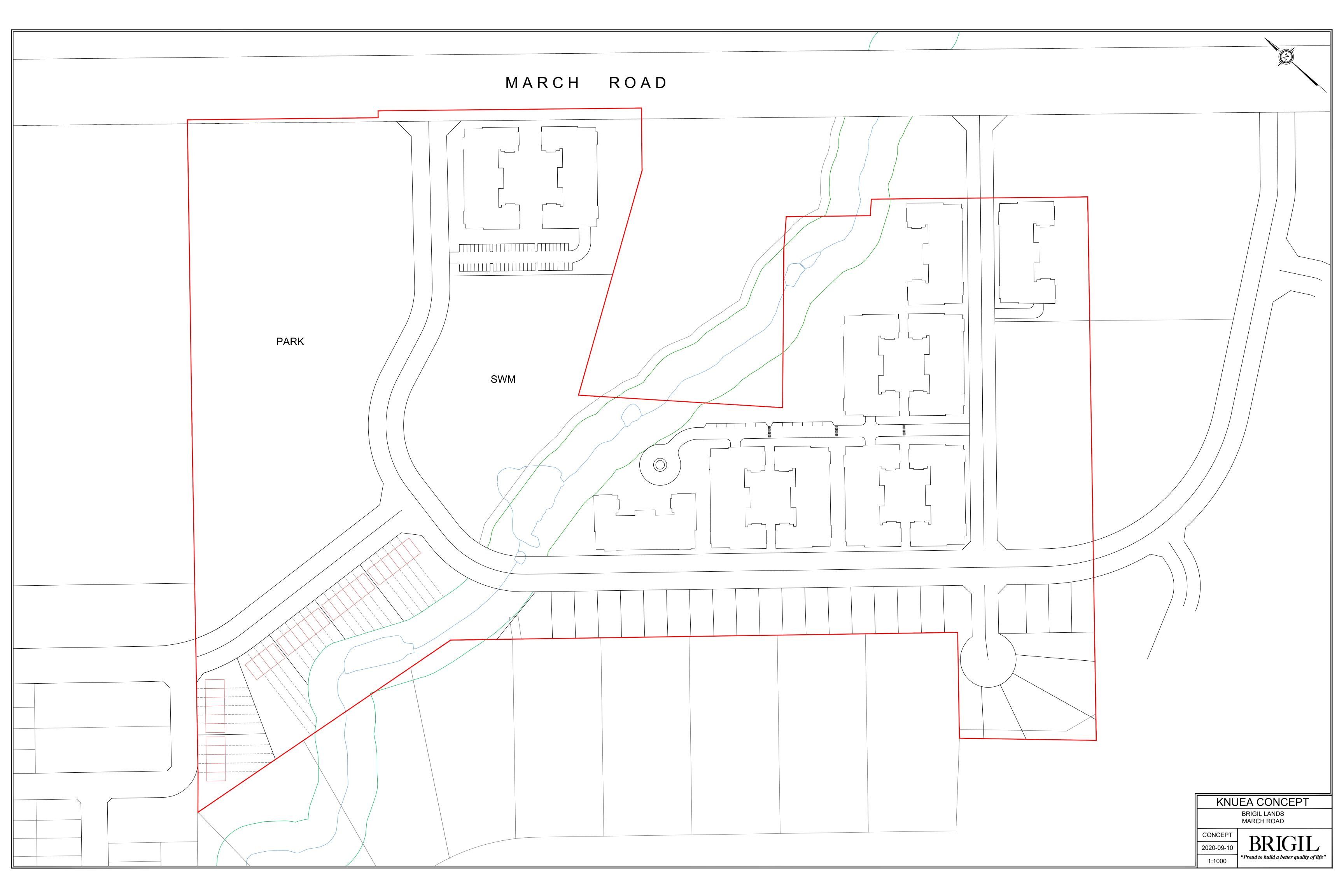
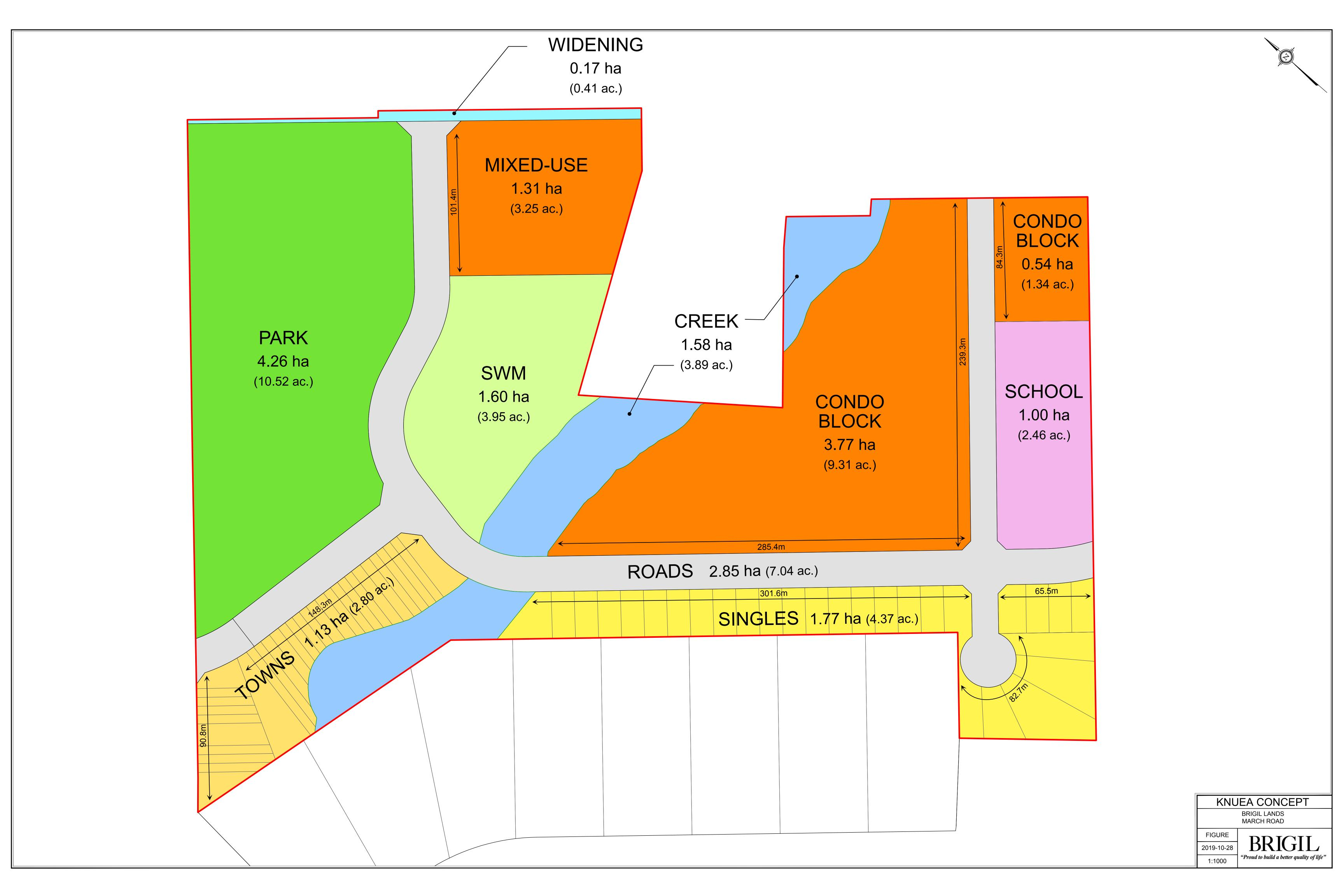
APPENDIX A

Figures



www.mckinleyenvironmental.com





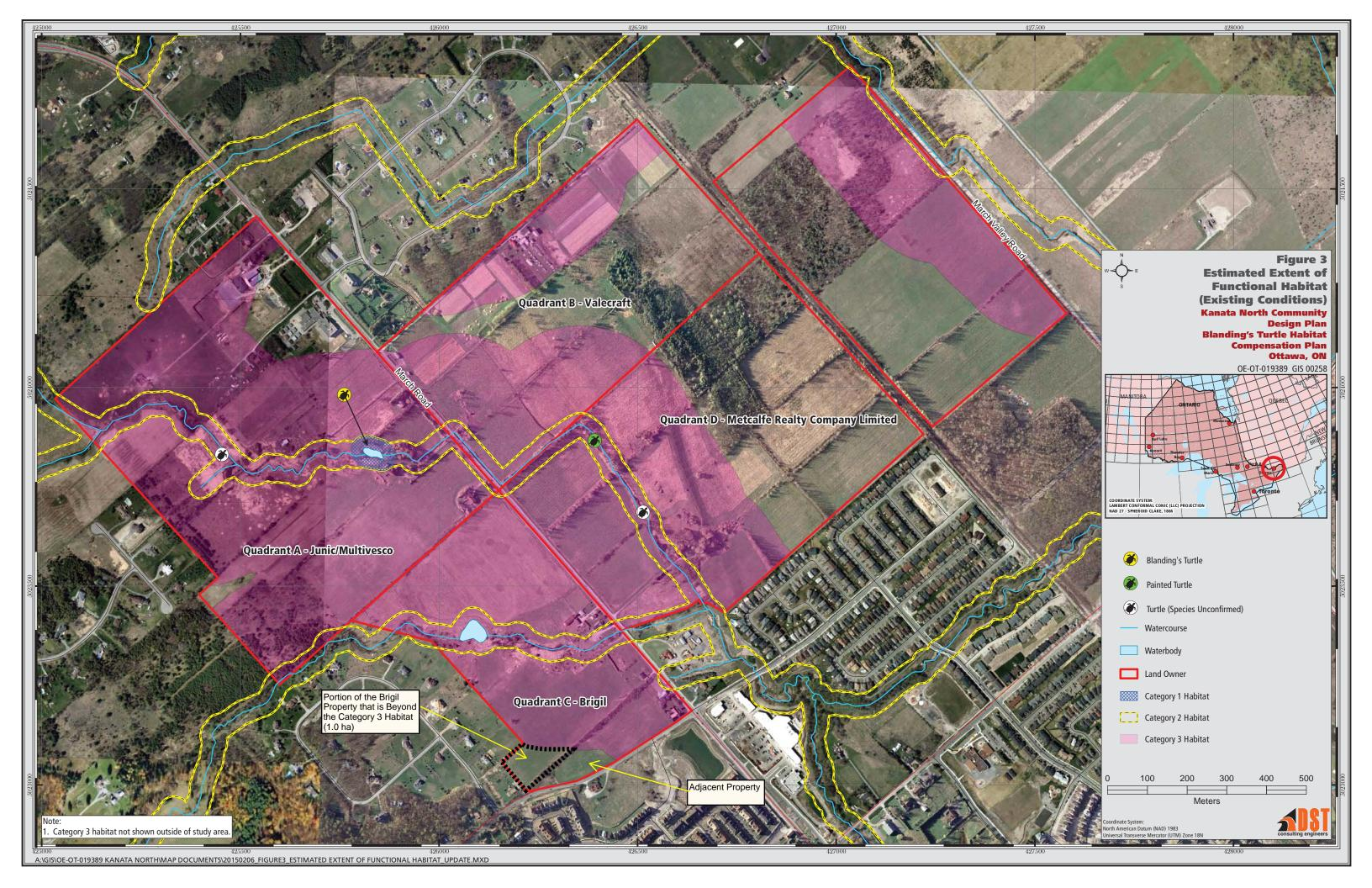
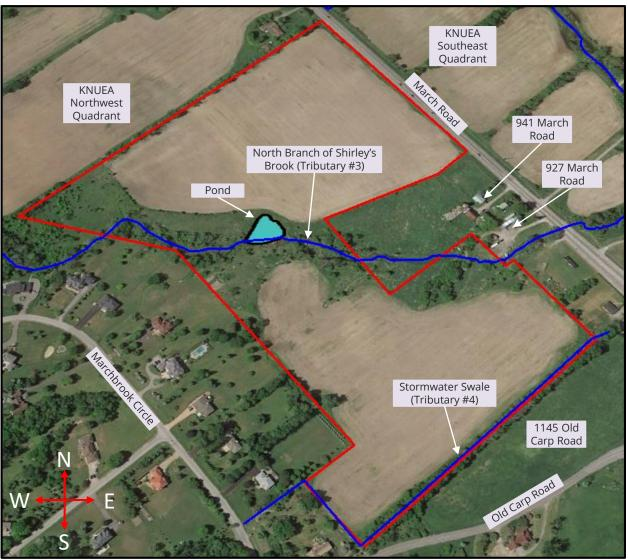




FIGURE 1: SITE OVERVIEW

Brigil Kanata North Development Endangered Species Act Submission



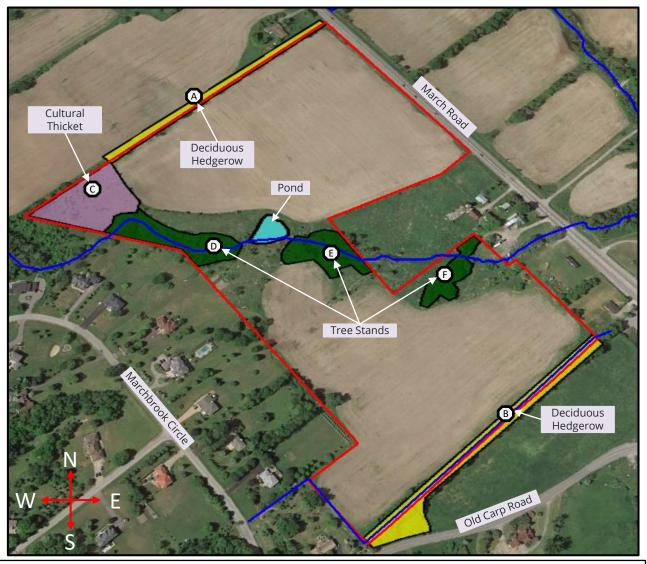
Please Note: This is not a legal land survey. All dimensions and locations are shown as approximate.

- Site Boundary - Tributaries of Shirley's Brook



FIGURE 2: TREED HABITATS

Brigil Kanata North Development Endangered Species Act Submission



Please Note: This is not a legal land survey. All dimensions and locations are shown as approximate.



FIGURE 3: OPEN HABITATS

Brigil Kanata North Development Endangered Species Act Submission

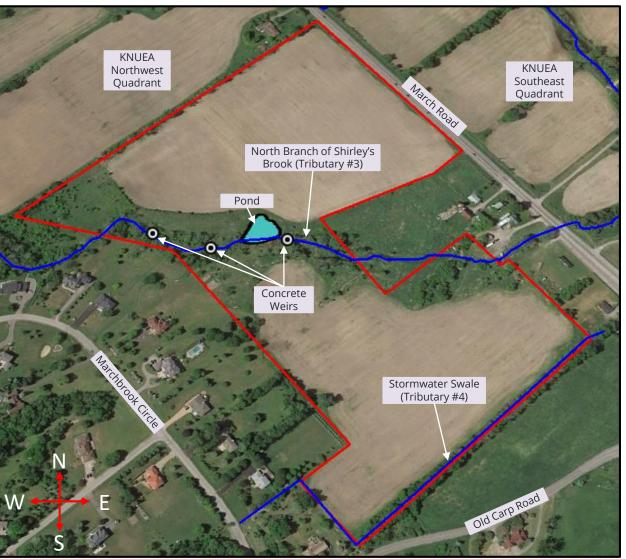


Please Note: This is not a legal land survey. All dimensions and locations are shown as approximate.



FIGURE 4: AQUATIC HABITATS

Brigil Kanata North Development Endangered Species Act Submission



Please Note: This is not a legal land survey. All dimensions and locations are shown as approximate.



FIGURE 5: BIRD SURVEY POINTS

Brigil Kanata North Development Endangered Species Act Submission



Please Note: This is not a legal land survey. All dimensions and locations are shown as approximate.



FIGURE 6: COLLAPSING BARN LOCATION

Brigil Kanata North Development Endangered Species Act Submission

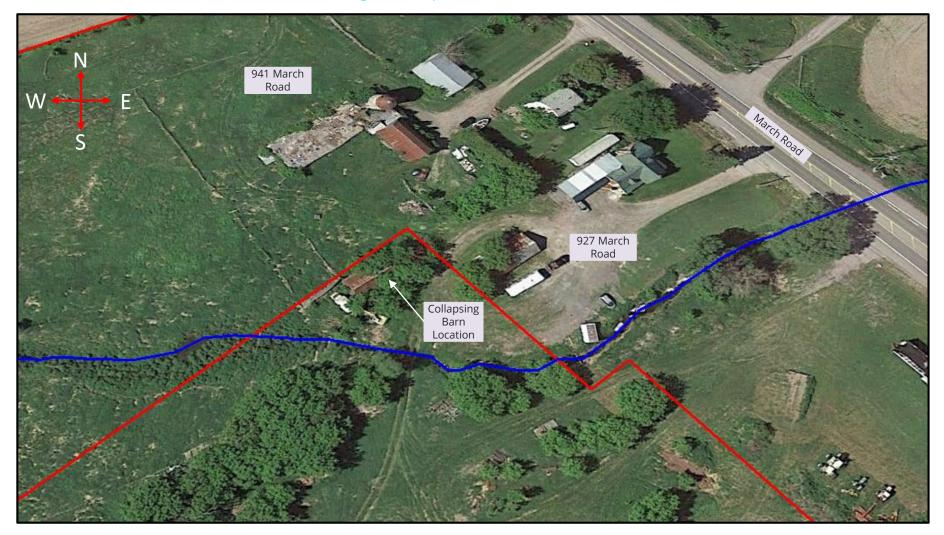
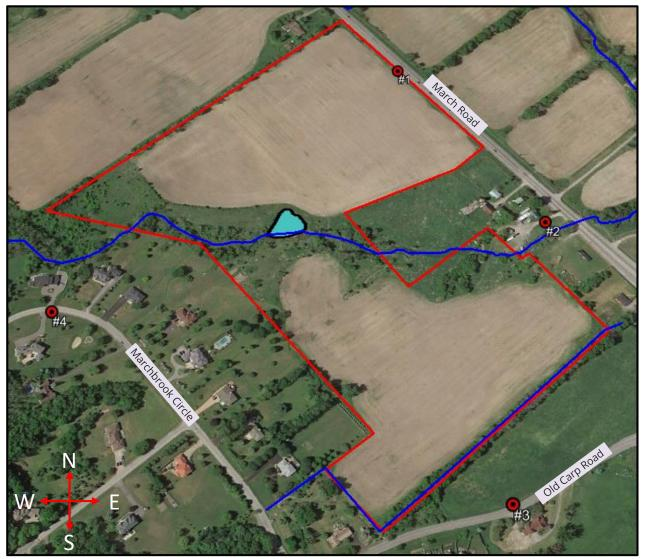




FIGURE 7: WPWI SURVEY POINTS

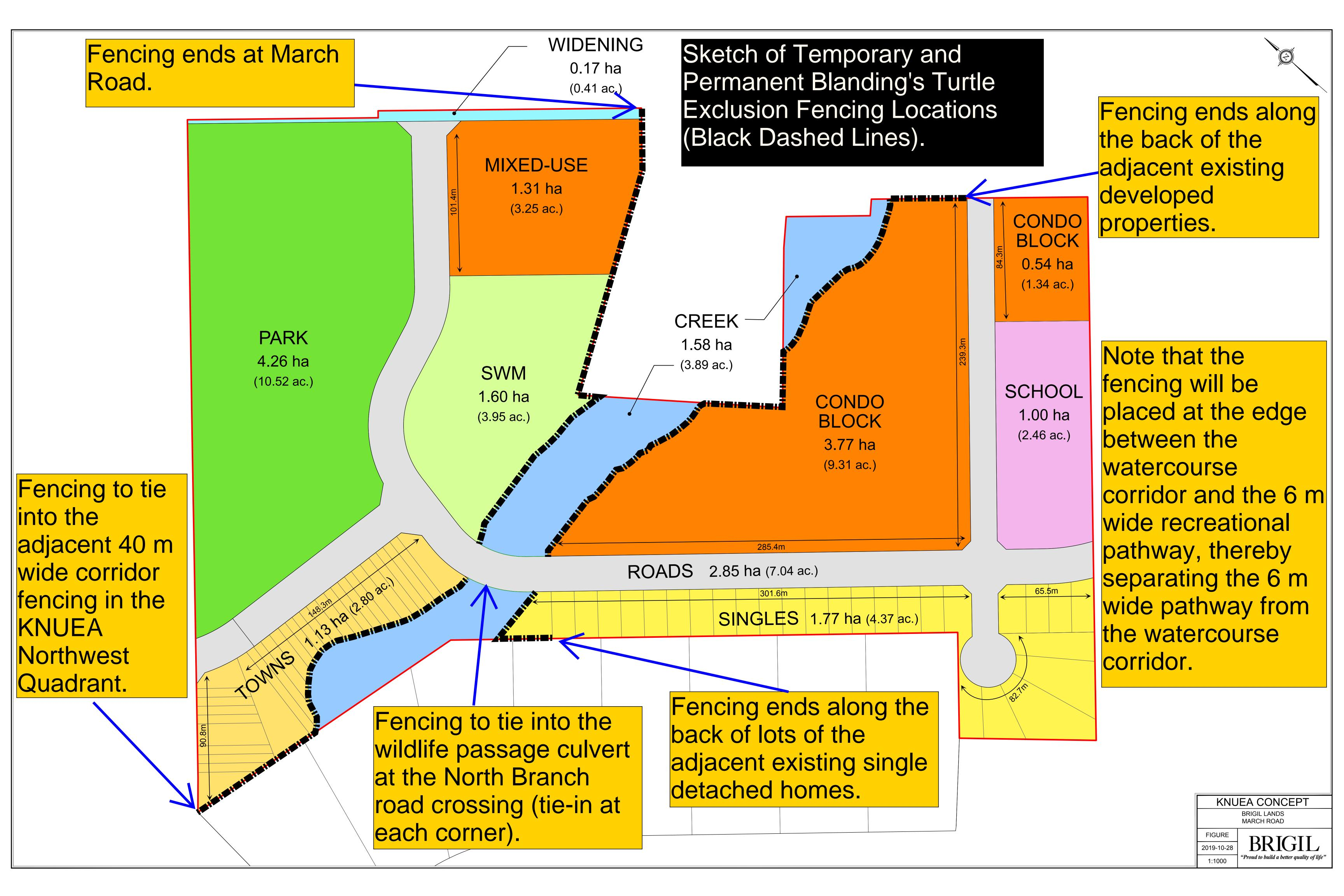
Brigil Kanata North Development Endangered Species Act Submission



Please Note: This is not a legal land survey. All dimensions and locations are shown as approximate.

- Site Boundary - Tributaries of Shirley's Brook





APPENDIX B

Combined Information Gathering Form & Alternatives
Assessment Form References



City of Ottawa (2014) Natural Heritage System Overlay (West). Official Plan Schedule L3.

City of Ottawa (2015) Protocol for Wildlife Protection During Construction.

City of Ottawa (2020) Geo-Ottawa Municipal Mapping Site. Retrieved April 8th, 2020 at http://maps.ottawa.ca/geoottawa/

DST Consulting Engineers (DST) (2015) Kanata North Community Design Plan – Blanding's Turtle Habitat Compensation Plan.

Garlapow, R.M. (2007) Whip-poor-will Prey Availability and Foraging Habitat: Implications for Management in Pitch Pine / Scrub Oak Barrens Habitats. Master Dissertation, Univ. of Massachusetts, Amherst, Massachusetts.

Gunson, K., Seburn, D., Kintsch, J. & J. Crowley (2016) Best Management Practices for Mitigating the Effects of Roads on Amphibian and Reptile Species at Risk in Ontario.

Konze, K. and McLaren, M. (1998) Wildlife Monitoring Programs and Inventory Techniques for Ontario. NEST Technical Manual TM-009.

Lee, Harold (2008) Southern Ecological Land Classification Ecosystem Catalogue (2008 version).

McKinley Environmental Solutions (2020) Brigil Kanata North Development – Combined Environmental Impact Statement and Tree Conservation Report.

Muncaster Environmental Planning (MEP) (2016) Existing Conditions Natural Environment Features – Kanata North Urban Expansion Area.

Novatech Engineering Consultants (Novatech) (2016a) Kanata North Community Design Plan.

Novatech Engineering Consultants (Novatech) (2016b) Kanata North Community Design Plan – Environmental Management Plan.

Ontario Ministry of Natural Resources and Forestry (OMNRF) (1998) Ecological Land Classification for Southern Ontario: First Approximation and its Applications.



Ontario Ministry of Natural Resources and Forestry (OMNRF) (2010) OMNRF Natural Heritage Reference Manual for Natural Heritage Policies of the Provincial Policy Statement, 2005, Second Edition.

Ontario Ministry of Natural Resources and Forestry (OMNRF) (2011a) Survey Methodology under the Endangered Species Act: Dolichonyx oryzivorus (Bobolink).

Ontario Ministry of Natural Resources and Forestry (OMNRF) (2011b) Bats and Bat Habitats: Guidelines for Wind Power Projects.

Ontario Ministry of Natural Resources and Forestry (OMNRF) (2014a) General Habitat Description for Blanding's Turtle.

Ontario Ministry of Natural Resources and Forestry (OMNRF) (2014b) Significant Wildlife Habitat Mitigation Support Tool.

Ontario Ministry of Natural Resources and Forestry (OMNRF) (2014c) General Habitat Description for the Eastern Whip Poor Will.

Ontario Ministry of Natural Resources and Forestry (OMNRF) (2014d) Draft Survey Protocol for Eastern Whip Poor Will.

Ontario Ministry of Natural Resources and Forestry (OMNRF) (2014e) General Habitat Description for Bobolink.

Ontario Ministry of Natural Resources and Forestry (OMNRF) (2014f) General Habitat Description for Eastern Meadowlark.

Ontario Ministry of Natural Resources and Forestry (OMNRF) (2020) Natural Heritage Information Center. Retrieved April 8th, 2020 at http://nhic.mnr.gov.on.ca/

Paterson Group (2013) Consolidated Preliminary Geotechnical Investigation – Kanata North Urban Expansion Area Community Development Plan.

Species at Risk Ontario (SARO) (2020) Species at Risk Ontario. Retrieved April 8th, 2020 at http://www.ontario.ca/environment-and-energy/species-risk-ontario-list

