SITE SERVICING & STORMWATER MANAGEMENT REPORT 1047 RICHMOND ROAD



Project No.: CCO-22-2242

Prepared for:

Fengate 2275 Upper Middle Rd. E., Suite 700 Oakville, ON L6H 0C3

Prepared by:

Egis Canada 115 Walgreen Road Carp, ON K0A 1L0

August 30, 2024



Table of Content

1.0	PROJECT DESCRIPTION	1
1.1	Purpose	1
1.2	Site Description	1
1.3	Proposed Development and Statistics	2
1.4	Existing Conditions and Infrastructure	2
1.5	Approvals	2
2.0	BACKGROUND STUDIES, STANDARDS, AND REFERENCES	3
2.1	Background Reports / Reference Information	3
2.2	Applicable Guidelines and Standards	3
3.0	PRE-CONSULTATION SUMMARY	4
4.0	WATER SERVICING	5
4.1	Existing Watermain	5
4	.1.1 Richmond Road	5
4	.1.2 New Orchard Avenue N	5
4.2	Proposed Water Servicing	5
5.0	SANITARY SERVICING	8
5.1	Existing Sanitary Sewers	8
5.2	Proposed Sanitary Servicing	8
6.0	STORM SEWER SERVICING	10
6.1	Existing Storm Sewers	10
6	.1.1 New Orchard Avenue N	10
6	.1.2 Richmond Road	10
6.2	Proposed Storm Servicing	10
7.0	PROPOSED STORMWATER MANAGEMENT	11
7.1	Design Criteria and Methodology	11
7.2	Runoff Calculations	11



Pre-Development Drainage	. 12
Post-Development Drainage	. 12
Quantity Control	. 13
Quality Control	. 14
EROSION AND SEDIMENT CONTROL	.15
Temporary Measures	. 15
Permanent Measures	
SUMMARY	. 16
RECOMMENDATIONS	.17
STATEMENT OF LIMITATIONS	.18
	Post-Development Drainage Quantity Control

Figures

Appendix A: Site Location Plan

Appendix B: City of Ottawa Pre-Consultation Notes

Appendix C: Watermain Calculations

Appendix D: Sanitary Calculations

Appendix E: Pre-Development Drainage Plan

Appendix F: Post-Development Drainage Plan

Appendix G: Stormwater Management Calculations

Appendix H: City of Ottawa Design Checklist



1.0 PROJECT DESCRIPTION

1.1 Purpose

Egis Canada (Egis) has been retained by Fengate to prepare this Site Servicing and Stormwater Management Report in support of the Site Plan Control process for the development located at 1047 Richmond Road within the City of Ottawa.

The main purpose of this report is to present a servicing design for the development in accordance with the recommendations and guidelines provided by the City of Ottawa (City), the Rideau Valley Conservation Authority (RVCA), and the Ministry of the Environment, Conservation and Parks (MECP). This report will address the water, sanitary, and storm sewer servicing for the development, ensuring that the available existing services will adequately service the proposed development.

This report should be read in conjunction with the following drawings:

- CCO-22-2242, C101 Lot Grading, Drainage, Erosion, and Sediment Control Plan
- CCO-22-2242, C102 Site Servicing Plan
- CCO-22-2242, PRE Pre-Development Drainage Area Plan (Appendix E)
- CCO-22-2242, POST Post-Development Drainage Area Plan (Appendix F)

1.2 Site Description

ORON MENN ORCHARD ANE MATTER STATES OF THE S

Figure 1: Site Map





The subject property, herein referred to as the site, is located at 1047 Richmond Road within the Bay Ward. The site covers approximately **0.91 ha** and is located at the northeast corner of the Richmond Road and New Orchard Avenue North intersection. The site is zoned for Traditional Mainstreet use (TM). See Site Location Plan in Appendix A for more details.

1.3 Proposed Development and Statistics

The proposed development consists of a phased mixed-use development. The Phase 1 development proposes a 36-storey mixed-use building containing 423 residential units and 749.4 m² of commercial space. Drive aisles will be provided throughout the site and parking provided via an underground parking garage with access from New Orchard Avenue N. Refer to the *Site Plan* prepared by RLA and included in *Appendix B* for further details.

1.4 Existing Conditions and Infrastructure

The site is currently developed as a car dealership with a large asphalt parking area. Based on available mapping, the existing building appears to be serviced by the municipal infrastructure within Richmond Road.

Sewer and watermain mapping collected from the City of Ottawa indicate that the following services exist across the property frontages within the adjacent municipal rights-of-way(s):

RICHMOND ROAD

- 203 mm diameter CI watermain, a
- 225 mm diameter concrete sanitary sewer tributary to the West Nepean Collector, and a
- 1050 mm diameter concrete storm sewer tributary outlets at the Ottawa River.

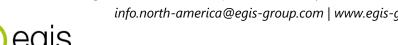
➤ NFW ORCHARD AVENUE NORTH

- 203/152 mm diameter cast iron watermain, a
- 300 mm diameter concrete sanitary sewer tributary to the West Nepean Collector, and a
- 675-1050 mm diameter concrete storm sewer tributary outlets at the Ottawa River.

1.5 Approvals

The proposed development is subject to the City of Ottawa site plan control approval process. Site plan control requires the City to review, provide concurrence and approve the engineering design package. Permits to construct can be requested once the City has issued a site plan agreement.

An Environmental Compliance Approval (ECA) through the Ministry of Environment, Conservation and Parks (MECP) is not anticipated to be required since the proposed storm sewer system services one parcel of land, does not propose industrial use, and does not outlet to a combined sewer.





2.0 BACKGROUND STUDIES, STANDARDS, AND REFERENCES

2.1 Background Reports / Reference Information

Background studies have been completed for the proposed development, which include the City of Ottawa's asbuilt drawings, a topographical survey, and a geotechnical report.

As-built drawings of existing services, provided by the City of Ottawa Information Centre, within the vicinity of the proposed site were reviewed in order to identify infrastructure available to service the proposed development.

The following reports have previously been completed and are available under separate cover:

- A topographic survey (#21985-21) of the site was completed by Annis, O'Sullivan, Vollebekk Ltd. and dated October 25, 2023.
- > The Site Plan (#2405) was prepared by RLA Architecture and dated September 3, 2024 (Site Plan).

2.2 Applicable Guidelines and Standards

City of Ottawa:

- ◆ Ottawa Sewer Design Guidelines, City of Ottawa, SDG002, October 2012. (**Ottawa Sewer Guidelines**)
 - Technical Bulletin ISTB-2014-01 City of Ottawa, February 2014. (ISTB-2014-01)
 - Technical Bulletin PIEDTB-2016-01 City of Ottawa, September 2016. (PIEDTB-2016-01)
 - Technical Bulletin ISTB-2018-01 City of Ottawa, January 2018. (ISTB-2018-01)
 - Technical Bulletin ISTB-2018-04 City of Ottawa, March 2018. (ISTB-2018-04)
 - Technical Bulletin ISTB-2019-02 City of Ottawa, February 2019. (ISTB-2019-02)
- Ottawa Design Guidelines Water Distribution City of Ottawa, July 2010. (Ottawa Water Guidelines)
 - Technical Bulletin ISD-2010-2 City of Ottawa, December 15, 2010. (ISD-2010-2)
 - Technical Bulletin ISDTB-2014-02 City of Ottawa, May 2014. (ISDTB-2014-02)
 - Technical Bulletin ISTB-2018-02 City of Ottawa, March 2018. (ISTB-2018-02)
 - Technical Bulletin ISTB-2021-03 City of Ottawa, August 2021. (ISTB-2021-03)

Ministry of Environment, Conservation and Parks:

- Stormwater Planning and Design Manual, Ministry of the Environment, March 2003. (MECP Stormwater Design Manual)
- ◆ Design Guidelines for Sewage Works, Ministry of the Environment, 2008. (MECP Sewer Design Guidelines)



Other:

♦ Water Supply for Public Fire Protection, Fire Underwriters Survey, 2020. (*FUS Guidelines*)

3.0 PRE-CONSULTATION SUMMARY

A pre-consultation meeting was conducted on June 13, 2024, to discuss the proposed development. Specific design parameters to be incorporated within this design include the following:

- Pre-development and post-development flows shall be calculated using a calculated time of concentration (Tc) or 10 minutes.
- Control 5 through 100-year post-development flows to the 2-year pre-development flows with a combined C value to a maximum of 0.50.
- Quality control is required to be provided for this site (80% TSS Removal).

The notes from the City of Ottawa can be found in *Appendix B*.



4.0 WATER SERVICING

4.1 Existing Watermain

The site is located within the 1W pressure zone, as per the Water Distribution System mapping included in Appendix C. The following subsections outline the water infrastructure that exists within Richmond Road and New Orchard Avenue N.

4.1.1 Richmond Road

There is an existing 203 mm diameter watermain within Richmond Road. Based on the City of Ottawa mapping, the existing building is currently serviced by this watermain. In addition, there is an existing fire hydrant fronting the site along Richmond Road.

4.1.2 New Orchard Avenue N

There is an existing 203 mm diameter PVC watermain within New Orchard Avenue N. Approximately 79 m north of Richmond Road, the municipal system transitions from a 203 mm diameter watermain to a 152 mm diameter watermain. The watermain stops short of the 1220 mm diameter transmission main at the north end of New Orchard Ave N. In addition, there are two existing fire hydrants fronting the site along New Orchard Ave N.

4.2 Proposed Water Servicing

Following Section 4.3.1 of the guidelines, service areas with a basic day demand greater than 50 m3/day require a redundant connection to the municipal system. The redundancy is proposed to be provided via multiple water services separated by an isolation valve.

New 152 mm diameter water services connected to the 203 mm diameter watermain within New Orchard Avenue N proposed to service the Phase 1 development. The water services will contain water valves located at the property line. The water services are designed to have a minimum of 2.4 m cover.

The Fire Underwriters Survey 2020 (FUS) method was utilized to determine the required fire flow for the site. The 'C' factor (type of construction) for the FUS calculation was determined to be 0.8 (non-combustible type). The total floor area ('A' value) for the FUS calculation was determined to be 7,068.3 m². The results of the calculations yielded a required fire flow of 7,000 L/min. A fire flow of 9,000 L/min was calculated using the Ontario Building Code (OBC) criteria. The detailed calculations for the FUS and OBC can be found in Appendix C.

The water demands for the proposed building have been calculated to adhere to the Ottawa Design Guidelines – Water Distribution manual and can be found in Appendix C. The results have been summarized in *Table 1*, below.



Table 1: Water Supply Design Criteria and Water Demands

Site Area	0.51 ha (Phase 1)
Residential	280 L/person/day
Maximum Daily Peaking Factor	2.5 x avg day
Maximum Hour Peaking Factor	5.5 x avg day
Average Day Demand (L/s)	2.71
Maximum Daily Demand (L/s)	6.62
Peak Hourly Demand (L/s)	14.46
FUS Fire Flow Requirement (L/s)	116.7 (7,000 L/min)
OBC Fire Flow Requirement (L/s)	150 (9,000 L/min)

The City provided the estimated water pressures during the average day scenario, peak hour scenario and the max day plus fire flow scenarios for the demands indicated by the correspondence in Appendix C. The resulting pressures for the boundary conditions results are shown in *Table 2*, below.

Table 2: Boundary Conditions Results

Scenario	Proposed Demands (L/s)	Connection HGL (m H₂O)*/kPa
Average Day Demand	2.71	53.9 / 528.8
Max Daily + Fire Flow Demand (FUS)	6.62 + 116.7 = 123.29	29.3 / 287.4
Max Daily + Fire Flow Demand (OBC)	6.62 + 150 = 156.62	18.7 / 183.4
Peak Hour Demand	14.46	46.3 / 454.2

The normal operating pressure range is anticipated to be 454 kPa to 529 kPa and will not be less than 275 kPa (40 psi) or exceed 689 kPa (100 psi). The proposed watermains will meet the minimum required 20 psi (140 kPa) from the **Ottawa Water Guidelines** at the ground level under maximum day demand and fire flow conditions.



To confirm the adequacy of fire flow to protect the proposed development, public fire hydrants within 150 m of the proposed building were analyzed per City of Ottawa *ISTB 2018-02* Appendix I Table 1. Based on City guidelines (*ISTB-2018-02*), the existing hydrants can provide adequate fire protection to the proposed development. The results are summarized in *Table 3*, below.

Table 3: Fire Protection Confirmation

Building	Fire Flow Demand (L/min)	Fire Hydrant(s) within 75m (5,700 L/min)	Fire Hydrant(s) within 150m (3,800 L/min)	Combined Fire Flow (L/min)
1047 Richmond Rd	7,000 L/min – FUS 9,000 L/min – OBC	4 public	1 public	26,600



5.0 SANITARY SERVICING

5.1 Existing Sanitary Sewers

There is an existing 225 mm diameter sanitary sewer within Richmond Road and an existing 300 mm diameter sanitary sewer within New Orchard Drive available to service the site. Both sanitary sewers are tributary to the same outlet, the West Nepean Collector, at the north end of New Orchard Avenue N.

5.2 Proposed Sanitary Servicing

A new 200 mm diameter gravity sanitary service for the Phase 1 building will be connected to the existing 300 mm diameter sanitary sewer within New Orchard Drive N. The Phase 2 development is anticipated to be serviced via the 225 mm diameter sanitary sewer within Richmond Road, as illustrated by drawing C102. The sanitary service will be complete with an internal sampling port for flow monitoring. Refer to drawing C102 for a detailed servicing layout.

Table 4: Sanitary Design Criteria

Design Parameter	Value
Site Area	0.51 ha
Residential	280 L/person/day
Residential Peaking Factor	3.29
Institutional/Commercial Peaking Factor	1.0
Extraneous Flow Allowance	0.33 L/s/ha

Table 5, below, summarizes the estimated wastewater flow from the proposed development. Refer to Appendix D for detailed calculations.

Table 5: Summary of Estimated Sanitary Flow

Design Parameter	Total Flow (L/s)
Total Estimated Average Dry Weather Flow	2.74
Total Estimated Peak Dry Weather Flow	8.59
Total Estimated Peak Wet Weather Flow	8.73



Site Servicing & Stormwater Management Report 1047 Richmond Road

CCO-22-2242

The proposed 200 mm diameter gravity sanitary service will be installed with a minimum full flow target velocity (cleansing velocity) of 0.6 m/s and a full flow velocity of not more than 3.0 m/s. The capacity of the laterals is 48.4 L/s at a proposed slope of 2.0%. Therefore, the building services are sufficiently sized to accommodate the development. Refer to Appendix D for the sanitary sewer design sheets.

City staff were contacted on August 21, 2024, to review proposed wastewater flows from the site and advise if there were any downstream constraints. City staff confirmed on August 28th, 2024, that there were no concerns with the municipal system based on a contemplated flow of 10.02 L/s. The proposed flow has since been decreased to 8.73 L/s, therefore, the municipal system has the capacity for the proposed Phase 1 development. Correspondence with City Staff is included in *Appendix D*.



6.0 STORM SEWER SERVICING

6.1 Existing Storm Sewers

Stormwater runoff from the site is currently tributary to the Ottawa River within the Ottawa Central sub-watershed. The following subsections outline the storm infrastructure that exists within New Orchard Avenue N and Richmond Road.

6.1.1 New Orchard Avenue N

There is an existing 675 mm diameter storm sewer located within New Orchard Drive. The storm sewer slopes to the north and discharges directly into the Ottawa River approximately 300 m downstream.

6.1.2 Richmond Road

There is an existing 1050 mm diameter storm sewer located within Richmond Road. The storm sewer slopes to the west and connects to New Orchard Avenue N.

6.2 Proposed Storm Servicing

A new 250 mm storm service will be extended from the existing 675 mm diameter storm sewer within New Orchard Avenue N. Drainage collected via area drains, trench drains, or roof drains within the Phase 1 limits will be directed to an internal cistern. Drainage within the Phase 2 limits is anticipated to be directed to an internal cistern and will be determined at the time of detailed design. The Phase 1 cistern will provide flow attenuation to the specified release rate in Section 7.0.

Foundation drainage is proposed to be connected to the 250mm storm service downstream of any cistern controls.

See CCO-22-2242 - POST and Storm Sewer Design Sheet in Appendix F of this report for more details. The Stormwater Management design for the subject property will be outlined in Section 6.0.



7.0 PROPOSED STORMWATER MANAGEMENT

7.1 Design Criteria and Methodology

Stormwater management for the proposed site will be maintained through positive drainage away from the proposed building and collected by area and trench drains. The storm system will capture the rooftop and atgrade runoff and direct the flow to internal cisterns within each building. The restricted flow will be released into a proposed storm service connected to the 675 mm storm sewer located within New Orchard Avenue N. The emergency overland flow route for the proposed site will be directed northwest towards New Orchard Ave N.

In summary, the following design criteria have been employed in developing the stormwater management design for the site as directed by the RVCA and City:

Quality Control

• Quality control to an enhanced level of treatment is required.

Quantity Control

• Post-development flow 5/100-year to be restricted to match the 2-year pre-development flow with a maximum C value of 0.50.

7.2 Runoff Calculations

Runoff calculations presented in this report are derived using the Rational Method, given as:

$$Q = 2.78CIA_{(L/s)}$$

Where: C = Runoff coefficient

= Rainfall intensity in mm/hr (City of Ottawa IDF curves)

A = Drainage area in hectares

It is recognized that the Rational Method tends to overestimate runoff rates. As a result, the conservative calculation of runoff ensures that any SWM facility sized using this method is expected to function as intended.

The following coefficients were used to develop an average C for each area:

Roofs/Concrete/Asphalt	0.90
Gravel	0.60
Undeveloped and Grass	0.20

As per the City of Ottawa - Sewer Design Guidelines, the 5-year balanced 'C' value must be increased by 25% for a 100-year storm event to a maximum of 1.0.



115 Walgreen Road, R.R.3. Carp, ON K0A 1L0 | T. 613-836-2184 | F. 613-836-3742 info.north-america@egis-group.com | www.egis-group.com As per the pre-consultation meeting with the City of Ottawa, the time of concentration (Tc) used for post-development flows shall be calculated using the pre-development Tc or a maximum Tc of 10 minutes.

7.3 Pre-Development Drainage

It has been assumed that the site contains no stormwater management controls for flow attenuation. The estimated pre-development peak flows for the 5, and 100-year events are summarized below in *Table 7*. See CCO-22-2242 - *PRE* in Appendix E and Appendix G for calculations.

Q **Drainage** Area (L/s)Area (ha) 5-Year 100-Year Α1 0.506 132.02 251.38 A2 0.400 103.23 196.64 **Total** 0.907 235.25 448.02

Table 6: Pre-Development Runoff Summary

7.4 Post-Development Drainage

The proposed site drainage limits are demonstrated in the Post-Development Drainage Area Plan. See CCO-22-2242 - POST in Appendix F of this report for more details. A summary of the Post-Development Runoff Calculations can be found below.

Runoff Runoff 100-year 5-year Peak **Drainage** Area (ha) Coefficient Coefficient **Peak Flow** Flow (L/s) Area (2/5-Year) (100-Year) (L/s) 0.466 0.79 0.89 107.09 204.89 B1A B₁B 0.003 0.90 1.00 0.87 1.66 B₁C 0.038 0.63 0.71 6.91 13.35 B2A 0.83 0.92 85.61 0.357 163.51 B2B 0.003 0.90 1.00 0.72 1.37 B2C 0.040 0.57 0.65 6.66 12.93 0.907 207.85 397.72 Total

Table 7: Post-Development Runoff Summary

See Appendix G for calculations.



Runoff for areas B1A and B1B will be restricted via the internal Phase 1 cistern before flowing to the existing storm system within New Orchard Ave N. Runoff for area B1C will be unrestricted towards the right-of-ways and will be compensated for within areas with controls. Stormwater management for areas B2A-B2C have been estimated and will be confirmed during the Phase 2 detailed design. This quantity and quality control will be further detailed in Sections 7.5 and 7.6.

7.5 Quantity Control

Post-development drainage will be restricted to a maximum release rate of **96.80 L/s** for the entire site (**106.76 L/s/ha**). Reducing site flows will be achieved using flow restrictions within the internal cisterns and will create the need for onsite storage. Runoff from areas B1A to B1C and B2A to B2C will be restricted as shown in the table below.

100-year 100-year 100-year Peak 5-year Peak **Drainage Area** Area (ha) Storage **Storage** Flow (L/s) Flow (L/s) Required (m³) Available (m³) 0.466 B1A 35.12 39.21 120.8 120.8 B1B 0.003 B1C 0.038 6.91 13.35 **Phase 1 Total** 0.507 42.03 52.56 120.8 120.8 B2A 0.357 96.4 28.08 31.30 TBD B2B 0.003 B2C 6.66 12.93 0.040 120.8 + TBD 0.907 76.77 96.80 217.19=8 Total (Phase 2)

Table 8: Post-Development Runoff Summary

See Appendix G for calculations.

Runoff for areas B1A to B1B will be collected by area, trench, and roof drains within the Phase 1 limits and will be restricted using the internal cistern. Flow restriction will require $120.8 \, m^3$ of storage. Stormwater will be conveyed to the existing storm sewer within New Orchard Ave N via the proposed 250 mm storm service at a maximum release rate of $39.21 \, L/s$.

Runoff from area B1C will sheet drain without attenuation towards the right-of-ways.

Runoff for areas B2A to B2B will be collected by area, trench, and roof drains within the Phase 2 limits and is anticipated to be restricted within the Phase 2 internal cistern. Flow restriction will require approximately **96** m³ of storage. Stormwater will be conveyed to the existing storm sewer within Richmond Road via the contemplated 250 mm storm service at a maximum release rate of **31.30** L/s.



Site Servicing & Stormwater Management Report 1047 Richmond Road

CCO-22-2242

In the event that there is a rainfall event above the 100-year storm, or a blockage within the storm sewer system, an emergency overland flow route has been provided so that the stormwater runoff will be conveyed towards the northwest entrance at New Orchard Ave N.

7.6 Quality Control

Quality controls will be provided within the building via a Stormceptor OGS unit or an approved equivalent. Further details will be provided by mechanical.



8.0 EROSION AND SEDIMENT CONTROL

8.1 Temporary Measures

Before construction begins, temporary silt fence, straw bale or rock flow check dams will be installed at all natural runoff outlets from the property. These controls must be maintained throughout construction and inspection of sediment and erosion control will be facilitated by the Contractor or Contract Administration staff throughout the construction period.

Silt fences will be installed where shown on the final engineering plans, specifically along the downstream property limits. The Contractor, at their discretion or the instruction of the City, Conservation Authority or the Contract Administrator shall increase the quantity of sediment and erosion controls on-site to ensure that the site is operating as intended and no additional sediment finds its way off-site. The rock flow, straw bale & silt fence check dams and barriers shall be inspected weekly and after rainfall events. Care shall be taken to properly remove sediment from the fences and check dams as required. Fibre roll barriers are to be installed at all existing curb inlet catchbasins and filter fabric is to be placed under the grates of all existing catchbasins and manholes along the frontage of the site and any new structures immediately upon installation. The measures for the existing/proposed structures is to be removed only after all areas have been paved. Care shall be taken at the removal stage to ensure that any silt that has accumulated is properly handled and disposed of. Removal of silt fences without prior removal of the sediments shall not be permitted.

Although not anticipated, work through winter months shall be closely monitored for erosion along sloped areas. Should erosion be noted, the Contractor shall be alerted and shall take all necessary steps to rectify the situation. Should the Contractor's efforts fail to remediate the eroded areas, the Contractor shall contact the City and/or Conservation Authority to review the site conditions and determine the appropriate course of action. As the ground begins to thaw, the Contractor shall place silt fencing at all required locations as soon as ground conditions warrant. Please see the *Site Grading, Drainage Plan* and *Sediment & Erosion Control Plan* for additional details regarding the temporary measures to be installed and their appropriate OPSD references.

8.2 Permanent Measures

Rip-rap will be placed at all locations that have the potential for concentrated flow. The Contractor must ensure that the geotextile is keyed in properly to ensure runoff does not undermine the rip-rapped area. Additional rip rap is to be placed at erosion-prone locations as identified by the Contractor / Contract Administrator / City or Conservation Authority.

It is expected that the Contractor will promptly ensure that all disturbed areas receive topsoil and seed/sod and that grass be established as soon as possible. Any areas of excess fill shall be removed or levelled as soon as possible and must be located a sufficient distance from any watercourse to ensure that no sediment is washed out into the watercourse. As the vegetation growth within the site provides a key component to the control of sediment for the site, it must be properly maintained once established. Once the construction is complete, it will



be up to the landowner to maintain the vegetation and ensure that the vegetation is not overgrown or impeded by foreign objects.

9.0 **SUMMARY**

- The proposed development consists of a phased mixed-use development. The Phase 1 development proposes a 36-storey mixed-use building containing 423 residential units and 749.4 m² of commercial space.
- The Phase 1 development will be serviced via two 150mm water services connected to the 200mm diameter watermain within New Orchard Ave N. The Phase 2 development is anticipated to be serviced from Richmond Road.
- The Phase 1 development will be serviced via a 200mm diameter sanitary service connected to the 300mm diameter sanitary sewer within New Orchard Ave N. The Phase 2 development is anticipated to be serviced from Richmond Road.
- The Phase 1 development will be serviced via a 250mm diameter storm service connected to the 675mm diameter storm sewer within New Orchard Ave N. The Phase 2 development is anticipated to be serviced from Richmond Road.
- Storage for the 5- through 100-year storm events will be provided by an internal cistern to provide flow restriction on-site.
- Quality controls will be provided within the building via a Stormceptor OGS unit or an approved equivalent. Further details will be provided by mechanical.



10.0 RECOMMENDATIONS

Based on the information presented in this report, we recommend that the City of Ottawa approve this Site Servicing and Stormwater Management Report in support of the proposed 1047 Richmond Road.

This report is respectfully being submitted for approval.

Regards,

Egis Canada Ltd.



Alison Gosling, P.Eng. Project Engineer, Land Development T: 613.714.4629

E: alison.gosling@egis-group.com

det Tank

Robert D. Freel, P.Eng. Senior Project Manager, Land Development T: 613.714.6174

E: robert.freel@egis-group.com

 $w: ottawa \ 01\ project\ -\ proposals \ 2022\ jobs \ cco \ cco-22-2242\ -\ fengate\ -\ 1047\ richmond\ road \ 03\ -\ servicing \ report \ 2024.08.29\ _spc\ subm1 \ co-22-2242_servicing\ report\ -\ 2024-08-30.docx$



11.0 STATEMENT OF LIMITATIONS

This report was produced for the exclusive use of Fengate. The purpose of the report is to assess the existing stormwater management system and provide recommendations and designs for the post-construction scenario that are in compliance with the guidelines and standards from the Ministry of the Environment, Conservation and Parks, City of Ottawa and local approval agencies. Egis Canada reviewed the site information and background documents listed in Section 2.0 of this report. While the previous data was reviewed by Egis Canada and site visits were performed, no field verification/measures of any information were conducted.

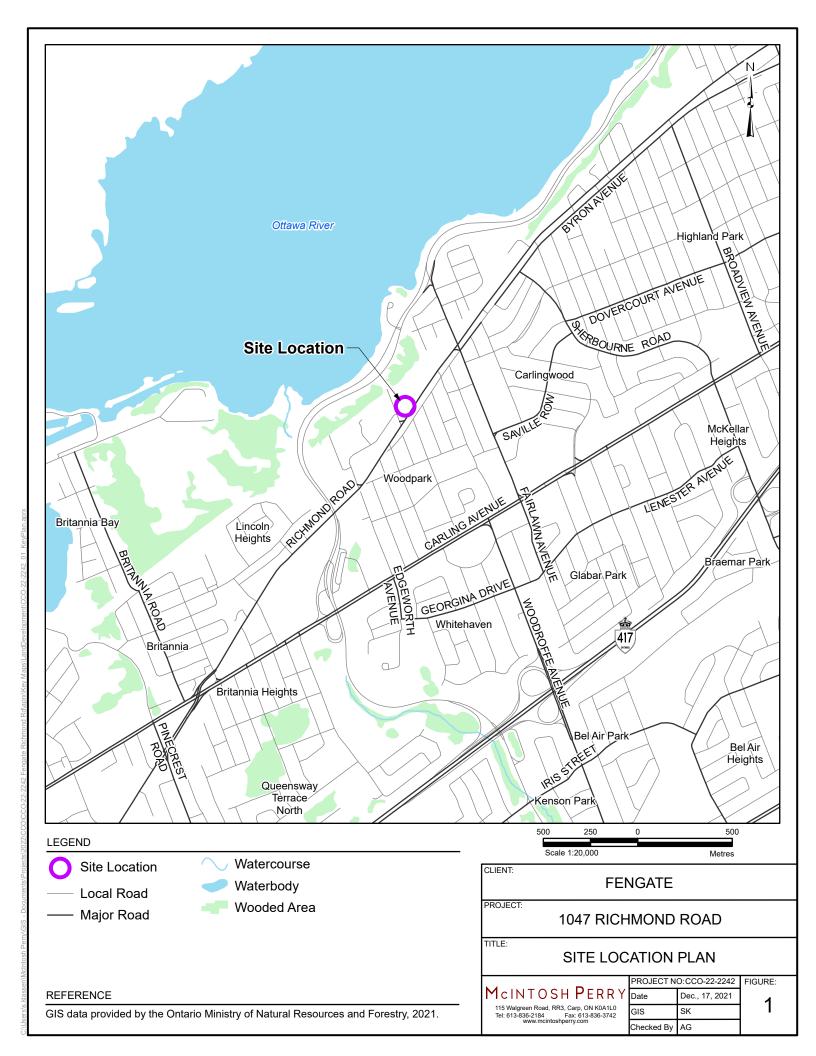
Any use of this review by a third party, or any reliance on decisions made based on it, without a reliance report is the responsibility of such third parties. Egis Canada accepts no responsibility for damages, if any, suffered by any third party as a result of decisions or actions made based on this review.

The findings, conclusions and/or recommendations of this report are only valid as of the date of this report. No assurance is made regarding any changes in conditions subsequent to this date. If additional information is discovered or becomes available at a future date, Egis Canada should be requested to re-evaluate the conclusions presented in this report, and provide amendments, if required.



APPENDIX A KEY PLAN





APPENDIX B BACKGROUND DOCUMENTS





File No.: PC2024-0163

June 13, 2024

Jillian Simpson Fotenn Planning + Design

Via email: simpson@fotenn.com

Subject: Pre-Consultation: Meeting Feedback

Proposed Site Plan Control Application – 1047 Richmond Road

Please find below information regarding next steps as well as consolidated comments from the above-noted pre-consultation meeting held on May 21, 2024.

Purpose of Meeting:

- Phase 1 Pre-consultation for a proposed application for Site Plan Control to permit the development of a high-rise mixed-use development.
- Tower A (Phase 1) is described as a 38-storey building, with a 3-storey podium, with 400 residential units and 600m2 of commercial space at grade.
- Tower B (Phase 2) is described as a 38-storey building, with a 4 storey podium.
 Approximately 400m2 of commercial space is shown along Richmond. The number of residential units in the Phase 2 is unknown.
- 1012 sq m of parkland is proposed at the southwest corner. 350m2 outdoor amenity area is proposed at the centre of the site.
- Vehicular access is proposed at the rear of the site, off New Orchard Avenue North. Approximately 250 vehicular parking spaces are proposed below grade.
- 427 bicycle parking spaces are proposed on site.

Pre-Consultation Preliminary Assessment

1 🗆 2 🗆 3 🗵 4 🗆 5 🗆

One (1) indicates that considerable major revisions are required while five (5) suggests that the proposal appears to meet the City's key land use policies and guidelines. This assessment is purely advisory and does not consider technical aspects of the proposal or in any way guarantee application approval.

Next Steps

1. A review of the proposal and materials submitted for the above-noted preconsultation has been undertaken. Please proceed to complete a Phase 3 Preconsultation Application Form and submit it together with the necessary studies and/or plans to planningcirculations@ottawa.ca.



- 2. In your subsequent pre-consultation submission, please ensure that all comments or issues detailed herein are addressed. A detailed cover letter stating how each issue has been addressed must be included with the submission materials. Please coordinate the numbering of your responses within the cover letter with the comment number(s) herein.
- 3. Please note, if your development proposal changes significantly in scope, design, or density before the Phase 3 pre-consultation, you may be required to complete or repeat the Phase 2 pre-consultation process.

Supporting Information and Material Requirements

- 1. The attached **Study and Plan Identification List** outlines the information and material that has been identified, during this phase of pre-consultation, as either required (R) or advised (A) as part of a future complete application submission.
 - a. The required plans and studies must meet the City's Terms of Reference (ToR) and/or Guidelines, as available on Ottawa.ca. These ToR and Guidelines outline the specific requirements that must be met for each plan or study to be deemed adequate.

Consultation with Technical Agencies

1. You are encouraged to consult with technical agencies early in the development process and throughout the development of your project concept. A list of technical agencies and their contact information is enclosed.

Planning:

Comments:

- 1. Official Plan (Volume 1) Policies
 - a. Transect Policy Area: Inner Urban; Designation: Mainstreet Corridor
 - i. High-rise development is permitted along Mainstreets in the Inner Urban Transect. A zoning by-law amendment was approved on the site establishing the build form permitted on site.
 - Richmond Road is identified as a Major Pathway for the Active
 Transportation Network, as shown on Schedule C3 and an Arterial Road on the Urban Road Network as shown on Schedule C4.
 - i. A City project is currently underway to redesign Richmond Road. The works are associated with the LRT Confederation Line extension. The design includes cycle tracks and connections to the future New Orchard Station. Please feel free to contact



<u>Jerico.Gapas@ottawa.ca</u> for regular updates and coordination as required.

- c. The site is located along the Development Zone of Influence as shown in Annex 2. See transportation comments.
- d. The site is within a Design Priority Area on Schedule C7A. See Urban Design comments.
- 2. The site is situated within the Sherbourne and New Orchard Secondary Plan.
 - a. The site is designated Station Area on Schedule A Designation Plan
 - b. Staff appreciate the aspects of the proposal that align with the direction provided in the Secondary Plan:
 - i. The proposal contains a mix of land uses, with a majority of ground floor space for retail or commercial uses.
 - ii. The proposal has no curb cuts for vehicular traffic from the mainstreet (Richmond Road).
 - iii. Parking is provided underground or internal to the site.
 - iv. Parkland conveyance is provided at the southwest corner of the site
 - v. A minimum 200 square metres of Privately Owned Public Space is provided.
 - c. Section 4, Policy 2 a) indicates that the 'tower should be set back from the podium faces and should be ariculated to break up building mass and allow sky view, sunlight, and transition towards abutting properties." Please re-introduce a tower setback from the lot lines abutting New Orchard and the future park.
 - d. Per the OLT decision, two towers of a maximum of 38 and 40 storeys are permited on the subject site. Both towers are currently contemplated at 38-storeys. Please introduce variation in building height.
 - e. On the next submission, please show the location of street trees. See Forestry comments below regarding New Orchard Ave as a 'Greenstreet'.
- 3. Please consider adding a pedestrian connection from the proposed parkland to the private amenity space. See also Parks comments below.
- 4. Planning staff will coordinate a meeting with Development Review, OC Transpo, LRT and Parks staff to discuss the location of the bus stop.



- 5. Section 37 requirements / Community Benefits Charge
 - a. The former Section 37 regime has been replaced with a "Community Benefits Charge", By-law No. 2022-307, of 4% of the land value. This charge will be required for ALL buildings that are 5 or more storeys and 10 or more units and will be required at the time of building permit unless the development is subject to an existing registered Section 37 agreement. Questions regarding this change can be directed to Ranbir.Singh@ottawa.ca.
- 6. Planning staff recommend a focussed discussion to review the Phasing of the project, and possible implications on zoning.

Urban Design

Submission Requirements:

- 7. Urban Design Brief is required. Please see attached customized Terms of Reference to guide the preparation.
 - a. The Urban Design Brief should be structured by generally following the headings highlighted under Section 3 – Contents of these Terms of Reference.
 - b. The following elements are particularly important for this development application.
 - i. Cross-sections to understand future streetscape conditions.
 - ii. Rationalization of landscape programming.
 - c. Please note that the Urban Design Brief will also serve as the submission to the Urban Design Review Panel (see notes below).
- 8. Additional drawings and studies are required as shown on the SPIL. Please follow the terms of references (<u>Planning application submission information and materials | City of Ottawa</u>) the prepare these drawings and studies. These include:
 - a. Design Brief
 - b. Site Plan
 - c. Landscape Plan
 - d. Elevations
 - e. Conceptual Floor Plans
 - f. Wind Study



- g. Shadow Analysis
- h. UDRP Report

Urban Design Review Panel Review and Report:

- 9. The site is located within a Design Priority Area and is subject to review by the Urban Design Review Panel. UDRP review occurs within the pre-consultation stage. To proceed with UDRP review, please contact udrp@ottawa.ca.
- 10. The submission of a UDRP report is a requirement for deeming an application complete. Please follow the instructions provided in the Terms of Reference available here: <u>Urban Design Review Panel Report (ottawa.ca)</u>

<u>Comments on Preliminary Design:</u> Applicants are to provide a response to these comments in the Design Brief.

Policy Comments:

Applicable Design Guidelines:

- 11. Design Guidelines for High Rise Buildings
- 12. Bird Friend Design Guidelines
- 13. Urban Design Guidelines for Commercial Patios

Section 4.6 Urban Design

- 14. The site is within a Design Priority Area, please review the applicable policies within Section 4.6 as applicable.
- 15. Particularly policy 5 in 4.6.1 and 4.6.3 speaks to the four-season comfort, pedestrian amenities, and interest.

Proposal Comments:

- 16. This property is located in a Design Priority Area. These are areas in the city where the new Official Plan anticipates design excellence and a high-quality public realm treatment to be achieved.
- 17. Please ensure that the design brief, Shadow Analysis and Wind Study address the cumulative impacts of both Phase 1 and Phase 2.
- 18. Currently, the POPs straddles two phases of development. It would be more effective to design and deliver the POPs holistically. It is recommended that the entire POPs be designed with either Phase 1 or deferred to Phase 2.
- 19. The re-design of the vehicular access/loading area to the rear is appreciated.



- 20. At the rezoning stage, sub-optimal wind impacts were identified on the public realm, park and private amenity. From an urban design perspective, the best approach to avoid such conditions in the first place would be through building placement and massing. Urban design strongly encourages the applicant to continue to explore massing and site plan options (within the approved building envelope) including the shape and placement of the towers and podiums to reduce undesirable wind impacts.
- 21. Please review the grading interface between the proposed residential terraces and New Orchard. How will this grade change be managed to ensure that a pleasant and pedestrian oriented public realm will be provided?
- 22. The interface with the property to the north should be evaluated. Look for opportunities to retain and provide tree planting and soft landscaping.
- 23. Please review the podium and building design. A three-storey podium is sufficient for the context but there are portions of the building without podiums. Please examine the interface with the park to ensure that a comfortable 'human scale' environment is provided. While the townhouse form along New Orchard is appropriate, please ensure that podium provides a prominent step back above the third floor.
- 24. Further analysis of the landscaping program is required.
 - a. Integration of ground floor programming and public spaces/private realm is required.
 - b. Analysis of microclimate is required (sun-shadow and wind) to define programming and use of private amenity areas and POPs.
 - c. Ensure that street trees can be provided along New Orchard and Richmond Road. The limit of the parking garage may need to be revised to accommodate tree plantings.
 - d. The interface with Richmond Road needs to be further explored to ensure that Richmond's role as an "active and dynamic". Mainstreet with commercial uses and access to rapid transit is enhanced. Street tree plantings and ample sidewalks should be provided. The commercial patios provided are appreciated.

Other Comments:

25. It is recommended that the applicant come in for a Phase 2 pre-con with some analysis done on the architecture, shadow and wind study. This also allows for a discussion on the design before the applicant submits to the UDRP.



Engineering

General Comments:

26. Existing services that are not reused shall be decommissioned/removed, per City of Ottawa Standards.

Water:

Existing Public Services:

203mm (CI), E of site, Richmond Road

76mm, potential existing service

203mm (CI), W of site, New Orchard Avenue North

Reduced to 152mm (CI), N of Ambleside Drive

Boundary Conditions:

- 27. Request Boundary Conditions prior to next submission. Contact assigned City Infrastructure Project Manager with the following information:
 - a. Location of service(s)
 - b. Type of development
 - c. Fire flow (per FUS method include FUS calculation sheet with boundary condition request boundary conditions will not be requested without fire flow calculations)
 - d. Average Daily Demand (I/s)
 - e. Maximum Hourly Demand (I/s)
 - f. Maximum Daily Demand (I/s)

General Comments:

- 28. New Orchard Avenue North (north of Ambleside Drive) is a vulnerable service area, this should be considered in your analysis and design.
- 29. Per WDG 4.3.1, where basic demand is greater than 50 m3 /day, there shall be a minimum of two water services, separated by an isolation valve, to avoid creation of vulnerable service area.
- 30. Per WDG 4.4.7.2, District Meter Area (DMA) Chamber is required for services greater than 150mm in diameter.



SANITARY

Existing Public Services:

225mm (conc.), E of site, Richmond Road 300mm (conc.), W of site, New Orchard Avenue North

General Comments:

- 31. Please submit anticipated sanitary demands.
- 32. Analysis and demonstration that there is sufficient/adequate residual capacity to accommodate any increase in wastewater flows in the receiving and downstream wastewater systems are required to be provided.

STORMWATER

Existing Infrastructure/Systems:

1050mm (conr.), W of site, New Orchard Avenue North Reduced to 675mm (conr.), N of Ambleside Drive

General Comments:

- 33. Quantity Control:
 - a. Allowable runoff coefficient(c): Lesser of pre-development or c=0.5.
 - b. Time of Concentration (Tc): pre-development or maximum=10min.
 - c. Flows up to the 100-year storm event shall be controlled to the predevelopment 2-year storm event.
- 34. Quality Control:
 - a. Enhanced level of treatment is required: minimum 80% TSS removal

GEOTECHNICAL INVESTIGATION

35. A geotechnical report is required for this development proposal.



ENVIRONMENTAL COMPLIANCE APPROVAL (ECA)

36. Based on the information available to date, it is expected that an ECA may be required for the site. This should be confirmed as the details of the development progress.

GENERAL INFORMATION/OTHER

- 37. Topographic information and design grades to be tied to proper geodetic benchmark along with proper description of the Geodetic Benchmark used.
- 38. All submitted report and plan are to be provided in *.pdf documents (documents shall be flattened and unsecured)

REFERENCES AND RESOURCES

- 39. Record drawings and utility plans are also available for purchase from the City (Contact the City's Information Centre by email at InformationCentre@ottawa.ca or by phone at (613) 580-2424 x.44455).
- 40. Servicing and site works shall be in accordance with the following documents:
 - a. General City of Ottawa guidelines (including technical bulletins)
- 41. geoOttawa https://maps.ottawa.ca/geoOttawa/

Feel free to contact Ryan Brault, Project Manager, ((613) 580-2424 ext. 32540, ryan.brault@ottawa.ca) for follow-up questions.

Environmental Remediation Unit

Comments reiterated from April 2022.

- 42. The presence of soil and groundwater contamination onsite is confirmed. Completion of remedial activities is required.
- 43. Upon completion of the remedial activities and the confirmatory soil and groundwater sampling, the phase two ESA report needs to be updated with a remediation report appended as per the O. Reg. 153/04 requirements. The revised report needs to be submitted to the City, which I recommend including this as a condition of approval.
- 44. Due to the proposed land use change to a more sensitive use (i.e. commercial to residential), filing an RSC is required. A building permit may be issued on a phased base to allow the completion of excavation for remedial purposes.

For questions, contact Vahid Arasteh, Environnemental Remediation Unit.



Noise

Comments:

45. A road noise and vibration study is required

Feel free to contact Mike Giampa, TPM, for follow-up questions.

Transportation

Comments:

- 46. An O-Train Proximity study is required.
- 47. Right-of-way protection.
 - a. See Schedule C16 of the Official Plan.
 - b. Any requests for exceptions to ROW protection requirements <u>must</u> be discussed with Transportation Planning and concurrence provided by Transportation Planning management.
- 48. Ensure that the latest New Orchard/Richmond protected intersection design is incorporated into the site plan and that there is no property encroachment. Contact the Stage 2 Rail Office for the latest design.
- 49. A TIA is warranted, please proceed to step 2 scoping. Step 3 strategy submission will be required 14 days prior to the phase 3 precon.

Feel free to contact Mike Giampa, Transportation Project Manager, for follow-up questions.

Environment

Comments:

- 50. Significant environmental features the site is 92 m from the Ottawa River parkway which is an important open space however it isn't identified as significant under the natural heritage policies. No Environmental Impact Study is required.
- 51. Bird-safe design please review and incorporate bird safe design elements.

 Some of the risk factors include glass and related design traps such as corner glass and fly-through conditions, ventilation grates and open pipes, landscaping, light pollution. More guidance and solutions are available in the guidelines which can be found here:



- https://documents.ottawa.ca/sites/documents/files/birdsafedesign_guidelines_en.pdfEnvironmental impact statements
- 52. Please add features that reduce the urban heat island effect (see OP 10.3.3) produced by the parking lot and a building footprint. For example, this impact can be reduced by adding large canopy trees, green roof or vegetation walls, or constructing the building differently.

Feel free to contact Matthew Hayley, Environmental Planner, for follow-up questions.

Forestry

TCR Comments:

- 53. A TCR is required with this application, including all elements within schedule E of the Tree Protection By-law.
- 54. The setbacks from the proposed buildings, driveway and underground parking must provide sufficient space to retain and protect existing trees along the property lines and to plant new trees within the ROW and/or frontages.
- 55. Section 4.8.2 of the New Official Plan provides strong direction to maintain the urban forest canopy and its ecosystem services during intensification noting when considering the impacts on individual trees, planning and development decisions, including Committee of Adjustment decisions, shall give priority to the retention and protection of large, healthy trees over replacement plantings and compensation. Applications must address the cumulative impacts on the urban forest, over time and space, with the goal of 40% urban forest canopy cover in mind. Further, that the City and the Committee of Adjustment may refuse a development application where it deems the loss of a tree(s) avoidable.
 - a. The TCR must confirm the ownership of all protected trees on and surrounding the property, which may be impacted by the proposed development.
 - b. If any boundary or adjacent trees are affected, the owners must be consulted. A permit cannot be issued for removal of boundary or adjacent trees without the permission of all owners. If permission is not given, designs must account for the retention of the identified trees.
 - c. Please clarify the extent of excavation for the underground parking on the TCR and Landscape Plan.
- 56. A permit is required prior to any tree removal on site. The tree permit will be released upon site plan approval. Please contact the planner associated with the file or the Planning Forester, Nancy Young (Nancy.young@ottawa.ca) for information on obtaining the tree permit.



57. To ensure that no harm is caused to breeding birds, tree removal and vegetation clearing should be avoided during the migratory bird season (April 15 – August 15) as specified by The City of Ottawa's Environmental Impact Study Guidelines.

Landscape Plan Comments:

- 58. The Landscape Plan must address all requirements within the Landscape Plan Terms of Reference https://documents.ottawa.ca/sites/documents/files/landscape_tor_en.pdf, including the projection of canopy cover toward the target of 40%, and confirmation of adequate soil volumes to support any proposed trees.
- 59. The Landscape Plan provided with the ZBLA submission does not provide sufficient detail for review. It does provide some internal space within the lot for planting, but all appear to be on top of or in close proximity to underground parking, and details are required to ensure that sufficient soil volumes and appropriate hardscape designs are provided to support the trees proposed.
- 60. The access walkways, services, etc. To the building from New Orchard must provide sufficient space and soil volume for planting street trees, as described in the Green streets policy.
- 61. The Landscape Plan must also show the setback distances to buildings (including balconies) and underground structures to ensure that both the above and below-ground space proposed is sufficient for tree planting in the Right of Way and other landscaped areas.
 - a. While there is no standard in place, a minimum setback of 4.5m between a tree and building is strongly recommended to allow for canopy development and eventual shade.
- 62. The Official Plan section 4.8.2, sub 3 provides the following direction related to tree planting related to site plans:
 - a. Preserve and provide space for mature, healthy trees on private and public property, including the provision of adequate volumes of highquality soil as recommended by a Landscape Architect;
 - On urban properties subject to site plan control or community planning permits, development shall create tree planting areas within the site and in the adjacent boulevard, as applicable, that meet the soil volume requirements in any applicable City standards or best management practices or in accordance with the recommendation of a Landscape Architect;



- 63. The Cleary and New Orchard Secondary Plan designates New Orchard as a Greenstreet, providing the following direction with respect to tree planting:
 - 3) Greenstreets, identified on Schedule B Public Realm Plan, will serve to connect the community to the surrounding greenspace network, community facilities and the open space along Ottawa River and shoreline. Properties that have a lot line abutting a Greenstreet are to be developed to provide canopy trees lining the street, either within the public right-of-way or on private land, as part of the redevelopment of their property.
 - a. This street frontage is a high priority for significant tree planting which could include a double row of trees or raised, shared open planting pits to provide optimum growing conditions combined with amenity space. The setbacks from both the buildings (including balcony projections) and underground parking must accommodate the greenstreet planting concept with appropriate soil volumes.
- 64. The Zoning By-law does not require provision of parking in this area. It is strongly recommended to increase the setbacks from the parking garage to the property lines to facilitate both retention of shared/adjacent trees and the planting of trees in both the Richmond Rd and New Orchard ROWs.
- 65. It is a high priority for the proposed park to maintain as much soft, permeable surface as possible, to provide uncompacted soil volume for unimpeded growth of full-sized canopy trees.
- 66. Section 4.6.4 sub4 of the Official Plan directs the placement of Parks to be either away from Arterial roads or to provide a landscape buffer with the planting of trees, shrubs, and hedges.
 - 4) To mitigate health risks associated with air pollution caused by traffic, outdoor children's play areas associated with a child care facility, school or park (excluding sportsfields) should avoid locations adjacent to an Arterial Road, Provincial Highway or City Freeway as identified on Schedule C4. Where no alternatives exist, an opaque screen or a landscape buffer that consists of a contiguous row of shrubs and trees, or a hedge will be required between the play area and the street.
 - a) Given that the proposed park is at the corner of an arterial road and a Green Street, the Landscape Plan for the site must include planting of large-growing trees along both frontages to provide a landscape buffer and necessary shade.
- 67. The City's priority is to plant a diversity of large-growing native species where possible, appropriate to the conditions on site, to enhance the streetscape and work toward 40% canopy cover in the urban area.



68. Please confirm the soil volumes in the planting areas to ensure that newly planted trees have an adequate soil volume for their size at maturity. The following is a table of recommended minimum soil volumes:

Tree Type/Size		Multiple Tree Soil Volume (m3/tree)
Ornamental	15	9
Columnar	15	9
Small	20	12
Medium	25	15
Large	30	18
Conifer	25	15

Feel free to contact Nancy Young, Forester, for follow-up questions.

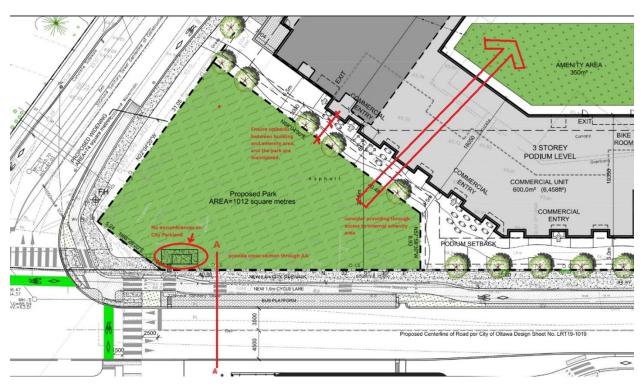
Parkland

Form of Parkland Dedication:

- 69. PFP has requested parkland dedication in accordance with the Parkland Dedication By-law for residential and commercial uses included in the proposed development. The park has been identified on plan at 1012 sgm.
- 70. Please identify the phase of the development parkland will be dedicated.
- 71. Please note, if the proposed land use changes or gross floor area changes, then the parkland dedication requirement will be re-evaluated accordingly.
- 72. PFP requests the following information to confirm and calculate the parkland conveyance:
 - a. Gross floor area of proposed residential development
 - b. The proportion of commercial/ development proposed on site.
- 73. Please provide existing natural fall of land and surrounding grades around and in the park.
- 74. Indicate the proposed service drops for the park (water, storm, sanitary, electrical) 2m inside property line.



- 75. No encumbrances above air space, at or below grade are permitted on parkland including but not limited to stormwater storage, swales, hydro box, cable, natural gas, bus or rail stops and shelters. Please remove bus shelter from Park.
- 76. Please add street trees to the right-of-way in front of the park, not in the park. The parkland dedication should not be reduced in order to achieve this. The building may require shifting to the north to accommodate ROW planting.
- 77. Please provide a cross section AA (see plan below) of the street to park, identifying all elements within the street, bus lane, bike path, sidewalk ,ROW and Park including elevations.



Reference Documents:

- Please review the following City of Ottawa reference documents which outline the requirements for parkland conveyance and/or cash-in-lieu of parkland.
 - o Official Plan (2021)
 - o Parkland Dedication By-Law (2022-280) and Planning Act amendments
 - City of Ottawa Standard Parks Conditions

Please note that the park comments are preliminary and will be finalized (and subject to change) upon receipt of the development application revision as per planning comments and conditions and any requested supporting documentation.

Feel free to contact Louise Cerveny, Parks Planner, for follow-up questions.



Transit Services

Comments:

- 78. Transit Services is supportive of the proposed low residential parking rate given the site location adjacent to current and future major transit corridors.
- 79. Given the large scale of the proposed development, it would be desirable to include a dedicated accessible passenger loading zone (PLZ) in the rear access loop. Dedicated accessible PLZ's protect for both ParaTranspo and other public vehicle accessible pick-up and drop-off functions, removing the potential for conflict and the barrier for passenger transfer between vehicles and accessible exterior paths of travel to/from buildings. Section 3.2 and Figure 28 of the City of Ottawa Accessibility Design Standards provide a practical example that details the appropriate features and a minimum standard design. Using these as a guide, please consider how an accessible loading zone can be incorporated.
- 80. Please continue to coordinate with the Rail Construction office for updated Richmond Road complete street plans, including confirming the bus stop design at the southwest corner of the site and coordinating with Stage 2 street construction staging or closures.

National Capital Commission

Context:

- The proposed development is adjacent to the Ottawa River South Shore Riverfront Park (ORSSRPP), which is the 220-hectare federal park that stretches from Mud Lake to LeBreton Flats. The NCC's intentions for these lands is laid out in the Ottawa River South Shore Riverfront Park Plan (ORSSRPP).
- The proposed development is also adjacent to the Kichi Zībī Mīkan, which is one of the NCC's Parkways. The Ottawa River Capital Pathway runs alongside the parkway, as is laid out in the NCC's <u>Capital Pathways Strategic Plan (CPSP)</u>.
- The nearby NCC-owned lands are designated as Capital Urban Greenspace in the <u>Capital Urban Lands Plan</u>.

Comments:

- 81. Role and jurisdiction
 - a. The NCC is not an approval authority for the proposed development. These comments are offered as a nearby landowner and the federal planning agency for the National Capital Region.



82. Sherbourne and New Orchard Secondary Plan

- b. The Sherbourne and New Orchard Secondary Plan calls for New Orchard Avenue to be redesigned to a 'Greenstreet' to serve to connect the intensifying community to the greenspace network. New Orchard also does not current feature any sidewalks or active transportation facilities.
 - Note: If the design of the 'Greenstreet' or other capital works requires modifications to the NCC's lands, a <u>Federal Land Use</u>, <u>Design</u>, and <u>Transaction Approval</u> will be required.

83. Birds

- a. The Ottawa River is a critical corridor for migratory birds, including species at risk. As the City's Bird-Safe Design Guidelines state, "Proximity of structures to natural areas and greenspaces also increases the risks to birds throughout the year, due to the attractive habitat these areas provide".
- b. The NCC has adopted <u>Bird-Safe Design Guidelines</u>. Ottawa City Council has also approved the *City of Ottawa (2020) Bird Safe Design Guidelines*. The proposed development must consider design elements to minimize the potential for negative impact to birds.
 - Request: That the City ensure the design employs best practices in building design, exterior material choice, and in illumination to limit risks to bird safety.

Feel free to contact Ted Horton, for follow-up questions.

Other

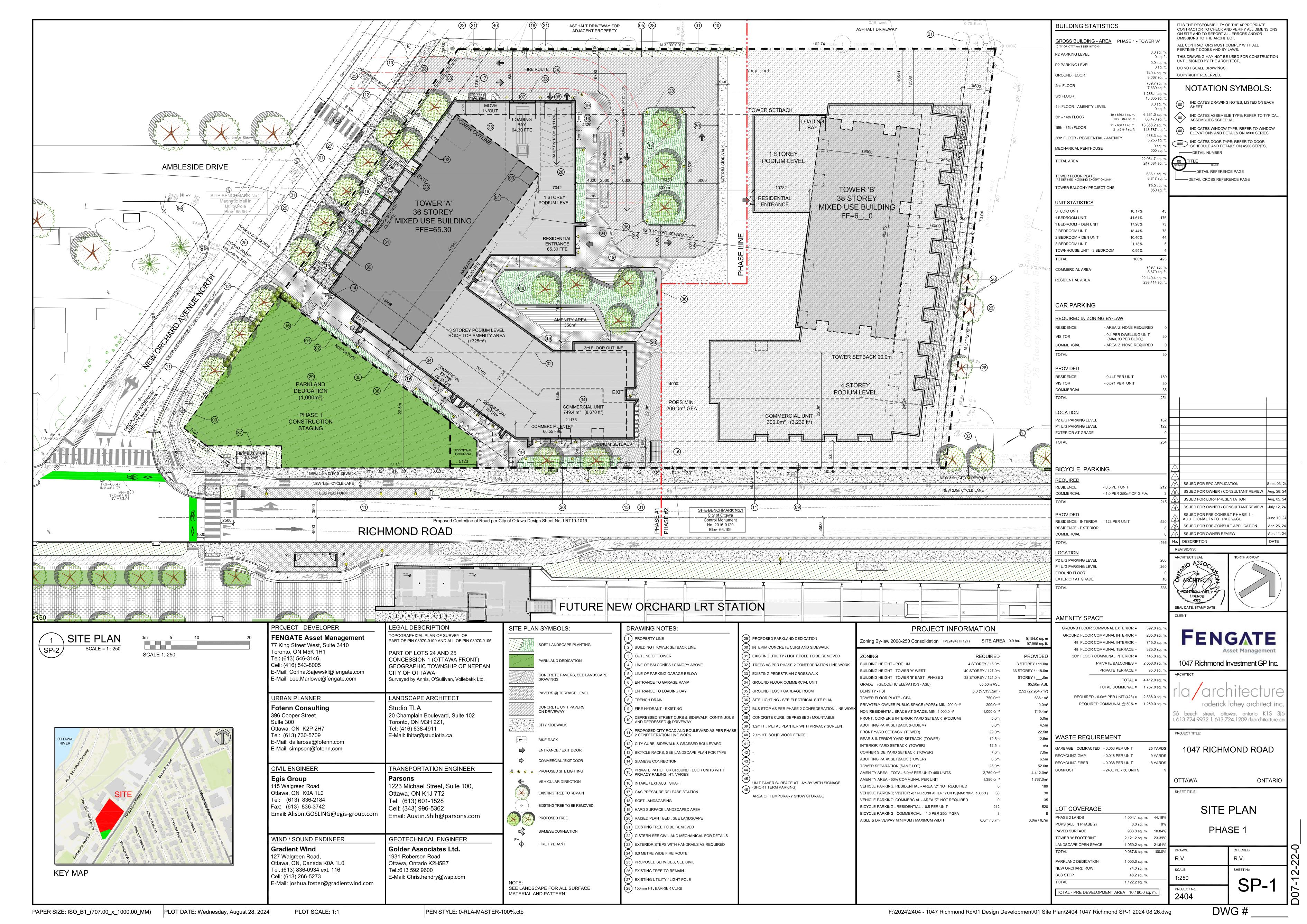
- 84. The High Performance Development Standard (HPDS) is a collection of voluntary and required standards that raise the performance of new building projects to achieve sustainable and resilient design. The HPDS was passed by Council on April 13, 2022.
 - a. At this time, the HPDS is not in effect and Council has referred the 2023 HPDS Update Report back to staff with direction to bring forward an updated report to Committee with recommendations for revised phasing timelines, resource requirements and associated amendments to the Site Plan Control By-law by no later than Q1 2024.
 - b. Please refer to the HPDS information attached and ottawa.ca/HPDS for more information.

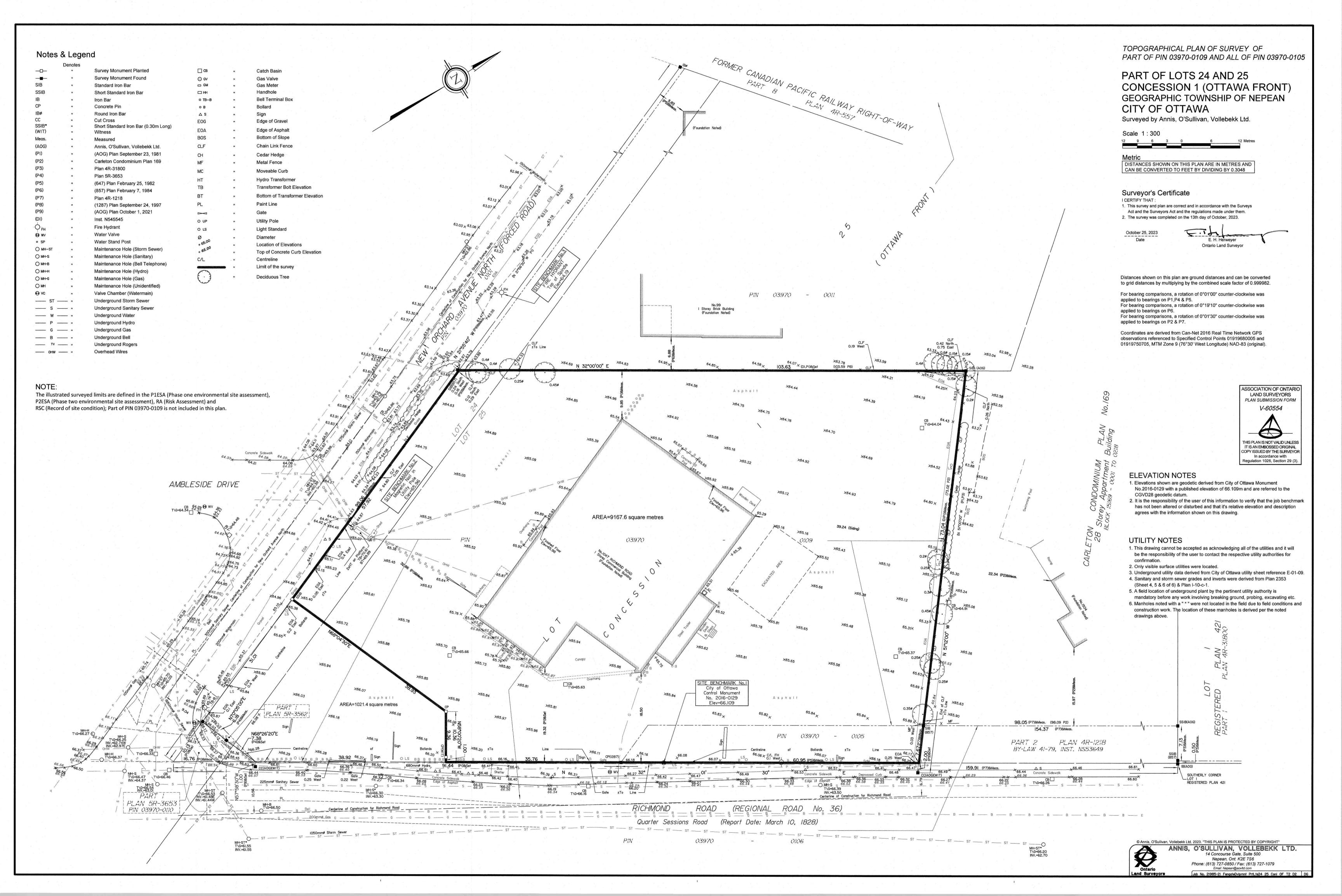


Should there be any questions, please do not hesitate to contact myself or the contact identified for the above areas / disciplines.

Yours Truly, Kimberley Baldwin

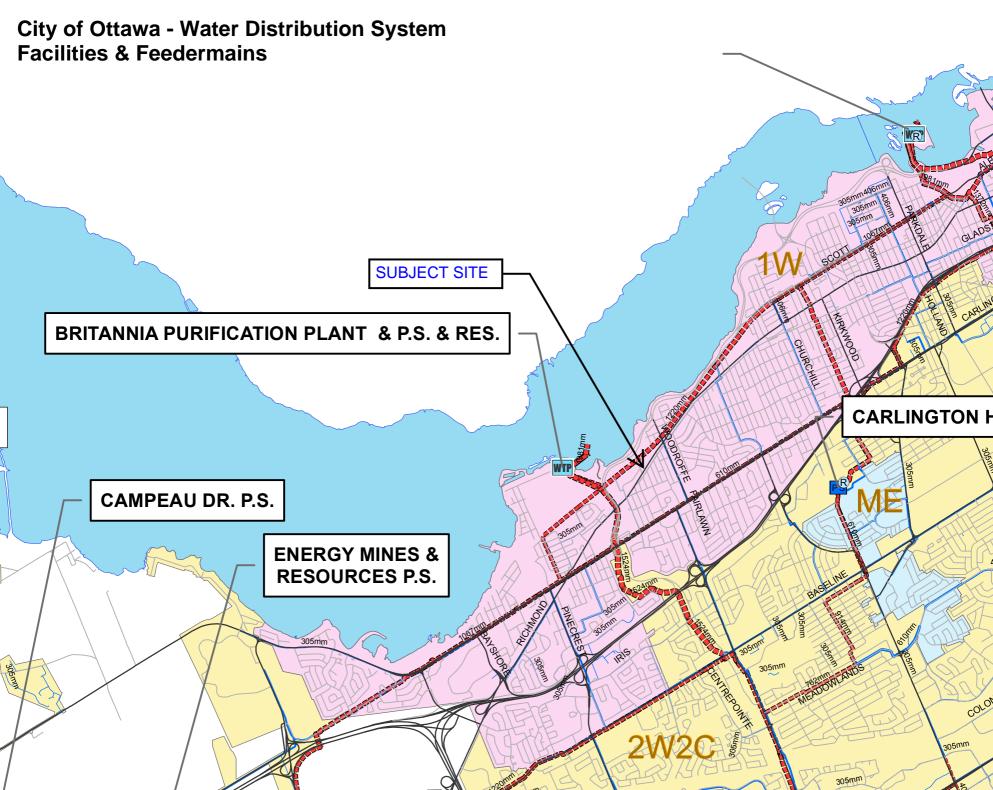
c.c. Sole Soyak, Planner 1 (Planner Support)
Lisa Stern, Urban Design
Ryan Brault, PM
Rubina Rasool, PM (PM Support)
Mike Giampa, TPM
Louise Cerveny, Parks Planner
Jerico Gapas, LRT
Matthew Hayley, Environmental Planner
Nancy Young, Forester
Vahid Aresteh, ERU
Ted Horton, NCC





APPENDIX C WATERMAIN CALCULATIONS







CCO-22-2242 - 1047 Richmond Road - Tower A - Water Demands

 Project:
 1047 Richmond Road - Tower A

 Project No.:
 CCO-22-2242

 Designed By:
 AJG

 Checked By:
 RDF

 Date:
 August 28, 2024

 Site Area:
 0.51 gross ha

Residential NUMBER OF UNITS UNIT RATE Townhouse 4 homes 2.7 persons/unit 1.4 Studio Apartment 43 units persons/unit **176** units 1.4 persons/unit 1 Bedroom Apartment 1 Bedroom + Den Apartment 73 units 2.1 persons/unit 2 Bedroom Apartment 78 units 2.1 persons/unit 2 Bedroom + Den Apartment 44 units 3.1 persons/unit 3.1 3-Bedroom Apartment persons/unit 5 units

Total Population 787 persons

 Amenity
 4412 m2

 Commercial
 575 m2

WATER DEMAND DESIGN FLOWS PER UNIT COUNT

DEMAND TYPE	AMOUNT	UNITS
Residential	280	L/c/d
Industrial - Light	35,000	L/gross ha/d
Industrial - Heavy	55,000	L/gross ha/d
Shopping Centres	2,500	L/(1000m² /d
Hospital	900	L/(bed/day)
Schools	70	L/(Student/d)
Trailer Park with no Hook-Ups	340	L/(space/d)
Trailer Park with Hook-Ups	800	L/(space/d)
Campgrounds	225	L/(campsite/d)
Mobile Home Parks	1,000	L/(Space/d)
Motels	150	L/(bed-space/d)
Hotels	225	L/(bed-space/d)
Tourist Commercial	28,000	L/gross ha/d
Other Commercial	28,000	L/gross ha/d
	Residential	2.55

Residential 2.55 L/s

WATER DEMAND DESIGN FLOWS PER UNIT COUNT COmmercial/Industrial/I nstitutional 0.16 L/s

MAXIMUM DAILY DEMAND

DEMAND TYPE	AMOUNT		UNITS
Residential	2.5	x avg. day	L/c/d
Industrial	1.5	x avg. day	L/gross ha/d
Commercial	1.5	x avg. day	L/gross ha/d
Institutional	1.5	x avg. day	L/gross ha/d
	Residential		L/s
MAXIMUM DAILY DEMAND	Commercial/Industrial/I		
	nstitutional	0.24	L/s

MAXIMUM HOUR DEMAND

DEMAND TYPE	AMOUNT		UNITS
Residential	2.2	x max. day	L/c/d
Industrial	1.8	x max. day	L/gross ha/d
Commercial	1.8	x max. day	L/gross ha/d
Institutional	1.8	x max. day	L/gross ha/d
	Residential		L/s
MAXIMUM HOUR DEMAND	Commercial/Industrial/I		
	nstitutional	0.44	L/s

WATER DEMAND DESIGN FLOWS PER UNIT COUNT

CITY OF OTTAWA - WATER DISTRIBUTION GUIDELINES, JULY 2010

WATER DEMAND DESIGN FLOWS PER UNIT COUNT	2.71	L/s
MAXIMUM DAILY DEMAND	6.62	L/s
MAXIMUM HOUR DEMAND	14.46	L/s



From Figure

*approximate distances

CCO-22-2242 - 1047 Richmond Road - Tower A - OBC Fire Calculations

 Project:
 1047 Richmond Road

 Project No.:
 CCO-22-2242

 Designed By:
 AJG

 Checked By:
 RDF

 Date:
 August 28, 2024

Ontario 2006 Building Code Compendium (Div. B - Part 3)

Water Supply for Fire-Fighting - Residential & Commercial Building

Building is classified as Group:

(from table 3.2.2.55)

Building is of noncombustible construction or of heavy timber construction conforming to Article 3.1.4.6. Floor assemblies are fire separations but with no fire-resistance rating. Roof assemblies, mezzanines, loadbearing walls, columns and arches do not have a fire-resistance rating.

From Div. B A-3.2.5.7. of the Ontario Building Code - 3. Building On-Site Water Supply:

(a) Q = K x V x Stot

where:

Q = minimum supply of water in litres

K = water supply coefficient from Table 1

V = total building volume in cubic metres

Stot = total of spatial coefficient values from the property line exposures on all sides as obtained from the formula:

Stot = 1.0 + [Sside1+Sside2+Sside3+...etc.]

К	16	
V	102,118	(Total building volume in m³.)
Stot	1.9	(From figure 1 pg A-32)
Q =	3,104,374.56	L

Snorth 10 m 0.0 Seast 60 m 0.0 Ssouth 6 m 0.4 Swest 5 m 0.5

9000 L/min if Q > 270,000 L 2378 gpm

From Table 2: Required Minimum Water Supply Flow Rate (L/s)



CCO-22-2242 - 1047 Richmond Road - Phase I - Fire Underwriters Survey

Project: 1047 Richmond Road - Phase I

Project No.: CCO-22-2242

Designed By: AJG
Checked By: RDF

Date: August 28, 2024

From the Fire Underwriters Survey (2020)

From Part II – Guide for Determination of Required Fire Flow Copyright I.S.O.: City of Ottawa Technical Bulletin ISTB-2018-02 Applied Where Applicable

c

A. BASE REQUIREMENT (Rounded to the nearest 1000 L/min)

 $F = 220 \times C \times VA$ Where:

F = Required fire flow in liters per minute

C = Coefficient related to the type of construction.

A = The total floor area in square meters (including all storey's, but excluding basements at least 50 percent below grade) in the building being considered.

Construction Type Non-Combustible Construction

0.8

A 32,163.0 m²

7,068.3 m²

Total Floor Area (per the 2020 FUS Page 20 - Total Effective Area)

*Unprotected Vertical Openings

 Calculated Fire Flow
 14,796.8 L/min

 15,000.0 L/min
 15,000.0 L/min

B. REDUCTION FOR OCCUPANCY TYPE (No Rounding)

From Page 24 of the Fire Underwriters Survey:

Limited Combustible

Fire Flow 12,750.0 L/min

C. REDUCTION FOR SPRINKLER TYPE (No Rounding)

Fully Supervised Sprinklered

-50%

-15%

Reduction			-6,375.0 L/min	
D. INCREASE FOR EXPOSURE (No Rounding)				
Separation Distance (m)	Cons. of Exposed Wall	Length Exposed	Height Length-Height	Exposure Fully Protected

	Separation Distance (m)	Cons.of Exposed Wall	Length Exposed Adjacent Wall (m)	(Stories)		•	sure Fully Protected prinklers	
Exposure 1	20.1 to 30	Ordinary - Mass Timber (Unprotected)	29	1	29.0	1%	No	
Exposure 2	10.1 to 20	Fire Resistive - Non Combustible (Unprotected Openings)	19	38	735.3	0%	Yes	
Exposure 3	20.1 to 30	Fire Resistive - Non Combustible (Unprotected Openings)	26	1	26.1	0%	No	
Exposure 4	Over 30 m	Ordinary - Mass Timber (Unprotected)	N/A	4	N/A	0%	N/A	
					% Increase*	1%		

Increase* 127.5 L/min

E. Total Fire Flow (Rounded to the Nearest 1000 L/min)

Fire Flow	6,502.5 L/min
Fire Flow Required**	7,000.0 L/min

^{*}In accordance with Part II, Section 4, the Increase for separation distance is not to exceed 75%

^{**}In accordance with Section 4 the Fire flow is not to exceed 45,000 L/min or be less than 2,000 L/min



CCO-22-2242 - 1047 Richmond Road - Boundary Condition Unit Conversion

Project: 1047 Richmond Road

Project No.: CCO-22-2242
Designed By: AJG
Checked By: RDF

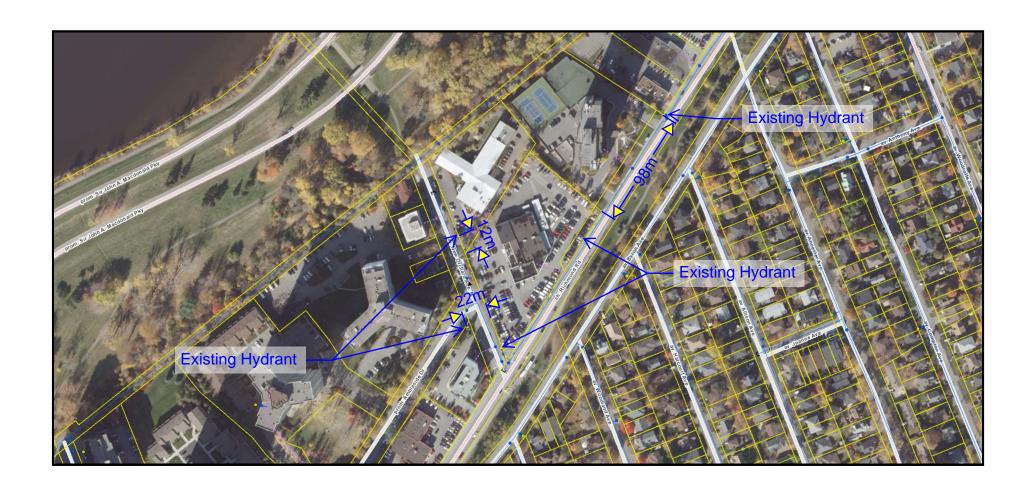
Date: August 28, 2024

Boundary Conditions Unit Conversion

New Orchard Ave N.- 203mm

Scenario	Height (m)	Elevation (m)	m H₂O	PSI	kPa
Avg. DD	116.0	62.1	53.9	76.7	528.8
Fire Flow (116.67 L/s or 7,000 L/min)	91.4	62.1	29.3	41.7	287.4
Fire Flow (150 L/s or 9,000 L/min)	80.8	62.1	18.7	26.6	183.4
Peak Hour	108.4	62.1	46.3	65.9	454.2

1047 Richmond Road Hydrant Coverage Figure



https://maps.ottawa.ca/geoOttawa/

GOSLING Alison

From: Brault, Ryan <ryan.brault@ottawa.ca>

Sent: August 2, 2024 9:26 AM

To: VALENTI Francis
Cc: GOSLING Alison

Subject: Re: 1047 Richmond Road - Boundary Condition Request

Attachments: 1047 Richmond Road July 2024.pdf

Follow Up Flag: Follow up Flag Status: Flagged

/I\ Courriel externe - Merci d'être prudent avec les liens et les pièces jointes /!\ External email - Please be careful with links and attachments /!\

Good Morning,

The following are boundary conditions, HGL, for hydraulic analysis at 1047 Richmond Road, (zone 1W) assumed to be <u>a</u> dual connection connected to the 203 mm watermain on New Orchard Avenue North (see attached PDF for location).

Minimum HGL: 108.4 m Maximum HGL: 116.0 m

Max Day + Fire Flow (116.67 L/s – FUS): 91.4 m Max Day + Fire Flow (150 L/s – OBC): 80.8 m

These are for current conditions and are based on computer model simulation.

Disclaimer: The boundary condition information is based on current operation of the city water distribution system. The computer model simulation is based on the best information available at the time. The operation of the water distribution system can change on a regular basis, resulting in a variation in boundary conditions. The physical properties of watermains deteriorate over time, as such must be assumed in the absence of actual field test data. The variation in physical watermain properties can therefore alter the results of the computer model simulation.

Please let me know if you any questions or concerns.

Regards,

Ryan Brault, M.Eng., P.Eng

Project Manager - Infrastructure Approvals

City of Ottawa Development Review - West Branch Planning, Development, and Building Services 110 Laurier Ave West, 4th Floor East; Ottawa ON K1P 1J1

Tel: 613-580-2424 x 32540

From: VALENTI Francis < Francis. VALENTI@egis-group.com >

Sent: Tuesday, July 16, 2024 12:32 PM
To: Brault, Ryan <ryan.brault@ottawa.ca>

Cc: GOSLING Alison <Alison.GOSLING@egis-group.com> **Subject:** 1047 Richmond Road - Boundary Condition Request

CAUTION: This email originated from an External Sender. Please do not click links or open attachments unless you recognize the source.

ATTENTION : Ce courriel provient d'un expéditeur externe. Ne cliquez sur aucun lien et n'ouvrez pas de pièce jointe, excepté si vous connaissez l'expéditeur.

Good afternoon,

We would like to request boundary conditions for the proposed development located at 1047 Richmond Road. Phase 1 of the proposed development consists of a 40-storey mixed use building, complete with underground parking, landscaping, and drive aisles with street access from New Orchard Avenue North. The proposed connections (dual) will be to the existing 203 mm diameter cast iron watermain located within New Orchard Avenue North. Please note that boundary conditions for Phase II will be requested once detailed site stats are available.

- The estimated fire flow is 9,000 L/min based on the OBC method
- The estimated fire flow is 7,000 L/min based on the FUS method
- Average Daily Demand: 2.82 L/s
 Maximum Daily Demand: 6.87 L/s
- Maximum Daily Demand: 6.87 L/s
- Maximum hourly daily demand: 15.01 L/s

Please find attached a map showing the proposed connection location and calculations prepared for the demands listed above.

Thank you,



Francis Valenti, EIT

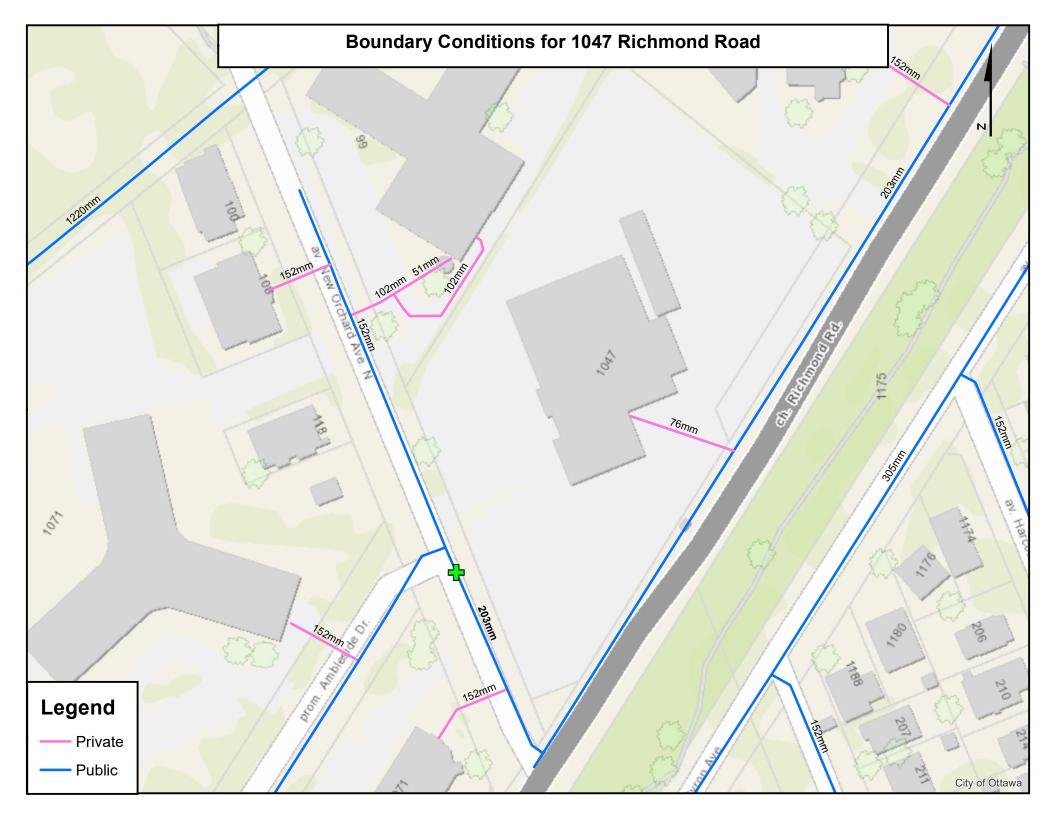
Engineering Intern, North America

Phone: +1 613-714-6895, Mobile: +1 613-808-2123

Ce message et ses pièces jointes peuvent contenir des informations confidentielles ou privilégiées et ne doivent donc pas être diffusés, exploités ou copiés sans autorisation. Si vous avez reçu ce message par erreur, merci de le signaler à l'expéditeur et le détruire ainsi que les pièces jointes. Les messages électroniques étant susceptibles d'altération, Egis décline toute responsabilité si ce message a été altéré, déformé ou falsifié. Merci.

This message and its attachments may contain confidential or privileged information that may be protected by law; they should not be distributed, used or copied without authorisation. If you have received this email in error, please notify the sender and delete this message and its attachments. As emails may be altered, Egis is not liable for messages that have been modified, changed or falsified. Thank you.

This e-mail originates from the City of Ottawa e-mail system. Any distribution, use or copying of this e-mail or the information it contains by other than the intended recipient(s) is unauthorized. Thank you. Le présent courriel a été expédié par le système de courriels de la Ville d'Ottawa. Toute distribution, utilisation ou reproduction du courriel ou des renseignements qui s'y trouvent par une personne autre que son destinataire prévu est interdite. Je vous remercie de votre collaboration.



APPENDIX D SANITARY CALCULATIONS





CCO-22-2242 - 1047 Richmond Road - Tower A - Sanitary Demands

 Project:
 1047 Richmond Road - Tower A

 Project No.:
 CCO-22-2242

 Designed By:
 FV

 Checked By:
 AJG

 Date:
 Aug-24

Site Area 0.51 Gross ha

NUMBER OF UNITS UNIT RATE Residential 4 homes 2.7 persons/unit Townhouse Studio Apartment 43 units 1.4 persons/unit 1 Bedroom Apartment **176** units persons/unit 1.4 1 Bedroom + Den Apartment 73 units 2.1 persons/unit 2 Bedroom Apartment 78 units 2.1 persons/unit 2 Bedroom + Den Apartment 44 units 3.1 persons/unit 3-Bedroom Apartment 3.1 persons/unit 5 units

Total Population 787 Persons

Commercial Area ${\bf 749} \ {\rm m}^2$ Amenity Space ${\bf 4412} \ {\rm m}^2$

DESIGN PARAMETERS

Institutional/Commercial Peaking Factor

Residential Peaking Factor 3.29 * Using Harmon Formula = $1+(14/(4+P^0.5))*0.8$

1.0

where P = population in thousands, Harmon's Correction Factor = 0.8

 Mannings coefficient (n)
 0.013

 Demand (per capita)
 280
 L/day

 Infiltration allowance
 0.33
 L/s/Ha

EXTRANEOUS FLOW ALLOWANCES

Infiltration / Inflow	Flow (L/s)
Dry	0.03
Wet	0.14
Total	0.17

AVERAGE DAILY DEMAND

DEMAND TYPE	AMOUNT	UNITS	POPULATION / AREA	Flow (L/s)
Residential	280	L/c/d	787	2.55
Industrial - Light**	35,000	L/gross ha/d		0
Industrial - Heavy**	55,000	L/gross ha/d		0
Commercial / Amenity	2,800	L/(1000m² /d)	5161	0.17
Hospital	900	L/(bed/day)		0
Schools	70	L/(Student/d)		0
Trailer Parks no Hook-Ups	340	L/(space/d)		0
Trailer Park with Hook-Ups	800	L/(space/d)		0
Campgrounds	225	L/(campsite/d)		0
Mobile Home Parks	1,000	L/(Space/d)		0
Motels	150	L/(bed-space/d)		0
Hotels	225	L/(bed-space/d)		0
Office	75	L/7.0m ² /d		0
Tourist Commercial	28,000	L/gross ha/d		0
Other Commercial	28,000	L/gross ha/d		0

AVERAGE RESIDENTIAL FLOW	2.55	L/s
PEAK RESIDENTIAL FLOW	8.40	L/s
AVERAGE ICI FLOW	0.17	L/s
PEAK INSTITUTIONAL/COMMERCIAL FLOW	0.17	L/s
PEAK INDUSTRIAL FLOW	0.00	L/s
TOTAL PEAK ICI FLOW	0.17	L/s

TOTAL SANITARY DEMAND

TOTAL ESTIMATED AVERAGE DRY WEATHER FLOW	2.74	L/s
TOTAL ESTIMATED PEAK DRY WEATHER FLOW	8.59	L/s
TOTAL ESTIMATED PEAK WET WEATHER FLOW	8.73	L/s

SANITARY SEWER DESIGN SHEET

PROJECT: 1047 RICHMOND ROAD

LOCATION:

CLIENT: FENGATE



	LOCA	ATION							RESIDENTIA	L.							ICI AREAS				INFILTR	ATION ALL	OWANCE	FLOW				SEWER DAT	ГА		
1	2		3	4	5	6	7	8	9	10	11	12	13	14	15	16	17	18	19	20	21	22	23	24	25	26	27	28	29	30	31
						UNI	IT TYPES		AREA	POPU	LATION		PEAK			ARE	A (ha)			PEAK	AREA	A (ha)	FLOW	DESIGN	CAPACITY	LENGTH	DIA	SLOPE	VELOCITY	AVAI	ILABLE
STREET	AREA I	D	FROM	то	CE	SD	TH	APT	(ha)	IND	сим	PEAK	FLOW	INSTITU	ITIONAL	COMM	IERCIAL	INDU	ISTRIAL	FLOW	IND	сим	(L/s)	FLOW	(1./c)	(m)	(mm)	(%)	(full)	CAP	ACITY
			MH	МН	ЭГ	30	111	API	(IIa)	IND	COIVI	FACTOR	(L/s)	IND	CUM	IND	CUM	IND	CUM	(L/s)	IND	COIVI	(L/S)	(L/s)	(L/s)	(111)	(111111)	(70)	(m/s)	L/s	(%)
NEW ORCHARD			BLDG A	MH1A				423	0.51	787.0	787.0	3.29	8.40		0.00	0.52	0.52		0.00	0.17	0.51	0.51	0.17	8.73	48.39	10.20	200	2.00	1.492	39.66	81.96
																															1
Design Parameters:					Notes:							Designed:		AJG			No.				-	Revision		_	-				Date		
					1. Mannin	ngs coefficie	ent (n) =		0.013								1.				Site Plar	n Control Ap	plication						2024-08-2	8	
Residential		I	CI Areas		2. Demand	d (per capit	:a):	28	0 L/day																						
SF 3.4 p/p/u				Peak Factor	3. Infiltrat	ion allowar	nce:	0.3	3 L/s/Ha			Checked:		AJG																	
TH/SD 2.7 p/p/u	INST	28,000	L/Ha/day	1	4. Residen	ntial Peakin	g Factor:																								
APT 2.3 p/p/u	COM	28,000	L/Ha/day	1		Harmon F	ormula = 1+(14/(4+P^0.	5)*0.8)																						
Other 60 p/p/Ha	IND	35,000	L/Ha/day	MOE Chart		where P =	population i	n thousand	S			Project No.		CCO-22-22	12																
																													Sheet No:		
																													1 of 1		

GOSLING Alison

From: Brault, Ryan <ryan.brault@ottawa.ca>

Sent: August 28, 2024 8:35 AM

To: VALENTI Francis
Cc: GOSLING Alison

Subject: RE: 1047 Richmond Road - Downstream Sanitary Capacity

Follow Up Flag: Follow up Flag Status: Completed

/I\ Courriel externe - Merci d'être prudent avec les liens et les pièces jointes /!\ External email - Please be careful with links and attachments /!\

Good Morning,

I have received the following response for our asset management team in relation to sanitary sewer capacity for 1047 Richmond Road:

No issues with proposed peak flows (10.02L/s) in Phase 1. Both Richmond and New Orchard Avenue have capacity for the proposed flows.

Please let me know if you have any questions or concerns.

Regards,

Ryan Brault, M.Eng., P.Eng

Project Manager - Infrastructure Approvals

City of Ottawa Development Review - West Branch Planning, Development, and Building Services 110 Laurier Ave West, 4th Floor East; Ottawa ON K1P 1J1

Tel: 613-580-2424 x 32540

From: VALENTI Francis < Francis. VALENTI@egis-group.com>

Sent: August 21, 2024 3:49 PM

To: Brault, Ryan < ryan.brault@ottawa.ca>

Cc: GOSLING Alison < Alison.GOSLING@egis-group.com>

Subject: 1047 Richmond Road - Downstream Sanitary Capacity

CAUTION: This email originated from an External Sender. Please do not click links or open attachments unless you recognize the source.

ATTENTION : Ce courriel provient d'un expéditeur externe. Ne cliquez sur aucun lien et n'ouvrez pas de pièce jointe, excepté si vous connaissez l'expéditeur.

Good afternoon,

As requested in the Phase 1 Feedback form, I'm reaching out to provide the anticipated sanitary demands for the proposed development located at 1047 Richmond Road. Can you please review and confirm if there's adequate downstream capacity to accommodate these flows? The demands are listed below, and detailed calculations are attached.

Average Dry Weather Flow: 2.74 L/s
Peak Dry Weather Flow: 9.88 L/s
Peak Wet Weather Flow: 10.02 L/s

Thank you,



Francis Valenti, EIT

Engineering Intern, North America

Phone: +1 613-714-6895, Mobile: +1 613-808-2123

Ce message et ses pièces jointes peuvent contenir des informations confidentielles ou privilégiées et ne doivent donc pas être diffusés, exploités ou copiés sans autorisation. Si vous avez reçu ce message par erreur, merci de le signaler à l'expéditeur et le détruire ainsi que les pièces jointes. Les messages électroniques étant susceptibles d'altération, Egis décline toute responsabilité si ce message a été altéré, déformé ou falsifié. Merci.

This message and its attachments may contain confidential or privileged information that may be protected by law; they should not be distributed, used or copied without authorisation. If you have received this email in error, please notify the sender and delete this message and its attachments. As emails may be altered, Egis is not liable for messages that have been modified, changed or falsified. Thank you.

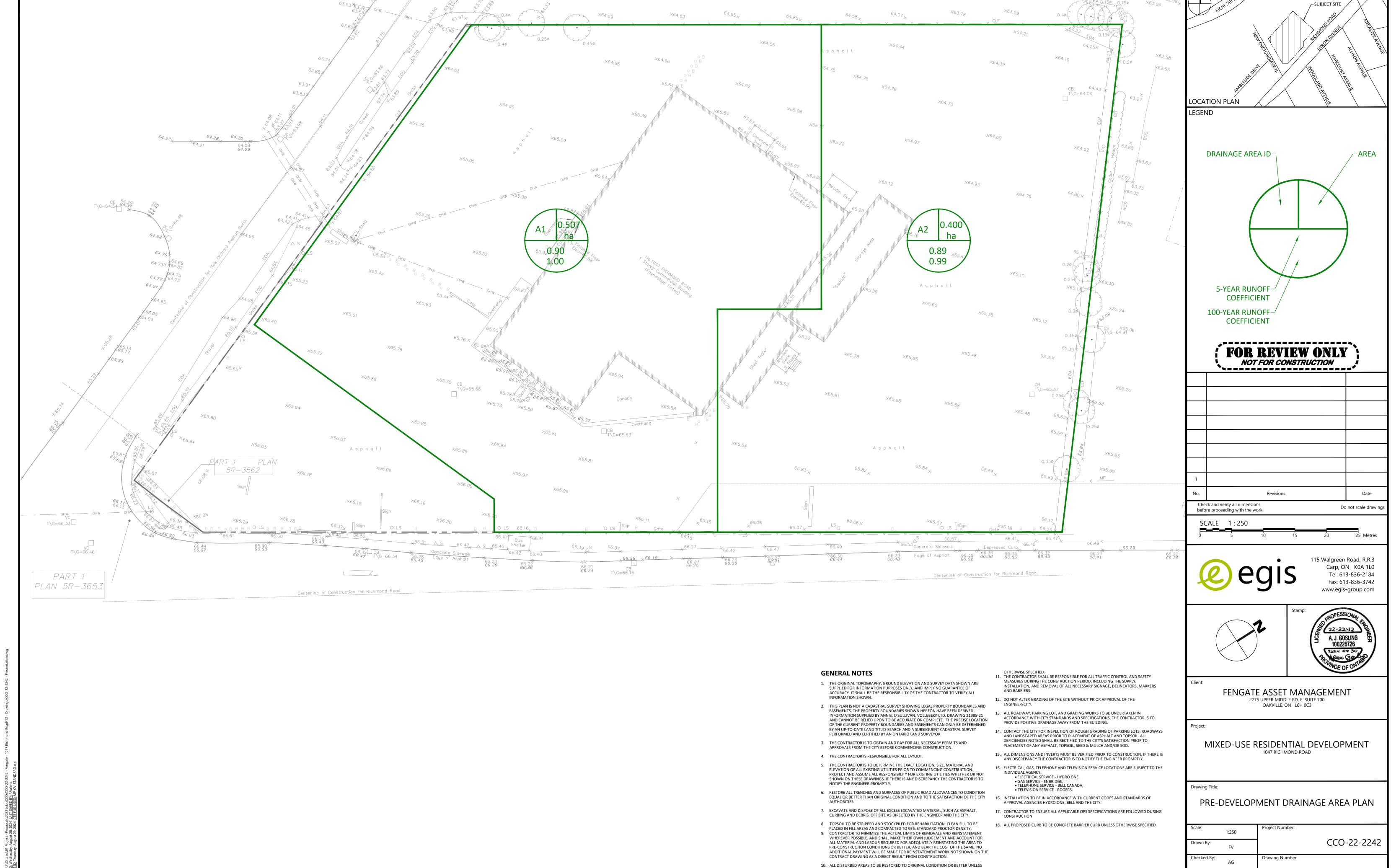
This e-mail originates from the City of Ottawa e-mail system. Any distribution, use or copying of this e-mail or the information it contains by other than the intended recipient(s) is unauthorized. Thank you.

Le présent courriel a été expédié par le système de courriels de la Ville d'Ottawa. Toute distribution, utilisation ou reproduction du courriel ou des renseignements qui s'y trouvent par une personne autre que son destinataire prévu est interdite. Je vous remercie de votre collaboration.

2

APPENDIX E PRE-DEVELOPMENT DRAINAGE PLAN





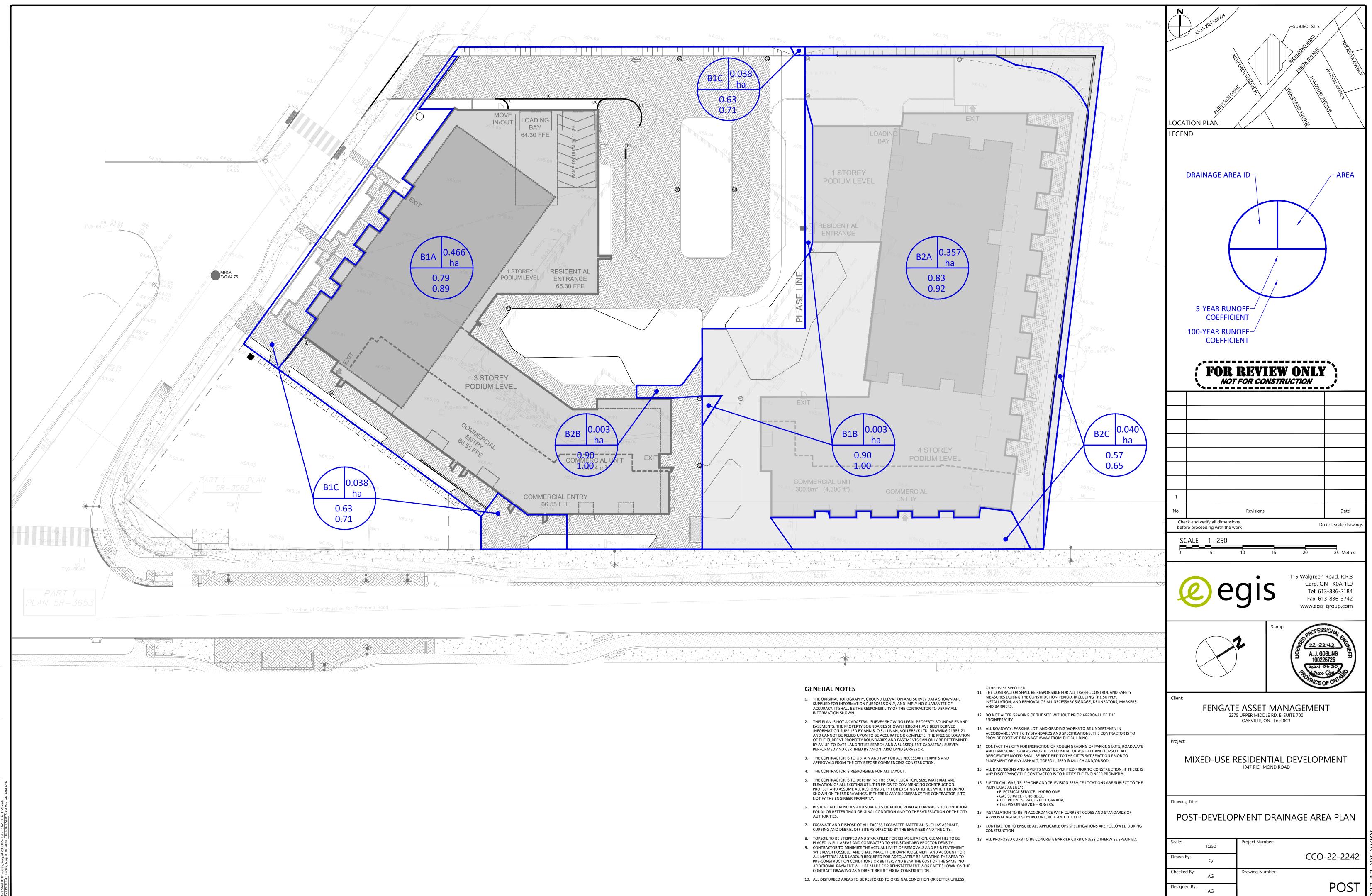
E 25

#XXXXX

Designed By:

APPENDIX F POST-DEVELOPMENT DRAINAGE PLAN





APPENDIX G STORMWATER MANAGEMENT CALCULATIONS





CCO-22-2242 - 1047 Richmond Road

1 of 3

Tc (min)	Intensity (mm/hr)						
(11111)	2-Year	5-Year	100-Year				
20	52.0	70.3	120.0				
10	76.8	104.2	178.6				

C-Va	ılues
Impervious	0.90
Gravel	0.60
Pervious	0.20

Pre-Development Runoff Coefficient

Drainage Area	Impervious Area (m²)	Gravel (m²)	Pervious Area (m²)	Average C (5-year)	Average C (100-year)	
A1	5,064	0	0	0.90	1.00	Phase 1
A2	8,942	0	125	0.89	0.99	Phase 2

Phase 1 Pre-Development Area Phase 2 Pre-Development Area

Pre-Development Runoff Calculations

Drainage	nage Area C C Tc			Q (L/s)			
Area	(ha)	2/5-Year	100-Year	(min)	2-Year	5-Year	100-Year
A1	0.506	0.90	1.00	10	97.32	132.02	251.38
A2	0.400	0.89	0.99	10	76.10	103.23	196.64
Total	0.907				173.41	235.25	448.02

Post-Development Runoff Coefficient

Drainage Area	Impervious Area (m²)	Gravel (m²)	Pervious Area (m²)	Average C (2/5-year)	Average C (100-year)	
B1A	3,951	0	707	0.79	0.89	Phase 1 Restricted
B1B	33	0	0	0.90	1.00	Phase 1 External Drainage (From Phase 2)
B1C	232	0	146	0.63	0.71	Phase 1 Unrestricted
B2A	3,202	0	367	0.83	0.92	Phase 2 Restricted
B2B	28	0	0	0.90	1.00	Phase 2 External Drainage (From Phase 1)
B2C	214	0	186	0.57	0.65	Phase 2 Unrestricted

Post-Development Runoff Calculations

Drainage	Area	С	С	Tc	Q (L/s)		
Area	(ha)	2/5-Year	100-Year	(min)	5-Year	100-Year	
B1A	0.466	0.79	0.89	10	107.09	204.89	Phase 1 Restricted
B1B	0.003	0.90	1.00	10	0.87	1.66	Phase 1 External Drainage (From Phase 2)
B1C	0.038	0.63	0.71	10	6.91	13.35	Phase 1 Unrestricted
B2A	0.357	0.83	0.92	10	85.61	163.51	Phase 2 Restricted
B2B	0.003	0.90	1.00	10	0.72	1.37	Phase 2 External Drainage (From Phase 1)
B2C	0.040	0.57	0.65	10	6.66	12.93	Phase 2 Unrestricted
Total	0.907				207.85	397.72]

Required Restricted Flow

Drainage	Area	С	Tc	Q (L/s)	Q (L/s/ha)
Area	(ha)	2/5-Year	(min)	2-Year	2-Year
A1	0.506	0.50	10	54.06	106.76
A2	0.400	0.50	10	42.73	100.70
Total	0.907			96.80	106.76

Post-Development Restricted Runoff Calculations

Drainage	Unrestricted Flow (L/S)		Restricted Flow (L/S)		Storage Required (m ³)		Storage Provided (m³)	
Area	5-year	100-Year	5-Year	100-Year	5-Year	100-Year	5-Year	100-Year
B1A	107.09	204.89	35.12	39.21	45.3	120.8	120.8	120.8
B1B	0.87	1.66	33.12	39.21	39.21 45.3	120.0	120.0	120.0
B1C	6.91	13.35	6.91	13.35		-	-	-
Total (B1)	114.87	219.90	42.03	52.56	45.3	120.8	120.8	120.8
B2A	85.61	163.51	28.08	20.00 21.20	31.30 36.2	96.4	TBD	TBD
B2B	0.72	1.37	20.00	31.30	30.2	70.4	TDD	TOD
B2B	6.66	12.93	6.66	12.93	-	-	-	-
Total (Site)	207.85	397.72	76.77	96.80	81.46	217.18	TBD	TBD



CCO-22-2242 - 1047 Richmond Road

Storage Requirements for Area B1A, B1B (Phase 1 + External Drainage from Phase 2)

5-Year Storm Event

Tc (min)	l (mm/hr)	Runoff (L/s)	Allowable Outflow (L/s)	Runoff to be Stored (L/s)	Storage Required (m³)
10	104.2	107.97	35.12	72.85	43.71
20	70.3	72.84	35.12	37.72	45.27
30	53.9	55.85	35.12	20.73	37.31
40	44.2	45.80	35.12	10.68	25.63
50	37.7	39.06	35.12	3.94	11.83

Maximum Storage Required 5-year = 45 m

100-Year Storm Event

Tc (min)	l (mm/hr)	Runoff (L/s)	Allowable Outflow (L/s)	Runoff to be Stored (L/s)	Storage Required (m³)
10	178.6	206.59	39.21	167.38	100.43
20	120.0	138.81	39.21	99.60	119.52
30	91.9	106.30	39.21	67.10	120.77
40	75.1	86.87	39.21	47.66	114.39
50	64.0	74.03	39.21	34.82	104.47

Maximum Storage Required 100-year = 121 m³

5-Year Storm Event Storage Summary

Storage Available (m³) = 120.8 Storage Required (m³) = 45.3

100-Year Storm Event Storage Summary

Storage Available (m³) = 120.8
Storage Required (m³) = 120.8

2 of 3

^{*}Available Storage based on preliminary cistern sizing.



CCO-22-2242 - 1047 Richmond Road

Storage Requirements for Area B2A, B2B (Phase 2 + External Drainage from Phase 1) 5-Year Storm Event

3 of 3

Tc (min)	l (mm/hr)	Runoff (L/s)	Allowable Outflow (L/s)	Runoff to be Stored (L/s)	Storage Required (m³)
10	104.2	86.33	28.08	58.25	34.95
20	70.3	58.25	28.08	30.16	36.20
30	53.9	44.66	28.08	16.57	29.83
40	44.2	36.62	28.08	8.54	20.49
50	37.7	31.24	28.08	3.15	9.46

Maximum Storage Required 5-year = 36 m³

100-Year Storm Event

Tc (min)	l (mm/hr)	Runoff (L/s)	Allowable Outflow (L/s)	Runoff to be Stored (L/s)	Storage Required (m³)
10	178.6	164.93	31.30	133.62	80.17
20	120.0	110.81	31.30	79.51	95.41
30	91.9	84.86	31.30	53.56	96.41
40	75.1	69.35	31.30	38.05	91.32
50	64.0	59.10	31.30	27.80	83.40

Maximum Storage Required 100-year = 96 m³

5-Year Storm Event Storage Summary

Storage Available (m³) = TBD

Storage Required (m³) = 36.2

100-Year Storm Event Storage Summary

Storage Available (m³) = TBD *
Storage Required (m³) = 96.4

^{*}Cistern sizing to be determined during detailed design of Phase 2

APPENDIX H CITY OF OTTAWA DESIGN CHECKLIST



City of Ottawa

4. Development Servicing Study Checklist

The following section describes the checklist of the required content of servicing studies. It is expected that the proponent will address each one of the following items for the study to be deemed complete and ready for review by City of Ottawa Infrastructure Approvals staff.

The level of required detail in the Servicing Study will increase depending on the type of application. For example, for Official Plan amendments and re-zoning applications, the main issues will be to determine the capacity requirements for the proposed change in land use and confirm this against the existing capacity constraint, and to define the solutions, phasing of works and the financing of works to address the capacity constraint. For subdivisions and site plans, the above will be required with additional detailed information supporting the servicing within the development boundary.

4.1 General Content

Criteria	Location (if applicable)
☐ Executive Summary (for larger reports only).	N/A
☐ Date and revision number of the report.	On Cover
 Location map and plan showing municipal address, boundary, and layout of proposed development. 	Appendix A
☐ Plan showing the site and location of all existing services.	Site Servicing Plan (C102)
 Development statistics, land use, density, adherence to zoning and official plan, and reference to applicable subwatershed and watershed plans that provide context to which individual developments must adhere. 	1.1 Purpose 1.2 Site Description
·	6.0 Proposed Stormwater
	Management
☐ Summary of pre-consultation meetings with City and other approval agencies.	Appendix B
Reference and confirm conformance to higher level studies and reports (Master Servicing Studies, Environmental Assessments, Community Design Plans), or in the case where it is not in	1.1 Purpose 1.2 Site Description
conformance, the proponent must provide justification and develop a defendable design criteria.	6.0 Proposed Stormwater
☐ Statement of objectives and servicing criteria.	Management 3.0 Pre-Consultation Summary



	Identification of existing and proposed infrastructure available in the immediate area.	N/A
	Identification of Environmentally Significant Areas, watercourses and Municipal Drains potentially impacted by the proposed development (Reference can be made to the Natural Heritage Studies, if available).	Site Grading Plan (C101)
	Concept level master grading plan to confirm existing and proposed grades in the development. This is required to confirm the feasibility of proposed stormwater management and drainage, soil removal and fill constraints, and potential impacts to neighbouring properties. This is also required to confirm that the proposed grading will not impede existing major system flow paths.	Site Grading Plan (C101)
	Identification of potential impacts of proposed piped services on private services (such as wells and septic fields on adjacent lands) and mitigation required to address potential impacts.	N/A
	Proposed phasing of the development, if applicable.	N/A
	Reference to geotechnical studies and recommendations concerning servicing.	Section 2.0 Background Studies, Standards and References
0 0 0 0 0 0	All preliminary and formal site plan submissions should have the following information: Metric scale North arrow (including construction North) Key plan Name and contact information of applicant and property owner Property limits including bearings and dimensions Existing and proposed structures and parking areas Easements, road widening and rights-of-way Adjacent street names	Site Grading Plan (C101)
1		1



4.2 Development Servicing Report: Water

Criteria	Location (if applicable)
☐ Confirm consistency with Master Servicing Study, if available	N/A
Availability of public infrastructure to service proposed development	N/A
☐ Identification of system constraints	N/A
☐ Identify boundary conditions	Appendix C
☐ Confirmation of adequate domestic supply and pressure	N/A
 Confirmation of adequate fire flow protection and confirmation that fire flow is calculated as per the Fire Underwriter's Survey. Output should show available fire flow at locations throughout the development. 	Appendix C
 Provide a check of high pressures. If pressure is found to be high, an assessment is required to confirm the application of pressure reducing valves. 	N/A
 Definition of phasing constraints. Hydraulic modeling is required to confirm servicing for all defined phases of the project including the ultimate design 	N/A
Address reliability requirements such as appropriate location of shut-off valves	N/A
☐ Check on the necessity of a pressure zone boundary modification.	N/A
Reference to water supply analysis to show that major infrastructure is capable of delivering sufficient water for the proposed land use. This includes data that shows that the expected demands under average day, peak hour and fire flow conditions provide water within the required pressure range	Appendix C, Section 4.2 Proposed Water Servicing



 Description of the proposed water distribution network, including locations of proposed connections to the existing system, provisions for necessary looping, and appurtenances (valves, pressure reducing valves, valve chambers, and fire hydrants) including special metering provisions. 	Site Servicing Plan (C101)
Description of off-site required feedermains, booster pumping stations, and other water infrastructure that will be ultimately required to service proposed development, including financing, interim facilities, and timing of implementation.	N/A
Confirmation that water demands are calculated based on the City of Ottawa Design Guidelines.	Appendix C
 Provision of a model schematic showing the boundary conditions locations, streets, parcels, and building locations for reference. 	N/A

4.3 Development Servicing Report: Wastewater

Criteria	Location (if applicable)
Summary of proposed design criteria (Note: Wet-weather flow criteria should not deviate from the City of Ottawa Sewer Design Guidelines. Monitored flow data from relatively new infrastructure cannot be used to justify capacity requirements for proposed infrastructure).	N/A
☐ Confirm consistency with Master Servicing Study and/or justifications for deviations.	N/A
Consideration of local conditions that may contribute to extraneous flows that are higher than the recommended flows in the guidelines. This includes groundwater and soil conditions, and age and condition of sewers.	N/A
Description of existing sanitary sewer available for discharge of wastewater from proposed development.	Section 5.2 Proposed Sanitary Servicing



☐ Verify available capacity in downstream sanitary sewer and/or identification of upgrades necessary to service the proposed development. (Reference can be made to previously completed Master Servicing Study if applicable)	Section 5.2 Proposed Sanitary Servicing
☐ Calculations related to dry-weather and wet-weather flow rates from the development in standard MOE sanitary sewer design table (Appendix 'C') format.	N/A
 Description of proposed sewer network including sewers, pumping stations, and forcemains. 	Section 5.2 Proposed Sanitary Servicing
Discussion of previously identified environmental constraints and impact on servicing (environmental constraints are related to limitations imposed on the development in order to preserve the physical condition of watercourses, vegetation, soil cover, as well as protecting against water quantity and quality).	N/A
 Pumping stations: impacts of proposed development on existing pumping stations or requirements for new pumping station to service development. 	N/A
☐ Forcemain capacity in terms of operational redundancy, surge pressure and maximum flow velocity.	N/A
☐ Identification and implementation of the emergency overflow from sanitary pumping stations in relation to the hydraulic grade line to protect against basement flooding.	N/A
☐ Special considerations such as contamination, corrosive environment etc.	N/A



4.4 Development Servicing Report: Stormwater Checklist

Criteria	Location (if applicable)
 Description of drainage outlets and downstream constraints including legality of outlets (i.e. municipal drain, right-of-way, watercourse, or private property) 	Section 6.0 Storm Sewer Servicing & Section 7.0 Proposed Stormwater Management
Analysis of available capacity in existing public infrastructure.	N/A
 A drawing showing the subject lands, its surroundings, the receiving watercourse, existing drainage patterns, and proposed drainage pattern. 	Pre & Post-Development Plans
☐ Water quantity control objective (e.g. controlling post-development peak flows to pre-development level for storm events ranging from the 2 or 5-year event (dependent on the receiving sewer design) to 100-year return period); if other objectives are being applied, a rationale must be included with reference to hydrologic analyses of the potentially affected subwatersheds, taking into account long-term cumulative effects.	Section 6.0 Storm Sewer Servicing & Section 7.0 Proposed Stormwater Management
☐ Water Quality control objective (basic, normal or enhanced level of protection based on the sensitivities of the receiving watercourse) and storage requirements.	Section 6.0 Storm Sewer Servicing & Section 7.0 Proposed Stormwater Management
 Description of the stormwater management concept with facility locations and descriptions with references and supporting information. 	Section 6.0 Storm Sewer Servicing & Section 7.0 Proposed Stormwater Management
Set-back from private sewage disposal systems.	N/A
Watercourse and hazard lands setbacks.	N/A
Record of pre-consultation with the Ontario Ministry of Environment and the Conservation Authority that has jurisdiction on the affected watershed.	N/A
Confirm consistency with sub-watershed and Master Servicing Study, if applicable study exists.	N/A
Storage requirements (complete with calculations) and conveyance capacity for minor events (1:5-year return period) and major events (1:100-year return period).	Appendix G



☐ Identification of watercourses within the proposed development and how watercourses will be protected, or, if necessary, altered by the proposed development with applicable approvals.	Site Grading Plan (C101)
 Calculate pre-and post development peak flow rates including a description of existing site conditions and proposed impervious areas and drainage catchments in comparison to existing conditions. 	Appendix G, Section 7.0 Proposed Stormwater Management
Any proposed diversion of drainage catchment areas from one outlet to another.	Section 6.0 Storm Sewer Servicing & Section 7.0 Proposed Stormwater Management
 Proposed minor and major systems including locations and sizes of stormwater trunk sewers, and stormwater management facilities. 	Section 6.0 Storm Sewer Servicing & Section 7.0 Proposed Stormwater Management
☐ If quantity control is not proposed, demonstration that downstream system has adequate capacity for the post-development flows up to and including the 100-year return period storm event.	N/A
☐ Identification of potential impacts to receiving watercourses	N/A
☐ Identification of municipal drains and related approval requirements.	N/A
 Descriptions of how the conveyance and storage capacity will be achieved for the development. 	Section 6.0 Storm Sewer Servicing & Section 7.0 Proposed Stormwater Management
100-year flood levels and major flow routing to protect proposed development from flooding for establishing minimum building elevations (MBE) and overall grading.	Site Grading Plan (C101)
☐ Inclusion of hydraulic analysis including hydraulic grade line elevations.	N/A



 Description of approach to erosion and sediment control during construction for the protection of receiving watercourse or drainage corridors. 	Section 8.0 Sediment & Erosion Control
☐ Identification of floodplains — proponent to obtain relevant floodplain information from the appropriate Conservation Authority. The proponent may be required to delineate floodplain elevations to the satisfaction of the Conservation Authority if such information is not available or if information does not match current conditions.	N/A
☐ Identification of fill constraints related to floodplain and geotechnical investigation.	N/A

4.5 Approval and Permit Requirements: Checklist

The Servicing Study shall provide a list of applicable permits and regulatory approvals necessary for the proposed development as well as the relevant issues affecting each approval. The approval and permitting shall include but not be limited to the following:

Criteria	Location (if applicable)
☐ Conservation Authority as the designated approval agency for modification of floodplain, potential impact on fish habitat, proposed works in or adjacent to a watercourse, cut/fill permits and Approval under Lakes and Rivers Improvement Act. The Conservation Authority is not the approval authority for the Lakes and Rivers Improvement Act. Where there are Conservation Authority regulations in place, approval under the Lakes and Rivers Improvement Act is not required, except in cases of dams as defined in the Act.	N/A
☐ Application for Certificate of Approval (CofA) under the Ontario Water Resources Act.	N/A
☐ Changes to Municipal Drains.	N/A
 Other permits (National Capital Commission, Parks Canada, Public Works and Government Services Canada, Ministry of Transportation etc.) 	N/A



4.6 Conclusion Checklist

Criteria	Location (if applicable)
Clearly stated conclusions and recommendations	Section 9.0 Summary
	Section 10.0 Recommendations
☐ Comments received from review agencies including the City of Ottawa and information on how the comments were addressed. Final sign-off from the responsible reviewing agency.	All are stamped
All draft and final reports shall be signed and stamped by a professional Engineer registered in Ontario	All are stamped

