February 2015

# **REPORT ON**

# Phase I Environmental Site Assessment Riverside South Phase 12 708 River Road Ottawa, Ontario

Submitted to: Mary Jarvis, MCIP, RPP Vice President, Land Development Urbandale Corporation 2193 Arch Street Ottawa, Ontario K1G 2H5

REPORT

Report Number:

**Distribution:** 

1407021

- 1 e-copy Urbandale Corporation
- 7 copies Urbandale Corporation
- 1 copy Golder Associates Ltd.





# **Executive Summary**

Golder Associates Ltd. ("Golder") was retained by Urbandale Corporation ("Urbandale") to conduct a Phase I Environmental Site Assessment ("Phase I ESA") of the property located at 708 River Road, Ottawa, Ontario (herein after referred to as the "Site" and "Phase I Property"), as shown on Figure 1. The legal description of the Site is: Part of Lot 21, Broken Front Concession (Rideau Front), Gloucester, Ontario. The property identification number (PIN) for the Site is 04589-1836.

The Executive Summary highlights key points from the report only; for complete information and findings, as well as the limitations, the reader should examine the complete report.

At the time of the Site reconnaissance, conducted on October 3, 2013, the Site consisted of an approximately 15 hectare (37.1 acres) parcel of undeveloped, vacant land that is overgrown with vegetation. The topography of the Site appeared to be quite uneven. No buildings or structures were observed on the Site. All boundaries of the Site are at grade with the surrounding properties with the exception of the western edge of the property which slopes downward to the boundary at the Rideau River.

Based on the information obtained and reviewed as part of this Phase I ESA, the Site was developed with residential and/or agricultural buildings and agricultural fields from prior to 1955. All of the buildings were removed/demolished by 2002. From 2002 to present, the Site has been undeveloped, vacant and vegetated land. The surrounding properties within 250 metres of the Site boundaries were also developed prior to 1955 with residential and commercial buildings to the north, agricultural land to the east (with development beginning in 1999) and residential properties to the south. The Rideau River lies to the west.

This Phase I ESA was completed in accordance with Ontario Regulation ("O. Reg.") 153/04 and included a review of available current and historical information on the Site and surrounding properties, a Site walkover, interviews, evaluation of readily available information, and reporting, subject to the limitations outlined in Section 9.0 of this report. The Site is not considered an enhanced investigation property as defined by O.Reg. 153/04.

Based on the information obtained and reviewed as part of this Phase I ESA, there were no areas of potential environmental concern (APEC) identified in association with the Site.

A Phase II ESA is not recommended for the Site.

Based on the response from the Ministry of Natural Resources and Forestry (MNRF), there is a potential for Species at Risk and Species of Special Concern to be present on the Site or in proximity to it. Therefore, Golder recommends that:

A single Site visit is carried out by a field biologist to determine if any of the species at risk are present on the Site (provided it is undertaken in the appropriate season). If any are seen on-Site, the MNRF would need to be engaged to determine appropriate next steps before proceeding with construction.





## PHASE I ENVIRONMENTAL SITE ASSESSMENT 708 RIVER ROAD, OTTAWA, ONTARIO

# **Table of Contents**

EXE	XECUTIVE SUMMARYi				
1.0	INTRO	DUCTION	1		
	1.1	Phase I Property Information	1		
2.0	SCOP	E OF INVESTIGATION	2		
3.0	RECO	RDS REVIEW	3		
	3.1	General	3		
	3.1.1	Phase I Study Area Determination	3		
	3.1.2	First Developed Use Determination	3		
	3.1.3	Fire Insurance Plans	3		
	3.1.4	Chain of Title	3		
	3.1.5	City Directories	3		
	3.1.6	Environmental Reports	4		
	3.2	Environmental Source Information	5		
	3.2.1	Environmental Risk Information Services Report	5		
	3.2.2	Ministry of the Environment and Climate Change	7		
	3.2.3	The City of Ottawa	7		
	3.2.4	Ministry of Natural Resources and Forestry	7		
	3.2.5	Technical Standards and Safety Authority, Fuel Safety Division Records	8		
	3.3	Physical Setting Sources	8		
	3.3.1	Aerial Photographs	8		
	3.3.2	Topography, Hydrology and Geology	11		
	3.3.3	Fill Materials	12		
	3.3.4	Water Bodies and Areas of Natural Significance	12		
	3.3.5	Well Records	12		
	3.4	Site Operating Records	13		
4.0	INTER	VIEWS	14		
5.0	SITE F	RECONNAISSANCE	15		
	5.1	General Requirements	15		
	5.2	Specific Observations at Phase I Property	15		





#### PHASE I ENVIRONMENTAL SITE ASSESSMENT 708 RIVER ROAD, OTTAWA, ONTARIO

	5.2.1	Phase I Property Details	15
	5.2.2	Enhanced Investigation Property	16
	5.3	Surrounding Land Use	17
	5.4	Written Description of Investigation	17
6.0	REVIEV	N AND EVALUATION OF INFORMATION	19
	6.1	Current and Past Uses of the Site	19
	6.2	Potentially Contaminating Activity and Areas of Potential Environmental Concern	20
	6.3	Conceptual Site Model	20
	6.3.1	Uncertainty and Absence of Information	22
7.0	CONCL	USIONS	23
	7.1	Need for a Phase II ESA	23
	7.2	Record of Site Condition Based on Phase I Environmental Site Assessment Alone	23
8.0	REFER	ENCES	24
9.0		TIONS AND USE OF REPORT	25
10.0	STATE	MENT OF COMPLETION	26
11.0	CLOSU	IRE	27
FIGU	IRES		
	e 1 – Ke	ey Plan	
Figur	e 2 – Sit	te Plan	

- Figure 3 Topographic Map
- Figure 4 Areas of Natural and Scientific Interest
- Figure 5 Surficial Geology
- Figure 6 Bedrock Geology
- Figure 7 Soil Survey Complex
- Figure 8 Physiography Map

#### APPENDICES

APPENDIX A ERIS Report

APPENDIX B Regulatory Responses

APPENDIX C Aerial Photographs

APPENDIX D Site Photographs



## 1.0 INTRODUCTION

# 1.1 Phase I Property Information

Golder Associates Ltd. ("Golder") was retained by Urbandale Corporation ("Urbandale") to conduct a Phase I Environmental Site Assessment ("Phase I ESA") of the following property:

Municipal Address	708 River Road, Ottawa, Ontario	
Property Identification Number	04589-1836	
Legal Description	Part of Lot 21, Broken Front Concession (Rideau Front), Gloucester, Ontario	

The Site location is shown on Figure 1 (Key Plan). A plan of the Site is provided as Figure 2. Project North is defined as River Road (directly east of the Site) having a north-south axis. The Site currently consists of vacant lands formerly used for agricultural purposes, and is bordered by existing residential properties (to the north and south), River Road (to the east) and the Rideau River (to the west). Urbandale wishes to propose zoning designations and a development concept that allows for a mix of medium to high-density residential uses.

Authorization to proceed with this Phase I ESA was received from Ms. Mary Jarvis of Urbandale on August 7, 2014. The contact information for the Site owner is:

Site Owner	Address	Contact Information	
Urbandale Corporation	2193 Arch Street, Ottawa, Ontario K1G 2H5	Ms. Mary Jarvis E-mail: mjarvis@urbandale.com	

1





# 2.0 SCOPE OF INVESTIGATION

A Phase I ESA is a preliminary qualitative assessment of the environmental condition of a property, based on a review of current activities and historical information for the Site and a review of relevant and readily available environmental information for the surrounding properties located within a 250 metre ("m") radius of the municipal boundary of the Site (collectively referred to as the "Phase I Study Area"). The boundaries of the Phase I Study Area are presented in Figure 2.

According to Ontario Regulation ("O. Reg.") 153/04 *Records of Site Condition*, the objectives of a Phase I ESA are to:

- Develop a preliminary determination of the likelihood that one or more contaminants have affected any land or water on, in or under the Site;
- Determine the need for a Phase II Environment Site Assessment (ESA);
- Provide a basis for carrying out a Phase II ESA, if required;
- Provide adequate preliminary information about environmental conditions in the land or water on, in or under the Site for the conduct of a risk assessment following completion of a Phase II ESA; and,
- Identify and report on evidence of actual and/or potential contamination on the Site from current and historical activities at the Site or from adjacent properties.



## 3.0 RECORDS REVIEW

## 3.1 General

#### 3.1.1 Phase I Study Area Determination

For the purpose of this Phase I ESA, the Phase I Study Area is the area within a 250 metre radius of the boundaries of the Site. Based on Golder's review of the historical and current information compiled as part of this Phase I ESA for the area surrounding the Site and observations of neighbouring properties made during the Site visit, it was concluded that an assessment of information pertaining to properties within 250 metre of the Site was sufficient to achieve the objectives of the Phase I ESA.

#### 3.1.2 First Developed Use Determination

The date of first developed use of the Phase I Property was determined based on review of the available aerial photographs both from the National Air Photo Library and the City of Ottawa, through its interactive web mapping application: geoOttawa. The Phase I Property was developed with two (2) agricultural homesteads (consisting of residential and/or agricultural buildings and agricultural fields) before 1955. From 1965 onwards, the number of buildings associated with each homestead decreased and the agricultural fields transitioned to vacant land or pasture, until 2002 when no further buildings were visible on the Site. The fields appear to have been vacant land since this time, with some trees. The surrounding properties consisted of residential and commercial buildings to the north, agricultural land to the east (with development beginning in 1999) and residential properties to the south.

#### 3.1.3 Fire Insurance Plans

Research was carried out at the National Archives in Ottawa, Ontario to review fire insurance plans or drawings for the Site. No fire insurance plans were available for the Phase I Property or Study Area.

### 3.1.4 Chain of Title

The current owner (Urbandale) first took ownership of the Phase I Property in 1971 and has owned the property under various names since that time (see Section 6.1). From Golder's review of aerial photography and other information, the Phase I Property has only ever been developed with residential and/or agricultural properties. Chain of Title information was not ordered as it was deemed that the other information from the records review would satisfy the objectives of the records search and that the information to be provided in a Chain of Title would not contribute additional environmental information relevant to the Phase I ESA.

#### 3.1.5 City Directories

The current owner (Urbandale) first took ownership of the Phase I Property in 1971 and has owned the property under various names since that time (see Section 6.1). From review of aerial photography and other information, the Phase I Property has only ever been developed with residential and/or agricultural properties. However, commercial development of properties within the Study Area commenced between 1999 and 2002 and therefore Golder contracted Environmental Risk Information Services (ERIS) to conduct a search of city directories (found in Appendix A). A review of the city directories from 1962, 1967, 1972, 1977/1978, 1981/1982, 1987, 1992, 1996/1997, 2001/2002, 2006/2007 and 2011 indicated that the address for the Site has never been listed. A review of historical city directories for surrounding properties (within 250 m) provided the following listings:

- 2006/2007:
  - 665 Earl Armstrong Road: Riverside South Medical Centre, Goodfellow Cleaners Inc., Riverside South Dental Centre, Riverside South Chiropractic Centre, Gabriel Pizza, Changes for Women, Tiny Hoppers, Professional Physiotherapy Centres, Furelli Hair Design, Broadway Bar & Grill, Puretan Tanning Studio
  - 671 River Road: Moncion's Independent Grocer
  - 685 River Road: Goodlife Fitness Clubs, Drugstore Pharmacy, MacEwen Petroleum Inc.
- 2011:
  - 665 Earl Armstrong Road: Bank of Nova Scotia, Riverside South Medical Centre, Goodfellow Cleaners Inc., Riverside South Dental Centre, Changes for Women, Riverside South Chiropractic Centre, Tiny Hoppers, Professional Physiotherapy Centres, Scalantes Hair Design, Broadway Bar & Grill
  - 671 River Road: River Road Medical Clinic, Vineyards Estate Wines, Moncion's Independent Grocer, Drugstore Pharmacy
  - 685 River Road: Goodlife Fitness Clubs, Dr. Delgado Medical Clinic, Teloip Inc., MacEwen Petroleum Inc.

As per the review of city directories a potentially contaminating activity (PCA) may be the MacEwen Petroleum Inc. fuel station located north-east of the intersection of River Road and Earl Armstrong Road (present since at least 2002, based on the aerial photograph review found in Section 3.3.1). At this time, no areas of potential environmental concern (APECs) were identified.

#### 3.1.6 Environmental Reports

No environmental reports related to the Study Area were available for review. A Stage 1 Archaeological Assessment is being completed on the Site by Golder. In addition, a Phase I ESA is being completed by Golder for nearby properties 750 River Road and (part of) 4650 Spratt Road – south and south-east of the Site. As these reports are ongoing, findings have not been incorporated herein.

The following geotechnical reports, related to the Study Area, were completed by Golder for Riverside South Development Corporation:

#### Preliminary Geotechnical Investigation, Proposed Residential Development, Riverside South Community Development Phases 6-9, Ottawa, Ontario, dated September 2009, by Golder Associates Ltd.

Based on this report, the following is of note for the Study Area (east of the Phase I Property):

- Soils at the Site are generally sensitive to disturbance from ponded water, construction traffic and frost;
- During excavation some groundwater inflow should be expected, but suitable pumps should handle the flow; and,
- Clayey soils are highly sensitive to water depletion by trees of high water demand during periods of dry weather and should not be planted closer to structures than the ultimate height of the tree.



#### <u>Geotechnical Investigation, Proposed Residential Development, Summerhill Village (Phase 9), Riverside</u> <u>South Community, Ottawa, Ontario, dated January 2011, by Golder Associates Ltd.</u>

Based on this report, the following is of note for the Study Area (east of the Phase I Property):

- Soils at the Site are generally sensitive to disturbance from ponded water, construction traffic and frost;
- During excavation some groundwater inflow should be expected, but suitable pumps should handle the flow;
- High moisture content of deeper clayey deposits (i.e., silty clay and clayey silt) may make these soils difficult to handle and compact; and,
- Clayey soils are highly sensitive to water depletion by trees of high water demand during periods of dry weather and should not be planted closer to structures than the ultimate height of the tree.

## 3.2 Environmental Source Information

A standard ERIS report for the Site and surrounding area (250 metres) was ordered through ERIS. A copy of the report is attached in Appendix A.

Regulatory information requests and reviews for the Site and/or surrounding area (250 metres) included the following sources: the Ontario Ministry of the Environment and Climate Change, the City of Ottawa, the Ontario Ministry of Natural Resources and Forestry and the Technical Standards and Safety Authority. Copies of the requests and responses are attached in Appendix B.

#### 3.2.1 Environmental Risk Information Services Report

Golder contracted ERIS to conduct a search of environmental sources, including federal, provincial and private sector databases, for information on the Phase I Property and Study Area. A copy of the ERIS report is provided in Appendix A.

The databases searched included the following:

Federal	Provincial	Private	
<ul> <li>Contaminated Sites on Federal Land</li> <li>Environmental Effects Monitoring</li> <li>Environmental Issues Information System</li> <li>Federal Convictions</li> <li>Fisheries &amp; Oceans Fuel Storage Tanks</li> <li>Indian &amp; Northern Affairs Fuel Tanks</li> <li>National Analysis of Trends in Emergencies System (NATES)</li> <li>National Defence &amp; Canadian Forces Fuel Storage Tanks</li> <li>National Defence &amp; Canadian Forces Spills</li> <li>National Defence &amp; Canadian Forces Waste Disposal Sites</li> <li>National PCB Inventory</li> </ul>	<ul> <li>Abandoned Aggregate Inventory</li> <li>Abandoned Inventory</li> <li>Aggregate Mine Information System</li> <li>Borehole</li> <li>Certificates of Approval</li> <li>Certificates of Property Use</li> <li>Commercial Fuel Oil Tanks</li> <li>Compliance and Convictions</li> <li>Drill Hole Database</li> <li>Environmental Activity and Sector Registry</li> <li>Environmental Registry</li> <li>Fuel Storage Tank</li> <li>Fuel Storage Tank – Historic</li> <li>Inventory of Coal Gasification Plants and Tar Sites</li> <li>Inventory of PCB Storage Sites</li> <li>Landfill Inventory Management Ontario</li> <li>List of TSSA Expired Facilities</li> <li>Mineral Occurrences</li> </ul>	<ul> <li>Anderson's Storage Tanks</li> <li>Anderson's Waste Disposal Sites</li> <li>Automobile Wrecking &amp; Supplies</li> <li>Canadian Mine Locations</li> <li>Canadian Pulp and Paper</li> <li>Chemical Register</li> <li>ERIS Historical Searches</li> <li>Oil and Gas Wells</li> <li>Retail Fuel Storage Tanks</li> <li>Scott's Manufacturing Directory</li> </ul>	



#### PHASE I ENVIRONMENTAL SITE ASSESSMENT 708 RIVER ROAD, OTTAWA, ONTARIO

Federal	Provincial	Private
<ul> <li>National Pollutant Release Inventory</li> <li>Parks Canada Fuel Storage Tanks</li> <li>Transport Canada Fuel Storage Tanks</li> </ul>	<ul> <li>Non-Compliance Reports</li> <li>Ontario Oil and Gas Wells</li> <li>Ontario Regulation 347 Waste Generators Summary</li> <li>Ontario Regulation 347 Waste Receivers Summary</li> <li>Ontario Spills</li> <li>Orders</li> <li>Permit to Take Water</li> <li>Pesticide Register</li> <li>Private and Retail Fuel Storage Tanks</li> <li>Record of Site Condition</li> <li>TSSA Historic Incidents</li> <li>TSSA Pipeline Incidents</li> <li>TSSA Variances for Abandonment of Underground Storage Tanks</li> <li>Waste Disposal Sites - MOECC 1991 Historical Approval Inventory</li> <li>Waste Disposal Sites - MOECC CA Inventory</li> <li>Wastewater Discharger Registration Database</li> <li>Water Well Information System</li> </ul>	

Noteworthy records for the Phase I Property included the following:

- Borehole (BORE) There are two (2) borehole listings on the Site. One (1) borehole was completed in August 1960 to a depth of 64.3 metres and the other listing did not contain any relevant information; and,
- Water Well Information System (WWIS) There are three (3) water well listings on the Site. They were constructed between June 1950 and August 1963 with depths ranging from 21.9 metres to 64.3 metres. Their static water levels range from 5.2 metres to 9.1 metres. Two (2) of these were used for domestic purposes while the other was primarily used for livestock.

Noteworthy records for the Phase I ESA Study Area (excluding the Phase I Property) included the following:

- Borehole (BORE) There are 15 borehole listings within the Study Area. The boreholes were completed between August 1954 and November 1999. Their depths range from 1.6 metres to 76.2 metres;
- Water Well Information System (WWIS) There are 20 water well listings within the Study Area. Records indicate that nine (9) of these wells were constructed between November 2002 and August 2010 and were either abandoned or never used. The 11 remaining wells were constructed between August 1954 and November 2002 with depths ranging between 25.9 metres to 82.9 metres. All of these wells were constructed for domestic use. Their static water levels range from 2.1 metres to 17.1 metres; and,
- Fuel Storage Tank (FST) There are three (3) fuel storage tanks within the Study Area. They are located on the north-west corner of the surrounding property – north-east of the intersection of River Road and Earl Armstrong Road. They are steel tanks that were installed in 2002 and used to store gasoline.





Based on review of the ERIS report, the only issue of potential environmental concern identified in association with the Phase I Study Area is the fuel storage tanks north-east of the intersection of River Road and Earl Armstrong Road. However, given that they are located cross-gradient from the Site and the properties are separated by two (2) roads, the likelihood of impacts to the Site is low.

#### 3.2.2 Ministry of the Environment and Climate Change

The Ontario Ministry of the Environment and Climate Change (MOECC) was contacted on August 29, 2014, to determine if the MOECC has maintained a file with respect to the Site. Specifically, the MOECC was asked to provide in writing an Index Review Report with respect to the following:

- Active Orders under the Environmental Protection Act (EPA), the Ontario Water Resource Act (OWRA), and the Pesticides Act (PA); and,
- Approvals under Sections 9 and 39 of the EPA as well as Sections 52 and 53 of the OWRA.

A response was received from Johanne Veilleux of the MOECC on September 4, 2014 and indicated that no Active Orders are outstanding and no Approvals have been issued for the Site.

#### 3.2.3 The City of Ottawa

Golder forwarded a request to the City of Ottawa (refer to copy of correspondence in Appendix B) for the following information for the Site:

- Active orders under the EPA, the OWRA, and the PA;
- Approvals;
- Reports relating to environmental concerns;
- Records of non-compliance or regulatory concerns;
- Dumping infractions, spills or discharges to the environment;
- Violations of sewer use or environmental by-laws;
- Historic information related to landfill or dump Sites on or in proximity to the property; and,
- Any other environmental information.

On November 19, 2014, David Wise of the City of Ottawa responded with a letter (via e-mail from Alejandra Garavito). No activities were listed for either the Phase One Property or properties within 50 metres of the Site.

#### 3.2.4 Ministry of Natural Resources and Forestry

A request to the Ministry of Natural Resources and Forestry (MNRF) was sent on August 29, 2014. Records requested included any information relating to areas of natural significance in the vicinity of the Site, as well as any the other environmental concerns that mav be related to Site and surrounding area. On September 9, 2014, Lyn Garrah, District Planner of the MNRF reported in a letter sent by e-mail that the following Natural Heritage Features (e.g., Provincially Significant Wetlands, Areas of Natural and Scientific Interest, etc.) were identified on or in close proximity to the Site:



- River (Non-Sensitive);
- Unevaluated Wetland (Not evaluated per Ontario Wetland Evaluation System); and,
- Significant Woodlands.

Municipal Official Plans contain additional information related to natural heritage features. The local municipal Official Plan may need to be reviewed for more information such as policies and direction pertaining to activities which may impact natural heritage features.

The MNRF indicated that there is potential for the following Threatened (THR) and/or Endangered (END) species on the Site or in proximity to it:

- Blanding's Turtle (THR); and,
- Butternut (END).

These species, as well as their habitats, are protected by the Endangered Species Act and it is recommended that field surveys be conducted if the proposed development work involves removal or disturbance of natural areas (including overgrown grass areas) or disturbance to structures where nests may be present. If the proposed development is expected to have an impact on these species, a permit under the Endangered Species Act may be required. The MNRF recommends that the MNRF Kemptville office be contacted prior to any activities being carried out.

The MNRF also indicated that there is potential for a Special Concern (SC) species, the Snapping Turtle, on the Site or in proximity to it. Species listed as Special Concern are not protected under the Endangered Species Act; however, some may be protected under the Fish and Wildlife Conservation Act.

It is likely that a single site visit by a field biologist would be sufficient to determine if any of these species are present (provided it was undertaken in the appropriate season). If any are seen on-Site, then the MNRF may need to be engaged. Additional studies and assessments suggested by the MNRF, such as Ecological Site Assessments, are beyond the scope of this Phase I ESA and were not conducted by Golder.

#### 3.2.5 Technical Standards and Safety Authority, Fuel Safety Division Records

The Technical Standards and Safety Authority (TSSA) maintain records related to registered underground storage tanks (USTs) for petroleum-related products. The TSSA was contacted to establish the status of the Site and to identify outstanding instructions, incident or accident reports, fuel spills or contamination records.

On August 29, 2014, Sarah Quibell of the TSSA reported via e-mail that there were no records on file pertaining to the Site or Study Area.

## 3.3 **Physical Setting Sources**

### 3.3.1 Aerial Photographs

Aerial photographs of the Site and vicinity were obtained from the National Air Photo Library (Natural Resources Canada) and were dated 1955, 1965, 1975, 1987 and 1997. The City of Ottawa's geoOttawa portal (web) was also consulted and had aerial photographs dated 1976, 1991, 1999, 2002, 2005, 2007, 2008, 2009 and 2011. Information obtained from the review of the aerial photography is summarized in the table below. Copies of the most relevant aerial photographs are presented in Appendix C.





Golder selected aerial photographs based on availability and date intervals, to help develop an understanding of the history of the development of the Phase I Property and Phase I Study Area. The information obtained from the aerial photography is limited by the quality and scale of the available aerial photographs. The earliest aerial photograph available was from 1955.

Year	Description	Surrounding Area
<b>1955</b> (A14755-110) Scale 1:35,000	The Site is comprised of agricultural fields with two (2) homesteads on the eastern portion of the Site (each consisting of multiple residential and/or agricultural buildings). Trees are scattered across the Site.	<ul> <li>North: Residential properties with multiple buildings and some trees and a larger (possibly commercial) building to the north-east.</li> <li>East: River Road, followed by agricultural fields. Earl Armstrong Road intersects with River Road at the mid-east portion of the Site.</li> <li>South: Residential property with agricultural fields.</li> <li>West: Rideau River.</li> </ul>
<b>1965</b> (A18805-13) Scale 1:25,000	The homesteads are comprised of fewer buildings than in 1955.	As per 1955.
<b>1975</b> (A23968-72) Scale 1:25,000	As per 1965.	As per 1955.
1976 (geoOttawa Image)	As per 1965.	As per 1955.
<b>1987</b> (A31478-161) Scale 1:25,000	The northern homestead now consists of only one small building (remnants of larger building visible) and vacant land. More trees are visible along the edge of the river.	As per 1955.
<b>1991</b> (geoOttawa Image)	The northern homestead appears to be removed, though remnants are visible. The southern homestead now consists of two (2) small buildings (possibly residences) and a silo, as well as an agricultural field. Trees are denser along the south-west border of the Site (along the edge of the river).	North: The commercial property to the north- east consists of two (2) buildings. East: As per 1955. South: As per 1955. West: As per 1955.
<b>1997</b> (A28331-92) Scale 1:7,000	As per 1991.	North: The commercial property to the north- east consists of three (3) buildings. East: As per 1955. South: As per 1955. West: As per 1955.





## PHASE I ENVIRONMENTAL SITE ASSESSMENT 708 RIVER ROAD, OTTAWA, ONTARIO

Year	Description	Surrounding Area	
<b>1999</b> (geoOttawa Image)	The silo associated with the southern homestead is now removed.	<ul> <li>North: As per 1997.</li> <li>East: The agricultural land east of the northern portion of the Site (north of Earl Armstrong Road) is cleared with some development activ occurring.</li> <li>South: Residential property (no further agricultural activity).</li> <li>West: As per 1955.</li> </ul>	
<b>2002</b> (geoOttawa Image)	All buildings associated with the southern homestead are removed (trees remain). The agricultural fields now appear vacant.	<ul> <li>North: As per 1997.</li> <li>East: The western portion of Earl Armstrong Road now redirects to the north-west and intersects with River Road north of the Site. A commercial building (present-day fuel station) is visible at the north-east corner of this intersection.</li> <li>South: As per 1999.</li> <li>West: As per 1955.</li> </ul>	
2005 (geoOttawa Image)	As per 2002.	<ul> <li>North: The commercial buildings to the northeast are no longer present.</li> <li>East: A shopping centre is now visible to the north-east of the Earl Armstrong Road and River Road intersection.</li> <li>South: As per 1999.</li> <li>West: As per 1955.</li> </ul>	
2007 (geoOttawa Image)	As per 2002.	As per 2005.	
2008 (geoOttawa Image)	The Site is now vacant land with some trees.	North: As per 2005. East: The agricultural fields now appear to be vacant (no further activity). South: As per 1999. West: As per 1955.	
<b>2009</b> (geoOttawa Image)	As per 2008.	North: As per 2005. East: Some development activity is occurring south of Earl Armstrong Road. South: As per 1999. West: As per 1955.	
<b>2011</b> (geoOttawa Image)	As per 2008.	<ul> <li>North: One of the buildings has been removed and construction activity is occurring directly north of the Site.</li> <li>East: The fields are majorly cleared and some development activity is occurring.</li> <li>South: As per 1999.</li> <li>West: As per 1955.</li> </ul>	





Based on the aerial photograph review, the Phase I Property appears to have been developed with two (2) agricultural homesteads (consisting of residential and/or agricultural buildings and agricultural fields) from prior to 1955. Between approximately 1965 and 1999 the number of buildings associated with each homestead decreased and the agricultural fields transitioned to vacant land or pasture, until 2002 when no further buildings were visible on the Site. The fields appear to have been vacant land since this time, with some trees. The surrounding properties consisted of residential and commercial buildings to the north, agricultural land to the east (with development beginning in 1999), residential properties to the south and the Rideau River to the west. Little to no change was observed on the Phase I Property from 2002 to 2011.

## 3.3.2 Topography, Hydrology and Geology

The following records were reviewed to identify topographic, geologic and hydrogeological conditions at the Site. The following maps/reports were reviewed to determine the general geological and topographical conditions in the area of the Site:

- Natural Resources Canada Topographical Map 31G5, Ottawa, 11<sup>th</sup> Edition, 1994;
- Ministry of Natural Resources and Forestry, Ontario Geological Survey Map P2716, Paleozoic Geology, Ottawa Area, 1984;
- Geological Survey of Canada Map 1506A, Surficial Geology, Ottawa, 1982; and,
- Geological Survey of Canada Paper 77-11, Map 4, Drift Thickness Trend, 1979.

Refer to Section 5 for additional information on-Site features, as observed at the time of the Site visit.

Торіс	Conditions	Comment / Source
Topography of Site and Surrounding Area	The topography of the Site is quite uneven. There is a significant depression or small valley running north-south that spans the length of the Site. There is also a prominent downward slope on the north-west corner of the Site, to the river.	Site observations and topographic map shown in Figure 3
Overburden Soils	Champlain Sea Sediments:Offshore Marine Deposits:clay, silty clay and silt,commonly calcareous and fossiliferous; locallyoverlain by thin sands. Upper parts are generallymottled or laminated reddish brown and bluish greyand may contain lenses and pockets of sand, butat depth the clay is uniform and blue-grey.Offshore Marine Deposits:clay and silt underlyingerosional terraces; upper part of marine depositsremoved to variable depths by fluvial erosion so inplaces clay is uniform blue-grey; unit includeslenses, bars and channel fills of sand and pocketsof non-marine silt that were formed during terrace(or channel) cutting.Glacial Deposits:Till:plain with local relief < 5 m.	Geological Survey of Canada – Map 1506A, Surficial Geology – Ottawa, Ontario (see Figures 5 and 6)



Торіс	Conditions	Comment / Source
Type of Bedrock	March Formation: interbedded quartz sandstone, sandy dolostone and dolostone.	Ontario Geological Survey – Map P2716, Paleozoic Geology – Ottawa Area
Depth to Bedrock	15 to 25 metres	Geological Survey of Canada, Paper 77-11, Map 4
Inferred Near Surface Groundwater Flow	West toward Rideau River.	Natural Resources Canada – Topographical Map 31G5, Ottawa
Site Grade Relative to the Adjoining Properties	All boundaries of the Site are generally at grade with the surrounding properties, with the exception of the west boundary which slopes downward to the Rideau River.	Site observations and Natural Resources Canada – Topographical Map 31G5, Ottawa
Depth to Groundwater	Depth to groundwater in wells on-Site ranges from 5.2 to 9.1 metres below ground surface (mbgs).	ERIS Report

#### **3.3.3 Fill Materials**

Торіс	Conditions	Comment / Source
Fill Materials	No fill materials were observed at the Site at the time of the Site reconnaissance.	Site observations

## 3.3.4 Water Bodies and Areas of Natural Significance

Торіс	Conditions	Comment / Source
Nearest Open Water Body	Rideau River (immediately to the west) which flows to the north.	Natural Resources Canada – Topographical Map 31G5, Ottawa
Areas of Natural Significance (ANSI)	None identified within the Phase I Study Area (see Figure 4).	MNRF – Make A Map: Natural Heritage Areas (web)

## 3.3.5 Well Records

Торіс	Conditions	Comment / Source	
Water Wells on-Site (location, stratigraphy of the overburden, from ground surface to bedrock, depth to bedrock, depth to water table, drilling date, use)	There are three (3) water well listings on the Site. The wells were constructed between June 1950 and August 1963 with depths ranging from 21.9 mbgs to 64.3 mbgs. Their static water levels range from 5.2 mbgs to 9.1 mbgs. Two (2) of these were used for domestic purposes while the other was primarily used for livestock.	ERIS Report	





Торіс
Water Wells on the Neighbouring Properties (location, stratigraphy of the overburden, from ground surface to bedrock, depth to bedrock, depth to water table, drilling rate, use)

# 3.4 Site Operating Records

At the time of the Site visit, the Phase I Property was undeveloped. No Site Operating Records were provided to Golder in association with the property.





## 4.0 INTERVIEWS

Ms. Mary Jarvis, employed by Urbandale (hereinafter referred to as the "Site Representative"), responded to an environmental questionnaire detailing historical and current Site operations. Pursuant to the requirements of O. Reg. 153/04, the Site Representative was interviewed as the "current owner" with knowledge of current Site operations.

Relevant information obtained by interviews is provided in the Section 5.0.





# 5.0 SITE RECONNAISSANCE

## 5.1 General Requirements

On behalf of Golder, Ms. Alyssa Troke visited the Site for approximately one hour on October 3, 2014 at 9:00 am. The Site visit consisted of a walk-through of the cleared areas of the Site, publicly accessible from the East boundary of the Site along River Road, as well as a cursory inspection of neighbouring properties from the Site and publicly accessible areas. The weather conditions were sunny and the temperature was approximately 20°C. The Site was unoccupied (i.e., no operations occurring at the Site).

Photographs of relevant features noted during the Site visit are attached in Appendix D.

# 5.2 Specific Observations at Phase I Property

The specific observations made during the Site visit are presented herein.

#### 5.2.1 Phase I Property Details

Торіс	Observations	Comment / Source	
Total Area of the Site	Approx. 15 hectares (37.1 acres).	Site Representative Site observations	
Number and Age of Buildings on the Site	No buildings or structures were present at the Site.		
Building Areas	Not applicable.	Site observations Site observations	
Number of Floors (include all levels, whether above or below ground)	Not applicable.		
Number, Age, and Depth of Levels Below Ground Level	Not applicable.	Site observations	
Number and Details of all Aboveground Storage Tanks (ASTs)	No ASTs were observed or reported on the Phase I Property.	Site observations and ERIS report	
Number and Details of all Underground Storage Tanks (USTs)	No USTs were observed or reported on the Phase I Property.	Site observations and ERIS report	
Potable and Non-Potable Water Sources	No potable or non-potable water source is reportedly available on the Site.	Site observations and Site Representative	
Utility Lines Present (i.e., Electrical, Natural Gas, other)	No utility drawings are available for the Site. Given Golder's understanding of the Site, the absence of these layout drawings does not represent a significant deviation. Overhead power lines were observed along River Road, east of the Site.	Site observations and Site Representative	
Entry and Exit Points for Site Buildings	Not applicable.	Site observations	
Existing and Former Heating System(s) (include fuel type / source)	Not applicable.	Site observations and Site Representative	





#### PHASE I ENVIRONMENTAL SITE ASSESSMENT 708 RIVER ROAD, OTTAWA, ONTARIO

Торіс	Observations	Comment / Source	
Existing and Former Cooling System(s) (include fuel type / source)	Not applicable.	Site observations and Site Representative	
Drains, Pits, and Sumps (include current use, if any, and former use)	As no buildings or structures were present at the Site there were no drains, pits, or sumps observed or reported.	Site observations and Site Representative	
Unidentified Substances	None identified.	Site observations	
Stains or Corrosion Located near a Potential Discharge Location	None identified.	Site observations	
Location of any Current and Former Wells	There are three (3) water well listings on the Site that were constructed between June 1950 and August 1963. Two (2) are located in the north-west corner of the Site and the other located near the middle of the Site. The wells were not visible at the time of the Site visit.	Site observations and ERIS report	
Sanitary/Process Wastewater Receptor	No sanitary or process wastewater is generated on-Site.	Site observations and Site Representative	
Sanitary Sewer Connection	No sanitary sewer connection is available at the Site.	Site observations and Site Representative	
Septic Systems	No signs or record of any septic systems were on-Site.	Site observations and Site Representative	
Storm Water Flow	Infiltration	Site observations and Site Representative	
Storm Sewer Connection	The Site is not currently connected to municipal storm sewers.	Site observations and Site Representative	
Ground Cover (i.e. grass, gravel, soil, or pavement, etc.)	The Phase I Property was covered with trees and vegetation.	Site observations	
Current or Former Railway Lines or Spurs	None observed or reported.	Site observations and aerial photographs	
Presence of Stained Soil, Vegetation, or Pavement	None observed.	Site observations	
Presence of Stressed Vegetation	None observed.	Site observations	
Presence of Fill and/or Debris Materials	None observed or reported.	Site observations and Site Representative	
Potentially Contaminating Activity	None observed or reported.	Site observations and Site Representative	

## 5.2.2 Enhanced Investigation Property

The Site is not considered to be an enhanced investigation property.





## 5.3 Surrounding Land Use

During the Site visit, a visual reconnaissance of the outdoor land use in the Phase I Study Area was carried out from the Site and publicly accessible areas.

The surrounding properties include residential and vacant land as well as Rideau River, as illustrated on Figure 2.

**North:** The Site is surrounded to the north by residential properties, vacant areas with trees or bushes, and the newly constructed Strandherd-Armstrong Bridge crossing the Rideau River (not shown on base photograph used in Figure 2). To the north-east is a shopping centre (grocery store and small plaza) with a gas station and a dry cleaning store.

**East:** The Site is bounded to the east by River Road, followed by a dense residential area. There is also the shopping centre (grocery store and small plaza) with a gas station and a dry cleaning store to the north-east.

South: The Site is bounded to the south by vacant areas with few trees or bushes.

West: The Site is bounded to the west by the Rideau River.

## 5.4 Written Description of Investigation

At the time of the Site reconnaissance, conducted on October 3, 2014, the Site consisted of an approximately 15 hectare (37.1 acres) parcel of undeveloped, vacant land that is overgrown with vegetation and some trees or bushes. Vegetation cover primarily consists of long grass, small bushes and flowering plants. A large portion of the land on the west side of the Site, along the Rideau River, contains many large bushes while the remainder of the Site contains more isolated trees. The topography of the Site appeared to be quite uneven. There is a large depression or small valley running north-south that spans the length of the Site. There is also a significant downward slope towards the Rideau River along the north-west portion of the Site. The overall slope of the Site is downward to the west toward the Rideau River. All boundaries of the Site are at grade with the surrounding properties except the west boundary which slopes downward to the Rideau River.

No buildings or structures were present on the Phase I Property. There are no activities currently being conducted on the Site. Overhead power lines were observed on the east side of the Site along River Road. At the time of the Site visit, there was no evidence of construction storage or debris. An old fence, constructed of wooden posts and wire, runs east-west and bisects the Site into two halves, a northern half and a southern half. There are some trees that run along this fence. A drainage ditch was observed on the east side of the Site along River Road, with a similar fence running along this east property boundary (west of the ditch). It only spans a portion of the northern half of the Site along a bushy area. There is also an old fence, constructed of metal posts and wire, separating the Site from the residential properties to the north of the Site.

The surrounding property to the north contains two (2) residential properties and vacant areas with some trees and bushes. There is also a former construction area (from construction of the Strandherd-Armstrong Bridge crossing the Rideau River) containing two (2) trucks and some equipment. The surrounding property to the east of the Site is River Road, followed by residential development and shopping centre (north-east). The plaza is located on the north-east corner of the intersection of River Road and Earl Armstrong Road and is therefore separated from the Site by two (2) roads. Within this plaza are a dry cleaning store and a gas station with





three (3) underground fuel storage tanks. The dry cleaning store is only a drop-off depot and is therefore not an issue of potential environmental concern. The gas station is an issue of potential concern. However, given that the groundwater flow direction which is towards the Rideau River places it cross-gradient from the Site, and that it is separated from the Site by two (2) roads, the likelihood of it causing impacts to the Site is low. The property south of the Site consists of few residential properties and vacant fields with some trees or bushes. West of the Site is the Rideau River.





# 6.0 REVIEW AND EVALUATION OF INFORMATION6.1 Current and Past Uses of the Site

The following table summarizes the property uses of the Site over time:

Year	ear Name of the Owner Use		Property Use	Other Observations from Aerial photographs, FIPs, etc.
1955 to 1965	Unknown	Agricultural fields with two (2) homesteads on the eastern portion of the Site (each consisting of multiple residential and/or agricultural buildings).	Agricultural or other use and/or Residential use	The aerial photograph from 1955 shows the Site as agricultural fields with two (2) homesteads, each consisting of multiple residential and/or agricultural buildings, and scattered trees.
1965 to 1971	Unknown	The number of buildings is decreased.	Agricultural or other use and/or Residential use	The surrounding homesteads have fewer buildings than in 1955.
1971 to 1975	Urbandale Realty Corporation Ltd.	As per 1965 to 1971.	Agricultural or other use and/or Residential use	As per 1965 to 1971.
1975 to 1987	Sharel Realty Company Ltd.	As per 1965 to 1971.	Agricultural or other use and/or Residential use	As per 1965 to 1971.
1987 to 1991	Sharel Realty Company Ltd.	The northern homestead now consists of only one small building (remnants of larger building visible) and vacant land.	Agricultural or other use and/or Residential use	Aerial photographs show remnants of the larger residential building.
1991 to 1999			Agricultural or other use and/or Residential use	Aerial photographs show only remnants of the buildings. Two (2) buildings are visible on the commercial property to the north-east.
1999 to 2002	Sharel Realty Company Ltd. The silo associated with the southern homestead is now removed.		Agricultural or other use and/or Residential use	The agricultural land to the north-east (north of Earl Armstrong Road) is cleared with some development activity occurring and a residential property is visible to the south.





Year	Name of the Owner	Description of Property Use	Property Use	Other Observations from Aerial photographs, FIPs, etc.
2002 to 2005	removed (trees remain)		Agricultural or other use	The western portion of Earl Armstrong Road now redirects to the north-west and intersects with River Road north of the Site. A commercial building (present-day fuel station) is visible at the north-east corner of this intersection.
2005 to 2006	Sharel Realty Company Ltd.	As per 2002 to 2005.	Agricultural or other use	The commercial buildings to the north-east are no longer present and a shopping centre is now visible to the north-east of the Earl Armstrong Road and River Road intersection.
2006 to 2008	Urbandale Corporation	As per 2005 to 2006.	Agricultural or other use	As per 2005 to 2006.
2008 to 2014	Urbandale Corporation	Vacant land with some trees or bushes. All buildings have been removed.	Agricultural or other use	To the north, one of the buildings has been removed and construction activity is occurring. To the east, agricultural activity has ceased and development activity is visible.

## 6.2 Potentially Contaminating Activity and Areas of Potential Environmental Concern

Potentially contaminating activities (PCA), which if currently or historically carried out at a Site, may contribute to an area of potential environmental concern (APEC). Based on the information obtained as part of this Phase I ESA, there were no potentially contaminating activities or areas of potential environmental concern identified.

# 6.3 Conceptual Site Model

A Conceptual Site Model (CSM) of the Phase I Study area is provided in Figures 1 to 8. The combined set of figures shows:

- Any existing buildings and structures (none on-Site);
- Water bodies and areas of natural significance (if present) located in the Phase I Study Area;





- Any drinking water wells on the Phase I Property;
- Roads (including names) within the Phase I Study Area;
- Uses of properties adjacent to the Phase I Property;
- Areas where any PCAs have occurred in the Phase I Study Area, including any storage tanks (if identified); and,
- Areas of potential environmental concern (if identified).

The following describes the Phase I ESA CSM based on the information obtained and reviewed as part of this Phase I ESA:

- The Site is currently an undeveloped parcel of vacant and vegetated land. The land on the west side of the Site, along the Rideau River, contains many bushes while the rest of the Site contains isolated trees. The area of the Site is approximately 15 hectares (37.1 acres). No buildings or structures were noted on the Phase I Property and no operations or activities were being carried out at the Site;
- The topography of the Site is quite uneven with a large depression or small valley running north-south and spanning the length of the Site, as well as a significant downward slope towards the Rideau River along the north-west portion of the Site. All boundaries of the Site are generally at grade with the surrounding properties except the west boundary which slopes downward to the Rideau River;
- The Site is bounded to the west by the Rideau River which flows to the north towards the Ottawa River;
- Natural Heritage features, Species at Risk and Species of Special Concern have been identified by the MNRF to be potentially present on the Site or on the nearby lands;
- Surface water runoff is via natural infiltration through the soil, towards the drainage ditch on the east Site boundary, or towards the Rideau River to the west of the Site;
- According to the MOECC water well database in the ERIS report there are three (3) water well listings on the Site. They were constructed between June 1950 and August 1963 with depths ranging from 21.9 metres to 64.3 metres. Their static water levels range from 5.2 metres to 9.1 metres. Two (2) of these were used for domestic purposes while the other was primarily used was for livestock. The wells were not observed during the Site visit;
- At the time of the Phase I ESA, the neighbouring properties within the Phase I Study Area were mainly used for residential purposes, with the exception of the Rideau River to the west;
- Soils at the Site consist of clay, silty clay and silt, overlain by thin sand and underlying erosional terraces as well as glacial till. Bedrock is of the March Formation; interbedded quartz sandstone, sandy dolostone and dolostone; at a depth of 15 to 25 metres;
- The groundwater flow direction on the Site is interpreted to be west towards the Rideau River; and,
- No PCAs or APECs were identified on the Phase I Property or within the Phase I Study Area that may have resulted in APECs on the Site.





### 6.3.1 Uncertainty and Absence of Information

There were no material deviations to the Phase I ESA requirements set out in O.Reg. 153/04 that would cause uncertainty or absence of information that would affect the validity of the findings of this assessment.





## 7.0 CONCLUSIONS

Based on the information obtained and reviewed as part of this Phase I ESA, there were no APECs identified in association with the Site.

A Phase II ESA is not recommended for the Site.

Based on the response from the Ministry of Natural Resources and Forestry (MNRF), there is a potential for Species at Risk and Species of Special Concern to be present on the Site or in proximity to it. Therefore, Golder recommends that:

A single Site visit to be carried out by a field biologist to determine if any of the species at risk are present on the Site (provided it is undertaken in the appropriate season). If any are seen on-Site, the MNRF would need to be engaged to determine appropriate next steps before proceeding with construction.

## 7.1 Need for a Phase II ESA

No APECs were identified at the Phase I Property; therefore, a Phase II ESA is not required.

# 7.2 Record of Site Condition Based on Phase I Environmental Site Assessment Alone

Considering that the Site has been always residential, agricultural or vacant land and is proposed to be developed as a residential subdivision (residential land use), there is no change in the land use from more sensitive to less sensitive. As such, there is no mandatory requirement for filing of a Record of Site Condition for the Site.





## 8.0 **REFERENCES**

The following is a list of all documents or data cited in this report:

Source	Date
Previous Environmental Reports (refer to Section 3.1.6)	
Environmental Risk Information Services	September 24, 2014
Ontario Ministry of the Environment and Climate Change – Ottawa office	September 4, 2014
City of Ottawa	November 19, 2014
Ministry of Natural Resources and Forestry	September 29, 2014
Technical Standards and Safety Authority	August 19, 2014
Aerial Photographs – National Air Photo Library (Natural Resources Canada)	1955, 1965, 1975, 1987 and 1997
Aerial Photograph Images – geoOttawa (Web: http://maps.ottawa.ca/geoOttawa/)	1976, 1991, 1999, 2002, 2005, 2007, 2008, 2009 and 2011
Natural Resources Canada – Topographical Map 31G5, Ottawa, 11th Edition, 1994	October, 2004
Ministry of Natural Resources and Forestry, Ontario Geological Survey – Map P2716, Paleozoic Geology, Ottawa Area, 1984	October, 2004
Geological Survey of Canada – Map 1506A, Surficial Geology, Ottawa, 1982	October, 2004
Geological Survey of Canada – Paper 77-11, Map 4, Drift Thickness Trend, 1979	October, 2004
Ministry of Natural Resources and Forestry – Make a Map: Natural Heritage Areas (Web:http://www.giscoeapp.lrc.gov.on.ca/web/MNR/NHLUPS/NaturalHeritage/View er/Viewer.html)	2013



## 9.0 LIMITATIONS AND USE OF REPORT

This report (the "Report") was prepared for the exclusive use of Urbandale Corporation ("Urbandale") for the express purpose of providing advice with respect to the environmental condition of the Site. In evaluating the Site, Golder Associates Ltd. ("Golder") has relied in good faith on information provided by others as noted in the Report. We have assumed that the information provided is factual and accurate. We accept no responsibility for any deficiency, misstatement or inaccuracy contained in this Report as a result of omissions, misinterpretations or fraudulent acts of persons interviewed or contacted, or incomplete or inaccurate historical information from the various agencies. Any use which a third party makes of this Report, or any reliance on or decisions to be made based on it, is the sole responsibility of such third party. If a third party requires reliance on this Report, prior written authorization from Golder is required. Golder disclaims any responsibility of consequential financial effects on transactions or property values, or requirements for follow-up actions and costs.

The scope and the period of Golder's assessment are described in this Report, and are subject to restrictions, assumptions and limitations. Except as noted herein, the work was conducted in accordance with the scope of work and terms and conditions of Golder's proposal. Golder did not perform a complete assessment of all possible conditions or circumstances that may exist at the Site referenced in the Report. Conditions may therefore exist which were not detected given the limited nature of the assessment Golder was retained to undertake with respect to the Site and additional environmental studies and actions may be required. In addition, it is recognized that the passage of time affects the information provided in the Report. Golder's opinions are based upon information that existed at the time of the writing of the Report. It is understood that the services provided for in the scope of work allowed Golder to form no more than an opinion of the actual conditions at the Site at the time the Site was visited, and cannot be used to assess the effect of any subsequent changes in any laws, regulations, the environmental quality of the Site or its surroundings. Asbestos and mould surveys were not performed. If a service is not expressly indicated, do not assume it has been provided.

The results of an assessment of this nature should in no way be construed as a warranty that the Site is free from any and all contamination from past or current practices.





# **10.0 STATEMENT OF COMPLETION**

The undersigned confirm that this Phase I Environmental Site Assessment was conducted in a manner consistent with the expected standard of care for the consulting industry in Ontario and meets the requirements for Phase I ESAs as set out in O. Reg. 153/04.





## 11.0 CLOSURE

We trust that the information presented in this report meets your current requirements. Should you have any questions or concerns, please do not hesitate to contact the undersigned.

GOLDER ASSOCIATES LTD.

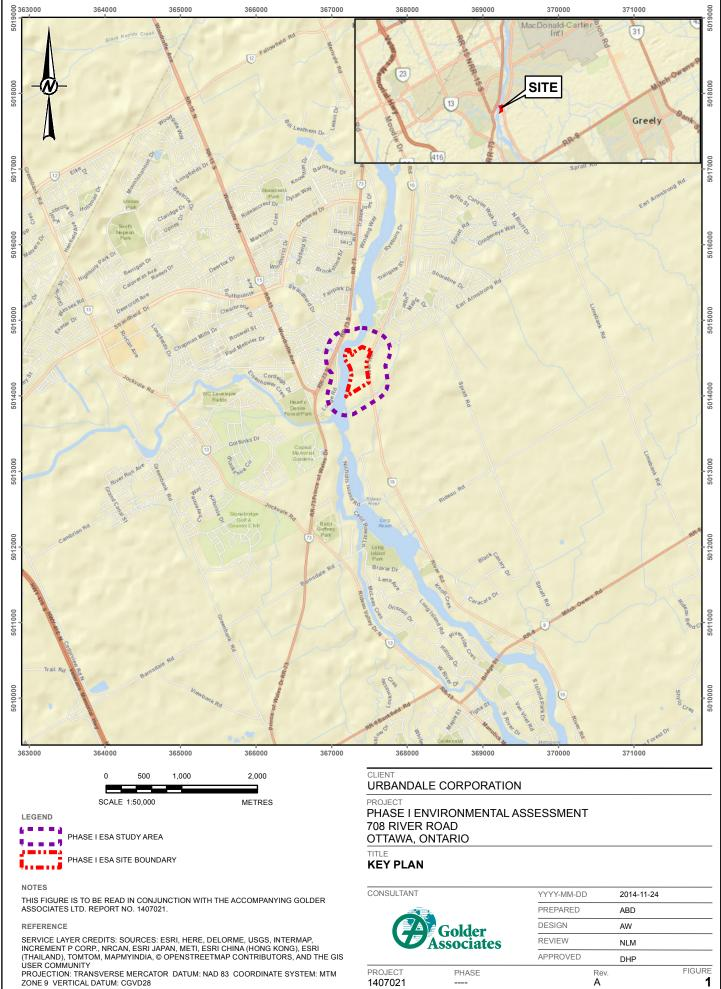
Don Plenderleith, M.Sc., P.Eng., PMP Principal, Qualified Person for ESAs

NLM/AW/DHP/hw/nh

\\golder.gds\gal\ottawa\active\2014\1122 - clg\1407021 urbandale corporation - rs phase 12 - 708 river rd\4 preparation of deliverables\1407021 - 708 river road phase i final report.docx

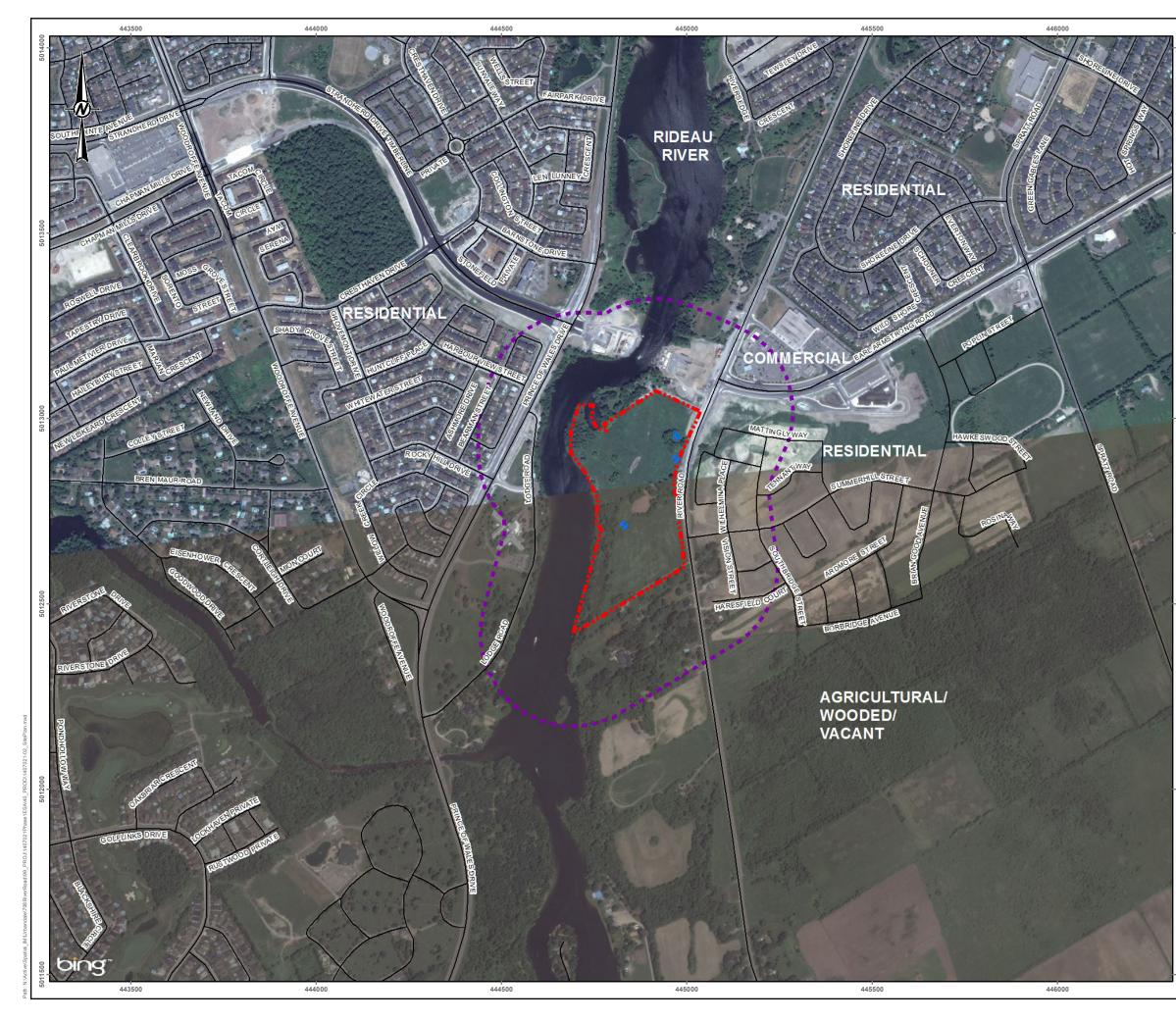
Golder, Golder Associates and the GA globe design are trademarks of Golder Associates Corporation.





ZONE 9 VERTICAL DATUM: CGVD28

1



8	LEGEND
ō	




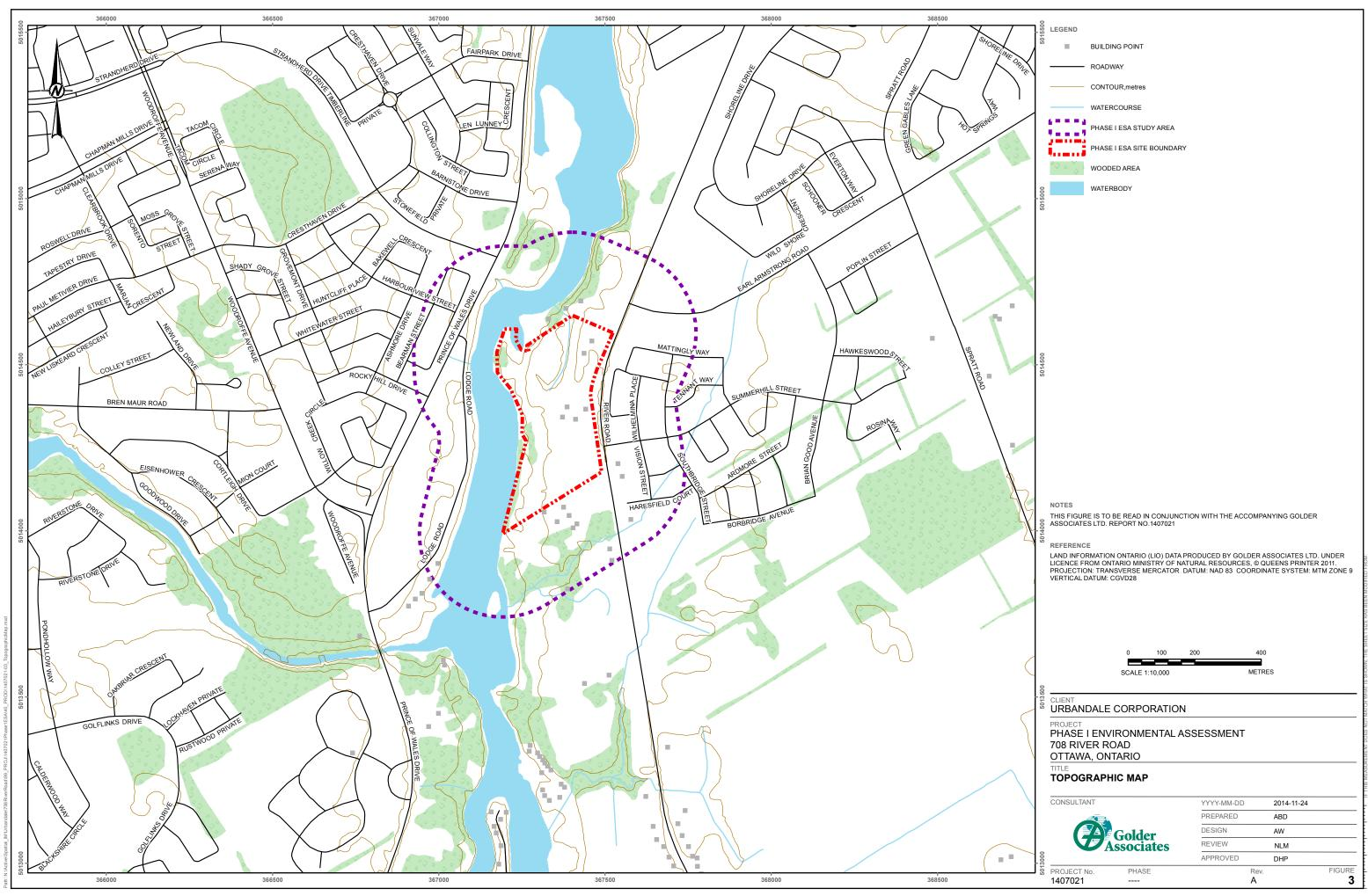
PHASE I ESA SITE BOUNDARY

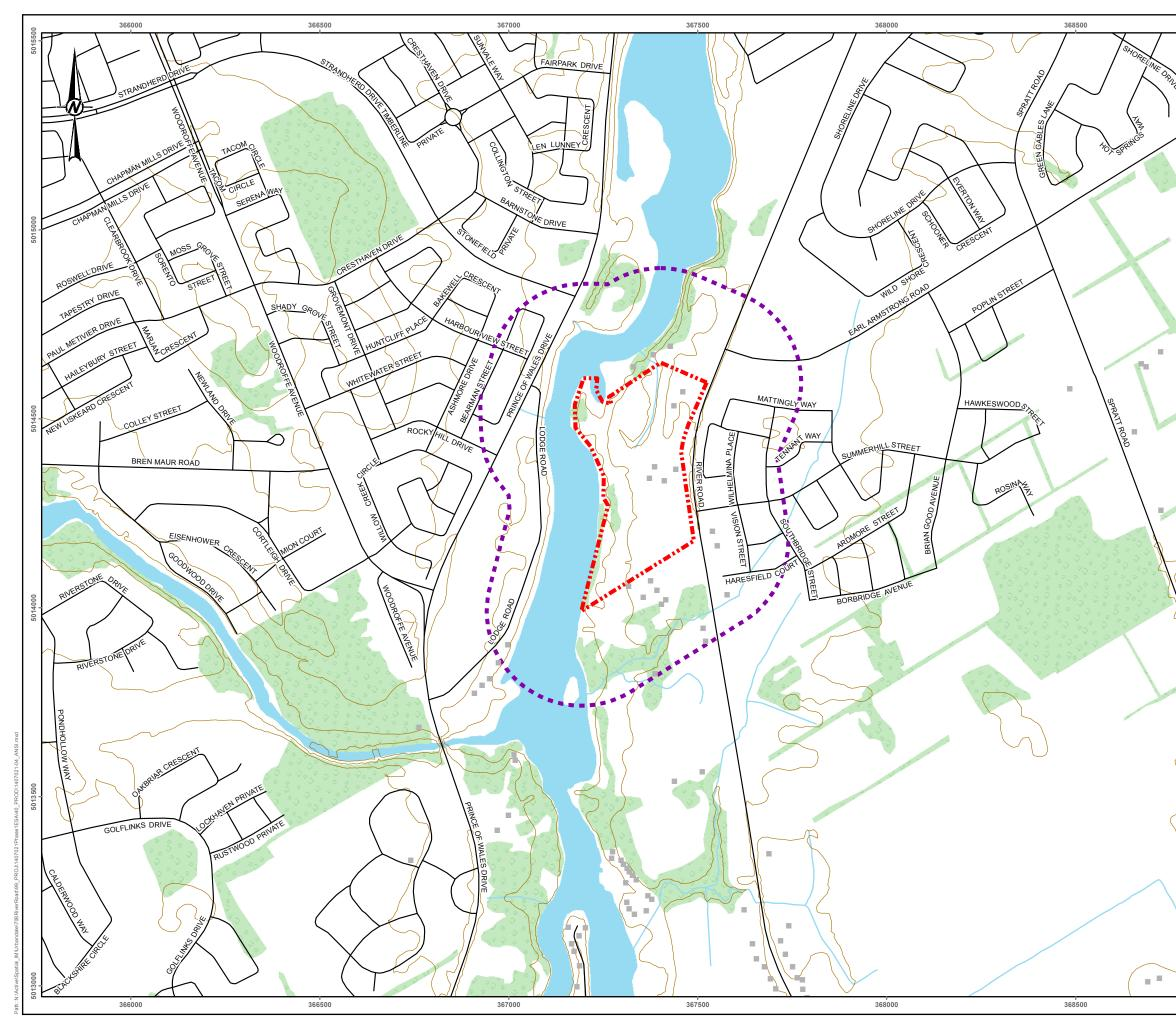
THIS FIGURE IS TO BE READ IN CONJUNCTION WITH THE ACCOMPANYING GOLDER ASSOCIATES LTD. REPORT NO. 1407021

#### REFERENCE

<sup>7</sup> REFERENCE SERVICE LAYER CREDITS: © 2015 DIGITALGLOBE IMAGE COURTESY OF USGS EARTHSTAR GEOGRAPHICS SIO © 2015 MICROSOFT CORPORATION PROJECTION: TRANSVERSE MERCATOR DATUM: NAD 83 COORDINATE SYSTEM: MTM ZONE 9 VERTICAL DATUM: CGVD28

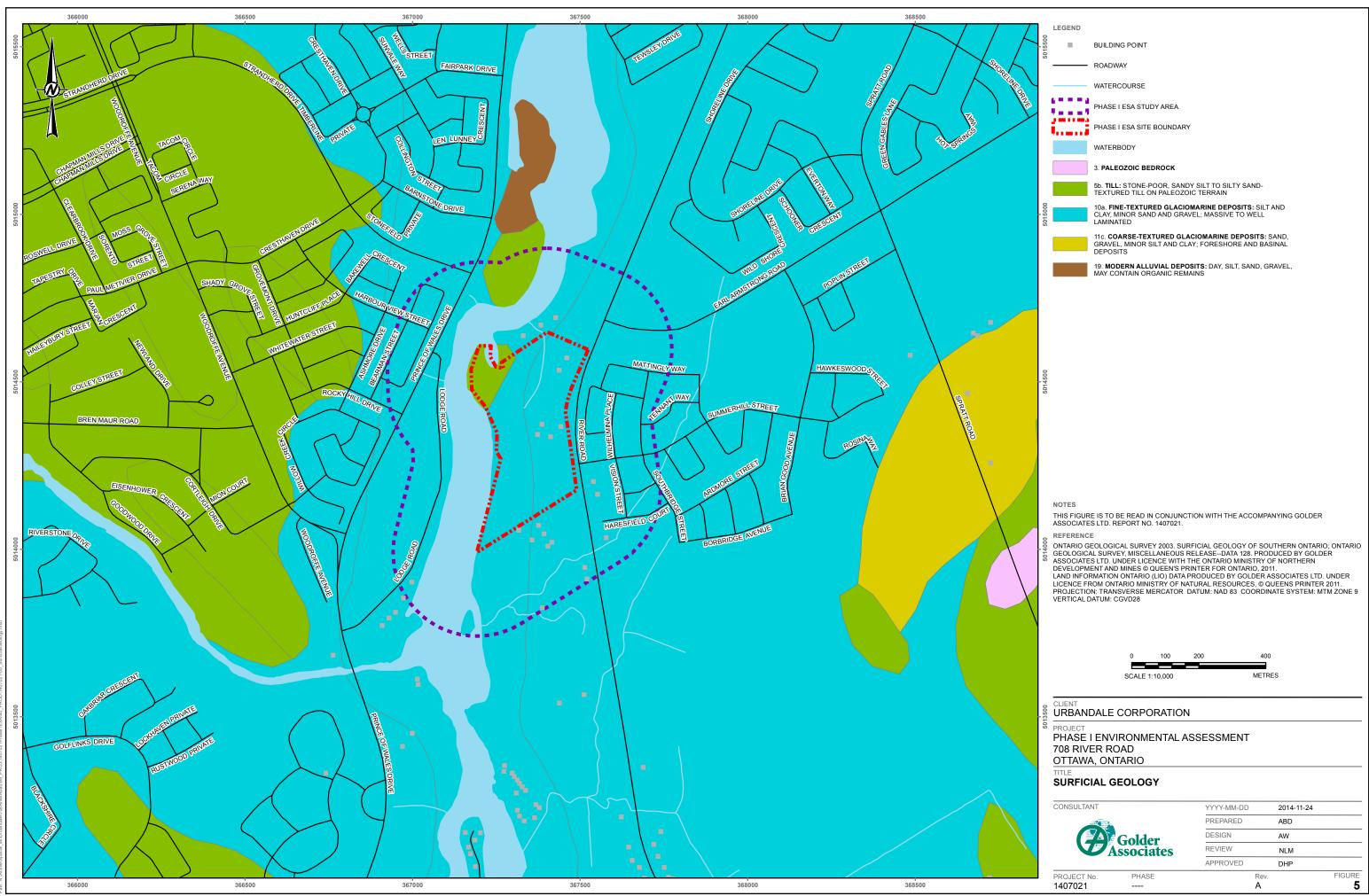


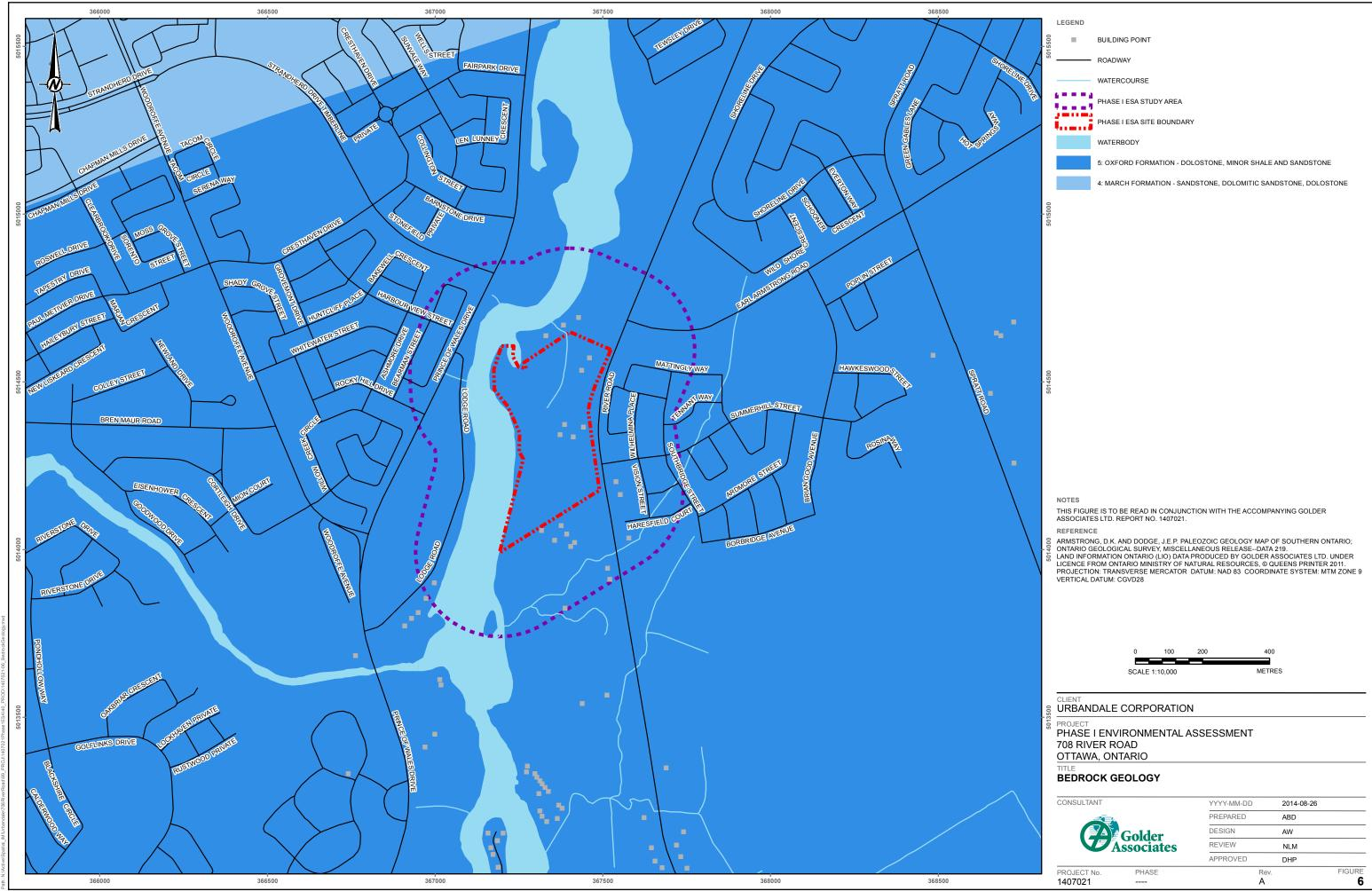


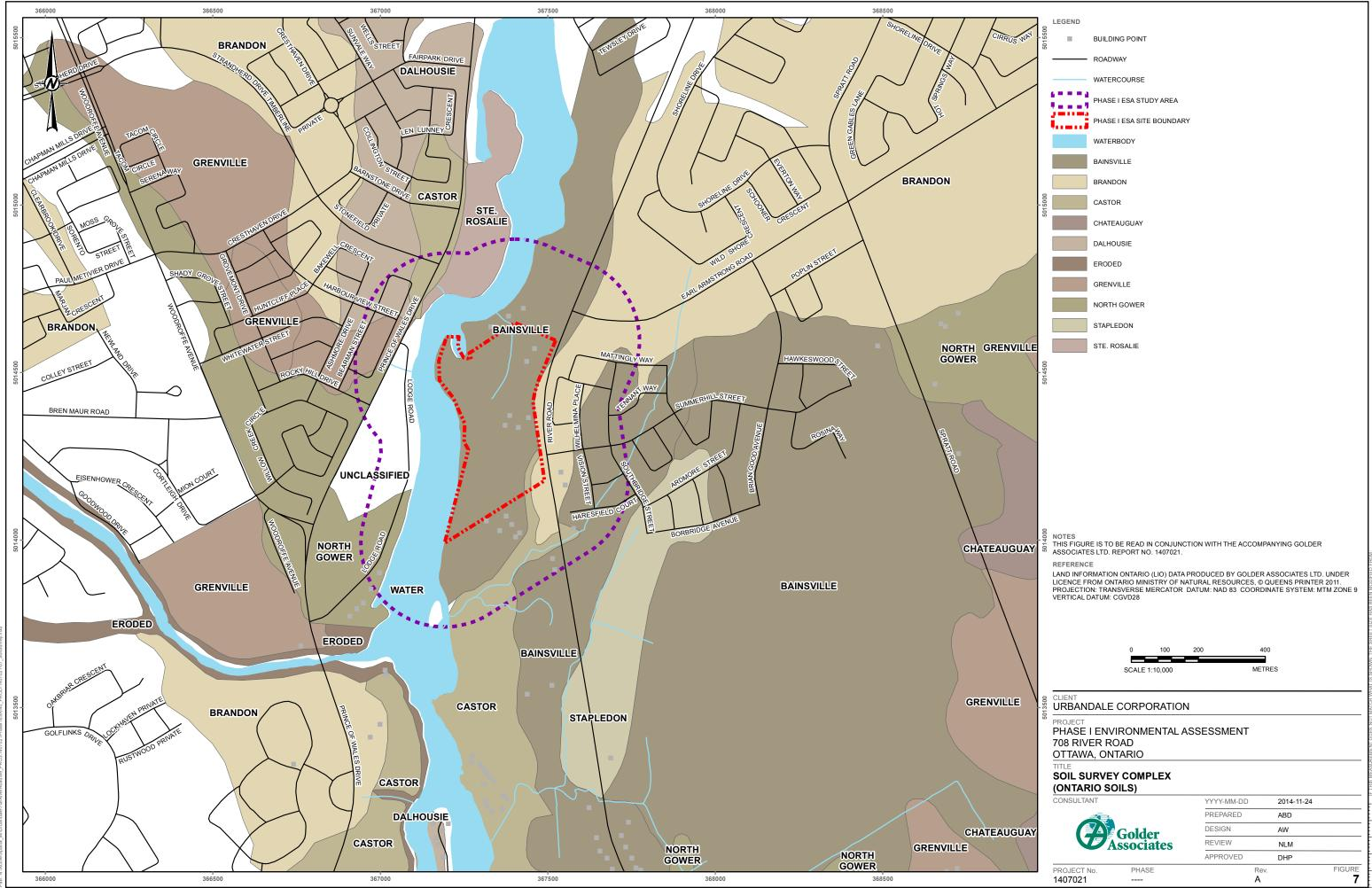


5013000	CONSULTANT	Golder Associates	PREPARED DESIGN REVIEW APPROVED	ABD AW NLM DHP Rev. FIG	GURE
000	CONSULIANI		DESIGN REVIEW	AW NLM	
			DESIGN	AW	
			PREPAREN	ARD	
			YYYY-MM-DD	2014-11-24	
	TITLE	ATURAL AND S	CIENTIFIC INTE	REST	
	708 RIVER F OTTAWA, OI	ROAD			
	PROJECT PHASE I EN	VIRONMENTAL	ASSESSMENT		
5013	CLIENT URBANDAL	E CORPORATIO	N		
5013500					
		SCALE 1:10,000	N	IETRES	
		0 100	200	400	
	PROJECTION: TRA		DATUM: NAD 83 COO	RDINATE SYSTEM: MTM ZC	JNE 9
	LAND INFORMATI	NTARIO MINISTRY OF N	NATURAL RESOURCES,	ER ASSOCIATES LTD. UNDI © QUEENS PRINTER 2011.	
50140	REFERENCE				
1000	THIS FIGURE IS T	O BE READ IN CONJUN REPORT NO.1407021	CTION WITH THE ACCO	MPANYING GOLDER	
	NOTES				
501					
5014500					
501					
5015000	WAT	ERBODY			
	°⊃ ∘ Č ∈ woo	DDED AREA			
	WAT	ERCOURSE			
	PHAS	SE I ESA SITE BOUNDAR	RY		
	PHAS	SE I ESA STUDY AREA			
	CON	TOUR,metres			
	ROA	DWAY			

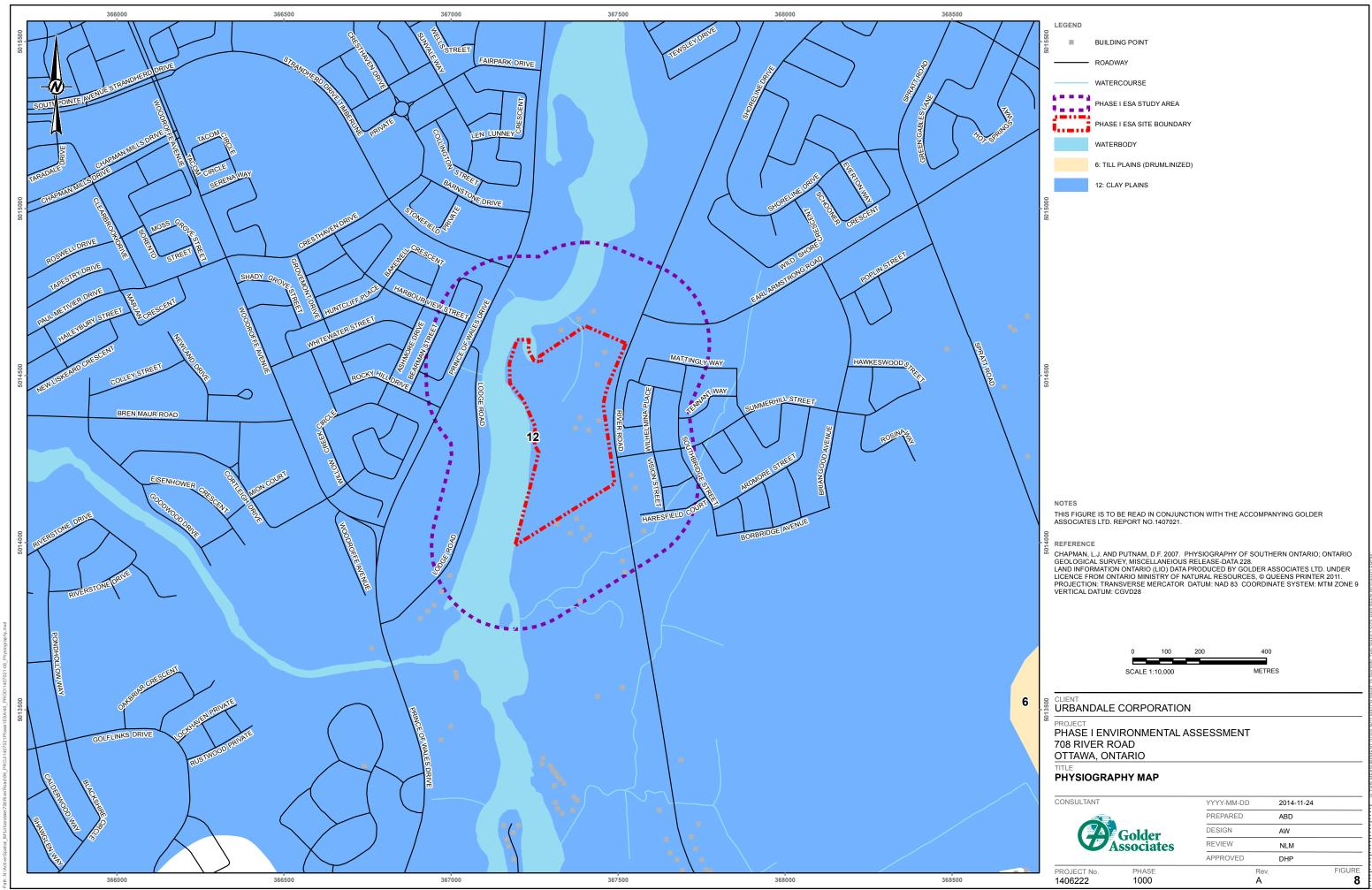
25mm IF THIS MEASUREMENT DOES NOT MATCH WHAT IS SHOWN, THE SHE







25mm PTHIS MEASUREME





# APPENDIX A ERIS Report





# DATABASE REPORT

**Project Property:** 

P.O. Number Report Type: Order #: Requested by: Date: Phase I Environmental Site Assessment River Rd Earl Armstrong Rd Ottawa ON 1406222 Quote - Custom-Build Your Own Report 20140829049 Golder Associates Ltd. September 24, 2014

#### Ecolog ERIS Ltd.

Environmental Risk Information Service Ltd. (ERIS) A division of Glacier Media Inc. P: 1.866.517.5204 E: info@erisinfo.com

www.erisinfo.com

## Table of Contents

Table of Contents	1
Executive Summary	
Executive Summary: Report Summary	3
Executive Summary: Site Report Summary - Project Property	5
Executive Summary: Site Report Summary - Surrounding Properties	7
Executive Summary: Summary By Data Source	11
Map	17
Aerial	18
Detail Report	19
Unplottable Summary	64
Unplottable Report	69
Appendix: Database Descriptions	105
Definitions	

#### Notice: IMPORTANT LIMITATIONS and YOUR LIABILITY

**Reliance on information in Report:** This report DOES NOT replace a full Phase I Environmental Site Assessment but is solely intended to be used as a database review on environmental records.

License for use of information in Report: No page of this report can be used without this cover page, this notice and the project property identifier. The information in Report(s) may not be modified or re-sold.

Your Liability for misuse: Using this Service and/or its reports in a manner contrary to this Notice or your agreement will be in breach of copyright and contract and ERIS may obtain damages for such mis-use, including damages caused to third parties, and gives ERIS the right to terminate your account, rescind your license to any previous reports and to bar you from future use of the Service.

No warranty of Accuracy or Liability for ERIS: The information contained in this report has been produced by EcoLog Environmental Risk Information Services Ltd ("ERIS") using various sources of information, including information provided by Federal and Provincial government departments. The report applies only to the address and up to the date specified on the cover of this report, and any alterations or deviation from this description will require a new report. This report and the data contained herein does not purport to be and does not constitute a guarantee of the accuracy of the information contained herein and does not constitute a legal opinion nor medical advice. Although ERIS has endeavored to present you with information that is accurate, EcoLog ERIS disclaims, any and all liability for any errors, omissions, or inaccuracies in such information and data, whether attributable to inadvertence, negligence or otherwise, and for any consequences arising therefrom. Liability on the part of EcoLog ERIS is limited to the monetary value paid for this report.

**Trademark and Copyright:** You may not use the ERIS trademarks or attribute any work to ERIS other than as outlined above. This Service and Report(s) are protected by copyright owned by EcoLog ERIS Ltd. Copyright in data used in the Service or Report(s) (the "Data") is owned by EcoLog ERIS or its licensors. The Service, Report(s) and Data may not be copied or reproduced in whole or in any substantial part without prior written consent of EcoLog ERIS.

## **Executive Summary**

#### Property Information:

**Project Property:** 

P.O. Number:

Phase I Environmental Site Assessment River Rd Earl Armstrong Rd Ottawa ON

1406222

#### Order Information:

Order No.: Date Requested: Requested by: Report Type:

#### Additional Products:

City Directory Search Insurance Products Insurance Products Insurance Products Land Title Search 20140829049 25/09/2014 Golder Associates Ltd. Quote - Custom-Build Your Own Report

Subject Site plus 5 Adjacent Properties Inspection Reports Fire Insurance Plans Site Specific Plans Title Search

# Executive Summary: Report Summary

Database	Name	Searched	Project Property	Boundary to 0.25km	Total
AAGR	Abandoned Aggregate Inventory	Y	0	0	0
AGR	Aggregate Inventory	Y	0	0	0
AMIS	Abandoned Mine Information System	Y	0	0	0
ANDR	Anderson's Waste Disposal Sites	Y	0	0	0
AUWR	Automobile Wrecking & Supplies	Y	0	0	0
BORE	Borehole	Y	12	19	31
CA	Certificates of Approval	Y	0	0	0
CFOT	Commercial Fuel Oil Tanks	Y	0	0	0
CHEM	Chemical Register	Y	0	0	0
COAL	Inventory of Coal Gasification Plants and Coal Tar Sites	Y	0	0	0
CONV	Compliance and Convictions	Y	0	0	0
CPU	Certificates of Property Use	Y	0	0	0
DRL	Drill Hole Database	Y	0	0	0
EASR	Environmental Activity and Sector Registry	Y	0	0	0
EBR	Environmental Registry	Y	0	0	0
ECA	Environmental Compliance Approval	Y	0	0	0
EEM	Environmental Effects Monitoring	Y	0	0	0
EHS	ERIS Historical Searches	Y	0	1	1
EIIS	Environmental Issues Inventory System	Y	0	0	0
EXP	List of TSSA Expired Facilities	Y	0	0	0
FCON	Federal Convictions	Y	0	0	0
FCS	Contaminated Sites on Federal Land	Y	0	0	0
FOFT	Fisheries & Oceans Fuel Tanks	Y	0	0	0
FST	Fuel Storage Tank	Y	0	3	3
FSTH	Fuel Storage Tank - Historic	Y	0	0	0
GEN	Ontario Regulation 347 Waste Generators Summary	Y	0	5	5
HINC	TSSA Historic Incidents	Y	0	0	0
IAFT	Indian & Northern Affairs Fuel Tanks	Y	0	0	0
INC	TSSA Incidents	Y	0	0	0
LIMO	Landfill Inventory Management Ontario	Y	0	0	0
MINE	Canadian Mine Locations	Y	0	0	0
MNR	Mineral Occurrences	Y	0	0	0
NATE	National Analysis of Trends in Emergencies System (NATES)	Y	0	0	0
NCPL	Non-Compliance Reports	Y	0	0	0
NDFT	National Defence & Canadian Forces Fuel Tanks	Y	0	0	0
NDSP	National Defence & Canadian Forces Spills	Y	0	0	0
NDWD	National Defence & Canadian Forces Waste Disposal Sites	Y	0	0	0

erisinfo.com | EcoLog ERIS Ltd. Order #: 2 Phase I Environmental Site Assessment River Rd Earl Armstrong Rd Ottawa ON

Order #: 20140829049

3

Database	Name	Searched	Project Property	Boundary to 0.25km	Total
NEES	National Environmental Emergencies System (NEES)	Y	0	0	0
NPCB	National PCB Inventory	Y	0	0	0
NPRI	National Pollutant Release Inventory	Y	0	0	0
OGW	Oil and Gas Wells	Y	0	0	0
OOGW	Ontario Oil and Gas Wells	Y	0	0	0
OPCB	Inventory of PCB Storage Sites	Y	0	0	0
ORD	Orders	Y	0	0	0
PAP	Canadian Pulp and Paper	Y	0	0	0
PCFT	Parks Canada Fuel Storage Tanks	Y	0	0	0
PES	Pesticide Register	Y	0	2	2
PINC	TSSA Pipeline Incidents	Y	0	0	0
PRT	Private and Retail Fuel Storage Tanks	Y	0	0	0
PTTW	Permit to Take Water	Y	0	0	0
REC	Ontario Regulation 347 Waste Receivers Summary	Y	0	0	0
RSC	Record of Site Condition	Y	0	0	0
RST	Retail Fuel Storage Tanks	Y	0	0	0
SCT	Scott's Manufacturing Directory	Y	0	0	0
SPL	Ontario Spills	Y	0	2	2
SRDS	Wastewater Discharger Registration Database	Y	0	0	0
TANK	Anderson's Storage Tanks	Y	0	0	0
TCFT	Transport Canada Fuel Storage Tanks	Y	0	0	0
VAR	TSSA Variances for Abandonment of Underground	Y	0	0	0
WDS	Storage Tanks Waste Disposal Sites - MOE CA Inventory	Y	0	0	0
WDSH	Waste Disposal Sites - MOE 1991 Historical Approval	Y	0	0	0
WWIS	Inventory Water Well Information System	Y	19	33	52
		Total:	31	65	96

## Executive Summary: Site Report Summary - Project Property

Мар Кеу	DB	Company/Site Name	Address	Dir/Dist m	Elev diff m	Page Number
<u>1</u>	BORE		ON	-/0.0	90.07	<u>19</u>
<u>1</u>	WWIS		lot 22 ON	-/0.0	90.06	<u>19</u>
<u>2</u>	WWIS		lot 22 ON	-/0.0	86.00	<u>19</u>
<u>3</u>	BORE		ON	-/0.0	86.00	<u>20</u>
<u>3</u>	WWIS		lot 22 ON	-/0.0	86.00	<u>20</u>
<u>4</u>	BORE		ON	-/0.0	86.53	<u>21</u>
<u>4</u>	WWIS		lot 22 ON	-/0.0	86.52	<u>21</u>
<u>5</u>	WWIS		lot 22 ON	-/0.0	87.00	<u>21</u>
<u>6</u>	BORE		ON	-/0.0	86.00	<u>22</u>
<u>6</u>	WWIS		lot 22 ON	-/0.0	86.00	<u>22</u>
<u>8</u>	BORE		ON	-/0.0	86.00	<u>23</u>
<u>8</u>	WWIS		lot 22 ON	-/0.0	86.00	<u>23</u>
<u>9</u>	WWIS		lot 22 ON	-/0.0	86.00	<u>24</u>
<u>11</u>	BORE		ON	-/0.0	94.00	<u>24</u>
<u>17</u>	WWIS		MANOTICK ON	-/0.0	84.55	<u>24</u>
<u>18</u>	WWIS		lot 22 ON	-/0.0	85.86	<u>25</u>
<u>22</u>	WWIS		lot 21 ON	-/0.0	86.00	<u>25</u>

5 <u>erisi</u>

erisinfo.com | EcoLog ERIS Ltd. Order #: 2 Phase I Environmental Site Assessment River Rd Earl Armstrong Rd Ottawa ON

Order #: 20140829049 d Ottawa ON

Мар Кеу	DB	Company/Site Name	Address	Dir/Dist m	Elev diff m	Page Number
<u>23</u>	WWIS		lot 21 ON	-/0.0	86.08	<u>26</u>
<u>25</u>	BORE		ON	-/0.0	86.00	<u>26</u>
<u>25</u>	WWIS		lot 21 ON	-/0.0	86.00	<u>27</u>
<u>26</u>	WWIS		lot 21 ON	-/0.0	86.59	<u>27</u>
<u>32</u>	BORE		ON	-/0.0	85.68	<u>28</u>
<u>32</u>	WWIS		lot 21 ON	-/0.0	85.67	<u>28</u>
<u>33</u>	WWIS		lot 20 ON	-/0.0	90.00	<u>29</u>
<u>36</u>	WWIS		lot 20 ON	-/0.0	90.00	<u>29</u>
<u>37</u>	BORE		ON	-/0.0	90.00	<u>30</u>
<u>43</u>	WWIS		lot 20 ON	-/0.0	90.00	<u>30</u>
<u>45</u>	BORE		ON	-/0.0	87.87	<u>31</u>
<u>48</u>	BORE		ON	-/0.0	87.02	<u>32</u>
<u>50</u>	BORE		ON	-/0.0	89.48	<u>32</u>
<u>54</u>	WWIS		lot 20 con 1 GLOUCESTER ON	-/0.0	84.38	<u>33</u>

## Executive Summary: Site Report Summary - Surrounding Properties

Мар Кеу	DB	Company/Site Name	Address	Dir/Dist m	Elev diff m	Page Number
<u>7</u>	WWIS		lot 21 ON	WNW/34.9	86.00	<u>33</u>
<u>10</u>	BORE		ON	WSW/28.3	88.28	<u>34</u>
<u>10</u>	WWIS		lot 23 ON	WSW/28.3	88.27	<u>34</u>
<u>12</u>	WWIS		lot 21 ON	WNW/40.5	87.72	<u>35</u>
<u>13</u>	WWIS		lot 22 ON	WSW/85.9	85.00	<u>35</u>
<u>14</u>	EHS		3704 Prince of Wales Dr. Ottawa ON	SW/18.6	90.00	<u>36</u>
<u>15</u>	WWIS		lot 22 ON	WSW/102.2	85.94	<u>36</u>
<u>16</u>	BORE		ON	NW/23.4	89.66	<u>36</u>
<u>19</u>	WWIS		lot 23 ON	SW/64.1	88.20	<u>37</u>
<u>20</u>	WWIS		lot 21 ON	NW/28.7	90.00	<u>37</u>
<u>21</u>	BORE		ON	SW/76.6	88.38	<u>38</u>
<u>21</u>	WWIS		lot 23 ON	SW/76.6	88.37	<u>39</u>
<u>24</u>	WWIS		lot 23 ON	SSW/179.5	87.98	<u>39</u>
<u>27</u>	BORE		ON	NW/19.6	90.00	<u>39</u>
<u>27</u>	WWIS		lot 21 ON	NW/19.6	90.00	<u>40</u>
<u>28</u>	WWIS		lot 21 ON	NW/26.5	90.00	<u>41</u>

Мар Кеу	DB	Company/Site Name	Address	Dir/Dist m	Elev diff m	Page Number
<u>29</u>	WWIS		lot 23 ON	SSW/237.3	89.00	<u>41</u>
<u>30</u>	BORE		ON	NNW/141.9	90.00	<u>42</u>
<u>31</u>	BORE		ON	NW/14.1	90.00	<u>42</u>
<u>34</u>	BORE		ON	WSW/233.5	82.07	<u>43</u>
<u>34</u>	WWIS		lot 22 ON	WSW/233.5	82.05	<u>43</u>
<u>35</u>	GEN	GOODFELLOW CLEANERS	665 EARL ARMSTRONG RD UNIT# 11 OTTAWA ON	NNW/233.9	89.00	<u>44</u>
<u>35</u>	GEN	GOODFELLOW CLEANERS	665 EARL ARMSTRONG RD UNIT# 11 OTTAWA ON	NNW/233.9	89.00	<u>44</u>
<u>35</u>	GEN	Riverside South Medical Centre	3-665 Earl Armstrong Rd Ottawa ON K1V 2G2	NNW/233.9	89.00	<u>44</u>
<u>35</u>	GEN	GOODFELLOW CLEANERS	665 EARL ARMSTRONG RD UNIT# 11 OTTAWA ON	NNW/233.9	89.00	<u>44</u>
<u>35</u>	GEN	GOODFELLOW CLEANERS	665 EARL ARMSTRONG RD UNIT# 11 OTTAWA ON K1V 2G2	NNW/233.9	89.00	<u>45</u>
<u>38</u>	BORE		ON	ESE/105.6	97.32	<u>45</u>
<u>39</u>	WWIS		lot 22 con 1 ON	NE/213.5	94.00	<u>45</u>
<u>39</u>	WWIS		lot 22 con 1 ON	NE/213.5	94.00	<u>46</u>
<u>39</u>	WWIS		lot 22 con 1 ON	NE/213.5	94.00	<u>46</u>
<u>40</u>	FST	MACEWEN PETROLEUM	685 RIVER RD GLOUCESTER ON K1V 1C7	NNW/55.0	89.00	<u>47</u>
<u>40</u>	FST	MACEWEN PETROLEUM	685 RIVER RD GLOUCESTER ON K1V 1C7	NNW/55.0	89.00	<u>47</u>
<u>40</u>	FST	MACEWEN PETROLEUM	685 RIVER RD GLOUCESTER ON K1V 1C7	NNW/55.0	89.00	<u>47</u>
<u>41</u>	WWIS		lot 10 con 1 ON	WNW/131.5	79.05	<u>48</u>
<u>42</u>	WWIS		lot 10 con 1 OTTAWA ON	WNW/147.3	80.59	<u>48</u>

erisinfo.comEcoLog ERIS Ltd.Order #: 20140829049Phase I Environmental Site AssessmentRiver Rd Earl Armstrong Rd Ottawa ON

Мар Кеу	DB	Company/Site Name	Address	Dir/Dist m	Elev diff m	Page Number
<u>44</u>	BORE		ON	ESE/76.5	99.28	<u>48</u>
<u>44</u>	WWIS		lot 25 con 1 ON	ESE/76.5	99.27	<u>49</u>
<u>46</u>	WWIS		lot 11 con 1 MANOTICK ON	WNW/163.3	82.08	<u>50</u>
<u>47</u>	PES	1092465 ONTARIO LTD O/A MONCION'S YOUR INDEP	671 RIVER RD OTTAWA ON K1V 2G2	NNW/49.2	89.65	<u>50</u>
<u>47</u>	PES	GROCER 1092465 ONTARIO LTD O/A MONCION'S YOUR INDEP	671 RIVER RD OTTAWA ON K1V2G2	NNW/49.2	89.65	<u>50</u>
<u>47</u>	SPL	GROCER	671 River Road, Gloucester Ottawa ON	NNW/49.2	89.65	<u>51</u>
<u>49</u>	SPL	PRIVATE RESIDENCE	18 LODGE ROAD FURNACE OIL TANK NEPEAN CITY ON K2C 3H1	W/194.7	80.40	<u>51</u>
<u>51</u>	WWIS		lot 10 con 1 OTTAWA ON	W/202.2	80.05	<u>51</u>
<u>52</u>	WWIS		lot 11 con 1 OTTAWA ON	WNW/130.5	79.77	<u>52</u>
<u>53</u>	BORE		ON	NNW/42.7	90.00	<u>52</u>
<u>55</u>	BORE		ON	WNW/238.5	85.92	<u>53</u>
<u>56</u>	WWIS		lot 10 con 1 ON	W/248.6	82.49	<u>53</u>
<u>57</u>	WWIS		lot 20 ON	NNW/164.6	88.00	<u>54</u>
<u>58</u>	WWIS		lot 10 con 1 ON	W/245.1	85.80	<u>54</u>
<u>59</u>	WWIS		lot 11 con 1 OTTAWA ON	WNW/162.9	82.59	<u>55</u>
<u>60</u>	BORE		ON	NNW/80.6	89.72	<u>55</u>
<u>61</u>	BORE		ON	NNW/93.2	88.90	<u>56</u>
<u>61</u>	WWIS		lot 20 ON	NNW/93.2	88.90	<u>56</u>
<u>62</u>	BORE		ON	NNW/32.4	87.25	<u>57</u>

Order #: 20140829049

Map Key	DB	Company/Site Name	Address	Dir/Dist m	Elev diff m	Page Number
<u>63</u>	WWIS		lot 25 con 1 ON	ESE/208.0	100.00	<u>57</u>
<u>63</u>	WWIS		lot 25 con 1 ON	ESE/208.0	100.00	<u>58</u>
<u>64</u>	BORE		ON	NNW/40.5	86.40	<u>59</u>
<u>64</u>	WWIS		lot 20 ON	NNW/40.5	86.35	<u>59</u>
<u>65</u>	BORE		ON	NNW/147.9	86.56	<u>60</u>
<u>66</u>	WWIS		lot 11 con 1 NEPEAN ON	NW/91.6	80.00	<u>60</u>
<u>66</u>	WWIS		lot 11 con 1 NEPEAN ON	NW/91.6	80.00	<u>61</u>
<u>67</u>	BORE		ON	NW/98.2	80.00	<u>61</u>
<u>68</u>	WWIS		lot 11 con 1 NEPEAN ON	NW/106.5	80.00	<u>61</u>
<u>69</u>	BORE		ON	NW/109.5	80.00	<u>62</u>
<u>70</u>	BORE		ON	NW/174.7	81.00	<u>62</u>

# Executive Summary: Summary By Data Source

#### **BORE** - Borehole

A search of the BORE database, dated 1875-Aug 2011 has found that there are 31 BORE site(s) within approximately 0.25 kilometers of the project property.

<u>Site</u>	<u>Address</u>		<u>Map Key</u>
	ON	0.0	<u>1</u>
	ON	0.0	<u>3</u>
	ON	0.0	<u>4</u>
	ON	0.0	<u>6</u>
	ON	0.0	<u>8</u>
	ON	28.3	<u>10</u>
	ON	0.0	<u>11</u>
	ON	23.4	<u>16</u>
	ON	76.6	<u>21</u>
		0.0	<u>25</u>
	ON	19.6	27
	ON	141.9	<u>30</u>
	ON	14.1	
	ON		<u>31</u>
	ON	0.0	<u>32</u>
	ON	233.5	<u>34</u>
	ON	0.0	<u>37</u>
	ON	105.6	<u>38</u>
	ON	76.5	<u>44</u>
	ON	0.0	<u>45</u>

<u>Site</u>	<u>Address</u>		<u>Map Key</u>
	ON	0.0	<u>48</u>
	ON	0.0	<u>50</u>
	ON	42.7	<u>53</u>
	ON	238.5	<u>55</u>
	ON	80.6	<u>60</u>
	ON	93.2	<u>61</u>
	ON	32.4	<u>62</u>
	ON	40.5	<u>64</u>
	ON	147.9	<u>65</u>
	ON	98.2	<u>67</u>
	ON	109.5	<u>69</u>
	ON	174.7	<u>70</u>

#### **EHS** - ERIS Historical Searches

A search of the EHS database, dated 1999-Mar 2013 has found that there are 1 EHS site(s) within approximately 0.25 kilometers of the project property.

<u>Site</u>	<u>Address</u>	<u>Distance m</u>	<u>Map Key</u>
	3704 Prince of Wales Dr. Ottawa ON	18.6	<u>14</u>

#### **FST** - Fuel Storage Tank

A search of the FST database, dated 2010-May 2013 has found that there are 3 FST site(s) within approximately 0.25 kilometers of the project property.

<u>Site</u>	<u>Address</u>	<u>Distance m</u>	<u>Map Key</u>
MACEWEN PETROLEUM INC***	685 RIVER RD GLOUCESTER ON K1V 1C7	55.0	<u>40</u>
MACEWEN PETROLEUM INC***	685 RIVER RD GLOUCESTER ON K1V 1C7	55.0	<u>40</u>
MACEWEN PETROLEUM INC***	685 RIVER RD GLOUCESTER ON K1V 1C7	55.0	<u>40</u>

#### **GEN** - Ontario Regulation 347 Waste Generators Summary

A search of the GEN database, dated 1986-Apr 2014 has found that there are 5 GEN site(s) within approximately 0.25 kilometers of the project property.

<u>Site</u>	<u>Address</u>	Distance m	<u>Map Key</u>
GOODFELLOW CLEANERS INC	665 EARL ARMSTRONG RD UNIT# 11 OTTAWA ON	233.9	<u>35</u>
GOODFELLOW CLEANERS INC	665 EARL ARMSTRONG RD UNIT# 11 OTTAWA ON	233.9	<u>35</u>
GOODFELLOW CLEANERS INC	665 EARL ARMSTRONG RD UNIT# 11 OTTAWA ON K1V 2G2	233.9	<u>35</u>
GOODFELLOW CLEANERS INC	665 EARL ARMSTRONG RD UNIT# 11 OTTAWA ON	233.9	<u>35</u>
Riverside South Medical Centre	3-665 Earl Armstrong Rd Ottawa ON K1V 2G2	233.9	<u>35</u>

#### PES - Pesticide Register

A search of the PES database, dated 1988-Jun 2013 has found that there are 2 PES site(s) within approximately 0.25 kilometers of the project property.

<u>Site</u> 1092465 ONTARIO LTD O/A MONCION'S YOUR INDEP GROCER	Address 671 RIVER RD OTTAWA C	ON K1V2G2	Distance m 49.2	<u>Map Key</u> <u>47</u>
1092465 ONTARIO LTD O/A MONCION'S YOUR INDEP GROCER	671 RIVER RD OTTAWA ON K1V 2G:	2	49.2	<u>47</u>

#### SPL - Ontario Spills

13

A search of the SPL database, dated 1988-Feb 2014 has found that there are 2 SPL site(s) within approximately 0.25 kilometers of the project property.

<u>Site</u>	<u>Address</u>	Distance m	<u>Map Key</u>
	671 River Road, Gloucester Ottawa ON	49.2	<u>47</u>
PRIVATE RESIDENCE	18 LODGE ROAD FURNACE OIL TANK NEPEAN CITY ON K2C 3H1	194.7	<u>49</u>

#### WWIS - Water Well Information System

A search of the WWIS database, dated 1955-Mar 2014 has found that there are 52 WWIS site(s) within approximately 0.25 kilometers of the project property.

Address lot 22 ON	Distance m 0.0	<u>Map Key</u> <u>1</u>
lot 22 ON	0.0	<u>2</u>
lot 22 ON	0.0	<u>3</u>
lot 22 ON	0.0	<u>4</u>
lot 22 ON	0.0	<u>5</u>
lot 22 ON	0.0	<u>6</u>
lot 21 ON	34.9	<u>7</u>
lot 22 ON	0.0	<u>8</u>
lot 22 ON	0.0	<u>9</u>
lot 23 ON	28.3	<u>10</u>
lot 21 ON	40.5	<u>12</u>
lot 22 ON	85.9	<u>13</u>
lot 22 ON	102.2	<u>15</u>
MANOTICK ON	0.0	<u>17</u>
lot 22 ON	0.0	<u>18</u>
lot 23 ON	64.1	<u>19</u>
lot 21 ON	28.7	<u>20</u>
lot 23 ON	76.6	<u>21</u>
lot 21 ON	0.0	<u>22</u>
lot 21 ON	0.0	<u>23</u>
lot 23 ON	179.5	<u>24</u>
lot 21 ON	0.0	<u>25</u>
lot 21 ON	0.0	<u>26</u>
lot 21 ON	19.6	<u>27</u>

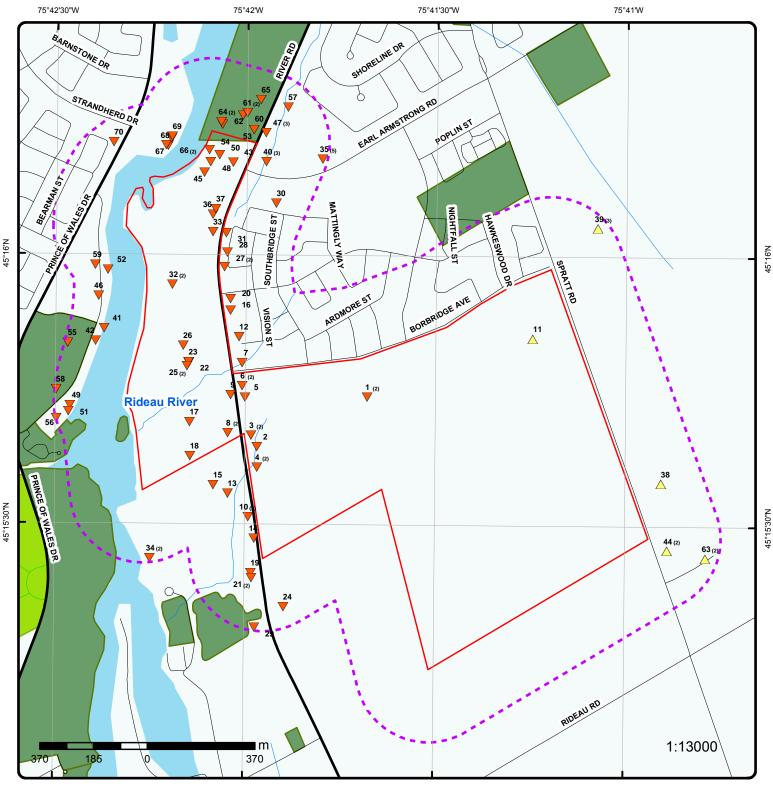
|--|

Address lot 21 ON	Distance m 26.5	<u>Map Key</u> 28
lot 23 ON	237.3	<u>29</u>
lot 21 ON	0.0	<u>32</u>
lot 20 ON	0.0	<u>33</u>
lot 22 ON	233.5	<u>34</u>
lot 20 ON	0.0	<u>36</u>
lot 22 con 1 ON	213.5	<u>39</u>
lot 22 con 1 ON	213.5	<u>39</u>
lot 22 con 1 ON	213.5	<u>39</u>
lot 10 con 1 ON	131.5	<u>41</u>
lot 10 con 1 OTTAWA ON	147.3	<u>42</u>
lot 20 ON	0.0	<u>43</u>
lot 25 con 1 ON	76.5	<u>44</u>
lot 11 con 1 MANOTICK ON	163.3	<u>46</u>
lot 10 con 1 OTTAWA ON	202.2	<u>51</u>
lot 11 con 1 OTTAWA ON	130.5	<u>52</u>
lot 20 con 1 GLOUCESTER ON	0.0	<u>54</u>
lot 10 con 1 ON	248.6	<u>56</u>
lot 20 ON	164.6	<u>57</u>
lot 10 con 1 ON	245.1	<u>58</u>
lot 11 con 1 OTTAWA ON	162.9	<u>59</u>
lot 20 ON	93.2	<u>61</u>
lot 25 con 1 ON	208.0	<u>63</u>
lot 25 con 1 ON	208.0	<u>63</u>

erisinfo.comEcoLog ERIS Ltd.Order #: 2Phase I Environmental Site AssessmentRiver Rd Earl Armstrong Rd Ottawa ON

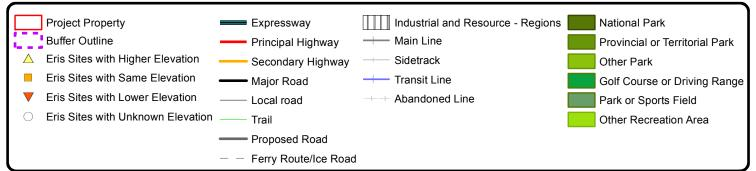
Order #: 20140829049

<u>Address</u>	<u>Distance m</u>	<u>Map Key</u>
lot 20 ON	40.5	<u>64</u>
lot 11 con 1 NEPEAN ON	91.6	<u>66</u>
lot 11 con 1 NEPEAN ON	91.6	<u>66</u>
lot 11 con 1 NEPEAN ON	106.5	<u>68</u>



## Мар

#### Address: River Rd Earl Armstrong Rd, Ottawa, ON



Order No: 20140829049

Source: © 2014 DMTI Spatial Inc.



Aerial

45°16'N

## Order No: 20140829049

## Address: River Rd Earl Armstrong Rd, Ottawa, ON

75°42'W

45°16'N

45°15'N

## **Detail Report**

Map Key	Number Record		Direction/ Distance m	Elevation m	Site	DB	
<u>1</u>	1 of 2	-	/0.0	90.1	ON		BORE
Borehole ID: Use:	:	612019			Type: Status:	Borehole	
Drill Method:	:				UTM Zone:	18	
Easting:		445501.000			Northing:	5012322.000	
Location Acc Elev. Reliabi					Orig. Ground Elev m: DEM Ground Elev m:	0 90.500000	
Total Depth		91.400002			Primary Name:	00.000000	
Township:					Concession:		
_ot:					Municipality:	70 500000	
Completion I Primary Wat		1959-MAR			Static Water Level: Sec. Water Use:	-78.599998	
<u>1</u>	2 of 2		/0.0	90.1	lot 22 ON		wwis
Well ID:		1501673			Lot:	022	
Concession:	•	1301073			Concession Name:	BF	
County:		OTTAWA-CA	ARLETON		Municipality:	GLOUCESTER TOWNSHIP	
Easting Nad	83:	445500.8			Northing Nad83:	5012322	
Zone: Primary Wat	tor Uso	18 Domestic			Utm Reliability: Construction Date:	margin of error : 100 m - 300 m 03-MAR-59	
Sec. Water l		Domestic			Well Depth:	52 ft	
Pump Rate:		4 GPM			Static Water Level:	19 ft	
Flow Rate:					Clear/Cloudy:	CLEAR	
Specific Cap		<del>.</del> .			Final Well Status:	Water Supply	
Construction		Cable Tool			Flowing (y/n):	Ν	
Elevation (m Depth to Bed		90.52 11			Elevation Reliability: Overburden/Bedrock:	Bedrock	
Water Type:		FRESH			Casing Material:	FRESH, MINERIAL	
Details Thickness:					Original Depth:	11 ft	
Material C		PREVIOUSL	Y DUG		Material:	11 ft	
+							
Thickness:					Original Depth:	52 ft	
Material C	olour:	LIMESTONE			Material:	41 ft	
<u>2</u>	1 of 1		/0.0	86.0	lot 22 ON		WWIS
Well ID:		1500328			Lot:	022	
Concession:	•				Concession Name:	BF	
County: Footing Nod	102.	OTTAWA-CA	ARLETON		Municipality:	GLOUCESTER TOWNSHIP	
Easting Nad Zone:	03.	445120.8 18			Northing Nad83: Utm Reliability:	5012152 margin of error : 100 m - 300 m	
∠one. Primary Wat	ter Use:	Domestic			Construction Date:	14-OCT-57	
Sec. Water l		20110000			Well Depth:	51 ft	

erisinfo.com | EcoLog ERIS Ltd. Order #: 2 Phase I Environmental Site Assessment River Rd Earl Armstrong Rd Ottawa ON

Map Key	Numbei Record	•••	Direction/ Distance m	Elevation m	Site	DB
Pump Rate:		5 GPM			Static Water Level:	16 ft
Flow Rate:					Clear/Cloudy:	CLEAR
Specific Cap	acity:				Final Well Status:	Water Supply
Construction	Method:	Cable Tool			Flowing (y/n):	Ν
Elevation (m)		88.16			Elevation Reliability:	
Depth to Bed	drock:	46			Overburden/Bedrock:	Bedrock
Water Type:		FRESH			Casing Material:	FRESH, MINERIAL
Details					Original Day the	10.4
Thickness:					Original Depth:	46 ft
Material Co +	olour:	CLAY			Material:	46 ft
Thickness:					Original Depth:	51 ft
Material Co	olour:	LIMESTON	IE		Material:	5 ft
<u>3</u>	1 of 2		-/0.0	86.0		BORI
					ON	
Borehole ID:		612015			Туре:	Borehole
Use:					Status:	
Drill Method:			-		UTM Zone:	18
Easting:		445101.00	J		Northing:	5012192.000
Location Acc					Orig. Ground Elev m:	89.599998
Elev. Reliabil		15 900000			DEM Ground Elev m:	88.699997
Total Depth r	<i>III.</i>	15.800000			Primary Name: Concession:	
Township: Lot:						
Completion L	Data <sup>.</sup>	1957-NOV			Municipality: Static Water Level:	-3.000000
Primary Wate		1937-1101			Sec. Water Use:	-3.000000
Details						
Stratum ID.	:	218389817	,		Top Depth m:	0
Bottom De	pth m:	14			Stratum Desc:	CLAY.
+ Stratum ID	e	218389818	5		Top Depth m:	14
Bottom Dej	pth m:	15.800000			Stratum Desc:	LIMESTONE. 0005200094LE AT 304.0 FEET.TE,SAND. BLACK. 00080CK. SEISMIC VELOCITY =
<u>3</u>	2 of 2		-/0.0	86.0	lot 22 ON	wwi
Well ID:		1500330			Lot:	022
Concession:		1000000			Concession Name:	BF
County:		OTTAWA-0	CARLETON		Municipality:	GLOUCESTER TOWNSHIP
Easting Nade	83:	445100.8			Northing Nad83:	5012192
Zone:		18			Utm Reliability:	margin of error : 100 m - 300 m
Primary Wate	er Use:	Domestic			Construction Date:	14-NOV-57
Sec. Water L					Well Depth:	52 ft
Pump Rate:		5 GPM			Static Water Level:	12 ft
Flow Rate:					Clear/Cloudy:	CLEAR
Specific Cap	acity:				Final Well Status:	Water Supply
Construction		Cable Tool			Flowing (y/n):	N
Elevation (m)	•	88.67			Elevation Reliability:	
Depth to Bed		46			Overburden/Bedrock:	Bedrock
Water Type:		FRESH			Casing Material:	FRESH, MINERIAL
<b>)</b>						
Details					Original Danilla	EO #
		LIMESTON			Original Depth: Material:	52 ft 6 ft

Phase I Environmental Site Assessment River Rd Earl Armstrong Rd Ottawa ON

Map Key	Numbe Record		Direction/ Distance m	Elevation m	Site	DB	
+ Thickness: Material Co		CLAY			Original Depth: Material:	46 ft 46 ft	
<u>4</u>	1 of 2		-/0.0	86.5	ON		BOR
Borehole ID: Use: Drill Method: Easting: Location Acc	uracy:	612011 445121.00	0		Type: Status: UTM Zone: Northing: Orig. Ground Elev m:	Borehole 18 5012082.000 88.400002	
Elev. Reliabi Total Depth I Township: Lot:	m:	15.800000			DEM Ground Elev m: Primary Name: Concession: Municipality:	88.099998	
Completion L Primary Wate	er Use:	1957-OCT			Static Water Level: Sec. Water Use:		
Details Stratum ID Bottom De <sub>i</sub> +	:	218389808 14	}		Top Depth m: Stratum Desc:	0 CLAY.	
⁺ Stratum ID Bottom De <sub>l</sub>		218389809 15.800000	)		Top Depth m: Stratum Desc:	14 LIMESTONE. 00052Y = 1100. UNSPECIFIED. SEISMIC VELOC 4000. BEDROCK. SEISMIC VELO =	
<u>4</u>	2 of 2		-/0.0	86.5	lot 22 ON		wn
Well ID: Concession:		1500329			Lot: Concession Name:	022 BF	
County: Easting Nada	gg.	OTTAWA-( 445120.8	CARLETON		Municipality: Northing Nad83:	GLOUCESTER TOWNSHIP	
Zone: Primary Wate		18 Domestic			Utm Reliability: Construction Date:	margin of error : 100 m - 300 m 18-OCT-57	
Sec. Water L Pump Rate:		4 GPM			Well Depth: Static Water Level:	52 ft 16 ft	
Flow Rate: Specific Cap	acitv:				Clear/Cloudy: Final Well Status:	CLEAR Water Supply	
Construction Elevation (m	Method:	Cable Tool 88.13			Flowing (y/n): Elevation Reliability:	N	
Depth to Bec Water Type:		46 FRESH			Overburden/Bedrock: Casing Material:	Bedrock FRESH, MINERIAL	
Details Thickness:					Original Depth:	46 ft	
Material Co		CLAY			Material:	46 ft	
⁺ Thickness: Material Co		LIMESTON	ΙE		Original Depth: Material:	52 ft 6 ft	
5	1 of 1		-/0.0	87.0	lot 22 ON		ww
Well ID:		1500327			Lot: Concession Name:	022 BF	

Мар Кеу	Number Record		Direction/ Distance m	Elevation m	Site	DB
County:		OTTAWA-0	CARLETON		Municipality:	GLOUCESTER TOWNSHIP
Easting Nad	183:	445080.8			Northing Nad83:	5012322
Zone:		18			Utm Reliability:	margin of error : 100 m - 300 m
Primary Wat	ter Use:	Domestic			Construction Date:	18-JUL-57
Sec. Water l					Well Depth:	51 ft
Pump Rate:		5 GPM			Static Water Level:	11 ft
Flow Rate:					Clear/Cloudy:	CLEAR
Specific Cap	oacity:				Final Well Status:	Water Supply
Construction		Cable Tool			Flowing (y/n):	N
Elevation (m		88.77			Elevation Reliability:	
Depth to Be		46			Overburden/Bedrock:	Bedrock
Water Type:		FRESH			Casing Material:	FRESH, MINERIAL
Details						
Thickness.	-	GREY			Original Depth:	51 ft
Material C	olour:	LIMESTON	IE		Material:	5 ft
Thickness.	:				Original Depth:	46 ft
Material C		CLAY			Material:	46 ft
6	4 - 6 0		(0.0	00.0		
<u>6</u>	1 of 2		-/0.0	86.0	ON	BOR
Borehole ID:		612022			Туре:	Borehole
Use:	-	0.2022			Status:	20.0.00
Drill Method.					UTM Zone:	18
Easting:	•	445071.00	0		Northing:	5012362.000
Location Act	curacy:	++507 1.000	0		Orig. Ground Elev m:	88.699997
Elev. Reliabl	•				DEM Ground Elev m:	88.900002
Total Depth	•	15.500000			Primary Name:	00.000002
Township:		13.300000			Concession:	
Lot:					Municipality:	
Completion	Data:	1957-JUL			Static Water Level:	
Primary Wat		1937-30L			Sec. Water Use:	
Details	-					
Stratum ID	);	218389833	3		Top Depth m:	0
Bottom De	epth m:	14			Stratum Desc:	CLAY.
+ Stratum ID	) <i>.</i>	218389834	L		Top Depth m:	14
Bottom De		15.500000			Stratum Desc:	LIMESTONE. GREY. 000510.0
Bollom De	φατη.	13.300000			Stratum Desc.	FEET.BEDROCK,LIMESTONE. NE. 00080CK. SEISMIC VELOCITY =
<u>6</u>	2 of 2		-/0.0	86.0	lot 22 ON	ww
		4500000				222
Well ID: Composition		1500326			Lot:	022
Concession:					Concession Name:	
County: Footing Nod	100.		CARLETON		Municipality:	GLOUCESTER TOWNSHIP
Easting Nad	03.	445070.8			Northing Nad83:	5012362
Zone: Drimor / Wor	lor llor:	18 Domostia			Utm Reliability:	margin of error : 100 m - 300 m
Primary Wat		Domestic			Construction Date:	06-JUL-57
Sec. Water l					Well Depth:	51 ft
Pump Rate:		5 GPM			Static Water Level:	11 ft
Flow Rate:					Clear/Cloudy:	CLEAR
Specific Cap					Final Well Status:	Water Supply
Construction		Cable Tool			Flowing (y/n):	Ν
	<u>,)</u> ,	88.94			Elevation Reliability:	
Elevation (m	<i></i>				Overburden/Bedrock:	

Phase I Environmental Site Assessment River Rd Earl Armstrong Rd Ottawa ON

Map Key Num Reco			Direction/ Elevation Distance m m		Site	DB	
Water Type:		FRESH			Casing Material:	FRESH, MINERIAL	
Details Thickness: Material Colour:		CLAY			Original Depth: Material:	46 ft 46 ft	
+ Thickness: Material Co		GREY LIMESTON	IE		Original Depth: Material:	51 ft 5 ft	
8	1 of 2		-/0.0	86.0	ON		BOR
					-		
Borehole ID: Use:		612017			Type: Status:	Borehole	
Drill Method: Easting:		445021.00	n		UTM Zone: Northing:	18 5012202.000	
Location Acc	uracy:	445021.00	0		Orig. Ground Elev m:	89.300003	
Elev. Reliabil Total Depth r		36.599998			DEM Ground Elev m: Brimany Nama:	87.800003	
Township:	11.	30.399990			Primary Name: Concession:		
Lot: Completion L		1961-JUN			Municipality: Static Water Level:	-3.400000	
Primary Wate		1901-301			Sec. Water Use:	-3.400000	
Details							
Stratum ID		218389821 26.799999			Top Depth m: Stratum Desc:	0 CLAY,BOULDERS.	
Bottom Dej +	oun m.	20.799999			Suatum Desc.	CLAT, BOULDERS.	
Stratum ID. Bottom Dej		218389822 36.599998	2		Top Depth m: Stratum Desc:	26.799999 LIMESTONE. GREY. 00120304.0 FEET.TE,SAND. BLACK. 00080C SEISMIC VELOCITY = 14500.	
<u>8</u>	2 of 2		-/0.0	86.0	lot 22 ON		wwi
Well ID:		1500332			Lot:	022	
Concession:		1000002			Concession Name:	BF	
County: Easting Nad&	00.	OTTAWA-0 445020.8	CARLETON		Municipality: Northing Nad83:	GLOUCESTER TOWNSHIP 5012202	
Zone:		445020.8 18			Utm Reliability:	margin of error : 100 m - 300 m	
Primary Wate Sec. Water L		Domestic			Construction Date: Well Depth:	06-JUN-61 120 ft	
Pump Rate:	<i>JSE.</i>	10 GPM			Static Water Level:	25 ft	
Flow Rate:	ooit <i>u</i>				Clear/Cloudy: Final Well Status:	CLOUDY Water Supply	
Specific Capa Construction		Cable Tool			Flowing (y/n):	N	
Elevation (m)		87.82			Elevation Reliability:	De des els	
Depth to Bedrock: Water Type:		88 FRESH			Overburden/Bedrock: Casing Material:	Bedrock FRESH, MINERIAL	
Details							
Thickness: Material Colour:		CLAY, BOI	JLDERS		Original Depth: Material:	88 ft 88 ft	
+ Thickness:		GREY			Original Depth:	120 ft	
	olour:	LIMESTON			Material:	32 ft	

erisinfo.comEcoLog ERIS Ltd.Order #: 2Phase I Environmental Site AssessmentRiver Rd Earl Armstrong Rd Ottawa ON Order #: 20140829049

	DB	Site	Elevation m	Direction/ Distance m	Number o Records	Map Key	
ww		lot 22 ON	86.0	-/0.0	1 of 1	<u>9</u>	
	022	Lot:		0831		Nell ID:	
		Concession Name:				Concession:	
	GLOUCESTER TOWNSHIP 5012332	Municipality:		AWA-CARLETON		County: Easting Nada	
	margin of error : 30 m - 100 m	Northing Nad83: Utm Reliability:		J30.0	03.	one:	
	15-JUL-70	Construction Date:		nestic	ter Use:	rimary Wate	
	94 ft	Well Depth:				ec. Water L	
	20 ft CLOUDY	Static Water Level: Clear/Cloudy:		PM	;	ump Rate: low Rate:	
	Water Supply	Final Well Status:			acity:	pecific Cap	
	N	Flowing (y/n):		le Tool		construction	
		Elevation Reliability:		5		levation (m	
	Bedrock	Overburden/Bedrock:		5		epth to Bec	
	FRESH, MINERIAL	Casing Material:		SH		/ater Type:	
						Details	
	94 ft 22 ft	Original Depth: Material:		EY IDSTONE		Thickness: Material Co	
						+	
	55 ft	Original Depth:		)WN		Thickness:	
	55 ft	Material:		Y	olour:	Material Co	
	72 ft	Original Depth:		ΞY	: (	Thickness:	
	17 ft	Material:	RS	DIUM SAND, BOULDE	olour: I	Material Co	
BOF			94.0	-/0.0	1 of 1	<u>11</u>	
		ON					
	Borehole	Type: Status:		)29	: (	Borehole ID: Ise:	
	18	UTM Zone:				ose. Drill Method:	
	5012522.000	Northing:		071.000		asting:	
	89.900002	Orig. Ground Elev m:		71.000		ocation Acc	
	93.400002	DEM Ground Elev m:				lev. Reliabi	
	00.100002	Primary Name:		.000000		otal Depth i	
		Concession:				ownship:	
		Municipality:				ot:	
	6.400000	Static Water Level:			Date:	Completion L	
		Sec. Water Use:				rimary Wate	
	0	T D		200050		- Details	
	0 TILL.	Top Depth m: Stratum Desc:		389858 00000		Stratum ID Bottom De	
					-	+ Stratum ID	
LE AT	10.700000 GRAVEL,SAND. WATER STABI	Top Depth m: Stratum Desc:		218389859			
	274.0 FEET.E AT 258.0 FEET.CLAY,BOULDERS. BEDROCK,LIMESTONE.						
ww			84.5	-/0.0	1 of 1	<u>17</u>	
		MANOTICK ON					
		Lot:		2221		/ell ID:	
		Concession Name:				Concession:	
	GLOUCESTER TOWNSHIP 5012239	Municipality: Northing Nad83:		AWA-CARLETON		County: Easting Nad83:	
	5012259	Norunny Nau03.		550		_usung nuuu	

Primary Water Use:       Construction Date:       25-M         Pump Rate:       Static Water Level:       Cilear/Cloudy:       It         Pump Rate:       Cilear/Cloudy:       Final Well Status:       Abanc         Posting Nater       Digging       Final Well Status:       Abanc         Construction Method:       Digging       Final Well Status:       Abanc         Details       Thickness:       Original Depth:       ft          Details       Thickness:       Original Depth:       ft          1500333       Lot:       022         Concession:       Ornecession Name:       BF         County:       OTTAWA-CARLETON       Monting Nad83:       50121         Sec. Water Use:       Not Used       Construction Date:       17-AU         Primary Water Use:       Not Used       Construction Date:       17-AU         Pacein Capacity: <th>DB</th> <th></th>	DB	
Elevation (m):       Depth to Bedrock:       Overburden/Bedrock:         Water Type:       Original Depth:       ft         Details       Thickness:       Original Depth:       ft         Material Colour:       1500333       Lot:       022         Well ID:       1500333       Lot:       022         Concession:       OTTAWA-CARLETON       Concession Name:       BF         Councy:       OTTAWA-CARLETON       Northing Nad83:       50121         Zone:       127 GPM       Construction Date:       17-AU         Primary Water Use:       Not Used       Construction Date:       17-AU         Pump Rate:       127 GPM       Static Water Level:       4 th         Popcific Capacity:       FRESH       Classing Material:       7 static Water Level:         Construction Method:       Diamond       Flow Rate:       Original Depth:       4 st         Specific Capacity:       FRESH       Casing Material:       35 ft         Details       Thickness:       Material Colour:       MEDIUM SAND, CLAY, BOULDERS       Original Depth:       42 ft         Material Colour:       GRAVEL, MEDIUM SAND       S6.0       Iot 21       ON         Well ID:       1533456       Lot:	in of error : 30 m - 100 m AY-12 doned-Other	
Thickness: Material Colour:       Original Depth: Material:       ft Material:         13       1 of 1       -/0.0       85.9       lot 22 ON         Well ID:       1500333       Lot:       022         Concession: County:       OTTAWA-CARLETON       BF         Zone:       18       Municipality:       GLOU         Primary Water Use:       Not Used       Construction Date:       17-AU         Primary Water Use:       Not Used       Construction Date:       14 th         Pump Rate:       127 GPM       Static Water Level:       4 th         Flow Rate:       Diamond       B8.03       Corestruction Reliability:       No         Destrist       Thickness:       MEDIUM SAND, CLAY, BOULDERS       Original Depth:       35 ft         **       Thickness:       MEDIUM SAND, CLAY, BOULDERS       Original Depth:       35 ft         **       Thickness:       MEDIUM SAND       Diaterial:       7 ft         22       1 of 1       -/0.0       86.0       Iot 21 oN         Well ID:       1533456       Lot:       021         Concession:       OTTAWA-CARLETON       Northing Nad33:       50124         Zone:       18       18       Municipality:       GL		
ON       Well ID:     1500333     Lot:     022       Concession:     Concession     BF       County:     OTTAWA-CARLETON     Municipality:     GLOU       Easting Nad83:     444890.8     Northing Nad83:     50121       Zone:     18     Utm Reliability:     GLOU       Primary Water Use:     Not Used     Construction Date:     17-AU       Sec. Water Use:     127 GPM     Static Water Level:     4 tr       Pump Rate:     127 GPM     Static Water Level:     4 tr       Flow Rate:     Specific Capacity:     Cear/Cloudy:     CLEA       Construction Method:     Diamond     Elevation Reliability:     N       Velt ID:     Details     FRESH     Casing Material:     FRES       Details     FRESH     Casing Material:     35 ft       Material Colour:     MEDIUM SAND, CLAY, BOULDERS     Original Depth:     42 ft       Material Colour:     GRAVEL, MEDIUM SAND     Material:     7 ft       22     1 of 1     -/0.0     86.0     Iot 21       Concession:     Concession Name:     BF       County:     OTTAWA-CARLETON     Municipality:     GLOU       Well ID:     1533456     Lot:     021       Concession:     Const		
Concession: County:OTTAWA-CARLETON 444890.8Concession Name: Municipality:BF GLOU Northing Nad83:Zone: Primary Water Use: Sec. Water Use: Depth to Bedrock:Not UsedNorthing Nad83: Utm Reliability: margin Construction Date: Vell Depth: Table Capacity: Construction Method: Depth to Bedrock:127 GPMNot UsedConcession Name: Municipality: margin Construction Date: Construction Date: Construction Method: Depth to Bedrock:127 GPMStatic Water Level: Clear/Cloudy: Overburden/Bedrock: Coverburden/Bedrock: 		wwis
County:OTTAWA-CARLETONMunicipality:GLOUEasting Nad83:444890.8Northing Nad83:50121Zone:18Utm Reliability:marginPrimary Water Use:Not UsedConstruction Date:17-AUPump Rate:127 GPMStatic Water Level:4 tfFlow Rate:Clear/Cloudy:CLEASpecific Capacity:DiamondFinal Well Status:Test HConstruction Method:DiamondB8.03Elevation Reliability:Overburden/Bedrock:Depth to Bedrock:Well JD:FRESHCasing Material:FRES Details Thickness: Material Colour:MEDIUM SAND, CLAY, BOULDERSOriginal Depth:35 ft*-Material Colour:GRAVEL, MEDIUM SANDOriginal Depth:42 ft*-frickness: Material Colour:GRAVEL, MEDIUM SANDIot 21 ONOriginal Depth:42 ft*formary and tabes:OTTAWA-CARLETONMunicipality:GLOU Concession Name:BFCounty:OTTAWA-CARLETONMunicipality:GLOU Municipality:GLOU Static Water Level:56 ftCounty:OTTAWA-CARLETONMunicipality:GLOU Municipality:GLOU Static Water Level:56 ftPump Rate:10 GPMStaticCaserCloudy:CLOU Cloudy:StaticPump Rate:10 GPMStatus:Water Clear/Cloudy:Cloudy:CLOU Cloudy:Cloudy:Sec: Water Use:DomesticClear/Cloudy:Cloudy:Cloudy:Pu		
Easting Nad83:444890.8Northing Nad83:50121Zone:18Utm Reliability:marginPrimary Water Use:Not UsedConstruction Date:17-AUSec. Water Use:127 GPMStatic Water Level:4 ftFlow Rate:Specific Capacity:CLEAClear/Cloudy:CLEASpecific Capacity:DiamondFinal Well Status:TestConstruction Method:DiamondFinal Well Status:TestDepth to Bedrock:DiamondFRESHCasing Material:Overburden/Bedrock:Overburden/Bedrock:Water Type:FRESHCasing Material:35 ftMaterial Colour:MEDIUM SAND, CLAY, BOULDERSOriginal Depth:35 ftMaterial Colour:GRAVEL, MEDIUM SANDIot 21ONWell ID:1533456Lot:021Concession:Concession:Concession Name:BFCounty:OTTAWA-CARLETONMunicipality:GLOUEasting Nad83:44487.3Northing Nad83:50124Zone:18Utm Reliability:marginPrimary Water Use:DomesticConstruction Date:7-NCSec. Water Use:DomesticClouty:CLOUSec. Water Use:DomesticClo	JCESTER TOWNSHIP	
Zone:18Utm Reliability:marginPrimary Water Use:Not UsedConstruction Date:17-AUSec. Water Use:127 GPMStatic Water Level:4 thPump Rate:127 GPMStatic Water Level:4 thFlow Rate:DiamondFinal Well Status:Test HSpecific Capacity:DiamondFilowing (y/n):NElevation (m):88.03Elevation Reliability:Overburden/Bedrock:Water Type:FRESHOverburden/Bedrock:Overburden/Bedrock:Overburden/Bedrock:Water Type:FRESHCasing Material:FRES Details Thickness: Material Colour:MEDIUM SAND, CLAY, BOULDERSOriginal Depth: Material:35 ft*-Material Colour:GRAVEL, MEDIUM SANDIot 21 ONOriginal Depth: Material:42 ft221 of 1-⁄0.086.0Iot 21 ONONWell ID: Concession: County:1533456Lot: Construction Date:021 Concession Name:BF Gounty: Motning Nad83:50124 Material:Zone:18Utm Reliability: marginMothing Nad83: Static Water Level:56 ft Final Well Depth:181 ft Static Water Level:56 ft Final Well Status:Water Vater Level:56 ft Final Well Status:Vater Vater56 ft Construction Date:7-NC Construction Date:07-NCWell ID: Concession: Concession: Construction Date:10 GPMStatic Water Level: Construction Date:021 Construction Date:07-NC Con		
Sec. Water Use:Well Depth:42 ftPump Rate:127 GPMStatic Water Level:4 ftFlow Rate:Specific Capacity:Clear/Cloudy:CLEASpecific Capacity:DiamondFinal Well Status:Test HConstruction Method:DiamondFlowing (y/n):NElevation (m):88.03Elevation Reliability:NDepth to Bedrock:Overburden/Bedrock:Overburden/Bedrock:Overburden/Bedrock:Water Type:FRESHCasing Material:FRES DetailsThickness:Material Colour:MEDIUM SAND, CLAY, BOULDERSMaterial:35 ftMaterial Colour:GRAVEL, MEDIUM SANDNorthing Nad83:5012414221 of 1-/0.086.0Iot 210NWell ID:1533456Lot:021021Concession:Concession Name:BFConcession Name:BFCounty:OTTAWA-CARLETONMunicipality:GLOUGLOUSec. Water Use:DomesticConstruction Date:07-NSec. Water Use:10 GPMStatic Water Level:56 ftFlow Rate:10 GPMStatic Water Level:56 ftFlow Rate	in of error : 100 m - 300 m	
Pump Rate: Flow Rate: Specific Capacity: Construction Method: Elevation (m): Depth to Bedrock: Water Type:127 GPM Ising Mathematical Diamond 88.03Static Water Level: Clear/Cloudy: Flowing (y/n): Overburden/Bedrock: Original Depth: Material: Original Depth: Material: Original Depth: Construction Material: Overburden/Bedrock: Overburden/Bedrock: Overburden/Bedrock: Overburden/Bedrock: Overburden/Bedrock: Overburden/Bedrock: Overburden/Bedrock: <br< td=""><td>JG-61</td><td></td></br<>	JG-61	
Flow Rate:       Specific Capacity:       Clear/Cloudy:       CLEA         Specific Capacity:       Diamond       Diamond       Final Well Status:       Test H         Construction Method:       Diamond       88.03       Elevation Reliability:       N         Depth to Bedrock:       Overburden/Bedrock:       Overburden/Bedrock:       Overburden/Bedrock:       Overburden/Bedrock:         Water Type:       FRESH       Casing Material:       FRES         Details       Thickness:       Original Depth:       35 ft         Material Colour:       MEDIUM SAND, CLAY, BOULDERS       Material:       35 ft         *-       Thickness:       Original Depth:       42 ft         Material Colour:       GRAVEL, MEDIUM SAND       Material:       7 ft         22       1 of 1       -/0.0       86.0       lot 21         Well ID:       1533456       Lot:       021         Concession:       Concession Name:       BF         County:       OTTAWA-CARLETON       Municipality:       GLOU         Easting Nad83:       444887.3       Northing Nad83:       50124         Zone:       18       Utm Reliability:       margin         Primary Water Use:       Domestic       Construction		
Specific Capacity: Construction Method: Elevation (m):DiamondFinal Well Status: Flowing (y/n):Test H Flowing (y/n):Depth to Bedrock: Water Type:88.03DiamondElevation Reliability: Overburden/Bedrock: Status: Test H FRES Details Thickness: Material Colour: Material Colour: Material Colour: GRAVEL, MEDIUM SANDOriginal Depth: Material: Test H Material:35 ft Material:22 Concession: Concession: Concession: County: Construction Name: BF County: Domestic1533456Lot: Construction Date: OTTAWA-CARLETON Municipality: Material Construction Date: Utm Reliability: Material Construction Date: OT-2021 Construction Date: OT-222 Domestic Primary Water Use: Promary Water Use: Promary Water Use: Pow Rate: Specific Capacity: Construction Method: Elevation Reliability: <td>٨R</td> <td></td>	٨R	
Elevation (m): Depth to Bedrock: Water Type:88.03Elevation Reliability: Overburden/Bedrock: Original Depth: Material:Overburden/Bedrock: Overburden/Bedrock: Original Depth: Material:Overburden/Bedrock: Original Depth: Material:Overburden/Bedrock: Original Depth: Material:Overburden/Bedrock: Original Depth: Material:Overburden/Bedrock: Original Depth: Material:Overburden/Bedrock: Original Depth: Material:Overburden/Bedrock: Original Depth: Material:Overburden/Bedrock: Original Depth: Material:Overburden/Bedrock: Original Depth: Material:Overburden/Bedrock: Material:Overburden/Bedrock: Material:Overburden/Bedrock: Material:Overburden/Bedrock: Material:Overburden/Bedrock: Material:Overburden/Bedrock		
Depth to Bedrock: Water Type:FRESHOverburden/Bedrock: Casing Material:Overburden/Bedrock: Casing Material:Overburden/Bedrock: FRES Details Thickness: Material Colour:MEDIUM SAND, CLAY, BOULDERSOriginal Depth: Material:35 ft+ Thickness: Material Colour:GRAVEL, MEDIUM SAND, CLAY, BOULDERSOriginal Depth: Material:42 ft221 of 1-/0.086.0Iot 21 ON221 of 1-/0.086.0Iot 21 ONWell ID: Concession: County:1533456Lot: OTTAWA-CARLETON021 Concession Name:Well ID: Frimary Water Use: Primary Water Use: Sec. Water Use:0 Original Depth: Tomestic18 Construction Date: OT-NCPump Rate: Flow Rate: Construction Method: Specific Capacity: Construction Method:10 GPMStatic Water Level: Final Well Status: Final Well Status: Water Water Construction Method: Air PrecussionAir Precussion Flowing (y/n): N		
Water Type:FRESHCasing Material:FRES Details Thickness:MEDIUM SAND, CLAY, BOULDERSOriginal Depth: Material:35 ft+ Thickness: Material Colour:MEDIUM SAND, CLAY, BOULDERSMaterial:35 ft+ Thickness: Material Colour:GRAVEL, MEDIUM SANDOriginal Depth: Material:42 ft221 of 1-/0.086.0lot 21 ON221 of 1-/0.086.0lot 21 ONWell ID: Concession: County:1533456Lot: Concession Name:021 BFZone: Primary Water Use: Sec. Water Use: Sec. Water Use:0TTAWA-CARLETON DomesticMunicipality: Materiality:021 Construction Date: OT-NC Well Depth:181 Ht Thing Nad83:50124 So124Primary Water Use: Specific Capacity: Construction Method: Elevation (m):10 GPMStatic Water Level: Set Set Set Set Set Set Set Set Set Set		
Thickness: Material Colour:MEDIUM SAND, CLAY, BOULDERSOriginal Depth: Material:35 ft 35 ft+ Thickness: Material Colour:GRAVEL, MEDIUM SANDOriginal Depth: Material:42 ft Material:42 ft 7 ft221 of 1-/0.086.0Iot 21 ONWell ID: Concession: County:1533456Lot: Concession Name:021 Concession Name:Concession: County:OTTAWA-CARLETONMunicipality: Municipality:021 Concession Name:Primary Water Use: Sec. Water Use: Pump Rate:10 GPMStatic Water Level: Sec Water Use:00 GPMFlow Rate: Flow Rate: Construction Method: Elevation (m):Air Precussion 88Flowing (y/n): NN		
Material Colour: + Thickness: Material Colour:MEDIUM SAND, CLAY, BOULDERS Original Depth: GRAVEL, MEDIUM SANDMaterial:35 ft221 of 1-/0.086.0Original Depth: Material:42 ft221 of 1-/0.086.0Iot 21 ONWell ID: Concession: County:1533456Lot: Concession Name:021 Concession Name:County:OTTAWA-CARLETON H44887.3Municipality: Utm Reliability:021 Construction Date:Primary Water Use: Pump Rate: Flow Rate:Domestic 10 GPMConstruction Date: Clear/Cloudy:07-NC Clear/Cloudy:Pump Rate: Construction Method: Elevation (m):Air Precussion 88Flowing (y/n): NN Elevation Reliability:		
Material Colour:GRAVEL, MEDIUM SANDMaterial:7 ft221 of 1-/0.086.0lot 21 ON00Well ID:1533456Lot:021Concession: County:OTTAWA-CARLETONConcession Name:BFCounty:OTTAWA-CARLETONMunicipality:GLOUEasting Nad83:444887.3Northing Nad83:50124Zone:18Utm Reliability:marginPrimary Water Use:DomesticConstruction Date:07-NCSec. Water Use:DomesticConstruction Date:07-NCPump Rate:10 GPMStatic Water Level:56 ftFlow Rate:Specific Capacity: Construction Method:Air PrecussionFlowing (y/n): NNElevation (m):88Elevation Reliability:N		
221 of 1-/0.086.0Iot 21 ONWell ID:1533456Lot:021Concession:Concession:Concession Name:BFCounty:OTTAWA-CARLETONMunicipality:GLOUEasting Nad83:444887.3Northing Nad83:50124Zone:18Utm Reliability:marginPrimary Water Use:DomesticConstruction Date:07-NCSec. Water Use:DomesticConstruction Date:07-NCPump Rate:10 GPMStatic Water Level:56 ftFlow Rate:Specific Capacity:CLOUFinal Well Status:WaterConstruction Method:Air PrecussionFlowing (y/n):NElevation (m):88Elevation Reliability:N		
Well ID:1533456Lot:021Concession:Concession Name:BFCounty:OTTAWA-CARLETONMunicipality:GLOUEasting Nad83:444887.3Northing Nad83:50124Zone:18Utm Reliability:marginPrimary Water Use:DomesticConstruction Date:07-NCSec. Water Use:DomesticConstruction Date:07-NCPump Rate:10 GPMStatic Water Level:56 ftFlow Rate:Clear/Cloudy:CLOUSpecific Capacity:Final Well Status:WaterConstruction Method:Air PrecussionFlowing (y/n):NElevation (m):88Elevation Reliability:Velicitability:		
Concession:Concession Name:BFCounty:OTTAWA-CARLETONMunicipality:GLOUEasting Nad83:444887.3Northing Nad83:50124Zone:18Utm Reliability:marginPrimary Water Use:DomesticConstruction Date:07-NCSec. Water Use:DomesticWell Depth:181 ftPump Rate:10 GPMStatic Water Level:56 ftFlow Rate:Clear/Cloudy:CLOUSpecific Capacity:Final Well Status:WaterConstruction Method:Air PrecussionFlowing (y/n):NElevation (m):88Elevation Reliability:N		WWIS
County:OTTAWA-CARLETONMunicipality:GLOUEasting Nad83:444887.3Northing Nad83:50124Zone:18Utm Reliability:marginPrimary Water Use:DomesticConstruction Date:07-NCSec. Water Use:Well Depth:181 ftPump Rate:10 GPMStatic Water Level:56 ftFlow Rate:Clear/Cloudy:CLOUSpecific Capacity:Final Well Status:WaterConstruction Method:Air PrecussionFlowing (y/n):NElevation (m):88Elevation Reliability:V		
Easting Nad83:444887.3Northing Nad83:50124Zone:18Utm Reliability:marginPrimary Water Use:DomesticConstruction Date:07-NCSec. Water Use:Well Depth:181 ftPump Rate:10 GPMStatic Water Level:56 ftFlow Rate:Clear/Cloudy:CLOUSpecific Capacity:Final Well Status:WaterConstruction Method:Air PrecussionFlowing (y/n):NElevation (m):88Elevation Reliability:Vertice		
Zone:18Utm Reliability:marginPrimary Water Use:DomesticConstruction Date:07-NCSec. Water Use:10 GPMStatic Water Level:56 ftPump Rate:10 GPMStatic Water Level:56 ftFlow Rate:Clear/Cloudy:CLOUSpecific Capacity:Final Well Status:WaterConstruction Method:Air PrecussionFlowing (y/n):NElevation (m):88Elevation Reliability:Ventor	JCESTER TOWNSHIP	
Primary Water Use:DomesticConstruction Date:07-NCSec. Water Use:10 GPMWell Depth:181 ftPump Rate:10 GPMStatic Water Level:56 ftFlow Rate:Clear/Cloudy:CLOUSpecific Capacity:Final Well Status:WaterConstruction Method:Air PrecussionFlowing (y/n):NElevation (m):88Elevation Reliability:	in of error : 100 m - 300 m	
Pump Rate:10 GPMStatic Water Level:56 ftFlow Rate:Clear/Cloudy:CLOUSpecific Capacity:Final Well Status:WaterConstruction Method:Air PrecussionFlowing (y/n):NElevation (m):88Elevation Reliability:	OV-02	
Flow Rate:Clear/Cloudy:CLOUSpecific Capacity:Final Well Status:WaterConstruction Method:Air PrecussionFlowing (y/n):NElevation (m):88Elevation Reliability:	i	
Specific Capacity:Final Well Status:WaterConstruction Method:Air PrecussionFlowing (y/n):NElevation (m):88Elevation Reliability:	עחו	
Construction Method:Air PrecussionFlowing (y/n):NElevation (m):88Elevation Reliability:	r Supply	
Elevation (m): 88 Elevation Reliability:	117	
Depth to Bedrock: 58 Overburden/Bedrock: Bedro		
	ock SH, MINERIAL	
Details		
Thickness:GREYOriginal Depth:148 ft	t	

Map Key	Records Distance m		Elevation m	Site	DB		
Material Co	olour:	LIMESTON	IE		Material:	90 ft	
+ Thickness:		GREY			Original Depth:	181 ft	
Material Co		SANDSTO	NE		Material:	33 ft	
Thickness:		BLUE			Original Depth:	58 ft	
Material Colour: + Thicknoss:		CLAY			Material:	40 ft	
Thickness: Material Colour:		BROWN CLAY, HAF	RD		Original Depth: Material:	18 ft 18 ft	
<u>23</u>	1 of 1		-/0.0	86.1	lot 21 ON		wwis
Well ID:		1533454			Lot:	021	
Concession:					Concession Name:	BF	
County:		OTTAWA-0	CARLETON		Municipality:	GLOUCESTER TOWNSHIP	
Easting Nada	83:	444886.3			Northing Nad83:	5012445	
Zone:		18			Utm Reliability:	margin of error : 100 m - 300 m	
Primary Wate Sec. Water L		Domestic			Construction Date:	07-NOV-02	
Sec. water C Pump Rate:	Jse:	30 GPM			Well Depth: Static Water Level:	101 ft 13 ft	
Flow Rate:		50 GI W			Clear/Cloudy:	CLOUDY	
Specific Cap	acity:				Final Well Status:	Water Supply	
Construction	Method:	Air Precuss	sion		Flowing (y/n):	N	
Elevation (m		88.01			Elevation Reliability:		
Depth to Bec Water Type:	drock:	58 Not stated			Overburden/Bedrock: Casing Material:	Bedrock FRESH, MINERIAL	
Details						50.4	
Thickness:		CLAY			Original Depth: Material:	58 ft	
Material Co	Siour:	CLAY			Material:	58 ft	
Thickness:		GREY			Original Depth:	101 ft	
Material Co		LIMESTON	IE		Material:	43 ft	
<u>25</u>	1 of 2		-/0.0	86.0	ON		BORE
Borehole ID:		612025			Туре:	Borehole	
Use:		012025			Status:	Derendie	
Drill Method:					UTM Zone:	18	
Easting:		444881.000	)		Northing:	5012432.000	
Location Acc					Orig. Ground Elev m:	88.400002	
Elev. Reliabi		75 500000			DEM Ground Elev m:	87.800003	
Total Depth I Township:	m:	75.599998			Primary Name: Concession:		
Lot:					Municipality:		
Completion L	Date:	1971-MAY			Static Water Level:		
Primary Wate	er Use:				Sec. Water Use:		
Details		0465555			<b>T D</b> <i>i</i>	•	
Stratum ID		218389842			Top Depth m:		
Bottom De <sub>l</sub> +	pm m:	6.100000			Stratum Desc:	CLAY. BROWN.	
+ Stratum ID		218389843			Top Depth m:	6.100000	
Bottom De		18.299999			Stratum Desc:	CLAY. BLUE.	
+ Stratum ID: 218389844			Top Depth m:	18.299999			
Cu alam ID	•						

erisinfo.com | EcoLog ERIS Ltd. Order #: 2 Phase I Environmental Site Assessment River Rd Earl Armstrong Rd Ottawa ON

Мар Кеу	Number Records			Elevation m	Site	DB	
Bottom Dep	pth m:	20.100000			Stratum Desc:	HARDPAN, BOULDERS. BROWN.	
Bottom De	+ Stratum ID: Bottom Depth m: +		218389845 38.099998		Top Depth m: Stratum Desc:	20.100000 LIMESTONE. BLUE.	
+ Stratum ID: Bottom Depth m:		218389846 75.599998			Top Depth m: Stratum Desc:	38.099998 SANDSTONE,QUARTZITE.GREY. 0020000223BEDROCK. SEISMIC VELOCITY = 17000. 200135076 BR	
<u>25</u>	2 of 2		-/0.0	86.0	lot 21 ON	WWIS	
Well ID: Concession: County: Easting Nad& Zone: Primary Wate Sec. Water U Pump Rate: Flow Rate: Specific Cap Construction Elevation (m, Depth to Bed Water Type:	er Use: Jse: acity: Method: ): Irock:	1511327 OTTAWA-0 444880.8 18 Domestic 4 GPM Air Precuss 87.81 66 FRESH			Lot: Concession Name: Municipality: Northing Nad83: Utm Reliability: Construction Date: Well Depth: Static Water Level: Clear/Cloudy: Final Well Status: Flowing (y/n): Elevation Reliability: Overburden/Bedrock: Casing Material:	021 BF GLOUCESTER TOWNSHIP 5012432 margin of error : 30 m - 100 m 17-MAY-71 248 ft 20 ft CLEAR Water Supply N Bedrock FRESH, MINERIAL	
Thickness: Material Co + Thickness:	olour:	BLUE CLAY GREY			Original Depth: Material: Original Depth:	60 ft 40 ft 248 ft	
Material Co + Thickness: Material Co + Thickness: Material Co	olour: olour:	SANDSTO	NE, QUARTZITE , BOULDERS		Original Depth: Material: Material: Original Depth: Material:	20 ft 20 ft	
+ Thickness: Material Colour:		BLUE LIMESTONE			Original Depth: Material:	125 ft 59 ft	
<u>26</u>	1 of 1		-/0.0	86.6	lot 21 ON	WWIS	
Well ID: Concession: County: Easting Nad& Zone: Primary Wate Sec. Water U Pump Rate: Flow Rate: Specific Cap Construction Elevation (m)	er Use: Jse: acity: Method:	1533455 OTTAWA-0 444868.3 18 Not Used Not Known 88.16	CARLETON		Lot: Concession Name: Municipality: Northing Nad83: Utm Reliability: Construction Date: Well Depth: Static Water Level: Clear/Cloudy: Final Well Status: Flowing (y/n): Elevation Reliability:	021 BF GLOUCESTER TOWNSHIP 5012502 margin of error : 100 m - 300 m 07-NOV-02 Abandoned-Quality	
27			og EPIS I td			Ordor #: 20140829049	

erisinfo.com EcoLog ERIS Ltd. Order #: 2 Phase I Environmental Site Assessment River Rd Earl Armstrong Rd Ottawa ON

Order #: 20140829049

Мар Кеу	Number Record	÷.	Direction/ Distance m	Elevation m	Site	DB
Depth to Bea Water Type:	lrock:				Overburden/Bedrock: Casing Material:	No formation data
<u>32</u>	1 of 2		-/0.0	85.7	ON	BORE
Borehole ID: Use: Drill Method: Easting: Location Acc Elev. Reliabil Total Depth r Township: Lot: Completion I Primary Wate	euracy: lity Note: m: Date:	612045 444831.000 64.300003 1963-AUG	)		Type: Status: UTM Zone: Northing: Orig. Ground Elev m: DEM Ground Elev m: Primary Name: Concession: Municipality: Static Water Level: Sec. Water Use:	Borehole 18 5012712.000 83.800003 84.599998
Details Stratum ID Bottom Dej	:	218389901 18.299999			Top Depth m: Stratum Desc:	0 CLAY.
+ Stratum ID Bottom Dej		218389902 19.500000			Top Depth m: Stratum Desc:	18.299999 GRAVEL.
+ Stratum ID. Bottom Dej		218389903 29.900000			Top Depth m: Stratum Desc:	19.500000 LIMESTONE.
+ Stratum ID. Bottom Dej		218389904 62.500000			Top Depth m: Stratum Desc:	29.900000 SANDSTONE.
+ Stratum ID. Bottom Dej		218389905 64.300003			Top Depth m: Stratum Desc:	62.500000 LIMESTONE. 00140STONE. 0. BEDROCK. SEISMIC VELOCITY = 18500. BEDROCK. SEISMIC VELOCI
<u>32</u>	2 of 2		-/0.0	85.7	lot 21 ON	WWIS
Well ID: Concession: County: Easting Nad& Zone: Primary Wate Sec. Water L Pump Rate: Flow Rate: Specific Capa Construction Elevation (m, Depth to Beo Water Type:	er Use: Jse: acity: Method: ): Irock:	1500324 OTTAWA-C 444830.8 18 Domestic 10 GPM Cable Tool 84.56 64 SULPHUR	CARLETON		Lot: Concession Name: Municipality: Northing Nad83: Utm Reliability: Construction Date: Well Depth: Static Water Level: Clear/Cloudy: Final Well Status: Flowing (y/n): Elevation Reliability: Overburden/Bedrock: Casing Material:	021 BF GLOUCESTER TOWNSHIP 5012712 margin of error : 100 m - 300 m 23-AUG-63 211 ft 17 ft CLOUDY Water Supply N Bedrock FRESH, MINERIAL
Details Thickness: Material Co +		CLAY			Original Depth: Material:	60 ft 60 ft

erisinfo.comEcoLog ERIS Ltd.Order #: 20140829049Phase I Environmental Site AssessmentRiver Rd Earl Armstrong Rd Ottawa ON

Map Key Number of Records Thickness: Material Colour: GRA +		Direction/ Distance m	Elevation m	Site	<b>DB</b> 64 ft 4 ft		
				Original Depth: Material:			
Thickness: Material Colour: +		NE		Original Depth: Material:	205 ft 107 ft		
Thickness: Material Colour:		١E		Original Depth: Material:	211 ft 6 ft		
+ Thickness: Material Colour:		١E		Original Depth: Material:	98 ft 34 ft		
1 of 1		-/0.0	90.0	lot 20 ON		WWIS	
i ter Use: Use: pacity: n Method: n): drock:	1500317 OTTAWA-0 444970.8 18 Livestock Domestic 6 GPM Cable Tool 88.77 60 FRESH			Lot: Concession Name: Municipality: Northing Nad83: Utm Reliability: Construction Date: Well Depth: Static Water Level: Clear/Cloudy: Final Well Status: Flowing (y/n): Elevation Reliability: Overburden/Bedrock: Casing Material:	020 BF GLOUCESTER TOWNSHIP 5012892 margin of error : 100 m - 300 m 30-JUN-50 72 ft 30 ft CLEAR Water Supply N Bedrock FRESH, MINERIAL		
- : :olour:		S, CLAY		Original Depth: Material:	30 ft 30 ft		
: colour:	-	SAND		Original Depth: Material:	50 ft 20 ft		
: olour:	GREY LIMESTON	١E		Original Depth: Material:	72 ft 12 ft		
: olour:	GRAVEL			Original Depth: Material:	60 ft 10 ft		
1 of 1		-/0.0	90.0	lot 20 ON		wwis	
Well ID: Concession: County: Easting Nad83: Zone: Primary Water Use: Primary Water Use: Sec. Water Use: Pump Rate: Flow Rate: Flow Rate: Specific Capacity: Construction Method: Elevation (m): Depth to Bedrock:		18 Use: Domestic e: 5 GPM <i>ity:</i> ethod: Cable Tool 89.11		Lot: Concession Name: Municipality: Northing Nad83: Utm Reliability: Construction Date: Well Depth: Static Water Level: Clear/Cloudy: Final Well Status: Flowing (y/n): Elevation Reliability: Overburden/Bedrock:	020 BF GLOUCESTER TOWNSHIP 5012952 margin of error : 100 m - 300 m 25-OCT-56 80 ft 30 ft CLEAR Water Supply N Bedrock		
	Records	Records         colour:       GRAVEL         colour:       SANDSTO         colour:       LIMESTON         diagonality:       OTTAWA-0         Method:       Cable Tool         bacity:       Cable Tool         officienck:       60         pacity:       BOULDER         colour:       BOULDER         colour:       BOULDER         colour:       GREY         olour:       GREY         olour:       GREY         olour:       GRAVEL         1       1500319         OTTAWA-0       18         tar       18         tar       1500319         OTTAWA-0       18         tar       18         tar       1500319         OTTAWA-0       18         tar       18         tar </td <td>Records     Distance m       olour:     GRAVEL       olour:     SANDSTONE       olour:     LIMESTONE       olour:     Domastic       off     -/0.0       83:     A44970.8       18     Domestic       00     GREY       Domestic     GO       ofoor:     BOULDERS, CLAY       Solour:     GREY       olour:     GRAVEL       1     1500319       83:     1500319       83:     18       ter Use:     Domestic       1500319     18       83:     18       ter Use:     Domestic       18     18       ter Use:     Domestic       1500319     18       18</td> <td>Records     Distance m     m       olour:     GRAVEL       olour:     SANDSTONE       olour:     LIMESTONE       iolour:     DOTTAWA-CARLETON       83:     444970.8       18     OTTAWA-CARLETON       18     BOULDERS, CLAY       iolour:     BOULDERS, CLAY       iolour:     BOULDERS, CLAY       iolour:     GREY       olour:     GREY       olour:     GREY       olour:     GRAVEL       iolour:     GRAVEL       iolour:     GRAVEL       iolour:     GRAVEL</td> <td>Records     Distance m     m       clour:     GRAVEL     Original Depth: Material:       clour:     SANDSTONE     Original Depth: Material:       clour:     LIMESTONE     Original Depth: Material:       clour:     LIMESTONE     Original Depth: Material:       clour:     LIMESTONE     Original Depth: Material:       1 of 1     -     -       1 of 1     -     -       1 of 1     -     -       0 original Depth: Material:     -       1 of 1     -     -       0 original Depth: Material:     -       0 original Depth: See:     -       0 original Depth: See:     -       0 original Depth: See:     -       0 original Depth: Material:     -       0 original Depth: Ma</td> <td>Records     Distance m     m       Colour:     GRAVEL     Original Depth::     64 ft       colour:     SANDSTONE     Original Depth::     205 ft       colour:     LIMESTONE     Original Depth::     211 ft       colour:     LIMESTONE     Original Depth::     6 ft       colour:     LIMESTONE     Original Depth::     88 ft       colour:     LIMESTONE     Original Depth::     34 ft       1 of 1     -70.0     90.0     lot 20       ON     ON     ON     ON       1 stance     Distance m     BF       olour:     Lat:     020       OTTAWA-CARLETON     Concession Name:     BF       OTTAWA-CARLETON     Northing Nad3::     Static Water Level:       View Elevator     Domestic     Static Water Level:     30-UN-S50       Utwestock     Domestic     Static Water Level:     30-UN-S60       View Elevation     Galer Cloury:     Final Well Status:     Water Supply       View Bolut:     GREY     Original Depth::     30 ft       olour:     BOULDERS, CLAY     Material:     20 ft       olour:     GREY     Original Depth::     30 ft       olour:     GREY     Original Depth::     50 ft       olour:</td>	Records     Distance m       olour:     GRAVEL       olour:     SANDSTONE       olour:     LIMESTONE       olour:     Domastic       off     -/0.0       83:     A44970.8       18     Domestic       00     GREY       Domestic     GO       ofoor:     BOULDERS, CLAY       Solour:     GREY       olour:     GRAVEL       1     1500319       83:     1500319       83:     18       ter Use:     Domestic       1500319     18       83:     18       ter Use:     Domestic       18     18       ter Use:     Domestic       1500319     18       18	Records     Distance m     m       olour:     GRAVEL       olour:     SANDSTONE       olour:     LIMESTONE       iolour:     DOTTAWA-CARLETON       83:     444970.8       18     OTTAWA-CARLETON       18     BOULDERS, CLAY       iolour:     BOULDERS, CLAY       iolour:     BOULDERS, CLAY       iolour:     GREY       olour:     GREY       olour:     GREY       olour:     GRAVEL       iolour:     GRAVEL       iolour:     GRAVEL       iolour:     GRAVEL	Records     Distance m     m       clour:     GRAVEL     Original Depth: Material:       clour:     SANDSTONE     Original Depth: Material:       clour:     LIMESTONE     Original Depth: Material:       clour:     LIMESTONE     Original Depth: Material:       clour:     LIMESTONE     Original Depth: Material:       1 of 1     -     -       1 of 1     -     -       1 of 1     -     -       0 original Depth: Material:     -       1 of 1     -     -       0 original Depth: Material:     -       0 original Depth: See:     -       0 original Depth: See:     -       0 original Depth: See:     -       0 original Depth: Material:     -       0 original Depth: Ma	Records     Distance m     m       Colour:     GRAVEL     Original Depth::     64 ft       colour:     SANDSTONE     Original Depth::     205 ft       colour:     LIMESTONE     Original Depth::     211 ft       colour:     LIMESTONE     Original Depth::     6 ft       colour:     LIMESTONE     Original Depth::     88 ft       colour:     LIMESTONE     Original Depth::     34 ft       1 of 1     -70.0     90.0     lot 20       ON     ON     ON     ON       1 stance     Distance m     BF       olour:     Lat:     020       OTTAWA-CARLETON     Concession Name:     BF       OTTAWA-CARLETON     Northing Nad3::     Static Water Level:       View Elevator     Domestic     Static Water Level:     30-UN-S50       Utwestock     Domestic     Static Water Level:     30-UN-S60       View Elevation     Galer Cloury:     Final Well Status:     Water Supply       View Bolut:     GREY     Original Depth::     30 ft       olour:     BOULDERS, CLAY     Material:     20 ft       olour:     GREY     Original Depth::     30 ft       olour:     GREY     Original Depth::     50 ft       olour:	

erisinfo.com EcoLog ERIS Ltd. Order #: 2 Phase I Environmental Site Assessment River Rd Earl Armstrong Rd Ottawa ON

Order #: 20140829049

Map Key Number Records			Direction/ Distance m	Elevation m	Site	DB	
		FRESH			Casing Material:	FRESH, MINERIAL	
Details Thickness: Material Co +	olour:	SANDSTO	NE		Original Depth: Material:	80 ft 9 ft	
Thickness: Material Co +		BLUE CLAY			Original Depth: Material:	65 ft 19 ft	
Thickness: Material Co +		HARDPAN	l		Original Depth: Material:	46 ft 6 ft	
Thickness: Material C		BLUE CLAY			Original Depth: Material:	40 ft 40 ft	
+ Thickness: Material Co		GRAVEL			Original Depth: Material:	71 ft 6 ft	
<u>37</u>	1 of 1		-/0.0	90.0	ON	BORE	
Borehole ID: Use: Drill Method:		612055			Type: Status: UTM Zone:	Borehole 18	
Easting: Location Acc Elev. Reliabl	curacy: ility Note:	444981.00			Northing: Orig. Ground Elev m: DEM Ground Elev m:	5012972.000 89.900002 89.500000	
Total Depth Township: Lot: Completion I Primary Wat	Date:	-999.00000	0		Primary Name: Concession: Municipality: Static Water Level: Sec. Water Use:	6.400000	
Details Stratum ID Bottom De	) <u>;</u>	218389934	L		Top Depth m: Stratum Desc:	18.900000 BEDROCK,SANDSTONE. SEISMIC VELOCITY = 17400. BEDROCK. SEISMIC VELOCITY = 17000. 200135076	
+ Stratum ID Bottom De	-	218389932 14	2		Top Depth m: Stratum Desc:	12.200000 GRAVEL. WATER STABLE AT 274.0 FEET.	
+ Stratum ID Bottom De		218389933 18.900000			Top Depth m: Stratum Desc:	14 TILL.	
+ Stratum ID Bottom De		218389930 6.100000	)		Top Depth m: Stratum Desc:	0 CLAY.	
+ Stratum ID Bottom De		218389931 12.200000			Top Depth m: Stratum Desc:	6.100000 SAND,BOULDERS.	
<u>43</u>	1 of 1		-/0.0	90.0	lot 20 ON	WWIS	
Well ID:		1500320			Lot:	020	
Concession: County:		OTTAWA-0	CARLETON		Concession Name: Municipality:	BF GLOUCESTER TOWNSHIP	

Мар Кеу		Number of Direction/ Elevati Records Distance m m				Site	DB
Easting Nac	d83:	445040.8			Northing Nad83:	5013132	
Zone:		18			Utm Reliability:	margin of error : 100 m - 300 m	
Primary Wa		Public			Construction Date:	12-AUG-63	
Sec. Water					Well Depth:	102 ft	
Pump Rate:		15 GPM			Static Water Level:	36 ft	
Flow Rate:	•				Clear/Cloudy:	CLOUDY	
Specific Ca	-	0 I I <b>T</b> I			Final Well Status:	Water Supply	
Construction		Cable Tool			Flowing (y/n):	Ν	
Elevation (n		90.21			Elevation Reliability:	De des els	
Depth to Be		62 FRESH			Overburden/Bedrock:	Bedrock FRESH, MINERIAL	
Water Type		TILLOIT			Casing Material:		
Details						00 (	
Thickness	-				Original Depth:	20 ft	
Material C	olour:	CLAY			Material:	20 ft	
+						40.4	
Thickness	-				Original Depth:	46 ft	
Material C	olour:	GRAVEL			Material:	6 ft	
+						00.4	
Thickness					Original Depth:	62 ft	
Material C	olour:	HARDPAN	, BOULDERS		Material:	16 ft	
+ Thickness					Original Danth:	400 #	
	-				Original Depth:	102 ft	
Material C +	olour:	SANDSTO	NE		Material:	40 ft	
Thickness	s:				Original Depth:	40 ft	
Material C	Colour:	MEDIUM S	AND, BOULD	ERS	Material:	20 ft	
45	1 of 1		-/0.0	87.9		BOR	

ON Borehole Borehole ID: 804909 Type: Geotechnical/Geological Investigation Use: Status: Drill Method: Hollow stem auger UTM Zone: 18 Northing: 5013097.213 Easting: 444942.108 Location Accuracy: Orig. Ground Elev m: 89 Elev. Reliability Note: DEM Ground Elev m: 87.199997 Total Depth m: 23.299999 Primary Name: BH.4 Township: Concession: Lot: Municipality: Completion Date: 1990-JUN-6 Static Water Level: Primary Water Use: Sec. Water Use: --- Details ---Stratum ID: 218582497 Top Depth m: 0 Stratum Desc: Dark Brown Topsoil Sand Bottom Depth m: 0.300000 Stratum ID: 218582498 Top Depth m: 0.300000 Bottom Depth m: Stratum Desc: Grey-Brown Weathered Crust Silty Clay 6 + Stratum ID: 218582499 Top Depth m: Stratum Desc: Bottom Depth m: Grey Silty Clay 7 Stratum ID: Top Depth m: 218582500 7 Bottom Depth m: 19.200001 Stratum Desc: Grey Till sand silt With: CI W Gr W Cob W Blds Numerous large Sandstone BR fragments with depth + Stratum ID: 218582501 Top Depth m: 19.200001 Stratum Desc:

Bottom Depth m: 23.299999 31

erisinfo.com | EcoLog ERIS Ltd.

Order #: 20140829049 Phase I Environmental Site Assessment River Rd Earl Armstrong Rd Ottawa ON

White Bedrock Sandstone Faintly

	mber of cords	Direction/ Distance n	Elevation n m	Site	DB
					Wethered to Fresh, (NEPEAN FORMATION)
<u>48</u> 1 c	f 1	-/0.0	87.0	ON	BORE
	004004			-	Develop
Borehole ID: Use:	804901 Gootoo	hnical/Geologica		Type: Status:	Borehole
Drill Method:		stem auger	a mvesugation	UTM Zone:	18
Easting:	444963			Northing:	5013133.317
Location Accurac				Orig. Ground Elev m:	89.300003
Elev. Reliability N				DEM Ground Elev m:	86.400002
Total Depth m:	30			Primary Name:	BH.2
Township:				Concession:	
Lot:				Municipality:	
Completion Date:	1990-N	1AY-31		Static Water Level:	4.300000
Primary Water Us	e:			Sec. Water Use:	
Details					
Stratum ID:	218582			Top Depth m:	0
Bottom Depth n +	n: 0.3000	00		Stratum Desc:	Dark Brown Topsoil Sand
+ Stratum ID:	218582	2460		Top Depth m:	0.300000
Bottom Depth n				Stratum Desc:	Brown Loose sand silt
+ Stratum ID:	218582	2461		Top Depth m:	1.500000
Bottom Depth n				Stratum Desc:	Grey-Brown Very Stiff to Stiff
Dottom Doptin n				olidiam 2000.	Weathered Crust Silty Clay
+ Stratum ID:	218582	2462		Top Depth m:	6.700000
Bottom Depth n				Stratum Desc:	Grey Firm to Stiff Silty Clay Trace: Gr
+ Stratum ID:	218582	2463		Top Depth m:	9.300000
Bottom Depth n				Stratum Desc:	Grey Loose to Very Dense Till sand silt With: CI W Gr W Cob W Blds
+ Stratum ID:	218582	2464		Top Depth m:	24.700001
Bottom Depth n				Stratum Desc:	White Bedrock Sandstone Weathered to Fresh, (NEPEAN FORMATION)
50 1 c	f 1	-/0.0	89.5		BORE
		-70.0	03.5	ON	BORE
Borehole ID:	807625	5		Туре:	Borehole
Use:		hnical/Geologica	al Investigation	Status:	
Drill Method:	Other N		-	UTM Zone:	18
Easting:	444993	3.811		Northing:	5013157.243
Location Accurac				Orig. Ground Elev m:	100.400002
Elev. Reliability N				DEM Ground Elev m:	89.400002
Total Depth m:	4.6000	00		Primary Name:	TP 99-101
Township:				Concession:	
	4000 N			Municipality:	
		107-2		Static Water Level: Sec. Water Use:	
Completion Date:	e.				
Completion Date: Primary Water Us	e.				
Completion Date: Primary Water Us	218593	3562		Top Depth m:	0
Lot: Completion Date: Primary Water Us Details Stratum ID: Bottom Depth n	218593			Top Depth m: Stratum Desc:	0 Topsoil

erisinfo.comEcoLog ERIS Ltd.Order #: 20140829049Phase I Environmental Site AssessmentRiver Rd Earl Armstrong Rd Ottawa ON

Map Key Numb Reco	· · · · · · · · · · · · · · · · · · ·	ection/ tance m	Elevation m	Site	DB
Stratum ID: Bottom Depth m:	218593563 0.500000			Top Depth m: Stratum Desc:	0.100000 Dark Brown Silt - Sand With: Org M
Stratum ID:     Bottom Depth m:     +	218593564 0.900000			Top Depth m: Stratum Desc:	0.500000 Light Brown Sand Trace: Si
Stratum ID: Bottom Depth m: +	218593565 1.500000			Top Depth m: Stratum Desc:	0.900000 Grey Silt - Sand
' Stratum ID: Bottom Depth m:	218593566 4.600000			Top Depth m: Stratum Desc:	1.500000 Grey-Brown Very Stiff Silty Clay
<u>54</u> 1 of 1	-/0.	0	84.4	lot 20 con 1 GLOUCESTER ON	WWIS
Well ID: Concession: County: Easting Nad83: Zone: Primary Water Use: Sec. Water Use: Pump Rate: Flow Rate: Specific Capacity: Construction Method Elevation (m): Depth to Bedrock: Water Type:	7156870 01 OTTAWA-CARI 444959 18	LETON		Lot: Concession Name: Municipality: Northing Nad83: Utm Reliability: Construction Date: Well Depth: Static Water Level: Clear/Cloudy: Final Well Status: Flowing (y/n): Elevation Reliability: Overburden/Bedrock: Casing Material:	020 RF GLOUCESTER TOWNSHIP 5013175 margin of error : 10 - 30 m 12-AUG-10 ft Abandoned-Other
Details Thickness: Material Colour:				Original Depth: Material:	ft ft
71 of 1	WN	IW/34.9	86.0	lot 21 ON	WWIS
Well ID: Concession: County: Easting Nad83: Zone: Primary Water Use: Sec. Water Use: Pump Rate: Flow Rate: Specific Capacity: Construction Method Elevation (m): Depth to Bedrock: Water Type: Details Thickness: Material Colour:	1516160 OTTAWA-CARI 445070.8 18 Domestic 15 GPM 2: Air Precussion 87.31 70 FRESH BROWN CLAY, PACKEE			Lot: Concession Name: Municipality: Northing Nad83: Utm Reliability: Construction Date: Well Depth: Static Water Level: Clear/Cloudy: Final Well Status: Flowing (y/n): Elevation Reliability: Overburden/Bedrock: Casing Material: Original Depth: Material:	021 BF GLOUCESTER TOWNSHIP 5012442 margin of error : 30 m - 100 m 04-AUG-77 175 ft 20 ft CLEAR Water Supply N Bedrock FRESH, MINERIAL 9 ft 9 ft
+ Thickness:	BLUE	<u>,</u>		Original Depth:	38 ft
Material Colour:	CLAY, SOFT			Material:	29 ft

erisinfo.comEcoLog ERIS Ltd.Order #: 2Phase I Environmental Site AssessmentRiver Rd Earl Armstrong Rd Ottawa ON

Map Key Numbe Record		Elevation m	Site	DB
+				
Thickness:	GREY		Original Depth:	70 ft
Material Colour:	SAND, GRAVEL, BOULD	ERS	Material:	32 ft
+ Thickness:	GREY		Original Depth:	175 ft
Material Colour:	SANDSTONE, HARD		Material:	105 ft
<u>10</u> 1 of 2	WSW/28.3	88.3	<u></u>	BORI
			ON	
Borehole ID: Use:	612003		Type: Status:	Borehole
Drill Method:			UTM Zone:	18
Easting:	445091.000		Northing:	5011912.000
Location Accuracy:			Orig. Ground Elev m:	88.400002
Elev. Reliability Note:			DEM Ground Elev m:	88.400002
Total Depth m:	25.900000		Primary Name:	
Township:			Concession:	
Lot:	1061 DEC		Municipality: Static Water Level:	
Completion Date: Primary Water Use:	1961-DEC		Sec. Water Use:	
Details				
Stratum ID:	218389786		Top Depth m:	0
Bottom Depth m:	6.400000		Stratum Desc:	CLAY. BLUE.
+				
Stratum ID:	218389787		Top Depth m:	6.400000
Bottom Depth m:	14.900000		Stratum Desc:	SAND,BOULDERS,GRAVEL
+ Stratum ID:	218389788		Top Depth m:	14.900000
Bottom Depth m:	25.900000		Stratum Desc:	SANDSTONE. 00082STONE, SAND.
Bollom Bopin m.	20.00000		Girdiani Dese.	WHITE. SANDSTONE. WHITE. 00086 = 19500. BEDROCK. SEISMI
<u>10</u> 2 of 2	WSW/28.3	88.3	lot 23 ON	ww
Well ID:	1500335		Lot:	023
Concession:	1000000		Concession Name:	BF
County:	OTTAWA-CARLETON		Municipality:	GLOUCESTER TOWNSHIP
Easting Nad83:	445090.8		Northing Nad83:	5011912
7	10		Utm Reliability:	margin of error : 100 m - 300 m
Zone:	18		-	
Primary Water Use:	Domestic		Construction Date:	01-DEC-61
Primary Water Use: Sec. Water Use:	Domestic		Well Depth:	85 ft
Primary Water Use: Sec. Water Use: Pump Rate:			Well Depth: Static Water Level:	85 ft 23 ft
Primary Water Use: Sec. Water Use: Pump Rate: Flow Rate:	Domestic		Well Depth: Static Water Level: Clear/Cloudy:	85 ft 23 ft CLEAR
Primary Water Use: Sec. Water Use: Pump Rate:	Domestic		Well Depth: Static Water Level: Clear/Cloudy: Final Well Status:	85 ft 23 ft
Primary Water Use: Sec. Water Use: Pump Rate: Flow Rate: Specific Capacity: Construction Method: Elevation (m):	Domestic 5 GPM Cable Tool 88.37		Well Depth: Static Water Level: Clear/Cloudy:	85 ft 23 ft CLEAR Water Supply
Primary Water Use: Sec. Water Use: Pump Rate: Flow Rate: Specific Capacity: Construction Method:	Domestic 5 GPM Cable Tool		Well Depth: Static Water Level: Clear/Cloudy: Final Well Status: Flowing (y/n):	85 ft 23 ft CLEAR Water Supply
Primary Water Use: Sec. Water Use: Pump Rate: Flow Rate: Specific Capacity: Construction Method: Elevation (m): Depth to Bedrock:	Domestic 5 GPM Cable Tool 88.37 49		Well Depth: Static Water Level: Clear/Cloudy: Final Well Status: Flowing (y/n): Elevation Reliability: Overburden/Bedrock:	85 ft 23 ft CLEAR Water Supply N Bedrock
Primary Water Use: Sec. Water Use: Pump Rate: Flow Rate: Specific Capacity: Construction Method: Elevation (m): Depth to Bedrock: Water Type:	Domestic 5 GPM Cable Tool 88.37 49		Well Depth: Static Water Level: Clear/Cloudy: Final Well Status: Flowing (y/n): Elevation Reliability: Overburden/Bedrock: Casing Material:	85 ft 23 ft CLEAR Water Supply N Bedrock
Primary Water Use: Sec. Water Use: Pump Rate: Flow Rate: Specific Capacity: Construction Method: Elevation (m): Depth to Bedrock: Water Type: Details	Domestic 5 GPM Cable Tool 88.37 49 FRESH		Well Depth: Static Water Level: Clear/Cloudy: Final Well Status: Flowing (y/n): Elevation Reliability: Overburden/Bedrock:	85 ft 23 ft CLEAR Water Supply N Bedrock FRESH, MINERIAL

erisinfo.comEcoLog ERIS Ltd.Order #: 2Phase I Environmental Site AssessmentRiver Rd Earl Armstrong Rd Ottawa ON

Мар Кеу	Numbe Record		Elevation m	Site	DB	
Thickness	S:			Original Depth:	49 ft	
Material C	Colour:	MEDIUM SAND, BOULD	DERS, GRAVEL	Material:	28 ft	
+ Thickness	· ·			Original Depth:	85 ft	
Material C		SANDSTONE		Material:	36 ft	
<u>12</u>	1 of 1	WNW/40.5	87.7	lot 21 ON		WWIS
Well ID:		1500325		Lot:	021	
Concession	n:			Concession Name:	BF	
County:		OTTAWA-CARLETON		Municipality:	GLOUCESTER TOWNSHIP	
Easting Nac	d83:	445060.8		Northing Nad83:	5012532	
Zone: Primary Wa	tor Lloo:	18 Domestic		Utm Reliability: Construction Date:	margin of error : 100 m - 300 m 22-JUL-67	
Sec. Water		Domestic		Well Depth:	85 ft	
Pump Rate:		30 GPM		Static Water Level:	15 ft	
Flow Rate:	•			Clear/Cloudy:	CLOUDY	
Specific Ca				Final Well Status:	Water Supply	
Construction		Cable Tool		Flowing (y/n):	Ν	
Elevation (n		88.73		Elevation Reliability:	Deducate	
Depth to Be Water Type		60 FRESH		Overburden/Bedrock: Casing Material:	Bedrock FRESH, MINERIAL	
				Casing material.		
Details Thickness				Original Depth:	50 ft	
Material C		CLAY, BOULDERS		Material:	35 ft	
+	<i>J</i> 010UI.	CLAT, BOULDERS		Malerial.	55 H	
Thickness	s:			Original Depth:	60 ft	
Material C	Colour:	MEDIUM SAND, BOULD	DERS	Material:	10 ft	
+						
Thickness	s:	GREY		Original Depth:	85 ft	
Material C	Colour:	LIMESTONE		Material:	25 ft	
+						
Thickness	S <i>:</i>			Original Depth:	15 ft	
Material C	Colour:	CLAY		Material:	15 ft	
<u>13</u>	1 of 1	WSW/85.9	85.0	lot 22 ON		wwis
Well ID:		1500331		Lot:	022	
Concession	n:			Concession Name:	BF	
County:		OTTAWA-CARLETON		Municipality:	GLOUCESTER TOWNSHIP	
Easting Nac	d83:	445020.8		Northing Nad83:	5011992	
Zone: Drimory Wo	tor Lloo:	18 Livestock		Utm Reliability: Construction Date:	margin of error : 100 m - 300 m 20-DEC-57	
Primary Wa Sec. Water		Livestock Domestic		Well Depth:	88 ft	
Pump Rate:		5 GPM		Static Water Level:	20 ft	
Flow Rate:		-		Clear/Cloudy:	CLEAR	
Specific Ca				Final Well Status:	Water Supply	
Construction		Cable Tool		Flowing (y/n):	Ν	
Elevation (n		87.19		Elevation Reliability:	Dedroek	
Depth to Be Water Type		64 FRESH		Overburden/Bedrock: Casing Material:	Bedrock FRESH, MINERIAL	
					· - · · , · · · · · · · · · · · · · · ·	
Details						

--- Details ---35

erisinfo.comEcoLog ERIS Ltd.Order #: 20140829049Phase I Environmental Site AssessmentRiver Rd Earl Armstrong Rd Ottawa ON

Мар Кеу	Numbe Record		Elevation m	Site	DB	
Thickness	5.			Original Depth:	88 ft	
Material C +	Colour:	SANDSTONE		Material:	24 ft	
Thickness	);			Original Depth:	26 ft	
Material C +	Colour:	PREVIOUSLY DUG		Material:	26 ft	
Thickness	S:			Original Depth:	64 ft	
Material C	Colour:	BOULDERS, GRAVEL		Material:	38 ft	
<u>14</u>	1 of 1	SW/18.6	90.0	3704 Prince of Wales Ottawa ON	Dr.	EHS
Order No.: Report Date Report Type Search Rad Addit. Info (	e: lius (km):	20060911023 9/19/2006 Custom Report 0.25				
<u>15</u>	1 of 1	WSW/102.2	85.9	lot 22 ON		wwis
Well ID:		1510695		Lot:	022	
Concession	:	OTTAWA-CARLETON		Concession Name:	BF GLOUCESTER TOWNSHIP	
County: Easting Nac	183:	444970.8		Municipality: Northing Nad83:	5012022	
Zone:		18		Utm Reliability:	margin of error : 100 m - 300 m	
Primary Wa Sec. Water		Not Used		Construction Date: Well Depth:	15-AUG-61 42 ft	
Pump Rate:		20 GPM		Static Water Level:	4 ft	
Flow Rate:				Clear/Cloudy: Final Well Status:	CLEAR	
Specific Cap Construction	n Method:	Cable Tool		Flowing (y/n):	Test Hole N	
Elevation (n	n):	88.46		Elevation Reliability:		
Depth to Be Water Type		27 FRESH		Overburden/Bedrock: Casing Material:	Bedrock FRESH, MINERIAL	
Details						
Thickness		<b>TODOO</b> !!		Original Depth:	2 ft	
Material C +	olour:	TOPSOIL		Material:	2 ft	
+ Thickness	· ·			Original Depth:	27 ft	
Material C		CLAY, BOULDERS, GRAV	/EL	Material:	25 ft	
+ Thickness	5.			Original Depth:	42 ft	
Material C	Colour:	DOLOMITE		Material:	15 ft	
<u>16</u>	1 of 1	NW/23.4	89.7	ON		BORE
=						
Borehole ID Use:	):	612036		Type: Status:	Borehole	
Drill Method	1:	445004 000		UTM Zone:	18	
Easting:	curacy:	445031.000		Northing: Orig. Ground Elev m:	5012622.000 88.400002	

erisinfo.com EcoLog ERIS Ltd. Order #: 2 Phase I Environmental Site Assessment River Rd Earl Armstrong Rd Ottawa ON

Map Key	Number Record		Direction/ Distance m	Elevation m	Site	DB
Elev. Reliab Total Depth Township: Lot: Completion Primary Wa	m: Date:	-999.000000	1		DEM Ground Elev m: Primary Name: Concession: Municipality: Static Water Level: Sec. Water Use:	89.199997 4.900000
-						
Details		04000077				2
Stratum IL		218389877			Top Depth m:	0
Bottom De	eptn m:	4.600000			Stratum Desc:	CLAY.
+	5	04000070			<b>T</b> D ()	4 000000
Stratum IL		218389878			Top Depth m:	4.600000
Bottom De	epth m:	15.200000			Stratum Desc:	TILL.
+						
Stratum IL	D:	218389879			Top Depth m:	15.200000
Bottom De	epth m:	24.400000			Stratum Desc:	SAND,BOULDERS. WATER STABLE AT 274.0 FEET.
+ Stratum II	۲	218389880			Top Depth m:	24.400000
Bottom De		210303000			Stratum Desc:	BEDROCK,LIMESTONE. 0006400122LIMESTONE. 0223BEDROCK. SEISMIC VELOCITY = 17000.
<u>19</u>	1 of 1	\$	SW/64.1	88.2	lot 23 ON	wwi
Well ID: Concession County: Easting Nac Zone: Primary Wa	d83: ter Use:	1514044 OTTAWA-C/ 445098.8 18 Domestic	ARLETON		Lot: Concession Name: Municipality: Northing Nad83: Utm Reliability: Construction Date: Well Depth: Static Water Level:	023 BF GLOUCESTER TOWNSHIP 5011719 margin of error : 30 m - 100 m 12-JAN-74 75 ft 8 ft
Sec. Water Pump Rate: Flow Rate: Specific Cap Construction Elevation (n Depth to Be Water Type Details Thickness Material C + Thickness Material C	pacity: n Method: n): edrock: : : : : : : : : : : : :	8 GPM Cable Tool 87.59 40 FRESH GREY LIMESTONE GREY CLAY	<u>.</u>		Clear/Cloudy: Final Well Status: Flowing (y/n): Elevation Reliability: Overburden/Bedrock: Casing Material: Original Depth: Material: Original Depth: Material:	CLOUDY Water Supply N Bedrock FRESH, MINERIAL 75 ft 35 ft 40 ft 40 ft
Pump Rate: Flow Rate: Specific Ca <sub>l</sub> Construction Elevation (n Depth to Be Water Type Details Thickness Material C + Thickness	pacity: n Method: n): edrock: : : : : : : : : : : : :	Cable Tool 87.59 40 FRESH GREY LIMESTONE GREY CLAY	E NW/28.7	90.0	Clear/Cloudy: Final Well Status: Flowing (y/n): Elevation Reliability: Overburden/Bedrock: Casing Material: Original Depth: Material: Original Depth:	CLOUDY Water Supply N Bedrock FRESH, MINERIAL 75 ft 35 ft 40 ft
Pump Rate: Flow Rate: Specific Caj Construction Elevation (n Depth to Be Water Type Details Thickness Material C + Thickness Material C	pacity: n Method: n): cdrock: : colour: S: Colour:	Cable Tool 87.59 40 FRESH GREY LIMESTONE GREY CLAY		90.0	Clear/Cloudy: Final Well Status: Flowing (y/n): Elevation Reliability: Overburden/Bedrock: Casing Material: Original Depth: Material: Original Depth: Material:	CLOUDY Water Supply N Bedrock FRESH, MINERIAL 75 ft 35 ft 40 ft 40 ft

erisinfo.com EcoLog ERIS Ltd. Order #: 2 Phase I Environmental Site Assessment River Rd Earl Armstrong Rd Ottawa ON

	nber of ords	Direction/ Distance m	Elevation m	Site	DB
Zone: Primary Water Use	18 e: Domestic			Utm Reliability: Construction Date:	margin of error : 300 m - 1 km 04-JUL-73 070 ft
Sec. Water Use: Pump Rate: Flow Rate: Specific Capacity:	20 GPM			Well Depth: Static Water Level: Clear/Cloudy: Final Well Status:	272 ft 14 ft CLEAR Water Supply
Construction Meth Elevation (m):	od: Air Precus 89.22	ssion		Flowing (y/n): Elevation Reliability:	N
Depth to Bedrock: Water Type:	73 FRESH			Overburden/Bedrock: Casing Material:	Bedrock FRESH
Details					
Thickness:	BLUE			Original Depth:	60 ft
Material Colour:	CLAY, BC	DULDERS		Material:	25 ft
+ Thickness:	WHITE			Original Depth:	272 ft
Material Colour: +	SANDST	ONE		Material:	52 ft
+ Thickness:	GREY			Original Depth:	73 ft
Material Colour: +	CLAY, SA	ND, GRAVEL		Material:	13 ft
+ Thickness:	BROWN			Original Depth:	35 ft
Material Colour:	BOULDE	RS		Material:	20 ft
+ Thickness:	BROWN			Original Depth:	15 ft
Material Colour:	CLAY			Material:	15 ft
+ Thickness:	GREY			Original Depth:	220 ft
Material Colour:	LIMESTC	INE		Material:	147 ft
<u>21</u> 1 of .	2	SW/76.6	88.4		BORE
				ON	
Borehole ID: Use:	611991			Type: Status:	Borehole
Drill Method: Easting:	445101.0	00		UTM Zone: Northing:	18 5011702.000

Concession: Township: Municipality: Lot: Static Water Level: Completion Date: 1957-AUG -4.900000 Sec. Water Use: Primary Water Use: --- Details ---Stratum ID: Top Depth m: 0 218389754 CLAY. Bottom Depth m: 24.400000 Stratum Desc: + Top Depth m: Stratum ID: 218389755 24.400000 Bottom Depth m: 30.500000 Stratum Desc: SANDSTONE. 00100ER STABLE AT 306.0 FEET.BEDROCK,LIMESTONE. UNSPECIFIED. SEISMIC VELOCI

Orig. Ground Elev m:

DEM Ground Elev m:

Primary Name:

88.400002

87.099998

Location Accuracy:

Total Depth m:

Elev. Reliability Note:

30.500000

Map Key	Number Record		Direction/ Distance m	Elevation m	Site	DB	
<u>21</u>	2 of 2		SW/76.6	88.4	lot 23 ON		WWI.
Well ID: Concession	:	1500334			Lot: Concession Name:	023 BF	
County: Easting Nac Zone:	183:	OTTAWA-0 445100.8 18	CARLETON		Municipality: Northing Nad83: Utm Reliability:	GLOUCESTER TOWNSHIP 5011702 margin of error : 100 m - 300 m	
Primary Wa Sec. Water	Use:	Domestic			Construction Date: Well Depth:	09-AUG-57 100 ft	
Pump Rate. Flow Rate: Specific Ca		5 GPM			Static Water Level: Clear/Cloudy: Final Well Status:	23 ft CLEAR Water Supply	
Construction Elevation (n	n Method: n):	Cable Tool 87.11			Flowing (y/n): Elevation Reliability:	Ν	
Depth to Be Water Type		80 SULPHUR			Overburden/Bedrock: Casing Material:	Bedrock FRESH, MINERIAL	
Details Thickness	): 				Original Depth:	80 ft	
Material C +	Colour:	CLAY			Material:	80 ft	
Thickness Material C		SANDSTO	NE		Original Depth: Material:	100 ft 20 ft	
<u>24</u>	1 of 1		SSW/179.5	88.0	lot 23 ON		wwi
Well ID: Concession		1516805			Lot: Concession Name:	023 BF	
County: Easting Nac Zone:		OTTAWA-0 445210.8 18	CARLETON		Municipality: Northing Nad83: Utm Reliability:	GLOUCESTER TOWNSHIP 5011602	
Primary Wa Sec. Water	Use:	Domestic			Construction Date: Well Depth:	margin of error : 30 m - 100 m 24-OCT-78 84 ft	
Pump Rate. Flow Rate: Specific Ca		20 GPM			Static Water Level: Clear/Cloudy: Final Well Status:	15 ft CLOUDY Water Supply	
Constructio Elevation (n	n Method: n):	Air Precuss 88.08	sion		Flowing (y/n): Elevation Reliability:	Ν	
Depth to Be Water Type		43 FRESH			Overburden/Bedrock: Casing Material:	Bedrock FRESH	
Details Thickness		ODEV			Original Danth	42.4	
Material C		GREY CLAY			Original Depth: Material:	43 ft 43 ft	
+ Thickness	S.	GREY			Original Depth:	84 ft	
Material C	Colour:	LIMESTON	IE		Material:	41 ft	
<u>27</u>	1 of 2		NW/19.6	90.0	ON		BORE
Borehole ID Use:	) <u>:</u>	612050			Type: Status:	Borehole	
Drill Method Easting:	1:	445011.000	)		UTM Zone: Northing:	18 5012772.000	

erisinfo.com | EcoLog ERIS Ltd. Order #: 2 Phase I Environmental Site Assessment River Rd Earl Armstrong Rd Ottawa ON

Map Key Numbe Record		Direction/ Distance m	Elevation m	Site	DB
Location Accuracy: Elev. Reliability Note: Total Depth m: Township: Lot: Completion Date: Primary Water Use:	76.199997 1954-AUG			Orig. Ground Elev m: DEM Ground Elev m: Primary Name: Concession: Municipality: Static Water Level: Sec. Water Use:	89 89.500000
Details					
Stratum ID:	218389916			Top Depth m:	0
Bottom Depth m: +	17.400000			Stratum Desc:	CLAY. BLUE.
Stratum ID:	218389917			Top Depth m:	17.400000
Bottom Depth m:	21.299999			Stratum Desc:	SAND.
+ Stratum ID:	218389918			Top Depth m:	21.299999
Bottom Depth m: +	61			Stratum Desc:	LIMESTONE.
Stratum ID:	218389919			Top Depth m:	61
Bottom Depth m:	76.199997			Stratum Desc:	SANDSTONE. 00240FIED. 001350. BEDROCK. SEISMIC VELOCITY = 18500. BEDROCK. SEISM
27 2 of 2		NW/19.6	90.0	lot 21 ON	WWIS
Well ID: Concession: County: Easting Nad83: Zone: Primary Water Use: Sec. Water Use: Pump Rate: Flow Rate: Specific Capacity: Construction Method: Elevation (m): Depth to Bedrock: Water Type: Details Thickness: Material Colour: + Thickness:	89.46 70 FRESH MEDIUM S	AND		Lot: Concession Name: Municipality: Northing Nad83: Utm Reliability: Construction Date: Well Depth: Static Water Level: Clear/Cloudy: Final Well Status: Flowing (y/n): Elevation Reliability: Overburden/Bedrock: Casing Material: Original Depth: Material:	021 BF GLOUCESTER TOWNSHIP 5012772 margin of error : 100 m - 300 m 24-AUG-54 250 ft 40 ft CLEAR Water Supply N Bedrock FRESH, MINERIAL 70 ft 13 ft 250 ft
Material Colour:	SANDSTO	NE		Material:	50 ft
+ Thickness: Material Colour: + Thickness	BLUE CLAY			Original Depth: Material:	57 ft 57 ft
Thickness:		-		Original Depth:	200 ft
Material Colour:	LIMESTON			Material:	130 ft

Map Key	Number Record		Elevation m	Site	DB	
<u>28</u>	1 of 1	NW/26.5	90.0	lot 21 ON		WWIS
Well ID: Concession County: Easting Na Zone: Primary Wa Sec. Water Pump Rate Flow Rate: Specific Ca Constructio Elevation (I Depth to Be Water Type	d83: ater Use: Use: pacity: on Method: m): edrock:	1500322 OTTAWA-CARLETON 445020.8 18 Domestic 4 GPM Cable Tool 89.37 71 FRESH		Lot: Concession Name: Municipality: Northing Nad83: Utm Reliability: Construction Date: Well Depth: Static Water Level: Clear/Cloudy: Final Well Status: Flowing (y/n): Elevation Reliability: Overburden/Bedrock: Casing Material:	021 BF GLOUCESTER TOWNSHIP 5012822 margin of error : 100 m - 300 m 15-SEP-54 103 ft 15 ft CLEAR Water Supply N Bedrock FRESH, MINERIAL	
Details -						
Thicknes	s:	GREY		Original Depth:	103 ft	
Material ( +	Colour:	LIMESTONE		Material:	32 ft	
Thicknes	s:			Original Depth:	68 ft	
Material ( +	Colour:	HARDPAN, BOULDERS	5	Material:	47 ft	
Thicknes	s:	RED		Original Depth:	21 ft	
Material ( +	Colour:	CLAY		Material:	21 ft	
Thicknes	s:			Original Depth:	71 ft	
Material (	Colour:	QUICKSAND		Material:	3 ft	
<u>29</u>	1 of 1	SSW/237.3	89.0	lot 23 ON		WWIS

		ON	
Well ID: Concession:	1513511	Lot: Concession Name:	023 BF
County:	OTTAWA-CARLETON	Municipality:	GLOUCESTER TOWNSHIP
Easting Nad83:	445110.8	Northing Nad83:	5011532
Zone:	18	Utm Reliability:	margin of error : 300 m - 1 km
Primary Water Use:	Domestic	Construction Date:	30-JUL-73
Sec. Water Use:		Well Depth:	115 ft
Pump Rate:	14 GPM	Static Water Level:	20 ft
Flow Rate:		Clear/Cloudy:	CLEAR
Specific Capacity:		Final Well Status:	Water Supply
Construction Method:	Air Precussion	Flowing (y/n):	N
Elevation (m):	88.79	Elevation Reliability:	
Depth to Bedrock:	44	Overburden/Bedrock:	Bedrock
Water Type:	FRESH	Casing Material:	FRESH
Details			
Thickness:	BROWN	Original Depth:	12 ft
Material Colour:	CLAY	Material:	12 ft
+			
Thickness:	BLUE	Original Depth:	44 ft
Material Colour:	CLAY	Material:	32 ft
+			

+

erisinfo.comEcoLog ERIS Ltd.Order #: 2Phase I Environmental Site AssessmentRiver Rd Earl Armstrong Rd Ottawa ON Order #: 20140829049

Thickness:     GREY     Original Depth:     65 ft       Material Colour:     LIMESTONE     Material:     21 ft       Thickness:     WHITE     Original Depth:     115 ft       Material:     50 ft     Original Depth:     15 ft       Material:     50 ft     Material:     50 ft       30     fof 1     NNW/141.9     90.0     ON     Borehole       31     fof 1     NNW/141.9     90.0     ON     Borehole       32     fof 1     NNW/141.9     90.0     ON     Borehole       33     fof 1     NNW/141.9     90.0     ON     Borehole       34     Genetechnical/Geological Investigation     Type:     Borehole     Status:       35     Genetechnical/Geological Investigation     Type:     Borehole     Status:       36     Totil Depth m:     1.600000     Concession:     AH.2       Completion Date:     1934-NOV-15     Status:     Status:     Grey Crushed Stone With: Si       *     Stratum ID:     218581063     Top Depth m::     0     300000       *     Stratum ID:     218581065     Top Depth m::     0.300000       *     Stratum ID:     218581065     Top Depth m::     0.600000    Stratum ID:     218581066<	Map Key	Numbe Record		ction/ ance m	Elevation m	Site	DB	
* Thickness:     WHITE     Original Depth:     115 ft       * Thickness:     WHITE     Original Depth:     115 ft       * ANDSTONE     Material:     50 ft	Thickness	s:	GREY			Original Depth:	65 ft	
Material Colour:     SANDSTONE     Material:     50 ft       30     1 of 1     NNW/141.9     90.0     ON     Borehole       Borehole (D: Server, Geotebnical/Geological Investigation Drill Method:     Type: Geotebnical/Geological Investigation Drill Method:     Type: Status:     Borehole       Develoption Accuracy: Ever, Reliability Note: Township: Location Accuracy: Ever, Reliability Note: Township: Lot: Completion Date:     1600000     Type: Status:     Borehole       Status:     1994-NOV-15     Status:     0     Bassagas       Status:     218581063     Top Depth m: 0     0       Status:     218581063     Top Depth m: 0     0       Stratum ID: Stratus:     218581065     Top Depth m: 0.500000     0.300000       *     Stratum Desc: Stratus:     Borehole Stratum Desc: Borown Sand - Gravel With: Si       *     Stratum ID: 218581066     Top Depth m: 0.500000     0.300000       *     Stratum Desc: Stratus:     Dark Grav-Brown Silty Clay       *     Top Depth m: 0.600000     0.600000       *     1.600000     Stratum Desc: Dark Brown Topsoil clay silt       *     Top Depth m: 0.600000     0.600000	Material C	Colour:	LIMESTONE			Material:	21 ft	
Material Colour:     SANDSTONE     Material:     50 ft       30     1 of 1     NNW/141.9     90.0     ON     Borehole       Borehole (D: Server, Geotechnical/Geological Investigation Drill Method:     Type: Geotechnical/Geological Investigation Drill Method:     Type: Status:     Borehole       Location Accuracy: Ever, Reliability Note: Township: Lot: Completion Date:     1.600000     Type: Status:     Borehole       Stratum ID: Stratum ID:     218581063     Top Depth m: 0     0     Bassagas       Stratum ID: Stratum ID:     218581063     Top Depth m: 0     0     Stratum Desc: Stratum Desc:     Grey Crushed Stone With: Si       *     Stratum ID: Stratum ID:     218581065     Top Depth m: 0.500000     0.300000       *     Stratum ID: 218581066     218581065     Top Depth m: 0.500000     0.300000       *     Stratum ID: 218581067     218581067     Top Depth m: 0.600000     0.500000       Bortem Depth m: 445016.731     1.600000     Stratum Desc: Stratum Desc:     Dark Brown Topsoil clay silt       *     Top Depth m: 445016.731     0.600000     Stratum Desc: Stratum Desc:     Borehole       011 Method: Bortom Depth m: 445016.731     1.600000     Stratum Desc: Stratum Desc:     Dark Brown Topsoil clay silt       *     Top Depth m: 1.600000     1.600000     Stratum Desc: Stratus: DTM Zone: Stratus: DTM Zone: Stratus:	+							
Image: 10f1     NNW/141.9     90.0     ON       Borehole ID: Use: Dill Method: Hollow sem auger 445183.163     Borehole Status: UTM Zone: Hollow sem auger 445183.163     Type: Status: Dill Method: Hollow sem auger 445183.163     Borehole Status: Dill Method: Hollow sem auger 445183.163     Top Depth m: O Stratum Desc: Hollow sem auger 445185.1064     Top Depth m: O Stratum Desc: Hollow sem auger 445185.1065     Top Depth m: O Stratum Desc: Hollow sem auger 445185.1065     Top Depth m: O Stratum Desc: Hollow sem auger 445185.1066     Top Depth m: O Stratum Desc: Hollow sem auger 445185.1066     Top Depth m: O Stratum Desc: Hollow sem auger 445185.1067     Dool Stratum Desc: Hollow sem auger 44518.1067     Dool Stratum Desc: Hollow sem auger 44518.1067     Dool Stratum Desc: Hollow sem auger 44518.711     Dool Stratum Desc: Hollow sem auger 44518.711     Dool Stratum Desc: Hollow sem auger 44518.711     Borehole Hollow sem auger 44518.711     Dool Stratum Desc: Hollow sem auger 44518.711     Borehole Hollow sem auger 44518.711     Dool Stratum Desc: Hollow sem auger 44518.711     Borehole Hollow sem auger 44518.711     Boo	Thickness	s:	WHITE			Original Depth:	115 ft	
ON       Borehole ID: Barehole ID: Eve: Cooletchnical/Geological Investigation Drill Method: Hollow stem auger Easting: Location Accuracy: Ever. Reliability: Iowarding: Normary Name: Complexion Date: Primary Water Use:     Type: Sec. Water Use: Status: UTM Zone: 18 5012991.132 Orig. Ground Elev m: Bosebole Groupesion Date: Primary Water Use: Primary Water User Primary Water User P	Material C	Colour:	SANDSTONE			Material:	50 ft	
ON       Borehole ID: Basing: Location Accuracy: Ever Reliability: Completion Date: Primary Mater Use:     Borehole Status: UTM Zone: 18 5012991.132 07g. Ground Elev m: Basing: 445189.163     Borehole Status: UTM Zone: 18 5012991.132       1.600000     Depth m: 1.600000     1.600000       Completion Date: Primary Mater Use:     1994-NOV-15       Stratum ID: Potentias Stratum ID: Stratum ID: Stratum ID: 218581065     218581063       Top Depth m: Depth m: Details Stratum ID: 218581065     Top Depth m: 0     0       Stratum ID: Stratum ID: 218581066     218581065     Top Depth m: 0     0       Stratum ID: Stratum ID: 218581066     218581065     Top Depth m: 0     0       Stratum ID: Stratum ID: 218581066     218581066     Top Depth m: 0.500000     0.300000       Stratum ID: 218581066     218581066     Top Depth m: 0.500000     0.500000       Stratum ID: 218581066     218581066     Top Depth m: 0.600000     0.500000       Stratum ID: 218581067     218581067     Top Depth m: 0.600000     0.600000       Stratum ID: 218581067     218581067     Top Depth m: 1.600000     0.600000       Stratum ID: 218581067     218581067     Top Depth m: 1.600000     0.600000       Stratum ID: 218581067     30.0000     Stratum Desc: Status: IIM Zone: 18     Borehole Stratum Desc: IIM Zone: 18     Borehole Stratus: IIM Zone: 18       Dili Method: 4     Holiow sta	30	1 of 1	NNV	//141 9	90.0			BORE
Use:         Geotechnical/Geological Investigation         Status:           Drill Method:         Hollw stem auger         JTM Zone:         18           Easting:         445189.163         Orig. Ground Elev m:         5012991.132           Location Accuracy:         I.600000         Primary Name:         88.599998           Total Depth m:         1.600000         Primary Name:         AH.2           Completion Date:         1994-NOV-15         Status:         DEM Ground Elev m:           Datables         Status:         DEM Ground Elev m:         AH.2           Stratum ID:         218581063         Top Depth m:         0           Bottom Depth m:         0         Stratum Desc:         Grey Crushed Stone With: Si           *         -         -         Top Depth m:         0           Bottom Depth m:         0.300000         Stratum Desc:         Brown Sand - Gravel With: Si           *         -         -         -         Dark Grey-Brown Silty Clay           *         -         -         0.300000         Stratum Desc:         Dark Grey-Brown Silty Clay           *         -         -         0.600000         Stratum Desc:         Dark Grey-Brown Silty Clay           *         -         - <td>_</td> <td></td> <td></td> <td></td> <td>0010</td> <td>ON</td> <td></td> <td>BONE</td>	_				0010	ON		BONE
Use:         Geotechnical/Geological Investigation         Status:           Drill Method:         Hollow stem auger         445189.163         T/M Zone:         18           Coetion Accuracy:         Elev. Reliability Note:         1600000         Primary Name:         88.599998           Elev. Reliability Note:         1.600000         Primary Name:         AH.2           Completion Date:         1994-NOV-15         Status:         DEM Ground Elev m:         88.599988           Completion Date:         1994-NOV-15         Statu:         Minicipality:         AH.2           Completion Date:         1994-NOV-15         Status:         Depth m:         0           Bottom Depth m:         0         Stratum Desc:         Grey Crushed Stone With: Si           *         Top Depth m:         0         300000         Stratum Desc:         Dark Grey-Brown Silty Clay           *         Stratum ID:         218581065         Top Depth m:         0.300000         Stratum Desc:         Dark Grey-Brown Silty Clay           *         Use:         0.500000         Stratum Desc:         Dark Grey-Brown Silty Clay         Stratum ID:         218581066         Top Depth m:         0.500000           Bottom Depth m:         0.600000         Stratum Desc:         Dark Grey-Brown Silty C	Borehole ID	D:	804550			Type:	Borehole	
Easting:       445189.163       Northing:       50         Location Accuracy:       00°, Ground Elev m:       DEM Ground Elev m:       88.599998         Total Depth m:       1.600000       Primary Name:       AH.2         Completion Date:       1994-NOV-15       Static Water Level:       AH.2         Completion Date:       1994-NOV-15       Static Water Level:       AH.2         Stratum ID:       218581063       Top Depth m:       0         Stratum ID:       218581064       Top Depth m:       0         Bottom Depth m:       0.300000       Stratum Desc:       Brown Sand - Gravel With: Si         *       *       Stratum ID:       218581065       Top Depth m:       0.300000         Bottom Depth m:       0.300000       Stratum Desc:       Dark Grey-Brown Silty Clay         *       *       Stratum ID:       218581065       Top Depth m:       0.500000         Bottom Depth m:       0.600000       Stratum Desc:       Dark Grey-Brown Silty Clay         *       *       Stratum ID:       218581067       Top Depth m:       0.600000         Bottom Depth m:       1.600000       Stratum Desc:       Dark Grey-Brown Silty Clay         *       Stratum Desc:       Grey-Brown Silty Clay	Use:		Geotechnical/Ge	ological Ir	vestigation			
Location Accuracy: Elev. Reliability Note: Total Depth m: Total Depth m: 1.600000 Township: Lot: Compassion: Municipality: Compassion	Drill Method	d:		er				
Elev. Reliability Viote:       DEM Ground Elev m:       88.59998         Township:       1.60000       Primary Name:       84.59998         Completion Date:       1994-NOV-15       Static Water Level:       AH-2         Completion Date:       1994-NOV-15       Static Water Level:       Sec. Water Use:       AH-2			445189.163				5012991.132	
Total Depth m:       1.600000       Primary Name:       AH.2         Concession:       Municipality:       Concession:       Municipality:         Lat:       1994-NOV-15       Static Water Level:       Municipality:         Primary Water Use:       218581063       Top Depth m:       0         Bottom Depth m:       0       Stratum Desc:       Grey Crushed Stone With: Si         +       Stratum ID:       218581064       Top Depth m:       0         Bottom Depth m:       0.300000       Stratum Desc:       Brown Sand - Gravel With: Si         +       Stratum ID:       218581065       Top Depth m:       0.300000         Bottom Depth m:       0.300000       Stratum Desc:       Dark Grey-Brown Silty Clay         +       Stratum ID:       218581066       Top Depth m:       0.300000         Bottom Depth m:       0.600000       Stratum Desc:       Dark Grey-Brown Silty Clay         +       Stratum ID:       218581067       Top Depth m:       0.500000         Bottom Depth m:       1.600000       Stratum Desc:       Grey-Brown Silty Clay         *       Stratum ID:       218581067       Top Depth m:       0.600000         Bottom Depth m:       1.600000       Stratum Desc:       Grey-Brown Silty							00 500000	
Township: Lot: Completion Date: 1994-NOV-15 Static Water Use: Details Stratum ID: 218581063 Stratum ID: 218581064 Stratum ID: 218581064 Stratum ID: 218581064 Stratum ID: 218581064 Stratum ID: 218581065 Stratum ID: 218581065 Stratum ID: 218581065 Stratum ID: 218581065 Stratum ID: 218581065 Stratum ID: 218581065 Stratum ID: 218581066 Stratum ID: 218581067 Stratum ID: 218			1 600000					
Lat: Municipality: Municipality: Completion Date: 1994-NOV-15 Static Water Level: Sec. Water Use: Sec. Sec. Sec. Sec. Sec. Sec. Sec. Sec.		1 111.	1.00000				An.2	
Completion Date:       1994-NOV-15       Static Water Level: Sec. Water Use:         Primary Water Use:       Sec. Water Use:         Details       Stratum ID: 2 18581063       Top Depth m: 0       0         Bottom Depth m:       0       Stratum Desc:       Grey Crushed Stone With: Si         +								
Primary Water Use:       Sec. Water Use:         Details       Stratum ID:       218581063         Stratum ID:       218581063       Top Depth m:       0         Bottom Depth m:       0       Stratum Desc:       Grey Crushed Stone With: Si         +       stratum ID:       218581064       Top Depth m:       0         Bottom Depth m:       0.300000       Stratum Desc:       Brown Sand - Gravel With: Si         +       Stratum ID:       218581065       Top Depth m:       0.300000         Stratum ID:       218581066       Top Depth m:       0.300000         Bottom Depth m:       0.500000       Stratum Desc:       Dark Grey-Brown Silty Clay         +       Stratum ID:       218581066       Top Depth m:       0.500000         Bottom Depth m:       0.600000       Stratum Desc:       Dark Brown Topsoil clay silt         +       Stratum ID:       218581067       Top Depth m:       0.600000         Bottom Depth m:       1.600000       Stratum Desc:       Grey-Brown Silty Clay         *       Stratum ID:       218581067       Top Depth m:       0.600000         Borehole ID:       804547       Grey Ground Elev m:       So12889.354       Orig. Ground Elev m:         Use:		Date:	1994-NOV-15					
Stratum ID:218581063Top Depth m:0Bottom Depth m:0Stratum Desc:Grey Crushed Stone With: Si+Stratum ID:218581064Top Depth m:0Bottom Depth m:0.300000Stratum Desc:Brown Sand - Gravel With: Si+Stratum ID:218581065Top Depth m:0.300000Bottom Depth m:0.500000Stratum Desc:Dark Grey-Brown Silty Clay+Stratum ID:218581066Top Depth m:0.500000Bottom Depth m:0.600000Stratum Desc:Dark Grey-Brown Silty Clay+Stratum ID:218581067Top Depth m:0.600000Bottom Depth m:1.600000Stratum Desc:Grey-Brown Silty Clay*Stratum ID:218581067Top Depth m:0.600000Bottom Depth m:1.600000Stratum Desc:Grey-Brown Silty Clay*Stratum ID:218581067Top Depth m:0.60000Use:Geotechnical/Geological InvestigationType:BoreholeDill Method:Hollow stem auger445016.731DEM Ground Elev m:80.500000-Dill Method:1.600000Primary Name:80.500000Completion Date:1994-NOV-15Static Water Level:Static Water Level:Completion Da								
Bottom Depth m:       0       Stratum Desc:       Grey Crushed Stone With: Si         +       Stratum ID:       218581064       Top Depth m:       0         Bottom Depth m:       0.300000       Stratum Desc:       Brown Sand - Gravel With: Si         +       Stratum ID:       218581065       Top Depth m:       0.30000         Bottom Depth m:       0.500000       Stratum Desc:       Dark Grey-Brown Silty Clay         +       Stratum ID:       218581066       Top Depth m:       0.500000         Bottom Depth m:       0.600000       Stratum Desc:       Dark Grey-Brown Silty Clay         +       Stratum ID:       218581067       Top Depth m:       0.600000         Bottom Depth m:       1.600000       Stratum Desc:       Grey-Brown Silty Clay         *       Stratum ID:       218581067       Top Depth m:       0.600000         Bottom Depth m:       1.600000       Stratum Desc:       Grey-Brown Silty Clay         *       Stratum ID:       218581067       Top Depth m:       0.600000         Borehole ID:       804547       Stratum Stratum Desc:       Grey-Brown Silty Clay         Use:       Geotechnical/Geological Investigation       Type:       Stratus:       Borehole         Dill Method:	Details -							
+       Stratum ID:       218581064       Top Depth m:       0         Bottom Depth m:       0.300000       Stratum Desc:       Brown Sand - Gravel With: Si         +       Stratum ID:       218581065       Top Depth m:       0.300000         Bottom Depth m:       0.500000       Stratum Desc:       Dark Grey-Brown Silty Clay         +       Stratum ID:       218581066       Top Depth m:       0.500000         Bottom Depth m:       0.600000       Stratum Desc:       Dark Brown Topsoil clay silt         +       Stratum ID:       218581067       Top Depth m:       0.600000         Bottom Depth m:       1.600000       Stratum Desc:       Grey-Brown Silty Clay         *       Stratum ID:       218581067       Top Depth m:       0.600000         Bottom Depth m:       1.600000       Stratum Desc:       Grey-Brown Silty Clay         *       Stratum ID:       218581067       Top Depth m:       0.600000         Borehole ID:       804547       Stratus:       UTM Zone:       Borehole         Use:       Geotechnical/Geological Investigation       Type:       Status:       18         Drill Method:       Hollow stem auger       DEM Ground Elev m:       89.500000         Location Accuracy:	Stratum I	D:	218581063			Top Depth m:	0	
+       Stratum ID:       218581064       Top Depth m:       0         Bottom Depth m:       0.300000       Stratum Desc:       Brown Sand - Gravel With: Si         +       Stratum ID:       218581065       Top Depth m:       0.300000         Bottom Depth m:       0.500000       Stratum Desc:       Dark Grey-Brown Silty Clay         +       Stratum ID:       218581066       Top Depth m:       0.500000         Bottom Depth m:       0.600000       Stratum Desc:       Dark Brown Topsoil clay silt         +       Stratum ID:       218581067       Top Depth m:       0.600000         Bottom Depth m:       1.600000       Stratum Desc:       Grey-Brown Silty Clay         *       Stratum ID:       218581067       Top Depth m:       0.600000         Bottom Depth m:       1.600000       Stratum Desc:       Grey-Brown Silty Clay         *       Stratum ID:       218581067       Top Depth m:       0.600000         Borehole ID:       804547       Top Ceotechnical/Geological Investigation       Type:       Borehole         Use:       Geotechnical/Geological Investigation       Type:       Status:       UTM Zone:       18         Location Accuracy:       1.600000       Primary Name:       69.500000       H	Bottom D	epth m:	0			Stratum Desc:	Grey Crushed Stone With: Si	
Bottom Depth m:       0.30000       Stratum Desc:       Brown Sand - Gravel With: Si         +       Stratum ID:       218581065       Top Depth m:       0.30000         Bottom Depth m:       0.500000       Stratum Desc:       Dark Grey-Brown Silty Clay         +       Stratum ID:       218581066       Top Depth m:       0.50000         Bottom Depth m:       0.600000       Stratum Desc:       Dark Grey-Brown Silty Clay         +       Stratum ID:       218581067       Top Depth m:       0.60000         Bottom Depth m:       1.600000       Stratum Desc:       Grey-Brown Silty Clay         *       1 of 1       NW/14.1       90.0       ON         Borehole ID:       804547       Geotechnical/Geological Investigation       Type:       Borehole         Drill Method:       Hollow stem auger       445016.731       ON       DEM Ground Elev m:         Drill Method:       Hollow stem auger       DEM Ground Elev m:       DEM Ground Elev m:       B9.500000         Primary Name:       1.600000       Primary Name:       AH.1       AH.1         Completion Date:       1994-NOV-15       Static Water Level:       Sec. Water Use:       Sec. Water Use:         Details       Details       Details <t< td=""><td></td><td>1</td><td></td><td></td><td></td><td></td><td>2</td><td></td></t<>		1					2	
Bottom Depth m:       0.30000       Stratum Desc:       Brown Sand - Gravel With: Si         +       Stratum ID:       218581065       Top Depth m:       0.30000         Bottom Depth m:       0.50000       Stratum Desc:       Dark Grey-Brown Silty Clay         +       Stratum ID:       218581066       Top Depth m:       0.50000         Bottom Depth m:       0.60000       Stratum Desc:       Dark Brown Topsoil clay silt         +       Stratum ID:       218581067       Top Depth m:       0.60000         Bottom Depth m:       1.60000       Stratum Desc:       Grey-Brown Silty Clay         *       1.600000       Stratum Desc:       Grey-Brown Topsoil clay silt         *       1.600000       Stratum Desc:       Grey-Brown Silty Clay         *       21       1 of 1       NW/14.1       90.0       ON         Borehole ID:       804547       Type:       Borehole       Status:         Use:       Geotechnical/Geological Investigation       UTN Zone:       18       89.500000         Drill Method:       Hollow stem auger       DEM Ground Elev m:       89.500000       AH.1         Corneession:       DEM Ground Elev m:       DEM Ground Elev m:       89.500000         Total Depth m:	Stratum I	D:	218581064			Top Depth m:	0	
+       Stratum ID:       218581065       Top Depth m:       0.300000         Bottom Depth m:       0.500000       Stratum Desc:       Dark Grey-Brown Silty Clay         +       Stratum ID:       218581066       Top Depth m:       0.500000         Bottom Depth m:       0.600000       Stratum Desc:       Dark Brown Topsoil clay silt         +       Stratum ID:       218581067       Top Depth m:       0.600000         Stratum ID:       218581067       Top Depth m:       0.600000         Bottom Depth m:       1.600000       Stratum Desc:       Grey-Brown Silty Clay         *       Stratum ID:       218581067       Top Depth m:       0.600000         Bottom Depth m:       1.600000       Stratum Desc:       Grey-Brown Silty Clay         *       Borehole ID:       804547       Top Depth m:       0.600000         Borehole ID:       804547       Geotechnical/Geological Investigation       Type:       Borehole         Dill Method:       Hollow stem auger       UTM Zone:       18       5012889.354         Location Accuracy:       Elev. Reil Bability Note:       DEM Ground Elev m:       89.500000         Total Depth m:       1.600000       Primary Name:       AH.1         Completion Date: <t< td=""><td>Bottom D</td><td>epth m:</td><td>0.300000</td><td></td><td></td><td></td><td>Brown Sand - Gravel With: Si</td><td></td></t<>	Bottom D	epth m:	0.300000				Brown Sand - Gravel With: Si	
Stratum ID:218581065Top Depth m:0.30000Bottom Depth m:0.500000Stratum Desc:Dark Grey-Brown Silty Clay+Stratum ID:218581066Top Depth m:0.50000Bottom Depth m:0.600000Stratum Desc:Dark Brown Topsoil clay silt+Stratum ID:218581067Top Depth m:0.60000Bottom Depth m:1.600000Stratum Desc:Grey-Brown Silty Clay*1 of 1NW/14.190.0ONBorehole ID:804547Type:BoreholeUse:Geotechnical/Geological InvestigationType:BoreholeDill Method:Hollow stem augerUTM Zone:18Location Accuracy:1.600000Primary Name:0.5012889.354Location Accuracy:1.600000Primary Name:AH.1Completion Date:1994-NOV-15Static Water Level:Static Water Level:Primary Water Use:1994-NOV-15Static Water Use:Static Water Use: DetailsStatic Water Use:Static Water Use:								
Bottom Depth m:       0.500000       Stratum Desc:       Dark Grey-Brown Silty Clay         +       Stratum ID:       218581066       Top Depth m:       0.500000         Bottom Depth m:       0.600000       Stratum Desc:       Dark Brown Topsoil clay silt         +       Stratum ID:       218581067       Top Depth m:       0.600000         Bottom Depth m:       1.600000       Stratum Desc:       Geven Noilty Clay         *       1 of 1       NW/14.1       90.0       Geven Noilty Clay         *       1 of 1       NW/14.1       90.0       Borehole ID:       B04547         Use:       Geotechnical/Geological Investigation       Type:       Borehole       Borehole         Drill Method:       Hollow stem auger       UTM Zone:       18       Status:       UTM Zone:       18         Location Accuracy:       1.600000       Primary Name:       AH.1       AH.1       Concession:       AH.1         Township:       1.600000       Primary Name:       Status:       Status: </td <td></td> <td>'D'</td> <td>218581065</td> <td></td> <td></td> <td>Ton Denth m<sup>.</sup></td> <td>0 300000</td> <td></td>		'D'	218581065			Ton Denth m <sup>.</sup>	0 300000	
+       Stratum ID:       218581066       Top Depth m:       0.500000         Bottom Depth m:       0.600000       Stratum Desc:       Dark Brown Topsoil clay silt         +       Stratum ID:       218581067       Top Depth m:       0.600000         Bottom Depth m:       1.600000       Stratum Desc:       Grey-Brown Silty Clay         31       1 of 1       NW/14.1       90.0       ON         Borehole ID:       804547       Type:       Borehole         Use:       Geotechnical/Geological Investigation       Type:       Borehole         Drill Method:       Hollow stem auger       UTM Zone:       18         Location Accuracy:       1.600000       DefM Ground Elev m:       89.500000         Icotation Accuracy:       1.600000       Primary Name:       AH.1         Completion Date:       1994-NOV-15       Status:       Status Vater Use:         Details        Sec. Water Use:       Sec. Water Use:								
Stratum ID:218581066Top Depth m:0.50000Bottom Depth m:0.600000Stratum Desc:Dark Brown Topsoil clay silt+Stratum ID:218581067Top Depth m:0.600000Bottom Depth m:1.600000Stratum Desc:Grey-Brown Silty Clay311 of 1NW/14.190.0ONBorehole ID:804547Use:Geotechnical/Geological InvestigationType:BoreholeDrill Method:Hollow stem augerUTM Zone:18Location Accuracy:USC Ground Elev m:DEM Ground Elev m:Elev. Reliability Note:DEM Ground Elev m:DEM Ground Elev m:Township:1.600000Primary Name:AH.1Completion Date:1994-NOV-15Static Water Level:Sc. Water Use: DetailsStatic Water Use:Static Water Use:		еринт.	0.500000			Stratum Desc.	Dark Grey-Brown Silly Clay	
Bottom Depth m:       0.600000       Stratum Desc:       Dark Brown Topsoil clay silt         +       Stratum ID:       218581067       Top Depth m:       0.600000         Bottom Depth m:       1.600000       Stratum Desc:       Grey-Brown Silty Clay         31       1 of 1       NW/14.1       90.0       ON       Borehole         Borehole ID:       804547       Type:       Borehole       Borehole         Use:       Geotechnical/Geological Investigation       Type:       Borehole       Status:       Diff Zone:       18         Location Accuracy:       Hollow stem auger       DEM Ground Elev m:       DEM Ground Elev m:       89.500000         Location Accuracy:       1.600000       Primary Name:       AH.1         Loc       1994-NOV-15       Static Water Level:       Sec. Water Use:       H.1         Details       Use:       Static Water Use:       Sec. Water Use:       H.1		'ח	218581066			Ton Denth m:	0.500000	
+       Stratum ID:       218581067       Top Depth m:       0.60000         Bottom Depth m:       1.600000       Stratum Desc:       Grey-Brown Silty Clay         31       1 of 1       NW/14.1       90.0       ON       Borehole         Borehole ID:       804547       Geotechnical/Geological Investigation       Type:       Borehole         Drill Method:       Hollow stem auger       UTM Zone:       18       Northing:       5012889.354         Location Accuracy:       Location Accuracy:       Elev. Reliability Note:       DEM Ground Elev m:       B9.500000         Lot:       1.600000       Primary Name:       AH.1       Concession:       Municipality:         Completion Date:       1994-NOV-15       Static Water Level:       Sec. Water Use:       Sec. Water Use:								
Stratum ID: Bottom Depth m:218581067 1.600000Top Depth m: Stratum Desc:0.600000 Grey-Brown Silty Clay311 of 1NW/14.190.0Borehole311 of 1NW/14.190.0BoreholeBorehole ID: Use: Drill Method: Hollow stem auger 445016.731804547 Geotechnical/Geological Investigation Hollow stem auger 445016.731Type: Status: UTM Zone: DEM Ground Elev m: DEM Ground Elev m: AH.189.500000 AH.1Total Depth m: Township: Lot: Completion Date: Primary Water Use:1994-NOV-15Static Water Level: Sec. Water Use:89.500000		еринт.	0.000000			Stratum Desc.	Dark Brown Topson clay sin	
Bottom Depth m:       1.60000       Stratum Desc:       Grey-Brown Silty Clay         31       1 of 1       NW/14.1       90.0       ON       Borehole         31       1 of 1       NW/14.1       90.0       ON       Borehole         Borehole ID:       804547       Type:       Borehole       Borehole         Use:       Geotechnical/Geological Investigation       Type:       Borehole       Status:       UTM Zone:       18         Drill Method:       Hollow stem auger       445016.731       Orig. Ground Elev m:       5012889.354       Orig. Ground Elev m:       89.500000         Icocation Accuracy:       1.600000       Primary Name:       AH.1       Concession:       Municipality:         Completion Date:       1994-NOV-15       Static Water Level:       Sec. Water Use:       Sec. Water Use:         Details        Sec. Water Use:       Sec. Water Use:       Sec. Water Use:		D:	218581067			Top Depth m:	0.600000	
31       1 of 1       NW/14.1       90.0       ON         Borehole ID:       804547       Type:       Borehole         Use:       Geotechnical/Geological Investigation       Status:       UTM Zone:       18         Drill Method:       Hollow stem auger       UTM Zone:       18         Easting:       445016.731       Northing:       5012889.354         Location Accuracy:       DEM Ground Elev m:       DEM Ground Elev m:         Elev. Reliability Note:       DEM Ground Elev m:       89.500000         Total Depth m:       1.600000       Primary Name:       AH.1         Township:       Concession:       Municipality:         Lot:       Municipality:       Sec. Water Level:         Primary Water Use:       Sec. Water Use:       Details	Bottom D	epth m:	1.600000				Grey-Brown Silty Clay	
Borehole ID:804547Type:BoreholeUse:Geotechnical/Geological InvestigationStatus:UTM Zone:18Drill Method:Hollow stem augerUTM Zone:18Easting:445016.731Northing:5012889.354Location Accuracy:Orig. Ground Elev m:DEM Ground Elev m:Elev. Reliability Note:DEM Ground Elev m:89.500000Total Depth m:1.600000Primary Name:AH.1Completion Date:1994-NOV-15Static Water Level:Primary Water Use:Sec. Water Use:Sec. Water Use:		,					, , ,	
Borehole ID:804547Type:BoreholeUse:Geotechnical/Geological InvestigationStatus:JTM Zone:18Drill Method:Hollow stem augerUTM Zone:18Easting:445016.731Northing:5012889.354Location Accuracy:Orig. Ground Elev m:DEM Ground Elev m:Elev. Reliability Note:DEM Ground Elev m:89.500000Total Depth m:1.600000Primary Name:AH.1Township:Concession:Municipality:Lot:Municipality:Static Water Level:Completion Date:1994-NOV-15Static Water Level:Primary Water Use:Sec. Water Use:Sec. Water Use:	<u>31</u>	1 of 1	NW/	14.1	90.0			BORE
Use: Geotechnical/Geological Investigation Status: UTM Zone: 18 Easting: 445016.731 UTM Zone: 18 Location Accuracy: Orig. Ground Elev m: 5012889.354 Location Accuracy: DEM Ground Elev m: 89.500000 Total Depth m: 1.60000 Primary Name: AH.1 Township: Concession: Lot: Municipality: Completion Date: 1994-NOV-15 Static Water Level: Primary Water Use: Sec. Water Use:						ON		
Drill Method:Hollow stem augerUTM Zone:18Easting:445016.731Northing:5012889.354Location Accuracy:Orig. Ground Elev m:Elev. Reliability Note:DEM Ground Elev m:Total Depth m:1.60000Primary Name:AH.1Concession:Township:Concession:Lot:Municipality:Completion Date:1994-NOV-15Primary Water Use:Sec. Water Use:		D:					Borehole	
Easting:445016.731Northing:5012889.354Location Accuracy:Orig. Ground Elev m:Elev. Reliability Note:DEM Ground Elev m:89.500000Total Depth m:1.600000Primary Name:AH.1Township:Concession:Lot:Municipality:Completion Date:1994-NOV-15Primary Water Use:Sec. Water Use: Details					nvestigation			
Location Accuracy:       Orig. Ground Elev m:         Elev. Reliability Note:       DEM Ground Elev m:         Total Depth m:       1.600000         Township:       Concession:         Lot:       Municipality:         Completion Date:       1994-NOV-15         Primary Water Use:       Sec. Water Use:		d:		er				
Elev. Reliability Note:       DEM Ground Elev m: 89.500000         Total Depth m:       1.600000         Township:       Concession:         Lot:       Municipality:         Completion Date:       1994-NOV-15         Primary Water Use:       Sec. Water Use:		ouroov:	445016.731				5012889.354	
Total Depth m:       1.600000       Primary Name:       AH.1         Township:       Concession:         Lot:       Municipality:         Completion Date:       1994-NOV-15         Primary Water Use:       Sec. Water Use:         Details       Sec. Water Use:							89 500000	
Township:       Concession:         Lot:       Municipality:         Completion Date:       1994-NOV-15         Static Water Level:       Static Water Level:         Primary Water Use:       Sec. Water Use:			1 600000					
Lot: Municipality: Completion Date: 1994-NOV-15 Static Water Level: Primary Water Use: Sec. Water Use:			1.000000				/	
Completion Date:       1994-NOV-15       Static Water Level:         Primary Water Use:       Sec. Water Use:         Details       Sec. Water Use:								
			1994-NOV-15			Static Water Level:		
Stratum ID:         218581050         Top Depth m:         0	Details -							
	Stratum I	D:	218581050			Top Depth m:	0	

erisinfo.com EcoLog ERIS Ltd. Order #: 2 Phase I Environmental Site Assessment River Rd Earl Armstrong Rd Ottawa ON Order #: 20140829049

Лар Кеу	Number Records		Direction/ Distance m	Elevation m	Site	DB
Bottom De	pth m:	0			Stratum Desc:	Asphalt
+						
Stratum ID	):	218581051			Top Depth m:	0
Bottom De	epth m:	0.100000			Stratum Desc:	Brown Sand - Gravel
+						
Stratum ID	):	218581052			Top Depth m:	0.100000
Bottom De	pth m:	0.300000			Stratum Desc:	Dark Grey-Brown Silty Clay Trace: Gr
+						
Stratum ID	):	218581053			Top Depth m:	0.300000
Bottom De	pth m:	0.600000			Stratum Desc:	Dark Brown Topsoil clay silt
+						
Stratum ID	):	218581054			Top Depth m:	0.600000
Bottom De	enth m	1.600000			Stratum Desc:	Grey-Brown Silty Clay

<u>34</u>	1 of 2	WSW/233.5	82.1	ON	BORE
Borehole I Use:	ID:	611996		Type: Status:	Borehole
Drill Metho	od:			UTM Zone:	18
Easting:	-	444751.000		Northing:	5011772.000
Location A				Orig. Ground Elev m: DFM Ground Elev m:	79.199997
Total Dep	ability Note:	17.400000		Primary Name:	80.800003
Township.		17.400000		Concession:	
Lot:				Municipality:	
Completio		1968-AUG		Static Water Level:	-7.300000
Primary W	/ater Use:			Sec. Water Use:	
Details					
Stratum	ID:	218389767		Top Depth m:	0
Bottom I	Depth m:	12.200000		Stratum Desc:	CLAY,BOULDERS. GREY.
+					
Stratum	ID:	218389768		Top Depth m:	12.200000
Bottom	Depth m:	17.400000		Stratum Desc:	SANDSTONE. 00055284.0 FEET.IC VELOCITY = 5900. BEDROCK.
					SEISMIC VELOCITY = 19500. BED
34	0 - 6 0	14/014/2222 5	00.4	1-4-22	

34 2 of 2	WSW/233.5	82.1	lot 22 ON		WWIS
Well ID: Concession: County: Easting Nad83: Zone: Primary Water Use: Sec. Water Use: Pump Rate: Flow Rate: Specific Capacity: Construction Method: Elevation (m): Depth to Bedrock:	1509609 OTTAWA-CARLETON 444750.7 18 Domestic 10 GPM Cable Tool 80.82 40		Lot: Concession Name: Municipality: Northing Nad83: Utm Reliability: Construction Date: Well Depth: Static Water Level: Clear/Cloudy: Final Well Status: Flowing (y/n): Elevation Reliability: Overburden/Bedrock:	022 BF GLOUCESTER TOWNSHIP 5011772 margin of error : 30 m - 100 m 20-AUG-68 57 ft 6 ft CLEAR Water Supply N Bedrock	
Water Type:	FRESH		Casing Material:	FRESH, MINERIAL	

erisinfo.comEcoLog ERIS Ltd.Order #: 2Phase I Environmental Site AssessmentRiver Rd Earl Armstrong Rd Ottawa ON

Map Key	Numbe Record		Elevation m	Site		DB
Details	-					
Thickness	S:			Original Depth:	57 ft	
Material C	Colour:	SANDSTONE		Material:	17 ft	
+						
Thickness		GREY		Original Depth:	40 ft	
Material C	Colour:	CLAY, BOULDERS		Material:	40 ft	
<u>35</u>	1 of 5	NNW/233.9	89.0	GOODFELLOW CLI 665 EARL ARMSTR OTTAWA ON		GEN
SIC Code: SIC Descrip Generator # Approval Yr	ŧ:	812320 Dry Cleaning a ON9846503 2011	nd Laundry Services	s (except Coin-Operated)		
Details Waste Co Waste De	de:	241 HALOGENATE	D SOLVENTS			
<u>35</u>	2 of 5	NNW/233.9	89.0	GOODFELLOW CLI 665 EARL ARMSTR OTTAWA ON		GEN
SIC Code: SIC Descrip Generator # Approval Yr	<i>t:</i>	812320 Dry Cleaning al ON9846503 2010	nd Laundry Services	s (except Coin-Operated)		
Details Waste Co Waste De	de:	241 HALOGENATE	D SOLVENTS			
<u>35</u>	3 of 5	NNW/233.9	89.0	Riverside South Me 3-665 Earl Armstrol Ottawa ON K1V 2G	ng Rd	GEN
SIC Code: SIC Descrip Generator # Approval Yr	<i>t:</i>	621110 Offices of Phys ON4866202 2010	icians			
Details Waste Co Waste De	de:	312 PATHOLOGIC/	AL WASTES			
<u>35</u>	4 of 5	NNW/233.9	89.0	GOODFELLOW CLI 665 EARL ARMSTR OTTAWA ON		GEN
SIC Code: SIC Descrip Generator # Approval Yr	<i>t:</i>	812320 Dry Cleaning al ON9846503 2009	nd Laundry Services	s (except Coin-Operated)		
Details Waste Co		241				
44		. <u>.com</u>   EcoLog ERIS L I Environmental Site /		iver Rd Earl Armstro		140829049

		Elevation m	Site	DB	
escription:	HALOGENATED	SOLVENTS			
5 of 5	NNW/233.9	89.0	665 EARL ARMSTRO	NG RD UNIT# 11	GEN
#:	812320 Dry Cleaning and ON9846503 05,06,07,08	Laundry Services	s (except Coin-Operated)		
ode:	241 HALOGENATED	SOLVENTS			
1 of 1	ESE/105.6	97.3	ON		BORE
d: ccuracy: bility Note: n m: n Date:	612008 446511.000 -999.000000		Type: Status: UTM Zone: Northing: Orig. Ground Elev m: DEM Ground Elev m: Primary Name: Concession: Municipality: Static Water Level: Sec. Water Use:	Borehole 18 5012022.000 100.599998 98.599998	
D:	218389801 11.600000		Top Depth m: Stratum Desc:	0 TILL.	
	218389802		Top Depth m: Stratum Desc:	11.600000 BEDROCK,LIMESTONE. ERS. S/ GRAVEL,BOULDERS. LIMESTON 00105. WHITE. 00086 =	
1 of 3	NE/213.5	94.0	lot 22 con 1 ON		WWIS
d83: ater Use: Use: s: pacity: on Method: m): edrock:	1520426 01 OTTAWA-CARLETON 446295 18 Domestic 5 GPM Rotary (Convent.) 93.19 36 FRESH		Lot: Concession Name: Municipality: Northing Nad83: Utm Reliability: Construction Date: Well Depth: Static Water Level: Clear/Cloudy: Final Well Status: Flowing (y/n): Elevation Reliability: Overburden/Bedrock: Casing Material:	022 GLOUCESTER TOWNSHIP 5012901 unknown UTM 11-NOV-85 115 ft 50 ft CLEAR Water Supply N Bedrock FRESH	
	Records	RecordsDistance msescription:HALOGENATED5 of 5NNW/233.9bition:Dry Cleaning and Dry Cleaning and ON9846503 os.06,07,08code:241 ON9846503 os.06,07,08code:241 Dry Cleaning and ON9846503 os.06,07,08code:241 ON9846503 OS,06,07,08code:241 Dry Cleaning and ON9846503 os.06,07,08code:241 Dry Cleaning and OS,06,07,08code:241 Dry Cleaning and OS,06,07,08code:241 Stance OS,06,07,08code:241 Stance Pasciption:1 of 1ESE/105.6D:612008d:446511.000couracy: bility Note: n m:-999.000000D Date: ater Use:218389801 Stance OTTAWA-CARLETONd83:1520426 N OTTAWA-CARLETON d83:1520426 N Stance Stancen:1520426 N OTTAWA-CARLETON Md83:1520426 N Stance Stancen:1520426 N N OTTAWA-CARLETON N OTTAWA-CARLETON N StanceNE/213.5n:1520426 N N OTTAWA-CARLETON N N N:NE/213.5n:1520426 N<	Records     Distance m     m       ascription:     HALOGENATED SOLVENTS       5 of 5     NNW/233.9     89.0       botion:     B12320       botion:     Dry Cleaning and Laundry Services       fr:     ON9846503       o5,06,07,08	Records     Distance m     m       escription:     HALOGENATED SOLVENTS       5 of 5     NNW/233.9     89.0     GOODFELLOW CLEAR 665 EARL ARMSTRO OTTAWA ON K1V 26       ption:     Dry Cleaning and Laundry Services (except Coin-Operated) 000000000000000000000000000000000000	Records     Distance m     m       secription:     HALOGENATED SOLVENTS       5 of 5     NNW233.9     89.0     GOODFELLOW CLEANERS INC 665 EARL ARMSTRONG RD UNIT# 11 OTTAWA ON K1V 2G2       otion:     Dry Cleaning and Laundry Services (except Coin-Operated) F:     01984603 01984603       otion:     241       HALOGENATED SOLVENTS     105.06.07.08

erisinfo.comEcoLog ERIS Ltd.Order #: 2Phase I Environmental Site AssessmentRiver Rd Earl Armstrong Rd Ottawa ON Order #: 20140829049

45

Map Key	Number Records		Direction/ Distance m	Elevation m	Site	DB	
Thickness:					Original Depth:	36 ft	
Material Co +	olour:	CLAY, STO	ONES		Material:	36 ft	
' Thickness:		GREY			Original Depth:	115 ft	
Material Co		LIMESTON	١E		Material:	79 ft	
<u>39</u>	2 of 3		NE/213.5	94.0	lot 22 con 1 ON		wwis
Well ID:		1521467			Lot:	022	
Concession:	•	01			Concession Name:	RF	
County: Easting Nad	00.	011AWA-0 446295	CARLETON		Municipality: Northing Nad83:	GLOUCESTER TOWNSHIP 5012901	
Zone:	03.	18			Utm Reliability:	unknown UTM	
Primary Wat	ter Use:	Domestic			Construction Date:	16-JUN-87	
Sec. Water L	Use:				Well Depth:	50 ft	
Pump Rate:		10 GPM			Static Water Level:	2 ft CLEAR	
Flow Rate: Specific Cap	acity:				Clear/Cloudy: Final Well Status:	Water Supply	
Construction		Air Precus	sion		Flowing (y/n):	N	
Elevation (m	n):	93.19			Elevation Reliability:		
Depth to Bed		23			Overburden/Bedrock:	Bedrock	
Water Type:		FRESH			Casing Material:	FRESH, MINERIAL	
Details Thickness:		BROWN			Original Donthy	6 ft	
		-			Original Depth: Material:	6 ft	
Material Co +	olour.	CLAY, SAN	NDT		Malerial.	611	
Thickness:	:	GREY			Original Depth:	23 ft	
Material Co	olour:	CLAY, SAM	NDY, BOULDERS	6	Material:	17 ft	
+							
Thickness:	:	GREY			Original Depth:	50 ft	
Material Co	olour:	SANDSTO	NE, HARD		Material:	27 ft	
<u>39</u>	3 of 3		NE/213.5	94.0	lot 22 con 1 ON		WWIS
Well ID:		1523059			Lot:	022	
Concession:		01			Concession Name:		
County:		-	CARLETON		Municipality:	GLOUCESTER TOWNSHIP	
Easting Nada Zone:	83:	446295 18			Northing Nad83: Utm Reliability:	5012901 unknown UTM	
Primary Wat	er I Ise	Domestic			Construction Date:	21-NOV-88	
Sec. Water L		Domootio			Well Depth:	250 ft	
Pump Rate:		10 GPM			Static Water Level:	30 ft	
Flow Rate:	•,				Clear/Cloudy:	CLEAR	
Specific Cap			sion		Final Well Status:	Water Supply	
Construction Elevation (m		Air Precuss 93.19	SIULI		Flowing (y/n): Elevation Reliability:	Ν	
Depth to Bec		62			Overburden/Bedrock:	Bedrock	
Water Type:		FRESH			Casing Material:	FRESH, MINERIAL	
Details							
Thickness:		BROWN			Original Depth:	16 ft	
Material Co	olour:	CLAY, PAG	CKED		Material:	16 ft	
+							

erisinfo.comEcoLog ERIS Ltd.Order #: 2Phase I Environmental Site AssessmentRiver Rd Earl Armstrong Rd Ottawa ON

Мар Кеу	Numbe Record			Elevation m	Site		DB	
Thickness	):	GREY			Original Depth:	250 ft		
Material C	Colour:	SANDSTONE			Material:	60 ft		
+								
Thickness	S:	GREY			Original Depth:	190 ft		
Material C	Colour:	LIMESTONE			Material:	128 ft		
+								
Thickness	s:	GREY			Original Depth:	45 ft		
Material C	Colour:	CLAY, STICKY			Material:	29 ft		
+								
Thickness	s:	GREY			Original Depth:	62 ft		
Material C	Colour:	SAND, PACKED			Material:	17 ft		
<u>40</u>	1 of 3	NNW/	55.0	89.0	MACEWEN PETRO 685 RIVER RD GLOUCESTER ON			FST
Instance Nu	umber:	5574757	1					
Cont Name:		5514151	•					
Instance Ty	pe:		I Fuel Tank					
Fuel Type:		Gasoline						
Status Nam Capacity:	e:	Active 50000						
Sapacity. Tank Materi	ial <sup>.</sup>	Steel						
Corrosion P		0.000						
Tank Type:		Double W	/all UST					
Install Year:		2002						
Expired Dat								
Parent Facil Facility Type			Fuel Tank	ION - SELF S	ERVE			
<u>40</u>	2 of 3	NNW/	55.0	89. <i>0</i>	MACEWEN PETRO 685 RIVER RD GLOUCESTER ON			FSI
Instance Nu	umbor <sup>.</sup>	55747570	า					
Cont Name:		00141010	0					
Instance Ty	pe:	FS Liquic	I Fuel Tank					
Fuel Type:		Gasoline						
Status Nam	e:	Active						
Capacity: Tank Materi	ial·	25000 Steel						
Corrosion P		Oleei						
Tank Type:		Double W	/all UST					
Install Year:		2002						
Expired Dat		50.0400						
Parent Facil Facility Type			Fuel Tank	ION - SELF S	ERVE			
<u>40</u>	3 of 3	NNW/	55.0	89. <i>0</i>	MACEWEN PETRO 685 RIVER RD GLOUCESTER ON			FSI
Instance Nu	ımber:	55747572	2					
Cont Name:								
Instance Ty	pe:	FS Liquic	I Fuel Tank					

Map Key	Number Records		Elevation m	Site	DB	
uel Type:		Gasoline				
Status Name	<del>)</del> :	Active				
Capacity:		25000				
ank Materia	al:	Steel				
Corrosion Pr						
ank Type:		Double Wall US	Г			
nstall Year:		2002				
Expired Date	<del>.</del>					
Parent Facili		ES GASOLINE S	STATION - SELF S	SERVE		
acility Type		FS Liquid Fuel T				
<u>41</u>	1 of 1	WNW/131.5	79.1	lot 10 con 1 ON		wwi
Nell ID:		1504664		Lot:	010	
Concession:		01		Concession Name:	RF	
County:		OTTAWA-CARLETON		Municipality:	NEPEAN TOWNSHIP	
Easting Nad	83:	444595.7		Northing Nad83:	5012562	
Zone:		18		Utm Reliability:	margin of error : 100 m - 300 m	
Primary Wat	erlise	Domestic		Construction Date:	20-AUG-64	
Sec. Water U				Well Depth:	175 ft	
Pump Rate:	JSC.	5 GPM		Static Water Level:	7 ft	
Flow Rate:		5 GFINI				
	ooitu:			Clear/Cloudy:		
Specific Cap				Final Well Status:	Water Supply	
Construction		Cable Tool		Flowing (y/n):	Ν	
Elevation (m		78.82		Elevation Reliability:	Deducate	
Depth to Beo Nater Type:		58 FRESH		Overburden/Bedrock: Casing Material:	Bedrock FRESH, MINERIAL	
Details						
Thickness:				Original Depth:	58 ft	
Material Co	olour:	CLAY, BOULDERS		Material:	58 ft	
+ Thickness:	·			Original Depth:	175 ft	
Material Co	olour:	LIMESTONE		Material:	117 ft	
<u>42</u>	1 of 1	WNW/147.3	80.6	lot 10 con 1 OTTAWA ON		wwi
Vell ID:		1536500		Lot:	010	
veil 1D: Concession:		01		Lot: Concession Name:	RF	
County:		OTTAWA-CARLETON		Municipality:		
Easting Nad	02.	444567.2			5012519	
zasung Nau Zone:	03.	18		Northing Nad83: Utm Reliability:	margin of error : 10 - 30 m	
Primary Wat	orlloo	18		Construction Date:	06-FEB-06	
					00-FEB-00	
Sec. Water U	Jse:			Well Depth:		
Pump Rate:				Static Water Level:		
Flow Rate:	a a itu c			Clear/Cloudy:	Abandanad Oth	
Specific Cap				Final Well Status:	Abandoned-Other	
Construction		00.0		Flowing (y/n):		
Elevation (m Depth to Beo Vater Type:	, drock:	80.8		Elevation Reliability: Overburden/Bedrock: Casing Material:	No formation data	
<u>44</u>	1 of 2	ESE/76.5	99.3			BOR
				ON		

· · · · · · · · · · · · · · · · · · ·	Number Records		Direction/ Distance m	Elevation m	Site	DB	
Borehole ID: Use: Drill Method:		611997			Type: Status: UTM Zone:	Borehole 18	
Easting: Location Accur Elev. Reliability		446531.00	0		Northing: Orig. Ground Elev m: DEM Ground Elev m:	5011792.000 97.500000 99.199997	
Total Depth m: Township:	:	24.400000			Primary Name: Concession:		
Lot: Completion Da Primary Water		1947-AUG			Municipality: Static Water Level: Sec. Water Use:		
Details							
Stratum ID:		218389769	9		Top Depth m:	0	
Bottom Dept +	th m:	1.500000			Stratum Desc:	SOIL,CLAY.	
Stratum ID:		218389770	)		Top Depth m:	1.500000	
Bottom Dept +	th m:	5.500000			Stratum Desc:	GRAVEL,CLAY.	
Stratum ID:		218389771	I		Top Depth m:	5.500000	
Bottom Dept +	th m:	6.100000			Stratum Desc:	SAND. GREY.	
Stratum ID:		218389772	2		Top Depth m:	6.100000	
Bottom Dept	th m:	8.500000			Stratum Desc:	SAND. BLACK.	
+ Stratum ID:		218389773	3		Top Depth m:	8.500000	
Bottom Dept	th m:	24.400000			Stratum Desc:	SLATE. GREY. 00080BEDROCK SEISMIC VELOCITY = 19500. BEDROCK. SEISMIC VELOCITY 17000.	
<u>44</u> 2	? of 2		ESE/76.5	99.3	lot 25 con 1 ON		ww
Well ID:		1502359			Lot:	025	
Concession:		01			Concession Name:		
County: Easting Nad83	<b>⊰</b> ∙	446530.8	CARLETON		Municipality: Northing Nad83:	GLOUCESTER TOWNSHIP 5011792	
Zone:		18			Utm Reliability:	unknown UTM	
Primary Water		Domestic			Construction Date:	07-AUG-47	
Sec. Water Us Pump Rate: Flow Rate:	ie.	5 GPM			Well Depth: Static Water Level: Clear/Cloudy:	80 ft 12 ft CLEAR	
Specific Capac	city:				Final Well Status:	Water Supply	
Construction N	/lethod:	Cable Tool			Flowing (y/n):	Ν	
Elevation (m): Depth to Bedro	ock <sup>.</sup>	99.22 28			Elevation Reliability: Overburden/Bedrock:	Bedrock	
Water Type:	0011	SALTY			Casing Material:	FRESH, MINERIAL	
Details							
Thickness:		BLACK			Original Depth:	28 ft	
Material Cold	our:	FINE SAN	D		Material:	8 ft	
+ Thickness:		GREY			Original Depth:	80 ft	

erisinfo.comEcoLog ERIS Ltd.Order #: 2Phase I Environmental Site AssessmentRiver Rd Earl Armstrong Rd Ottawa ON Order #: 20140829049

Мар Кеу	Numbel Record		Elevation m	Site	DB	
+ Thiskness	_			Original Darth	20.4	
Thickness:				Original Depth:	20 ft	
Material C	olour:	MEDIUM SAND		Material:	2 ft	
+ Thieldseen				Original Dorothy	40.4	
Thickness:				Original Depth:	18 ft	
Material C	olour:	GRAVEL, CLAY		Material:	13 ft	
+				Onininal Dam the	<b>F</b> (1)	
Thickness:				Original Depth:	5 ft	
Material C	olour:	TOPSOIL, CLAY		Material:	5 ft	
<u>46</u>	1 of 1	WNW/163.3	82.1	lot 11 con 1 MANOTICK ON		wwi:
Well ID:		7125887		Lot:	011	
Concession: County:		01 OTTAWA-CARLETON		Concession Name: Municipality:	RF NEPEAN TOWNSHIP	
Easting Nad	183:	444578		Northing Nad83:	5012684	
Zone:		18		Utm Reliability:	margin of error : 10 - 30 m	
Primary Wat		Test Hole		Construction Date:	24-JUN-09	
Sec. Water l		Not Used		Well Depth:	7.6 m	
Pump Rate: Flow Rate:				Static Water Level: Clear/Cloudy:	2 m	
Specific Cap	pacity:			Final Well Status:	Test Hole	
Construction	n Method:	Other Method		Flowing (y/n):		
Elevation (m		83.88		Elevation Reliability:		
Depth to Beo Water Type:		FRESH		Overburden/Bedrock: Casing Material:	Not stated	
Details						
Thickness:	:	BROWN		Original Depth:	.75 m	
Material C	olour:	SAND, CLAY		Material:	.75 m	
+ Thickness:		BLUE		Original Depth:	1.5 m	
Material C		SAND, CLAY, LAYERED		Material:	.75 m	
+	01001.	SAND, CLAT, LATERED		wateriai.	.75 m	
Thickness:	:	GREY		Original Depth:	7.6 m	
Material C	olour:	CLAY, SILT		Material:	6.1 m	
<u>47</u>	1 of 3	NNW/49.2	89.7	1092465 ONTARIO LI YOUR INDEP GROCE 671 RIVER RD OTTAWA ON K1V 2G	R	PES
Licence No.: Licence Type		23-01-14742-0 LIMITED				
<u>47</u>	2 of 3	NNW/49.2	89.7	1092465 ONTARIO LI YOUR INDEP GROCE 671 RIVER RD	R	PES
				OTTAWA (	DN K1V2G2	
Licence No.: Licence Type		Vendor				
50	originte		d		Order #: 201408200	40
50	erisinto	.com EcoLog ERIS Lt	α.		Order #: 201408290	149

	Number Records		Elevation m	Site	DB	
<u>47</u>	3 of 3	NNW/49.2	89.7	671 River Road, Glou Ottawa ON	cester	SPL
Ref No.: Incident Dt	4-	6743-7BATZY				
MOE Repo		1/28/2008				
Contamina	ant Name:	REFRIGERANT	GAS, N.O.S.			
	ant Quantity:	136 kg Manaiana Indona	ndant Crassry 126			
Incident Su Incident Ca Incident Re	ause:	Pipe Or Hose Lea	endent Grocer: 136 ak	KG K507 10 ATM		
Nature of I Receiving	mpact:	Air Pollution				
	ental Impact:	Not Anticipated				
<u>49</u>	1 of 1	W/194.7	80.4	PRIVATE RESIDENCI 18 LODGE ROAD FUI NEPEAN CITY ON K2	RNACE OIL TANK	SPL
Ref No.:		96170				
Incident Dt	t:	2/2/1994				
MOE Repo		2/8/1994				
Contamina						
Incident Su	ant Quantity:	PRIVATE RESID	ENCE-600-700LIT		ROUND FROM U/G TANK.	
Incident Ca		UNDERGROUNI				
	eason:	CORROSION				
Incident Re Nature of I		Soil contaminatio	n			
Incident Re Nature of In Receiving	Medium:	Soil contaminatio LAND	n			
Incident Re Nature of In Receiving		Soil contaminatio	n			
Incident Re Nature of In Receiving	Medium:	Soil contaminatio LAND	on 80.0	lot 10 con 1 OTTAWA ON		wwis
Incident Re Nature of I Receiving Environme	Medium: ental Impact:	Soil contaminatio LAND POSSIBLE <i>W/202.2</i>			010	wwis
Incident Re Nature of I Receiving I Environme <u>51</u> Well ID:	Medium: ental Impact: <b>1 of 1</b>	Soil contaminatio LAND POSSIBLE		OTTAWA ON	010 RF	wwis
Incident Re Nature of I Receiving I Environme <u>51</u> Well ID: Concession County:	Medium: ental Impact: <b>1 of 1</b> n:	Soil contaminatio LAND POSSIBLE <i>W/202.2</i> 7163245 01 OTTAWA-CARLETON		<b>OTTAWA ON</b> Lot: Concession Name: Municipality:	RF NEPEAN TOWNSHIP	wwis
Incident Re Nature of I Receiving I Environme <u>51</u> Well ID: Concession County: Easting Na	Medium: ental Impact: <b>1 of 1</b> n:	Soil contaminatio LAND POSSIBLE <i>W/202.2</i> 7163245 01 OTTAWA-CARLETON 444473		<b>OTTAWA ON</b> Lot: Concession Name: Municipality: Northing Nad83:	RF NEPEAN TOWNSHIP 5012277	wwis
Incident Re Nature of I Receiving I Environme <u>51</u> Well ID: Concession County: Easting Na Zone:	Medium: ental Impact: <b>1 of 1</b> n: ad83:	Soil contaminatio LAND POSSIBLE <i>W/202.2</i> 7163245 01 OTTAWA-CARLETON 444473 18		<b>OTTAWA ON</b> Lot: Concession Name: Municipality: Northing Nad83: Utm Reliability:	RF NEPEAN TOWNSHIP 5012277 margin of error : 10 - 30 m	wwis
Incident Re Nature of In Receiving I Environme <u>51</u> Well ID: Concession County: Easting Na Zone: Primary Wa	Medium: ental Impact: <b>1 of 1</b> n: ad83: 'ater Use:	Soil contaminatio LAND POSSIBLE <i>W/202.2</i> 7163245 01 OTTAWA-CARLETON 444473		OTTAWA ON Lot: Concession Name: Municipality: Northing Nad83: Utm Reliability: Construction Date:	RF NEPEAN TOWNSHIP 5012277 margin of error : 10 - 30 m 01-MAR-11	wwis
Incident Re Nature of In Receiving I Environme <u>51</u> Well ID: Concession County: Easting Na Zone: Primary Wa Sec. Water	Medium: ental Impact: <b>1 of 1</b> n: ad83: 'ater Use: r Use:	Soil contaminatio LAND POSSIBLE <i>W/202.2</i> 7163245 01 OTTAWA-CARLETON 444473 18 Domestic		<b>OTTAWA ON</b> Lot: Concession Name: Municipality: Northing Nad83: Utm Reliability:	RF NEPEAN TOWNSHIP 5012277 margin of error : 10 - 30 m	wwis
Incident Re Nature of I Receiving I Environme <u>51</u> Well ID: Concession County: Easting Na Zone: Primary Wa Sec. Water Pump Rate	Medium: ental Impact: <b>1 of 1</b> n: ad83: 'ater Use: r Use: e:	Soil contaminatio LAND POSSIBLE <i>W/202.2</i> 7163245 01 OTTAWA-CARLETON 444473 18		OTTAWA ON Lot: Concession Name: Municipality: Northing Nad83: Utm Reliability: Construction Date: Well Depth:	RF NEPEAN TOWNSHIP 5012277 margin of error : 10 - 30 m 01-MAR-11 500 ft	wwis
Incident Re Nature of In Receiving I Environme <u>51</u> Well ID: Concession County: Easting Na Zone: Primary Wa Sec. Water Pump Rate Flow Rate: Specific Ca	Medium: ental Impact: <b>1 of 1</b> n: ad83: ad83: r Use: r Use: e: apacity:	Soil contaminatio LAND POSSIBLE <i>W/202.2</i> 7163245 01 OTTAWA-CARLETON 444473 18 Domestic 15 GPM		OTTAWA ON Lot: Concession Name: Municipality: Northing Nad83: Utm Reliability: Construction Date: Well Depth: Static Water Level: Clear/Cloudy: Final Well Status:	RF NEPEAN TOWNSHIP 5012277 margin of error : 10 - 30 m 01-MAR-11 500 ft	wwis
Incident Re Nature of In Receiving I Environme <u>51</u> Well ID: Concession County: Easting Na Zone: Primary Wa Sec. Water Pump Rate Flow Rate: Specific Ca Constructio	Medium: ental Impact: <b>1 of 1</b> n: ad83: ad83: r Use: r Use: e: e: apacity: on Method:	Soil contaminatio LAND POSSIBLE <i>W/202.2</i> 7163245 01 OTTAWA-CARLETON 444473 18 Domestic		OTTAWA ON Lot: Concession Name: Municipality: Northing Nad83: Utm Reliability: Construction Date: Well Depth: Static Water Level: Clear/Cloudy: Final Well Status: Flowing (y/n):	RF NEPEAN TOWNSHIP 5012277 margin of error : 10 - 30 m 01-MAR-11 500 ft 7.58 ft	wwis
Incident Re Nature of In Receiving I Environme <u>51</u> Well ID: Concession County: Easting Na Zone: Primary Wa Sec. Water Pump Rate Flow Rate: Specific Ca Constructio Elevation (	Medium: ental Impact: <b>1 of 1</b> n: ad83: 'ater Use: r Use: e: apacity: on Method: 'm):	Soil contaminatio LAND POSSIBLE <i>W/202.2</i> 7163245 01 OTTAWA-CARLETON 444473 18 Domestic 15 GPM		OTTAWA ON Lot: Concession Name: Municipality: Northing Nad83: Utm Reliability: Construction Date: Well Depth: Static Water Level: Clear/Cloudy: Final Well Status: Flowing (y/n): Elevation Reliability:	RF NEPEAN TOWNSHIP 5012277 margin of error : 10 - 30 m 01-MAR-11 500 ft 7.58 ft	wwis
Incident Re Nature of In Receiving I Environme <u>51</u> Well ID: Concession County: Easting Na Zone: Primary Wa Sec. Water Pump Rate Flow Rate: Specific Ca Constructio	Medium: ental Impact: <b>1 of 1</b> n: ad83: ad83: r Use: r Use: e: apacity: on Method: (m): eedrock:	Soil contaminatio LAND POSSIBLE <i>W/202.2</i> 7163245 01 OTTAWA-CARLETON 444473 18 Domestic 15 GPM		OTTAWA ON Lot: Concession Name: Municipality: Northing Nad83: Utm Reliability: Construction Date: Well Depth: Static Water Level: Clear/Cloudy: Final Well Status: Flowing (y/n):	RF NEPEAN TOWNSHIP 5012277 margin of error : 10 - 30 m 01-MAR-11 500 ft 7.58 ft	wwis
Incident Re Nature of In Receiving I Environme <u>51</u> Well ID: Concession County: Easting Na Zone: Primary Wa Sec. Water Pump Rate: Flow Rate: Specific Ca Constructio Elevation ( Depth to B	Medium: ental Impact: <b>1 of 1</b> n: ad83: ad83: atter Use: r Use: e: apacity: on Method: (m): eedrock: e:	Soil contaminatio LAND POSSIBLE <i>W/202.2</i> 7163245 01 OTTAWA-CARLETON 444473 18 Domestic 15 GPM Air Precussion		OTTAWA ON Lot: Concession Name: Municipality: Northing Nad83: Utm Reliability: Construction Date: Well Depth: Static Water Level: Clear/Cloudy: Final Well Status: Flowing (y/n): Elevation Reliability: Overburden/Bedrock:	RF NEPEAN TOWNSHIP 5012277 margin of error : 10 - 30 m 01-MAR-11 500 ft 7.58 ft Water Supply	wwis
Incident Re Nature of In Receiving I Environme <u>51</u> Well ID: Concession County: Easting Na Zone: Primary Wa Sec. Water Pump Rate: Specific Ca Construction Elevation ( Depth to B Water Type	Medium: Antal Impact: <b>1 of 1</b> n: ad83: fater Use: r Use: apacity: on Method: (m): Bedrock: e: 	Soil contaminatio LAND POSSIBLE <i>W/202.2</i> 7163245 01 OTTAWA-CARLETON 444473 18 Domestic 15 GPM Air Precussion		OTTAWA ON Lot: Concession Name: Municipality: Northing Nad83: Utm Reliability: Construction Date: Well Depth: Static Water Level: Clear/Cloudy: Final Well Status: Flowing (y/n): Elevation Reliability: Overburden/Bedrock: Casing Material:	RF NEPEAN TOWNSHIP 5012277 margin of error : 10 - 30 m 01-MAR-11 500 ft 7.58 ft Water Supply	wwis
Incident Re Nature of II Receiving I Environme <u>51</u> Well ID: Concession County: Easting Na Zone: Primary Wa Sec. Water Pump Rate: Specific Ca Construction Elevation ( Depth to B Water Type Details	Medium: Antal Impact: <b>1 of 1</b> <b>1 of 1</b> n: ad83: ater Use: r Use: apacity: on Method: (m): Pedrock: e: as:	Soil contaminatio LAND POSSIBLE <i>W/202.2</i> 7163245 01 OTTAWA-CARLETON 444473 18 Domestic 15 GPM Air Precussion Untested		OTTAWA ON Lot: Concession Name: Municipality: Northing Nad83: Utm Reliability: Construction Date: Well Depth: Static Water Level: Clear/Cloudy: Final Well Status: Flowing (y/n): Elevation Reliability: Overburden/Bedrock:	RF NEPEAN TOWNSHIP 5012277 margin of error : 10 - 30 m 01-MAR-11 500 ft 7.58 ft Water Supply FRESH, MINERIAL	wwis
Incident Re Nature of In Receiving I Environme <u>51</u> Well ID: Concession County: Easting Na Zone: Primary Wa Sec. Water Pump Rate Flow Rate: Specific Ca Elevation ( Depth to B Water Type Details - Thicknes	Medium: Antal Impact: <b>1 of 1</b> <b>1 of 1</b> n: ad83: ater Use: r Use: apacity: on Method: (m): Pedrock: e: as:	Soil contaminatio LAND POSSIBLE <i>W/202.2</i> 7163245 01 OTTAWA-CARLETON 444473 18 Domestic 15 GPM Air Precussion Untested GREY		OTTAWA ON Lot: Concession Name: Municipality: Northing Nad83: Utm Reliability: Construction Date: Well Depth: Static Water Level: Clear/Cloudy: Final Well Status: Flowing (y/n): Elevation Reliability: Overburden/Bedrock: Casing Material: Original Depth:	RF NEPEAN TOWNSHIP 5012277 margin of error : 10 - 30 m 01-MAR-11 500 ft 7.58 ft Water Supply FRESH, MINERIAL 35 ft	wwis
Incident Re Nature of In Receiving I Environme <u>51</u> Well ID: Concession County: Easting Na Zone: Primary Wa Sec. Water Pump Rate: Specific Ca Construction Elevation ( Depth to B Water Type Details Thickness Material	Medium: ental Impact: <b>1 of 1</b> n: ad83: ad83: ad83: fater Use: r Use: apacity: on Method: (m): bedrock: e:  SS: Colour:	Soil contaminatio LAND POSSIBLE <i>W/202.2</i> 7163245 01 OTTAWA-CARLETON 444473 18 Domestic 15 GPM Air Precussion Untested GREY		OTTAWA ON Lot: Concession Name: Municipality: Northing Nad83: Utm Reliability: Construction Date: Well Depth: Static Water Level: Clear/Cloudy: Final Well Status: Flowing (y/n): Elevation Reliability: Overburden/Bedrock: Casing Material: Original Depth:	RF NEPEAN TOWNSHIP 5012277 margin of error : 10 - 30 m 01-MAR-11 500 ft 7.58 ft Water Supply FRESH, MINERIAL 35 ft	wwis

erisinfo.com | EcoLog ERIS Ltd. Order #: 2 Phase I Environmental Site Assessment River Rd Earl Armstrong Rd Ottawa ON

	Number Record:		<i>Direction/</i> <i>Distance m</i>	Elevation m	Site	DB	
+ Thiskness					Original Darith	400.4	
Thickness Material C		GREY			Original Depth:	188 ft	
Haterial C	olour:	LIMESTON	10		Material:	122 ft	
Thickness	:	GREY			Original Depth:	328 ft	
Material C +	olour:	SANDSTO	NE		Material:	140 ft	
Thickness	:	GREEN			Original Depth:	500 ft	
Material C	olour:	GRANITE			Material:	172 ft	
<u>52</u>	1 of 1		WNW/130.5	79.8	lot 11 con 1 OTTAWA ON		wwis
Well ID:		1536515			Lot:	011	
Concession.	:	01			Concession Name:	RF	
County: Easting Nao	183.	011AWA-0 444609.9	CARLETON		Municipality: Northing Nad83:	5012763	
Zone: Primary Wat Sec. Water (	ter Use: Use:	18			Utm Reliability: Construction Date: Well Depth:	margin of error : 10 - 30 m 06-FEB-06	
Pump Rate: Flow Rate: Specific Cap	oacity:				Static Water Level: Clear/Cloudy: Final Well Status:	Abandoned-Other	
Constructior Elevation (m Depth to Be Water Type:	n): drock:	81.24			Flowing (y/n): Elevation Reliability: Overburden/Bedrock: Casing Material:	No formation data	
<u>53</u>	1 of 1		NNW/42.7	90.0	ON		BORE
		807627			Туре:	Borehole	
Borehole ID	-		cal/Geological Ir	vestigation	Status:	201011010	
		Geotechnic			UTM Zone:	18	
Jse: Drill Method	:	Other Meth					
Jse: Drill Method Easting:					Northing:	5013243.522	
Jse: Drill Method Easting: .ocation Ace	curacy:	Other Meth			Northing: Orig. Ground Elev m:	5013243.522 100.599998	
Jse: Drill Method Easting: Location Act Elev. Reliab	curacy: ility Note:	Other Meth			Northing:	5013243.522	
Borehole ID. Use: Drill Method Easting: Location Act Elev. Reliab Total Depth Township:	curacy: ility Note:	Other Meth 445112.55			Northing: Orig. Ground Elev m: DEM Ground Elev m: Primary Name: Concession:	5013243.522 100.599998 89.800003	
Jse: Drill Method Easting: Location Act Elev. Reliab Total Depth Township: Lot:	curacy: ility Note: m:	Other Meth 445112.55 4.600000	6		Northing: Orig. Ground Elev m: DEM Ground Elev m: Primary Name: Concession: Municipality:	5013243.522 100.599998 89.800003	
Jse: Drill Method Easting: Location Act Elev. Reliab Total Depth Township: Lot: Completion	curacy: ility Note: m: Date:	Other Meth 445112.55	6		Northing: Orig. Ground Elev m: DEM Ground Elev m: Primary Name: Concession:	5013243.522 100.599998 89.800003	
Use: Drill Method Easting: Location Acc Elev. Reliab Total Depth Township: Lot: Completion Primary Wat	curacy: ility Note: m: Date: ter Use: -	Other Meth 445112.55 4.600000 1999-NOV	-5		Northing: Orig. Ground Elev m: DEM Ground Elev m: Primary Name: Concession: Municipality: Static Water Level: Sec. Water Use:	5013243.522 100.599998 89.800003 TP 99-102	
Use: Drill Method Easting: Location Acc Elev. Reliab Total Depth Township: Lot: Completion Primary Wat Details Stratum IE	curacy: ility Note: m: Date: ter Use: - D:	Other Meth 445112.55 4.600000 1999-NOV 218593576	-5		Northing: Orig. Ground Elev m: DEM Ground Elev m: Primary Name: Concession: Municipality: Static Water Level: Sec. Water Use: Top Depth m:	5013243.522 100.599998 89.800003 TP 99-102	
Use: Drill Method Easting: Location Act Elev. Reliab Total Depth Township: Lot: Completion Primary Wat Primary Wat Stratum IE Bottom Det +	curacy: ility Note: m: Date: ter Use: - - D: apth m:	Other Meth 445112.55 4.600000 1999-NOV	-5		Northing: Orig. Ground Elev m: DEM Ground Elev m: Primary Name: Concession: Municipality: Static Water Level: Sec. Water Use: Top Depth m: Stratum Desc:	5013243.522 100.599998 89.800003 TP 99-102 0 Topsoil	
Jse: Drill Method Easting: Location Act Elev. Reliab Total Depth Township: Lot: Completion Primary Wat Details Stratum IE Bottom De	curacy: ility Note: m: Date: ter Use: - - D: apth m:	Other Meth 445112.55 4.600000 1999-NOV 218593576	6 -5 5		Northing: Orig. Ground Elev m: DEM Ground Elev m: Primary Name: Concession: Municipality: Static Water Level: Sec. Water Use: Top Depth m:	5013243.522 100.599998 89.800003 TP 99-102	
Jse: Drill Method Easting: Location Acc Elev. Reliab Total Depth Township: Lot: Completion Primary Wat Details Stratum IE Bottom Det + Stratum IE Bottom Det	curacy: ility Note: m: Date: ter Use: - D: epth m:	Other Meth 445112.55 4.600000 1999-NOV 218593576 0.300000	6 -5 5		Northing: Orig. Ground Elev m: DEM Ground Elev m: Primary Name: Concession: Municipality: Static Water Level: Sec. Water Use: Top Depth m: Stratum Desc:	5013243.522 100.599998 89.800003 TP 99-102 0 Topsoil	
Jse: Drill Method Easting: Jocation Acc Elev. Reliab Fotal Depth Fownship: Lot: Completion Primary Wat Details Stratum IE Bottom De + Stratum IE	curacy: ility Note: m: Date: ter Use: - D: opth m: D: opth m:	Other Meth 445112.55 4.600000 1999-NOV 218593576 0.300000 218593577 0.600000	6 -5 5		Northing: Orig. Ground Elev m: DEM Ground Elev m: Primary Name: Concession: Municipality: Static Water Level: Sec. Water Use: Top Depth m: Stratum Desc: Top Depth m: Stratum Desc:	5013243.522 100.599998 89.800003 TP 99-102 0 Topsoil 0.300000	
Jse: Drill Method Easting: Location Acc Elev. Reliab Total Depth Township: Lot: Completion Primary Wat Stratum IE Bottom De + Stratum IE Bottom De +	curacy: ility Note: m: Date: ter Use: - D: opth m: D: opth m:	Other Meth 445112.55 4.600000 1999-NOV 218593576 0.300000 218593577	6 -5 5		Northing: Orig. Ground Elev m: DEM Ground Elev m: Primary Name: Concession: Municipality: Static Water Level: Sec. Water Use: Top Depth m: Stratum Desc: Top Depth m:	5013243.522 100.599998 89.800003 TP 99-102 0 Topsoil 0.300000 Light Brown Sand Trace: Si	

erisinfo.com EcoLog ERIS Ltd. Order #: 2 Phase I Environmental Site Assessment River Rd Earl Armstrong Rd Ottawa ON

Map Key	Numbe Record		Direction/ Distance m	Elevation m	Site	DB
Bottom De	epth m:	4.600000			Stratum Desc:	Grey-Brown Very Stiff Silty Clay
<u>55</u>	1 of 1		WNW/238.5	85.9	ON	BORE
Borehole ID:	;	612028			Type:	Borehole
Use:					Status:	
Drill Method.		444474 000			UTM Zone:	18
Easting: Location Acc		444471.000			Northing: Orig. Ground Elev m:	5012512.000 85.300003
Elev. Reliabl					DEM Ground Elev m:	85.900002
Total Depth		-999.00000	0		Primary Name:	00.00002
Township:			•		Concession:	
Lot:					Municipality:	
Completion					Static Water Level:	6.700000
Primary Wat	ter Use:				Sec. Water Use:	
Details	-					
Stratum ID	):	218389855			Top Depth m:	14.300000
Bottom De	epth m:	20.400000			Stratum Desc:	CLAY,GRAVEL. WATER STABLE AT 258.0 FEET.
+ Stratum ID	):	218389856			Top Depth m:	20.400000
Bottom De		31.700001			Stratum Desc:	CLAY,BOULDERS.
+						
Stratum ID		218389857			Top Depth m:	31.700001
Bottom De	pth m:				Stratum Desc:	BEDROCK,LIMESTONE.
						0223BEDROCK. SEISMIC VELOCITY = 17000. 200135076 BROWN,GREY,STI
+ Stratum ID	).	218389852			Top Depth m:	0
Bottom De		0.600000			Stratum Desc:	CLAY.
+	pur m.	0.000000			Stratum Desc.	CLAT.
Stratum ID	) <u>;</u>	218389853			Top Depth m:	0.600000
Bottom De	pth m:	0.900000			Stratum Desc:	BOULDERS.
+						
Stratum ID		218389854			Top Depth m:	0.900000
Bottom De	pth m:	14.300000			Stratum Desc:	CLAY.
<u>56</u>	1 of 1		W/248.6	82.5	lot 10 con 1 ON	WWIS
Well ID:		1504662			Lot:	010
Concession:		01			Concession Name:	RF
County:		OTTAWA-C	ARLETON		Municipality:	NEPEAN TOWNSHIP
Easting Nad	83:	444430.7			Northing Nad83:	5012252
Zone:		18			Utm Reliability:	margin of error : 100 m - 300 m
Primary Wat		Domestic			Construction Date:	28-MAY-58
Sec. Water l	Use:	6 CDM			Well Depth: Static Water Loval:	190 ft
Pump Rate:		6 GPM			Static Water Level: Clear/Cloudy:	8 ft CLEAR
Flow Rate: Specific Cap	acity:				Final Well Status:	Water Supply
Construction		Diamond			Flowing (y/n):	N
Elevation (m		83.4			Elevation Reliability:	
Depth to Be		61			Overburden/Bedrock:	Bedrock
53	originfo		.og ERIS Lto	1		Order #: 20140829049

Map Key	Number Record		<i>Direction/</i> Distance m	Elevation m	Site	DB	
Water Type:		FRESH			Casing Material:	FRESH, MINERIAL	
Details							
Thickness:					Original Depth:	190 ft	
Material Co	lour:	SANDSTC	NE		Material:	129 ft	
+							
Thickness:					Original Depth:	40 ft	
Material Co	lour:	CLAY			Material:	40 ft	
+							
Thickness:					Original Depth:	61 ft	
Material Co	lour:	BOULDER	S, GRAVEL		Material:	21 ft	
<u>57</u>	1 of 1		NNW/164.6	88.0	lot 20 ON		wwis
Well ID:		1517382			Lot:	020	
Concession:		1011002			Concession Name:	BF	
County:			CARLETON		Municipality:	GLOUCESTER TOWNSHIP	
Easting Nad&	3:	445229.8			Northing Nad83:	5013321	
Zone: Drimon Wote	r Lloo:	18 Livestock			Utm Reliability: Construction Date:	margin of error : 30 m - 100 m	
Primary Wate Sec. Water U		Livestock			Well Depth:	10-SEP-80 74 ft	
Pump Rate:	50.	50 GPM			Static Water Level:	20 ft	
Flow Rate:					Clear/Cloudy:	CLOUDY	
Specific Capa					Final Well Status:	Water Supply	
Construction Elevation (m)		Air Precus 88.23	sion		Flowing (y/n): Elevation Reliability:	Ν	
Depth to Bed		64			Overburden/Bedrock:	Bedrock	
Water Type:		FRESH			Casing Material:	FRESH	
Details							
Thickness:		WHITE			Original Depth:	74 ft	
Material Co +	lour:	SANDSTC	NE		Material:	10 ft	
Thickness:		GREY			Original Depth:	64 ft	
Material Co	lour:	HARDPAN	I, BOULDERS		Material:	14 ft	
+							
Thickness:		BLUE			Original Depth:	50 ft	
Material Co	lour:	CLAY			Material:	40 ft	
+							
Thickness:		GREY			Original Depth:	10 ft	
Material Co	lour:	CLAY			Material:	10 ft	
<u>58</u>	1 of 1		W/245.1	85.8	lot 10 con 1 ON		wwis
Well ID:		1504663			Lot:	010	
Concession:		01			Concession Name:		
County: Easting Nada	2.	OTTAWA- 444430.7	CARLETON		Municipality: Northing Nad83:	NEPEAN TOWNSHIP 5012352	
Easting Nad8 Zone:	J.	444430.7 18			Utm Reliability:	margin of error : 100 m - 300 m	
Primary Wate	er Use:	Public			Construction Date:	31-AUG-58	
Sec. Water U					Well Depth:	298 ft	
Pump Rate:		68 GPM			Static Water Level:	8 ft	
Flow Rate:					Clear/Cloudy:	CLEAR	

erisinfo.com EcoLog ERIS Ltd. Order #: 2 Phase I Environmental Site Assessment River Rd Earl Armstrong Rd Ottawa ON

Map Key	Numbei Record		Direction/ Distance m	Elevation m	Site	DB	
Specific Cap Construction Elevation (m Depth to Beo Water Type:	Method: ): drock:	Cable Tool 85.44 104 FRESH			Final Well Status: Flowing (y/n): Elevation Reliability: Overburden/Bedrock: Casing Material:	Water Supply N Bedrock FRESH, MINERIAL	
Details							
Thickness:	·	GREY			Original Depth:	2 ft	
Material C	olour:	CLAY			Material:	2 ft	
+ Thicknoop					Original Dopth:	2.4	
Thickness: Material C		BOULDER	S		Original Depth: Material:	3 ft 1 ft	
+	oloui.	DOOLDER	0		material.		
Thickness.	ŗ	GREY			Original Depth:	47 ft	
Material C	olour:	CLAY			Material:	44 ft	
+							
Thickness:					Original Depth:	104 ft	
Material C	olour:	CLAY, BOI	JLDERS		Material:	57 ft	
+ Thickness:		GREY			Original Depth:	196 ft	
Material C		LIMESTON	١E		Material:	92 ft	
+							
Thickness:					Original Depth:	298 ft	
Material C	olour:	SANDSTO	NE		Material:	102 ft	
<u>59</u>	1 of 1		WNW/162.9	82.6	lot 11 con 1 OTTAWA ON		WWIS
Well ID: Concession: County: Easting Nad Zone: Primary Wat Sec. Water U Pump Rate:	83: er Use:	1536516 01 OTTAWA-( 444565.9 18	CARLETON		Lot: Concession Name: Municipality: Northing Nad83: Utm Reliability: Construction Date: Well Depth: Static Water Level:	011 RF 5012781 margin of error : 10 - 30 m 06-FEB-06	
Flow Rate: Specific Cap Construction Elevation (m Depth to Bed	Method:	83.84			Clear/Cloudy: Final Well Status: Flowing (y/n): Elevation Reliability: Overburden/Bedrock:	Abandoned-Other	
Water Type:					Casing Material:		
<u>60</u>	1 of 1		NNW/80.6	89.7	ON		BORE
Borehole ID: Use: Drill Method: Easting: Location Acc Elev. Reliabi Total Depth Township: Lot:	curacy: ility Note:	807630 Geotechnic Other Meth 445075.174 4.200000		nvestigation	Type: Status: UTM Zone: Northing: Orig. Ground Elev m: DEM Ground Elev m: Primary Name: Concession: Municipality:	Borehole 18 5013293.210 100.099998 88.599998 TP 99-104	

	Record	S	Distance m	т		
Completion D Primary Wate		1999-NOV-	5		Static Water Level: Sec. Water Use:	
Details						
Stratum ID:	:	218593592			Top Depth m:	0
Bottom Dep	pth m:	0.200000			Stratum Desc:	Topsoil
+ Stratum ID:		218593593			Top Depth m:	0.200000
Bottom Dep	pth m:	0.800000			Stratum Desc:	Light Brown Silt - Sand
+ Stratum ID:		218593594			Top Depth m:	0.800000
Bottom Dep		1.500000			Stratum Desc:	Grey Silt - Sand
+ ,						,
Stratum ID:	:	218593595			Top Depth m:	1.500000
Bottom Dep	pth m:	4.200000			Stratum Desc:	Grey-Brown Very Stiff Silty Clay
<u>61</u>	1 of 2		NNW/93.2	88.9		BORI
					ON	
Borehole ID:		612067			Туре:	Borehole
Use:					Status:	10
Drill Method: Easting:		445091.000	)		UTM Zone: Northing:	18 5013302.000
Location Acc			-		Orig. Ground Elev m:	88.400002
Elev. Reliabili		23.799999			DEM Ground Elev m: Primary Name:	88.500000
Total Depth n Township:	11.	23.7999999			Concession:	
Lot:	_				Municipality:	
Completion D Primary Wate		1955-JUL			Static Water Level: Sec. Water Use:	
Details						
Stratum ID:		218389971			Top Depth m:	0
Bottom Dep +	pth m:	20.100000			Stratum Desc:	CLAY. WHITE.
Stratum ID:	:	218389972			Top Depth m:	20.100000
Bottom Dep	pth m:	21.299999			Stratum Desc:	GRAVEL,SAND.
+ Stratum ID:	:	218389973			Top Depth m:	21.299999
Bottom Dep	pth m:	23.799999			Stratum Desc:	LIMESTONE. GREY.
						0007800086OCITY = 5300. BEDROCK. SEISMIC VELOCITY = 17000. BEDROCK.
<u>61</u>	2 of 2		NNW/93.2	88.9	lot 20 ON	WWI.
Well ID:		1500318			Lot:	020
Concession:					Concession Name:	
County: Easting Nad8	93:	OTTAWA-C 445090.8	AKLEIUN		Municipality: Northing Nad83:	GLOUCESTER TOWNSHIP 5013302
Zone:		18			Utm Reliability:	margin of error : 100 m - 300 m
Primary Wate Sec. Water U		Domestic			Construction Date:	12-JUL-55
Sec. water U Pump Rate:	13E.	3 GPM			Well Depth: Static Water Level:	78 ft 25 ft
56	erisinfo	com Ecol	_og ERIS Lto	4		Order #: 20140829049

Map Key	Number Records		irection/ istance m	Elevation m	Site	DB	
Flow Rate:					Clear/Cloudy:	CLEAR	
Specific Cap	acity:				Final Well Status:	Water Supply	
Construction		Cable Tool			Flowing (y/n):	Ν	
Elevation (m		88.54			Elevation Reliability:	Dedreek	
Depth to Bec Water Type:		70 FRESH			Overburden/Bedrock: Casing Material:	Bedrock FRESH, MINERIAL	
Details							
Thickness:		RED			Original Depth:	66 ft	
Material Co	olour:	CLAY			Material:	66 ft	
+							
Thickness:					Original Depth:	70 ft	
Material Co	olour:	GRAVEL, ME	DIUM SAND		Material:	4 ft	
+		- ,					
Thickness:		GREY			Original Depth:	78 ft	
Material Co		LIMESTONE			Material:	8 ft	
	51001.				material.		
<u>62</u>	1 of 1	N	NW/32.4	87.3	<b>0</b> 1/		BORE
					ON		
Borehole ID:		807631			Туре:	Borehole	
Use:		Geotechnical/	Geological In	vestigation	Status:		
Drill Method:		Other Method			UTM Zone:	18	
Easting: Location Acc		445004.987			Northing: Orig. Ground Elev m:	5013262.520 99.800003	
Elev. Reliabi					DEM Ground Elev m:	86.599998	
Total Depth i		4.300000			Primary Name:	TP 99-105	
Township:					Concession:		
Lot:					Municipality:		
Completion L Primary Wate		1999-NOV-5			Static Water Level: Sec. Water Use:		
Details							
Stratum ID	:	218593596			Top Depth m:	0	
Bottom De	oth m:	0.200000			Stratum Desc:	Topsoil	
+							
Stratum ID	:	218593597			Top Depth m:	0.200000	
Bottom De	oth m:	0.600000			Stratum Desc:	Light Brown Silt - Sand	
+	pur m.	0.000000			Chatam 2000.		
Stratum ID	2	218593598			Top Depth m:	0.600000	
Bottom De	pth m:	1.200000			Stratum Desc:	Grey Silt - Sand	
+						,	
Stratum ID		218593599			Top Depth m:	1.200000	
Bottom De		4.300000			Stratum Desc:	Grey-Brown Very Stiff Silty Clay	
<u>63</u>	1 of 2	E	SE/208.0	100.0	lot 25 con 1		wwis
					ON		
Well ID:		1522584			Lot:	025	
Concession:		01			Concession Name:		
County:	00.	OTTAWA-CA	KLEION		Municipality:	GLOUCESTER TOWNSHIP	
Easting Nad& Zone:	03.	446663 18			Northing Nad83: Utm Reliability:	5011765 unknown UTM	
Zone. Primary Wate	er Use <sup>.</sup>	Domestic			Construction Date:	19-JUL-88	
	Jse:	_ 00000			Well Depth:	70 ft	

Phase I Environmental Site Assessment River Rd Earl Armstrong Rd Ottawa ON

	Number of         Direction/         Elevation         Site           Records         Distance m         m         Static Water Level	Is Distance m		DB		
Pump Rate: Flow Rate: Specific Capacity: Construction Method Elevation (m): Depth to Bedrock: Water Type:	30 GPM 2 Air Precus 102.35 60 FRESH	ssion		Static Water Level: Clear/Cloudy: Final Well Status: Flowing (y/n): Elevation Reliability: Overburden/Bedrock: Casing Material:	10 ft CLEAR Water Supply N Mixed in a Layer FRESH, MINERIAL	
Details						
Thickness: Material Colour:	BROWN CLAY, PA			Original Depth: Material:	15 ft 15 ft	
+	ULAT, FA	ACRED		Maleriai.	15 11	
Thickness:	GREY			Original Depth:	60 ft	
Material Colour: +	SAND, G	RAVEL, BOULDE	RS	Material:	45 ft	
Thickness:	GREY			Original Depth:	70 ft	
Material Colour:	GRAVEL,	, FRACTURED, R	OCK	Material:	10 ft	
<u>63</u> 2 of 2		ESE/208.0	100.0	lot 25 con 1 ON		WWIS
Well ID: Concession: County: Easting Nad83: Zone: Primary Water Use: Sec. Water Use: Flow Rate: Flow Rate: Specific Capacity: Construction Method Elevation (m): Depth to Bedrock: Water Type: Details Thickness: Material Colour:	446663 18 Domestic 3 GPM	ssion		Lot: Concession Name: Municipality: Northing Nad83: Utm Reliability: Construction Date: Well Depth: Static Water Level: Clear/Cloudy: Final Well Status: Flowing (y/n): Elevation Reliability: Overburden/Bedrock: Casing Material: Original Depth: Material:	025 GLOUCESTER TOWNSHIP 5011765 unknown UTM 18-AUG-88 175 ft 15 ft CLEAR Water Supply N Bedrock FRESH, MINERIAL 54 ft 9 ft	
+ Thickness:	GREY			Original Depth:	175 ft	
Material Colour: +	SANDST	ONE		Material:	100 ft	
Thickness:	GREY			Original Depth:	75 ft	
Material Colour: +	LIMESTC	DNE		Material:	21 ft	
Thickness:	BROWN			Original Depth:	10 ft	
Material Colour: +	CLAY			Material:	10 ft	
Thickness:	GREY			Original Depth:	25 ft	
Material Colour:	CLAY			Material:	15 ft	
+ Thickness:	GREY			Original Depth:	45 ft	
Material Colour:		N, BOULDERS		Material:	20 ft	

erisinfo.comEcoLog ERIS Ltd.Order #: 2Phase I Environmental Site AssessmentRiver Rd Earl Armstrong Rd Ottawa ON Order #: 20140829049

Map Key Numb Recor			Direction/ Distance m	Elevation m	Site	DB	
<u>64</u>	1 of 2	٨	NW/40.5	86.4	ON		BOR
Borehole ID. Use: Drill Method. Easting: Location Acc Elev. Reliab. Total Depth Township: Lot: Completion Primary Wat	l: curacy: oility Note: m: Date: ter Use:	612064 445001.000 26.500000 1964-JAN			Type: Status: UTM Zone: Northing: Orig. Ground Elev m: DEM Ground Elev m: Primary Name: Concession: Municipality: Static Water Level: Sec. Water Use:	Borehole 18 5013272.000 80.800003 85.500000	
Details Stratum ID		218389962			Top Depth m:	0	
Bottom De		7.600000			Stratum Desc:	CLAY.	
+ Stratum IE Bottom De +		218389963 16.799999			Top Depth m: Stratum Desc:	7.600000 CLAY,BOULDERS.	
Stratum ID	D:	218389964			Top Depth m:	16.799999	
Bottom De	epth m:	20.100000			Stratum Desc:	GRAVEL,BOULDERS.	
Stratum ID	D:	218389965			Top Depth m:	20.100000	
Bottom De	epth m:	26.500000			Stratum Desc:	SANDSTONE. 00086OCITY = 53 BEDROCK. SEISMIC VELOCITY 17000. BEDROCK. SEISMIC VE	Y =
<u>64</u>	2 of 2	٨	NW/40.5	86.4	lot 20 ON		wwi:
Well ID: Concession: County: Easting Nad Zone: Primary Wat Sec. Water I Pump Rate: Flow Rate: Specific Cap Constructior Elevation (m Depth to Be	d83: ter Use: Use: pacity: n Method: n): drock: :	1500321 OTTAWA-CA 445000.7 18 Domestic 10 GPM Cable Tool 85.54 66 FRESH	ARLETON		Lot: Concession Name: Municipality: Northing Nad83: Utm Reliability: Construction Date: Well Depth: Static Water Level: Clear/Cloudy: Final Well Status: Flowing (y/n): Elevation Reliability: Overburden/Bedrock: Casing Material:	020 BF GLOUCESTER TOWNSHIP 5013272 unknown UTM 23-JAN-64 87 ft 35 ft CLOUDY Water Supply N Bedrock FRESH, MINERIAL	
Water Type:					Original Depth:	55 ft	
Details Thickness	): 	01407 - 011			•	00 <i>f</i>	
Details	s: Colour:	CLAY, BOUL	DERS		Material: Original Depth:	30 ft 66 ft	

erisinfo.comEcoLog ERIS Ltd.Order #: 2Phase I Environmental Site AssessmentRiver Rd Earl Armstrong Rd Ottawa ON

	Number o Records	f Direction/ Distance m	Elevation m	Site	DB	
Thickness:				Original Depth:	87 ft	
Material Cold	our: S	SANDSTONE		Material:	21 ft	
+ Thickness:				Original Depth:	25 ft	
Material Cold	our: C	CLAY		Material:	25 ft	
<u>65</u> 1	of 1	NNW/147.9	86.6			BORE
				ON		
Borehole ID: Use:	-	07628 Geotechnical/Geological	Investigation	Type: Status:	Borehole	
Drill Method:		Other Method	Investigation	UTM Zone:	18	
Easting:		45136.867		Northing:	5013346.055	
Location Accu	racy:			Orig. Ground Elev m:	100.500000	
Elev. Reliability				DEM Ground Elev m:	89.199997	
Total Depth m.	: 4	.600000		Primary Name: Concession:	TP 99-103	
Township: Lot:				Municipality:		
Completion Da	ate: 1	999-NOV-5		Static Water Level:		
Primary Water				Sec. Water Use:		
Details						
Stratum ID:	2	18593580		Top Depth m:	0	
Bottom Dept	<i>thm:</i> C	.200000		Stratum Desc:	Topsoil	
+ Stratum ID:	~	18593581		Top Dopth my	0.200000	
		.900000		Top Depth m: Stratum Desc:		
Bottom Dept +	<i>II III.</i> C	.900000		Stratum Desc.	Light Brown Sand Trace: Si	
Stratum ID:	2	18593582		Top Depth m:	0.900000	
Bottom Dept	<sup>:</sup> h <i>m</i> : 2	2		Stratum Desc:	Grey Silt - Sand	
+				<b>T D</b> <i>4</i>		
Stratum ID:		18593583		Top Depth m:	2 Creve Brown Many Stiff Silty Clay	
Bottom Dept	nm: 4	4.600000		Stratum Desc:	Grey-Brown Very Stiff Silty Clay	
<u>66</u> 1	of 2	NW/91.6	80.0	lot 11 con 1 NEPEAN ON		wwis
	_			-		
Well ID: Concession:		/156872 )1		Lot: Concession Name:	011 RF	
County:	-	OTTAWA-CARLETON		Municipality:	NEPEAN TOWNSHIP	
Easting Nad83		44817		Northing Nad83:	5013189	
Zone:	1	8		Utm Reliability:	margin of error : 10 - 30 m	
Primary Water				Construction Date:	04-AUG-10	
Sec Water Lis	ie:			Well Depth: Static Water Level:	ft	
Sec. Water Us				Clear/Cloudy:		
Pump Rate:				Final Well Status:	Abandoned-Other	
	city:			Flowing (y/n):		
Pump Rate: Flow Rate: Specific Capac Construction M						
Pump Rate: Flow Rate: Specific Capac Construction M Elevation (m):	Nethod:			Elevation Reliability:		
Pump Rate: Flow Rate: Specific Capac Construction M	Nethod:					
Pump Rate: Flow Rate: Specific Capac Construction M Elevation (m): Depth to Bedro Water Type:	Nethod:			Elevation Reliability: Overburden/Bedrock:		
Pump Rate: Flow Rate: Specific Capac Construction M Elevation (m): Depth to Bedro	Nethod:			Elevation Reliability: Overburden/Bedrock:	ft	

erisinfo.comEcoLog ERIS Ltd.Order #: 2Phase I Environmental Site AssessmentRiver Rd Earl Armstrong Rd Ottawa ON

Map Key	Number Records		Direction/ Distance m	Elevation m	Site	DB
<u>66</u>	2 of 2		NW/91.6	80.0	lot 11 con 1 NEPEAN ON	WWIS
Well ID: Concession: County: Easting Nada Zone: Primary Wat Sec. Water U Pump Rate: Flow Rate: Specific Cap Construction Elevation (m Depth to Bec Water Type: Details Thickness:	183: ier Use: Use: pacity: n Method: n): drock:	7156873 01 OTTAWA-C 444817 18	ARLETON		Lot: Concession Name: Municipality: Northing Nad83: Utm Reliability: Construction Date: Well Depth: Static Water Level: Clear/Cloudy: Final Well Status: Flowing (y/n): Elevation Reliability: Overburden/Bedrock: Casing Material:	011 RF NEPEAN TOWNSHIP 5013189 margin of error : 10 - 30 m 04-AUG-10 ft Abandoned-Other
Material Co	olour:				Material:	ft
<u>67</u>	1 of 1		NW/98.2	80.0	ON	BORI
Borehole ID: Use: Drill Method: Easting: Location Acc Elev. Reliabi Total Depth Township: Lot: Completion I Primary Wat	: curacy: ility Note: m: Date:	804898 Geotechnica Hollow stem 444810.371 20.100000 1990-MAY-3	-	nvestigation	Type: Status: UTM Zone: Northing: Orig. Ground Elev m: DEM Ground Elev m: Primary Name: Concession: Municipality: Static Water Level: Sec. Water Use:	Borehole 18 5013192.651 81.500000 81 BH.1 3.700000
Details Stratum ID Bottom De	) <u>;</u>	218582449 14.700000			Top Depth m: Stratum Desc:	3.200000 Brown to Grey Compact to Very Dense Till sand silt With: CI W Gr W Cob W Blds
+ Stratum ID Bottom De		218582450 20.100000			Top Depth m: Stratum Desc:	14.700000 White Bedrock Sandstone Faintly weathered to fresh
+ Stratum ID Bottom De		218582447 0.200000			Top Depth m: Stratum Desc:	0 Dark Brown Topsoil Sand
+ Stratum ID Bottom De		218582448 3.200000			Top Depth m: Stratum Desc:	0.200000 Brown Dense to Very Dense Silt - Sand With: Gr W Cob W Blds
<u>68</u>	1 of 1		NW/106.5	80.0	lot 11 con 1	WWIS

erisinfo.comEcoLog ERIS Ltd.Order #: 2Phase I Environmental Site AssessmentRiver Rd Earl Armstrong Rd Ottawa ON

Мар Кеу	Number Records		irection/ istance m	Elevation m	Site	DB
					NEPEAN ON	
Well ID: Concession: County: Easting Nadi Zone: Primary Wat Sec. Water U Pump Rate: Flow Rate: Specific Cap Construction Elevation (m Depth to Bed Water Type:	I83: ter Use: Use: pacity: n Method: n): drock:	7156871 01 OTTAWA-CA 444829 18	RLETON		Lot: Concession Name: Municipality: Northing Nad83: Utm Reliability: Construction Date: Well Depth: Static Water Level: Clear/Cloudy: Final Well Status: Flowing (y/n): Elevation Reliability: Overburden/Bedrock: Casing Material:	011 RF NEPEAN TOWNSHIP 5013215 margin of error : 10 - 30 m 04-AUG-10 ft Abandoned-Other
Details						
Thickness: Material Co					Original Depth: Material:	ft ft
Material Co	01001.				material.	n
<u>69</u>	1 of 1	N	W/109.5	80.0	ON	BORE
Borehole ID: Use: Drill Method: Easting: Location Acc Elev. Reliabi Total Depth Township: Lot: Completion I Primary Wat	: curacy: ility Note: m: Date: ter Use:	804905 Geotechnical/ Hollow stem a 444831.712 18.200001 1990-JUN-5		nvestigation	Type: Status: UTM Zone: Northing: Orig. Ground Elev m: DEM Ground Elev m: Primary Name: Concession: Municipality: Static Water Level: Sec. Water Use:	Borehole 18 5013221.250 81 80.199997 BH.3
Stratum ID	D:	218582478			Top Depth m:	0
Bottom De	epth m:	0.200000			Stratum Desc:	Dark Brown Topsoil Sand
+ Stratum ID Bottom De +		218582479 1.800000			Top Depth m: Stratum Desc:	0.200000 Brown Silt - Sand With: Gr W Cob
Stratum ID Bottom De		218582480 15			Top Depth m: Stratum Desc:	1.800000 Brown to Grey Till sand silt With: Cl W Gr W Cob W Blds
+ Stratum ID	):	218582481			Top Depth m:	15
Bottom De		18.200001			Stratum Desc:	White Bedrock Sandstone Weathered to Fresh, (NEPEAN FORMATION)
<u>70</u>	1 of 1	N	W/174.7	81.0	ON	BORE
Borehole ID:	:	612061			Type: Status:	Borehole

Map Key	Number Record:		Direction/ Distance m	Elevation m	Site	DB
Drill Method: Easting: Location Acc Elev. Reliabil	uracy: lity Note:	444631.00			UTM Zone: Northing: Orig. Ground Elev m: DEM Ground Elev m:	18 5013202.000 83.800003 82.199997
Total Depth n Township: Lot:		-999.0000	00		Primary Name: Concession: Municipality:	
Completion E Primary Wate					Static Water Level: Sec. Water Use:	8.200000
Details						
Stratum ID:		218389949	9		Top Depth m:	0
Bottom Dep	oth m:	3			Stratum Desc:	CLAY,BOULDERS.
+						
Stratum ID:	_	218389950	)		Top Depth m:	3
Bottom Dep	oth m:	15.200000			Stratum Desc:	SAND,BOULDERS.
+						
Stratum ID:	:	21838995	1		Top Depth m:	15.200000
Bottom Dep	oth m:	18.299999			Stratum Desc:	CLAY. WATER STABLE AT 248.0 FEET.
+						
Stratum ID:	_	218389952			Top Depth m:	18.299999
Bottom Dep	oth m:	19.799999			Stratum Desc:	SAND.
+					<b>T D</b> <i>4</i>	40 700000
Stratum ID:	-	21838995			Top Depth m:	19.799999
Bottom Dep	oth m:	21.900000			Stratum Desc:	CLAY.
+						
Stratum ID:		218389954	1		Top Depth m:	21.900000
Bottom Dep	oth m:				Stratum Desc:	BEDROCK,SANDSTONE. 15000. BEDROCK. SEISMIC VELOCITY = 17000. 200135076 BROWN,GREY,S

## Unplottable Summary

DB	Company Name/Site Name	Address	City	Postal
CA	City of Ottawa	Strandherd Drive	Ottawa ON	
СА	City of Ottawa	Strandherd Drive	Ottawa ON	
СА	Gerry Clarke	Strandherd Dr Lots 14/15, Concession 3	Ottawa ON	
СА	DCR/PHOENIX DEVELOPMENMT CORP.	STRANDHERD DRIVE	NEPEAN CITY ON	
CA	NEPEAN CITY-LOTS 15 & 16, CONC. 2 & 3	STRANDHERD DR/STORMWATER MANAG	NEPEAN CITY ON	
CA		Part of Lot 18 and 19, Concession 1, Spratt Road	Gloucester ON	
CA		Part of Lot 18 and 19, Concession 1, Spratt Road	Gloucester ON	
СА	City of Ottawa	River Road to Limebank Rd	Ottawa ON	
СА	City of Ottawa	River Road to Limebank Rd	Ottawa ON	
CA		River Road and part of lots 19 and 20 River Road and Shoreline Drive	Gloucester ON	
CA	River Road and Shoreline Drive	River Road and part of lots 19 and 20	Gloucester ON	
CA	R.M. OF OTTAWA- CARLETON	WEST BANK OF RIDEAU RIVER	NEPEAN CITY ON	
CA	R.M. OF OTTAWA- CARLETON	WEST BANK OF RIDEAU RIVER	NEPEAN CITY ON	
CA	Taggart Investments Inc.	Part of Lot 23, Concession 1, formerly Geographic Townsip of Cumberland	Ottawa ON	
CA	Urbandale Corporation	Part of Lot 20, Concession 1	Ottawa ON	
СА	Urbandale Corporation	Part of Lot 20, Concession 1	Ottawa ON	
СА	City of Ottawa	Part from Rideau River	Ottawa ON	
СА		Lot 25 & 26, Concession 1	Ottawa ON	

64

erisinfo.com | EcoLog ERIS Ltd. Order #: 2 Phase I Environmental Site Assessment River Rd Earl Armstrong Rd Ottawa ON

СА		Lot 25 & 26, Concession 1	Ottawa ON	
UA .				
CA		Lot 20, Conc. 1 (Rideau Front), City of Gloucester	Ottawa ON	
CA		Lot 20, Conc. 1 (Rideau Front), City of Gloucester	Ottawa ON	
CA		Lot 20, Conc. 1 (Rideau Front), City of Gloucester	Ottawa ON	
CA		Lot 20, Conc. 1 (Rideau Front), City of Gloucester	Ottawa ON	
CA	R.M. OF OTTAWA- CARLETON	EAST BANK OF RIDEAU RIVER	GLOUCESTER CITY ON	
CA	R.M. OF OTTAWA- CARLETON	EAST BANK OF RIDEAU RIVER	GLOUCESTER CITY ON	
CFOT	Bell Canada	Strandherd Dr, Nepean (Jockvale) ON	NEPEAN ON	
EXP	DESCHENES CONSTRUCTION (ONTARIO) LTD	DOMTAR R BOYCE QUARRY LOT 25	GLOUCESTER TWP ON	
EXP	DESCHENES CONSTRUCTION (ONTARIO) LTD	DOMTAR R BOYCE QUARRY LOT 25	GLOUCESTER TWP ON	
EXP	DESCHENES CONSTRUCTION (ONTARIO) LTD	DOMTAR R BOYCE QUARRY LOT 25	GLOUCESTER TWP ON	
EXP	DESCHENES CONSTRUCTION (ONTARIO) LTD	DOMTAR R BOYCE QUARRY LOT 25	GLOUCESTER TWP ON	
EXP	DESCHENES CONSTRUCTION (ONTARIO) LTD	DOMTAR R BOYCE QUARRY LOT 25	GLOUCESTER TWP ON	
EXP	DESCHENES CONSTRUCTION (ONTARIO) LTD	DOMTAR R BOYCE QUARRY LOT 25	GLOUCESTER TWP ON	
EXP	DESCHENES CONSTRUCTION (ONTARIO) LTD	DOMTAR R BOYCE QUARRY LOT 25	GLOUCESTER TWP ON	
GEN	RIDEAU CANAL	1 1/2 ML. N. OF REGIONAL RD & 8 M. WEST	MANOTICK ON	
GEN	RIDEAU CANAL 33-433	NORTHERN AREA OFFICE,11/2 MI N REG RD 8	MANOTICK ON	
GEN	RIDEAU CANAL	NORTHERN AREA OFFICE,11/2 MI N REG RD 8	MANOTICK ON	
65	erisinfo.com EcoLog ERIS Ltd. Order #: 20140829049			

Phase I Environmental Site Assessment River Rd Earl Armstrong Rd Ottawa ON

GEN	GVT. OF CAN ENVIRONMENT CANADA	RIVER RD. ENVIRONMENTAL TECHNOLOGY CTR.	OTTAWA ON		
GEN	ENVIRONMENT CANADA, PARKS DEPT.	1 1/2 ML. N. OF R.R. & 8 ML. W. RIVER RD	MANOTICK ON		
GEN	NATIONAL CAPITAL COMMISSION	RIDEAU RIVER PARK	OTTAWA ON		
GEN	KEN GORDON EXCAVATING LTD.	LOT 25, CONC. 1	NEPEAN ON		
NPCB	ENVIRONMENT CANADA	RIVER ROAD LABS	OTTAWA ON		
PRT	KEN GORDON EXCAVATING LTD	LOT 25 CON 1	MANOTICK ON		
RSC			Ottawa ON		
RSC			Ottawa ON		
SPL	UNKNOWN	MONNEYS BAY, RIDEAU RIVER	OTTAWA CITY ON		
SPL	FINES FLOUR	RIVER RD. GLOUCESTER	GLOUCESTER CITY ON		
SPL	KENT FUELS	RR #2 LODGE RD	NEPEAN CITY ON		
SPL		Rideau River (Manotick)	Ottawa ON		
SPL	CONSTRUCTION COMPANY	RIDEAU RIVER;DUFRESNE PILING-WEST OF ROBERT DUNBAR BRIDGE,NORTH SIDE OF	OTTAWA CITY ON		
SPL	PRIVATE OWNER	RIDEAU RIVER, BY HOGGS BACK MARINA	OTTAWA CITY ON		
SPL	PRIVATE OWNER	RIDEAU RIVER, BEHIND OTTAWA CITY HALL.	OTTAWA CITY ON		
SPL	CARLTON UNIVERSITY	RIDEAU RIVER, @ CARLTON UNIVERSITY	OTTAWA CITY ON		
SPL	RIDEAU RIVER PROVINCIAL PARK	RIDEAU RIVER PROV. PARK	OTTAWA CITY ON		
SPL		RIDEAU RIVER AT CUMMINGS BRIDGE <unofficial></unofficial>	Ottawa ON		
SPL	UNKNOWN	RIDEAU RIVER AT BILLINGS BRIDGE	OTTAWA CITY ON		
SPL	PRIVATE OWNER	RIDEAU RIVER @ NESBITT CREEK MOONEYS BAY	OTTAWA CITY ON		
SPL	CONTRACTOR	RIDEAU RIVER AT LANSDOWNE PARK	OTTAWA CITY ON		
66	66erisinfo.comEcoLog ERIS Ltd.Order #: 20140829049Phase I Environmental Site AssessmentRiver Rd Earl Armstrong Rd Ottawa ON				

SPL	UNKNOWN	RIDEAU RIVER	OTTAWA CITY ON
SPL	PRIVATE OWNER	RIDEAU RIVER	OTTAWA CITY ON
SPL	ONTARIO CLEAN WATER AGENCY	RIDEAU RIVER	OTTAWA CITY ON
SPL	DUFRESNE PILING	RIDEAU RIVER	OTTAWA CITY ON
SPL	Geo. W. Drummond Excavating Inc <unofficial></unofficial>	Strandherd Dr and Temporary	Ottawa ON
SPL	MacEwen Petroleum Inc.		Ottawa ON
WWIS			ON
WWIS			OTTAWA ON
WWIS			OTTAWA ON
WWIS			ON
WWIS			ON
WWIS			ON
WWIS			ON
WWIS			ON
WWIS			ON
WWIS			ON
WWIS			ON
WWIS			ON
WWIS			ON
WWIS			ON
WWIS			ON
WWIS			ON
WWIS			ON

WWIS	ON
WWIS	ON
WWIS	OTTAWA ON
WWIS	ON

## **Unplottable Report**

#### <u>Site:</u> City of Ottawa Strandherd Drive Ottawa ON

Certificate #: Application Year: Issue Date: Approval Type: Status: Application Type: Client Name: Client Name: Client Address: Client City: Client Postal Code: Project Description: Contaminants: Emission Control: 5791-77LJ85 2007 10/2/2007 Municipal and Private Sewage Works Revoked and/or Replaced

#### <u>Site:</u> City of Ottawa Strandherd Drive Ottawa ON

Certificate #: Application Year: Issue Date: Approval Type: Status: Application Type: Client Name: Client Name: Client Address: Client City: Client Postal Code: Project Description: Contaminants: Emission Control: 1254-73VKL4 2007 6/17/2007 Municipal and Private Sewage Works Approved

## <u>Site:</u> Gerry Clarke Strandherd Dr Lots 14/15, Concession 3 Ottawa ON

Certificate #: Application Year: Issue Date: Approval Type: Status: Application Type: Client Name: Client Name: Client Address: Client City: Client Postal Code: Project Description: Contaminants: Emission Control: 1248-7GRPKA 2008 9/11/2008 Municipal and Private Sewage Works Approved Database: CA

Database: CA

Database: CA

#### Site: DCR/PHOENIX DEVELOPMENMT CORP. STRANDHERD DRIVE NEPEAN CITY ON

Certificate #: Application Year: Issue Date: Approval Type: Status: Application Type: Client Name: Client Address: Client City: Client Postal Code: Project Description: Contaminants: Emission Control:

3-1122-90-90 6/26/1990 Municipal sewage Approved

#### NEPEAN CITY-LOTS 15 & 16, CONC. 2 & 3 Site: STRANDHERD DR/STORMWATER MANAG NEPEAN CITY ON

Certificate #: Application Year: Issue Date: Approval Type: Status: Application Type: Client Name: Client Address: Client City: Client Postal Code: Project Description: Contaminants: Emission Control:

3-1089-90-90 10/1/1990 Municipal sewage Approved

Site:

#### Part of Lot 18 and 19, Concession 1, Spratt Road Gloucester ON

Certificate #:	0131-4NFJN4
Application Year:	00
Issue Date:	8/22/00
Approval Type:	Municipal & Private sewage
Status:	Approved
Application Type:	New Certificate of Approval
Client Name:	Corporation of the Regional Municipality of Ottawa-Carleton
Client Address:	111 Lisgar Street
Client City:	Ottawa
Client Postal Code:	K2P 2L7
Project Description:	Construction of sanitary and storm sewers on Spratt Road from Goldeneye Way to Hallow Trail
	Gate.
Contaminants:	
Emission Control:	

#### Site: Database: Part of Lot 18 and 19, Concession 1, Spratt Road Gloucester ON СА 0122-4NFJF4 Certificate #: Application Year: 00 erisinfo.com | EcoLog ERIS Ltd. Order #: 20140829049 70

Phase I Environmental Site Assessment River Rd Earl Armstrong Rd Ottawa ON

Database: СА

Database: CA

Database: CA

Issue Date: Approval Type: Status: Application Type: Client Name: Client Address: Client Address: Client City: Client Postal Code: Project Description: Contaminants: Emission Control: 8/22/00 Municipal & Private water Approved New Certificate of Approval Corporation of the Regional Municipality of Ottawa-Carleton 111 Lisgar Street Ottawa K2P 2L7 Construction of watermains on Spratt Road from Goldeneye Way to HallowTrail Gate.

#### <u>Site:</u> City of Ottawa River Road to Limebank Rd Ottawa ON

Certificate #: Application Year: Issue Date: Approval Type: Status: Application Type: Client Name: Client Name: Client Address: Client City: Client Postal Code: Project Description: Contaminants: Emission Control: 2826-7UPNU6 2009 8/10/2009 Municipal and Private Sewage Works Approved

#### <u>Site:</u> City of Ottawa River Road to Limebank Rd Ottawa ON

Certificate #: Application Year: Issue Date: Approval Type: Status: Application Type: Client Name: Client Name: Client Address: Client City: Client Postal Code: Project Description: Contaminants: Emission Control:

Site:

Client Name:

Client City:

Client Address:

9430-7V8P7B 2009 9/9/2009 Municipal and Private Sewage Works Approved

**Urbandale Corporation** 

2193 Arch Street OTTAWA Database: CA

Database:

Database:

СА

River Road and part of lots 19 and 20 River Road and Shoreline Drive Gloucester ON	CA
Certificate #: 0857-4GAJPW	
Application Year: 00	
Issue Date: 8/17/00	
Approval Type: Municipal & Private water	
Status: Revoked and/or Replaced	
Application Type: New Certificate of Approval	

71 <u>erisinfo.com</u>| EcoLog ERIS Ltd. Order #: 20140829049 Phase I Environmental Site Assessment River Rd Earl Armstrong Rd Ottawa ON

#### <u>Site:</u> River Road and Shoreline Drive River Road and part of lots 19 and 20 Gloucester ON

Certificate #: Application Year: Issue Date: Approval Type: Status: Application Type: Client Name: Client Address: Client Address: Client City: Client Postal Code: Project Description:

Contaminants: Emission Control:

Client Postal Code:

Project Description:

Contaminants: Emission Control:

> 0378-4G7QJB 00 8/17/00 Municipal & Private sewage Revoked and/or Replaced New Certificate of Approval Urbandale Corporation 2193 Arch Street Ottawa K1G 2H5 Storm and Sanitary sewers and appurtenances to be constructed on River Road and Shoreline Drive

## <u>Site:</u> R.M. OF OTTAWA-CARLETON WEST BANK OF RIDEAU RIVER NEPEAN CITY ON

Certificate #: Application Year: Issue Date: Approval Type: Status: Application Type: Client Name: Client Name: Client Address: Client City: Client Postal Code: Project Description: Contaminants: Emission Control: 3-0780-95-95 7/17/1995 Municipal sewage Approved Database: CA

Database:

CA

#### <u>Site:</u> R.M. OF OTTAWA-CARLETON WEST BANK OF RIDEAU RIVER NEPEAN CITY ON

Certificate #: Application Year: Issue Date: Approval Type: Status: Application Type: Client Name: Client Name: Client Address: Client City: Client Postal Code: Project Description: Contaminants: Emission Control: 7-0575-95-95 7/17/1995 Municipal water Approved Database: CA

#### Site: Taggart Investments Inc. Part of Lot 23, Concession 1, formerly Geographic Townsip of Cumberland Ottawa ON

Certificate #: Application Year: Issue Date: Approval Type: Status: Application Type: Client Name: Client Address: Client City: Client Postal Code: Project Description: Contaminants: Emission Control:

5894-6G6MVY 2005 9/26/2005 Municipal and Private Sewage Works Approved

#### Site: Urbandale Corporation Part of Lot 20, Concession 1 Ottawa ON

Certificate #: Application Year: Issue Date: Approval Type: Status: Application Type: Client Name: Client Address: Client City: Client Postal Code: Project Description: Contaminants: Emission Control:

5155-667MFQ 2004 11/1/2004 Municipal and Private Sewage Works Approved

Database: СА

#### Site: Urbandale Corporation Part of Lot 20, Concession 1 Ottawa ON

Certificate #: Application Year: Issue Date: Approval Type: Status: Application Type: Client Name: Client Address: Client City: Client Postal Code: Project Description: Contaminants: Emission Control:

6191-5PPQ63 2003 7/25/2003 Municipal and Private Sewage Works Approved

City of Ottawa Site: Part from Rideau River Ottawa ON

Certificate #: 3969-8GWJ8L Application Year: 2011 Issue Date: 6/14/2011 Approval Type: Municipal and Private Sewage Works

erisinfo.com | EcoLog ERIS Ltd.

Database: CA

Order #: 20140829049 Phase I Environmental Site Assessment River Rd Earl Armstrong Rd Ottawa ON



Database:

CA

Database: CA

73

6524-4QHTM6

Approved

Ottawa K1S 3X7

Municipal & Private sewage

New Certificate of Approval

Orvigale Road, Porter St.

1270449 Ontario Inc. 1187 Bank Street

00 10/30/00

Status: Application Type: Client Name: Client Address: Client City: Client Postal Code: Project Description: Contaminants: Emission Control:

#### <u>Site:</u>

Certificate #:

Issue Date: Approval Type:

Status:

Application Year:

Application Type:

### Lot 25 & 26, Concession 1 Ottawa ON



Client Name:
Client Address:
Client City:
Client Postal Code:
Project Description:
<b>^</b> · · ·

Contaminants: Emission Control:

#### Site:

#### Lot 25 & 26, Concession 1 Ottawa ON

Certificate #: Application Year: Issue Date: Approval Type: Status: Application Type: Client Name: Client Name: Client Address: Client City: Client Postal Code: Project Description: Contaminants: Emission Control:

3510-4QHTRG 00 10/30/00 Municipal & Private water Approved New Certificate of Approval 1270449 Ontario Inc. 1187 Bank Street Ottawa K1S 3X7 watermain construction on pooler ave, orvigale road, porter st.

storm sewers construction on Saundres Ave; sanitary sewers construction on Pooler Ave,

## Site:

## Lot 20, Conc. 1 (Rideau Front), City of Gloucester Ottawa ON

Application Year:Issue Date:Approval Type:Status:Application Type:Client Name:Client Address:Client City:	8618-4NANFM 00 8/17/00 Municipal & Private sewage Approved Amended CofA Urbandale Corporation 2193 Arch Street Ottawa K1G 2H5
---	--

Database: CA

Database: CA Contaminants: Emission Control:

#### Site:

Lot 20, Conc. 1 (Rideau Front), City of Gloucester Ottawa ON

Application Year:00Issue Date:6/15/00Approval Type:Municipal & Private waterStatus:ApprovedApplication Type:New Certificate of ApprovalClient Name:Urbandale CorporationClient Address:2193 Arch StreetClient City:OTTAWAClient Postal Code:K1G 2H5Project Description:Construction of Watermain on Cirrus Way from Sandy Forest Place to Giant Cedars Creation	scent.
	oon.

#### Site:

#### Lot 20, Conc. 1 (Rideau Front), City of Gloucester Ottawa ON

Certificate #:	1056-4NANMY
Application Year:	00
Issue Date:	8/17/00
Approval Type:	Municipal & Private water
Status:	Approved
Application Type:	Amended CofA
Client Name:	Urbandale Corporation
Client Address:	2193 Arch Street
Client City:	ΟΤΤΑΨΑ
Client Postal Code:	K1G 2H5
Project Description:	Construction of watermains on River Road, Shoeline Drive, Wildshore Crescent, Walkway
	Easement, Commercial Block, and Puffin Court.
Contaminants:	

Emission Control:

## Site:

### Lot 20, Conc. 1 (Rideau Front), City of Gloucester Ottawa ON

Certificate #:	2227-4L9R22
Application Year:	00
Issue Date:	6/15/00
Approval Type:	Municipal & Private sewage
Status:	Approved
Application Type:	New Certificate of Approval
Client Name:	Urbandale Corporation
Client Address:	2193 Arch Street
Client City:	Ottawa
Client Cote:	K1G 2H5
Project Description:	Storm and Sanitary sewers to be constructed on Cirrus Way from Sandy Forest Place to Giant
Project Description:	Storm and Sanitary sewers to be constructed on Cirrus Way from Sandy Forest Place to Giant Cedars Crescent.

Construction of sanitary sewer on River Road from pumping station (approx. 1800 m north of Armstrong Road) to temporary entrance to Riverside South Community (approx. 750 m north of Armstrong Road), temporary Entrance Easement. Construction of storm and sanitary sewers on Shoreline Drive, Wildshore Crescent, Walkway Easement, Commercial Block, and Puffin Court

Database: CA

Database:

СА

Database:

#### R.M. OF OTTAWA-CARLETON <u>Site:</u> EAST BANK OF RIDEAU RIVER GLOUCESTER CITY ON

Certificate #: Application Year: Issue Date: Approval Type: Status: Application Type: Client Name: Client Address: Client City: Client Postal Code: Project Description: Contaminants: Emission Control:

7-0574-95-95 7/11/1995 Municipal water Cancelled

#### R.M. OF OTTAWA-CARLETON Site: EAST BANK OF RIDEAU RIVER GLOUCESTER CITY ON

Certificate #: Application Year: Issue Date: Approval Type: Status: Application Type: Client Name: Client Address: Client City: Client Postal Code: Project Description: Contaminants: Emission Control:

3-0779-95-95 7/11/1995 Municipal sewage Cancelled

#### Bell Canada Site: Strandherd Dr, Nepean (Jockvale) ON NEPEAN ON

Registration No.:	200204-1515
Licence No.:	
Tank Size:	5072 L
Year Installed:	1993
Tank Material:	Fiberglass reinforced plastic
Distributor:	Esso
Contact Name:	c/o Alain Naud
Contact Address:	3685 Aylmer - Bureau 200
Contact Address2:	
Contact City:	Montreal
Comments:	

Database: CA

Database:

#### **DESCHENES CONSTRUCTION (ONTARIO) LTD** Site: DOMTAR R BOYCE QUARRY LOT 25 GLOUCESTER TWP ON



## Instance ID:

37258

erisinfo.com | EcoLog ERIS Ltd. Order #: 20140829049 76 Phase I Environmental Site Assessment River Rd Earl Armstrong Rd Ottawa ON

Database: CA

CFOT

#### <u>Site:</u> DESCHENES CONSTRUCTION (ONTARIO) LTD DOMTAR R BOYCE QUARRY LOT 25 GLOUCESTER TWP ON

Instance ID:	37817
TSSA Program Area:	
Maximum Hazard Rank:	
Instance Number:	10763229
Instance Type:	FS Piping
Status:	EXPIRED
Description:	FS Piping

#### <u>Site:</u> DESCHENES CONSTRUCTION (ONTARIO) LTD DOMTAR R BOYCE QUARRY LOT 25 GLOUCESTER TWP ON

Instance ID: TSSA Program Area: Maximum Hazard Rank: Instance Number: Instance Type: Status: Description:

10763253 FS Liquid Fuel Tank EXPIRED

#### <u>Site:</u> DESCHENES CONSTRUCTION (ONTARIO) LTD DOMTAR R BOYCE QUARRY LOT 25 GLOUCESTER TWP ON

Instance ID: TSSA Program Area: Maximum Hazard Rank: Instance Number: Instance Type: Status: Description:

9480416 FS Facility EXPIRED

### <u>Site:</u> DESCHENES CONSTRUCTION (ONTARIO) LTD DOMTAR R BOYCE QUARRY LOT 25 GLOUCESTER TWP ON

Instance ID: TSSA Program Area: Maximum Hazard Rank: Instance Number: Instance Type: Status: Description:

10763238 FS Liquid Fuel Tank EXPIRED

## <u>Site:</u> DESCHENES CONSTRUCTION (ONTARIO) LTD DOMTAR R BOYCE QUARRY LOT 25 GLOUCESTER TWP ON

Instance ID: 77 37355



Database:

**EXP** 

Database:

EXP

Database:

Database: EXP

Database: EXP

#### <u>Site:</u> DESCHENES CONSTRUCTION (ONTARIO) LTD DOMTAR R BOYCE QUARRY LOT 25 GLOUCESTER TWP ON

10763247

FS Piping

EXPIRED

FS Piping



Instance ID: TSSA Program Area: Maximum Hazard Rank: Instance Number: Instance Type: Status: Description: Instance ID: 10763220 FS Liquid Fuel Tank EXPIRED

<u>Site:</u> RIDEAU CANAL 1 1/2 ML. N. OF REGIO	NAL RD & 8 M. WEST MANOTICK ON	Database: GEN
SIC Code: SIC Description: Generator #: Approval Yrs:	8172 RES. CONS./IND. DEV. ON0992000 99,00,01	
Details Waste Code: Waste Description: +	145 PAINT/PIGMENT/COATING RESIDUES	
Waste Code: Waste Description:	252 WASTE OILS & LUBRICANTS	
<u>Site:</u> RIDEAU CANAL NORTHERN AREA OF	33-433 FICE,11/2 MI N REG RD 8 MANOTICK ON	Database: GEN
SIC Code: SIC Description: Generator #: Approval Yrs:	8172 RES. CONS./IND. DEV. ON0992000 94,95,96	
Details Waste Code: Waste Description: + Waste Code: Waste Description:	145 PAINT/PIGMENT/COATING RESIDUES 252 WASTE OILS & LUBRICANTS	
Site:       RIDEAU CANAL       Database         NORTHERN AREA OFFICE, 11/2 MI N REG RD 8 MANOTICK ON       GEN		Database: GEN
SIC Code: SIC Description: Generator #: Approval Yrs:	8172 RES. CONS./IND. DEV. ON0992000 88,89,90	
Details Waste Code:	145	

+

#### GVT. OF CAN. - ENVIRONMENT CANADA Site: RIVER RD. ENVIRONMENTAL TECHNOLOGY CTR. OTTAWA ON

SIC Code: SIC Description: Generator #: Approval Yrs:	8173 ENVIRON. ADMIN. ON0198101 86,87,88,89,90
Details Waste Code: Waste Description: +	148 INORGANIC LABORATORY CHEMICALS
Waste Code: Waste Description: +	211 AROMATIC SOLVENTS
Waste Code: Waste Description: +	212 ALIPHATIC SOLVENTS
Waste Code: Waste Description: +	213 PETROLEUM DISTILLATES
Waste Code: Waste Description: +	221 LIGHT FUELS
+ Waste Code: Waste Description: +	222 HEAVY FUELS
Waste Code: Waste Description:	241 HALOGENATED SOLVENTS
+ Waste Code: Waste Description: +	242 HALOGENATED PESTICIDES
Waste Code: Waste Description:	252 WASTE OILS & LUBRICANTS
+ Waste Code: Waste Description:	263 ORGANIC LABORATORY CHEMICALS

#### ENVIRONMENT CANADA, PARKS DEPT. Site: 1 1/2 ML. N. OF R.R. & 8 ML. W. RIVER RD MANOTICK ON

SIC Code: SIC Description: Generator #: Approval Yrs:	8172 RES. CONS./IND. DEV. ON0992000 92,93,97,98
Details Waste Code: Waste Description: +	145 PAINT/PIGMENT/COATING RESIDUES
т Waste Code: Waste Description:	252 WASTE OILS & LUBRICANTS

#### Site: NATIONAL CAPITAL COMMISSION **RIDEAU RIVER PARK OTTAWA ON**



Database: **GEN** 

SIC Code: SIC Description: Generator #: Approval Yrs:

485510 Charter Bus Industry ON7973777 04

#### KEN GORDON EXCAVATING LTD. Site: LOT 25, CONC. 1 NEPEAN ON

SIC Code: SIC Description: Generator #: Approval Yrs:

4215 EQUIP. RENTAL W. OP. ON0951200 92,93,97,98

Details Waste Code: Waste Description:	252 WASTE OILS & LUBRICANTS
+ Waste Code: Waste Description:	213 PETROLEUM DISTILLATES

#### **ENVIRONMENT CANADA** <u>Site:</u> RIVER ROAD LABS OTTAWA ON

O3229
10/9/1996
7/24/1996
ENVIRONMENT CANADA
ITEMS SENT TO SWAN HILLS

#### KEN GORDON EXCAVATING LTD Site: LOT 25 CON 1 MANOTICK ON

Location ID:	8398
Туре:	private
Expiry Date:	
Capacity (L):	54552.00
Licence #:	0001050232

Ottawa ON

#### Site:

Date Submitted:	07/05/01
Date Acknowledg.: Date Returned:	07/23/01
Certification Date: Soil Type:	
Restoration Type:	
Registration #: Stratified (Y/N):	
Criteria:	
Consultant:	DST Consulting Engineers Inc.
District Office: Intended Prop Use:	Ottawa
Current Property Use:	
Certificate Prop Use #: Applicable Standards:	
Legal Description:	

RSC

Database: GEN

Database: **NPCB** 

Database:

PRT

Database:

Prop. Identification #: Entire legal prop. (y/n): UTM Coordinates: Latitude & Longitude: Accuracy Estimate: Measurement Method: CPU Issued Sect 1686:

Ottawa ON

#### Site:

Date Submitted: 07/05/01 Date Acknowledg .: 08/14/01 Date Returned: Certification Date: Medium/Fine Soil Type: Restoration Type: Registration #: Stratified (Y/N): Ν Criteria: Consultant: District Office: Ottawa Intended Prop Use: Current Property Use: Certificate Prop Use #: Applicable Standards: Legal Description: Prop. Identification #: Entire legal prop. (y/n): UTM Coordinates: Latitude & Longitude: Accuracy Estimate: Measurement Method: CPU Issued Sect 1686:

Generic Res/parkland + Nonpotable DST Consulting Engineers Inc.

#### **UNKNOWN** Site: MONNEYS BAY, RIDEAU RIVER OTTAWA CITY ON

Ref No.: 87033 Incident Dt: 6/15/1993 MOE Reported Dt: 6/15/1993 Contaminant Name: Contaminant Quantity: 3-4 L GASOLINE SLICK ON RIDEAU RIVER AT MOONEYS BAY Incident Summary: Incident Cause: UNKNOWN Incident Reason: UNKNOWN Nature of Impact: Water course or lake Receiving Medium: WATER Environmental Impact: CONFIRMED

#### Site: **FINES FLOUR** RIVER RD. GLOUCESTER GLOUCESTER CITY ON

Ref No.: Incident Dt: MOE Reported Dt: Contaminant Name: Contaminant Quantity:

81

176 2/9/1988 2/9/1988 Database: **RSC** 

Database: SPL

Database: **SPL** 

Incident Summary: Incident Cause: Incident Reason: Nature of Impact: Receiving Medium: Environmental Impact:

#### **KENT FUELS** Site: **RR #2 LODGE RD NEPEAN CITY ON**



Ref No.: 28804 Incident Dt: 12/12/1989 MOE Reported Dt: 12/12/1989 Contaminant Name: Contaminant Quantity: KENT FUELS - 10-15L OF #2 FUEL OIL TO GROUND, CLEANED UP. Incident Summary: Incident Cause: **PIPE/HOSE LEAK** GASKET/JOINT Incident Reason: Nature of Impact: Receiving Medium: LAND Environmental Impact:

#### Site:

#### Rideau River (Manotick) Ottawa ON

Ref No.:	5588-7EPVH4
Incident Dt:	
MOE Reported Dt:	5/16/2008
Contaminant Name:	GASOLINE
Contaminant Quantity:	other - see incident description
Incident Summary:	14 ft alum boat into damn, gas to the Rideau River
Incident Cause:	Other Transport Accident
Incident Reason:	Spill
Nature of Impact:	Surface Water Pollution
Receiving Medium:	
Environmental Impact:	Possible

#### **CONSTRUCTION COMPANY** Database: Site: RIDEAU RIVER; DUFRESNE PILING-WEST OF ROBERT DUNBAR BRIDGE, NORTH SIDE OF OTTAWA SPL CITY ON

Ref No.:	112474
Incident Dt:	4/28/1995
MOE Reported Dt:	4/28/1995
Contaminant Name:	
Contaminant Quantity:	
Incident Summary:	DURFRESNE PILING-15L HYD-RAULIC FLUID TO RIDEAU R.BERMED.RM O-C.
Incident Cause:	PIPE/HOSE LEAK
Incident Reason:	UNKNOWN
Nature of Impact:	Water course or lake
Receiving Medium:	WATER
Environmental Impact:	POSSIBLE

#### Site: PRIVATE OWNER RIDEAU RIVER, BY HOGGS BACK MARINA OTTAWA CITY ON

82 erisinfo.com | EcoLog ERIS Ltd. Order #: 20140829049 Phase I Environmental Site Assessment River Rd Earl Armstrong Rd Ottawa ON

Database: SPL

Ref No.:	158733		
Incident Dt:	8/6/1998		
MOE Reported Dt:	8/6/1998		
Contaminant Name:			
Contaminant Quantity:			
Incident Summary:	PRIVATE OWNER: DIESEL	FUEL TO RIVER FROM	SUNKEN BOAT.
Incident Cause:	WATERCRAFT SINKING		
Incident Reason:	UNKNOWN		
Nature of Impact:	Water course or lake		
Receiving Medium:	WATER		
Environmental Impact:	POSSIBLE		

#### <u>Site:</u> PRIVATE OWNER RIDEAU RIVER, BEHIND OTTAWA CITY HALL. OTTAWA CITY ON



Database:

Database:

SPL

SPL

Ref No.: 132853 Incident Dt: 10/9/1996 MOE Reported Dt: 10/9/1996 Contaminant Name: Contaminant Quantity: Incident Summary: PRIVATE CAR INTO RIDEAU RIVER & LEAKING GASOLINE, POLICE & REGION ON SITE. OTHER CAUSE (N.O.S.) Incident Cause: Incident Reason: UNKNOWN Nature of Impact: Water course or lake Receiving Medium: WATER Environmental Impact: POSSIBLE

#### <u>Site:</u> CARLTON UNIVERSITY RIDEAU RIVER, @ CARLTON UNIVERSITY OTTAWA CITY ON

Ref No.: 125916 Incident Dt: 5/4/1996 MOE Reported Dt: 5/4/1996 Contaminant Name: Contaminant Quantity: Incident Summary: CARLTON U.:INDOOR DIESEL TO SUMP & SMALL AMOUNT TO STORM SEWER: CLEANING Incident Cause: CONTAINER OVERFLOW Incident Reason: ERROR Nature of Impact: Water course or lake Receiving Medium: WATER Environmental Impact: NOT ANTICIPATED

### <u>Site:</u> RIDEAU RIVER PROVINCIAL PARK RIDEAU RIVER PROV. PARK OTTAWA CITY ON

Ref No.: 86720 Incident Dt: 6/9/1993 MOE Reported Dt: 6/9/1993 Contaminant Name: Contaminant Quantity: Incident Summary: RIDEAU R. PROV. PARK: SMALL AMOUNT OF 54PPM PCBTRANSFORMER OIL TO SOIL Incident Cause: COOLING SYSTEM LEAK Incident Reason: GASKET/JOINT Nature of Impact: Soil contamination Receiving Medium: LAND POSSIBLE Environmental Impact:

#### Site:

#### RIDEAU RIVER AT CUMMINGS BRIDGE<UNOFFICIAL> Ottawa ON

Ref No.:	6146-673QHT
Incident Dt:	11/25/2004
MOE Reported Dt:	11/25/2004
Contaminant Name:	OIL (PETROLEUM BASED, NOT SPECIFIED)
Contaminant Quantity:	
Incident Summary:	Oil Sheen on Rideau River
Incident Cause:	Unknown
Incident Reason:	Unknown - Reason not determined
Nature of Impact:	
Receiving Medium:	Water
Environmental Impact:	Not Anticipated

### <u>Site:</u> UNKNOWN RIDEAU RIVER AT BILLINGS BRIDGE OTTAWA CITY ON

Ref No.: 3861 Incident Dt: 5/12/1988 MOE Reported Dt: 5/12/1988 Contaminant Name: Contaminant Quantity: Incident Summary: FEDERAL PROPERTY-APPROX. 45 L PETROLEUM TO RIDEAU RIVER 05/12 UNKNOWN Incident Cause: UNKNOWN Incident Reason: Nature of Impact: WATER COURSE OR LAKE Receiving Medium: WATER POSSIBLE Environmental Impact:

#### <u>Site:</u> PRIVATE OWNER RIDEAU RIVER @ NESBITT CREEK MOONEYS BAY OTTAWA CITY ON

Ref No.:	41095
Incident Dt:	9/21/1990
MOE Reported Dt:	9/21/1990
Contaminant Name:	
Contaminant Quantity:	
Incident Summary:	OIL ENTERING RIDEAU RIVERDUE TO STORM RUN-OFF FROMPARKING AREA
Incident Cause:	OTHER CONTAINER LEAK
Incident Reason:	UNKNOWN
Nature of Impact:	Water course or lake
Receiving Medium:	WATER
Environmental Impact:	POSSIBLE

### <u>Site:</u> CONTRACTOR RIDEAU RIVER AT LANSDOWNE PARK OTTAWA CITY ON

Ref No.:94285Incident Dt:12/8/1993MOE Reported Dt:12/8/1993Contaminant Name:12/8/1993Contaminant Quantity:Incident Summary:Incident Summary:STAR CONIncident Cause:WASTEW

STAR CONSTRUCTION - SILT TO THE RIDEAU R. AT C WASTEWATER DISCHARGE TO WATERCOURSE

84 <u>erisinfo.com</u>| EcoLog ERIS Ltd. Order #: 20140829049 Phase I Environmental Site Assessment River Rd Earl Armstrong Rd Ottawa ON



Database: SPL

Database: SPL

Database: SPL Incident Reason: Nature of Impact: Receiving Medium: Environmental Impact: EQUIPMENT FAILURE Water course or lake WATER POSSIBLE

#### <u>Site:</u> UNKNOWN RIDEAU RIVER OTTAWA CITY ON

Database: SPL

Database:

SPL

Database:

SPL

Ref No.: Incident Dt:	20514 5/2/1989
MOE Reported Dt:	5/2/1989
Contaminant Name: Contaminant Quantity:	
Incident Summary: Incident Cause:	BACKENTRY - OIL FROM SEWER OUTFALL TO RIDEAU R(AMOUNT UNKNOWN) WASTEWATER DISCHARGE TO WATERCOURSE
Incident Reason:	UNKNOWN
Nature of Impact: Receiving Medium: Environmental Impact:	WATER NOT ANTICIPATED

#### <u>Site:</u> PRIVATE OWNER RIDEAU RIVER OTTAWA CITY ON

Ref No.: Incident Dt: MOE Reported Dt: Contaminant Name: Contaminant Quantity:	156424 5/14/1998 5/15/1998	
Incident Summary:	CARLETON UNIVERSITY: RIVER	SEWAGE BACKUP IN SANITARYSEWER - OVERFLOW TO
Incident Cause: Incident Reason: Nature of Impact: Receiving Medium: Environmental Impact:	WASTEWATER DISCHARG OTHER Water course or lake WATER POSSIBLE	E TO WATERCOURSE

#### <u>Site:</u> ONTARIO CLEAN WATER AGENCY RIDEAU RIVER OTTAWA CITY ON

Ref No.:	238255
Incident Dt:	9/5/2002
MOE Reported Dt:	9/5/2002
Contaminant Name:	
Contaminant Quantity:	
Incident Summary:	O.C.W.ABYPASS OF TREATED SEWAGE, MAINTENANCE.
Incident Cause:	WASTEWATER DISCHARGE TO WATERCOURSE
Incident Reason:	INTENTIONAL/PLANNED
Nature of Impact:	Water course or lake
Receiving Medium:	WATER
Environmental Impact:	POSSIBLE

<u>Site:</u> DUFRESNE PILING RIDEAU RIVER OTTAWA CITY ON		Database: SPL
Ref No.: Incident Dt:	91224 9/13/1993	
85 <u>erisinfo</u>	.com EcoLog ERIS Ltd.	Order #: 20140829049

Phase I Environmental Site Assessment River Rd Earl Armstrong Rd Ottawa ON

9/14/1993

MOE Reported Dt: Contaminant Name: Contaminant Quantity: Incident Summary: Incident Cause: Incident Reason: Nature of Impact: Receiving Medium: Environmental Impact:

DUFRENSE CONSTRUCTION-200L HYDRAULIC OIL TO RIVER, BOOMS INPLACE. PIPE/HOSE LEAK EQUIPMENT FAILURE Water course or lake WATER POSSIBLE

#### <u>Site:</u> Geo. W. Drummond Excavating Inc<UNOFFICIAL> Strandherd Dr and Temporary Ottawa ON

Ref No.:	6067-6EASVT
Incident Dt:	7/14/2005
MOE Reported Dt:	7/14/2005
Contaminant Name:	DIESEL FUEL
Contaminant Quantity:	unknown L
Incident Summary:	Ottawa: MVA 300 L diesel to road, cleaning
Incident Cause:	Overturn - Truck Or Trailer
Incident Reason:	
Nature of Impact:	Soil Contamination
Receiving Medium:	Land
Environmental Impact:	Not Anticipated

#### <u>Site:</u> MacEwen Petroleum Inc. Ottawa ON

Ref No.:	8700-8QT5DV
Incident Dt:	23-JAN-12
MOE Reported Dt:	23-JAN-12
Contaminant Name:	FUEL (N.O.S.)
Contaminant Quantity:	
Incident Summary:	MacEwen Fuels <54000L on board tanker in ditch, spill cont.
Incident Cause:	Overturn - Truck Or Trailer
Incident Reason:	Unknown - Reason not determined
Nature of Impact:	Soil Contamination
Receiving Medium:	Sewage - Municipal/Private and Commercial
Environmental Impact:	Confirmed

<u>Site:</u> ON				Database: WWIS
Well ID: Concession:	1523747	Lot: Concession Name:	025	
County: Easting Nad83:	OTTAWA-CARLETON	Municipality: Northing Nad83:	OTTAWA CITY	
Zone:	18	Utm Reliability:	unknown UTM	
Primary Water Use:	Industrial	Construction Date:	12-JUN-89	
Sec. Water Use:		Well Depth:	250 ft	
Pump Rate:	14 GPM	Static Water Level:	19 ft	
Flow Rate:		Clear/Cloudy:	CLOUDY	
Specific Capacity:		Final Well Status:	Water Supply	

Database: <mark>SPL</mark>

> Database: SPL

86

erisinfo.com | EcoLog ERIS Ltd. Order #: 20140829049 Phase I Environmental Site Assessment River Rd Earl Armstrong Rd Ottawa ON

Construction Method: Elevation (m): Depth to Bedrock: Water Type:	Air Precussion 32 FRESH	Flowing (y/n): Elevation Reliability: Overburden/Be drock: Casing Material:	N Bedrock FRESH, MINERIAL
Details Thickness: Material Colour: + Thickness: Material Colour:	GREY LIMESTONE, SHALY GREY CLAY	Original Depth: Material: Original Depth: Material:	250 ft 218 ft 32 ft 32 ft

#### OTTAWA ON

Well ID: Concession:	1536491 01	Lot: Concession Name:	010 RF
County: Easting Nad83:	OTTAWA-CARLETON	Municipality: Northing Nad83:	
Zone: Primary Water Use:		Utm Reliability: Construction Date:	unknown UTM 06-FEB-06
Sec. Water Use: Pump Rate:		Well Depth: Static Water Level:	
Flow Rate: Specific Capacity:		Clear/Cloudy: Final Well Status:	Abandoned-Other
Construction Method: Elevation (m):		Flowing (y/n): Elevation Reliability:	
Depth to Bedrock:		Overburden/Be drock:	No formation data
Water Type:		Casing Material:	

#### Site:

#### OTTAWA ON

Well ID: Concession:	7048804	Lot: Concession Name:		
County: Easting Nad83:	OTTAWA-CARLETON	Municipality: Northing Nad83:	OTTAWA CITY	
Zone:		Utm Reliability:	unknown UTM	
Primary Water Use:	Domestic	Construction Date:	24-AUG-07	
Sec. Water Use:		Well Depth:		
Pump Rate:		Static Water Level:		
Flow Rate:		Clear/Cloudy:		
Specific Capacity:		Final Well	Water Supply	
Specific Capacity.		Status:	Water Supply	
Construction Method: Elevation (m):	Other Method	Flowing (y/n): Elevation		

87

erisinfo.com | EcoLog ERIS Ltd. Order #: 2 Phase I Environmental Site Assessment River Rd Earl Armstrong Rd Ottawa ON

Order #: 20140829049

Database: WWIS

Database: WWIS

Depth to Bedrock:

Water Type:

<u>Site:</u>

#### Reliability: Overburden/Be drock: Casing Material:

	ON				WWIS
Well ID: Conces		1528229	Lot: Concession Name:	025	
County: Easting		OTTAWA-CARLETON	Name. Municipality: Northing Nad83:	GLOUCESTER TOWNSHIP	
Zone:		18	Utm Reliability:	unknown UTM	
	Water Use:	Domestic	Construction Date:	22-SEP-94	
Sec. Wa Pump R	ater Use: Rate:	6 GPM	Well Depth: Static Water Level:	100 ft 14 ft	
Flow Ra Specific	ate: Capacity:		Clear/Cloudy: Final Well Status:	CLOUDY Water Supply	
Constru Elevatio	ction Method: on (m):	Rotary (Air)	Flowing (y/n): Elevation Reliability:	Ν	
Depth to	o Bedrock:	13	Overburden/Be drock:	Bedrock	
Water T	уре:	FRESH	Casing Material:	FRESH	
Deta	ile				
Thickr	-	BROWN HARDPAN, BOULDERS, HARD	Original Depth: Material:	13 ft 13 ft	
+ Thickr	ness: ial Colour:	GREY LIMESTONE, SHALE, LAYERED	Original Depth: Material:	100 ft 87 ft	
+ Thickr		-			Database: WWIS
+ Thickr Mater	ial Colour:	-	Material: Lot: Concession		
+ Thickr Mater <u>Site:</u> Well ID:	ial Colour: ON sion:	LIMESTONE, SHALE, LAYERED	Material: Lot: Concession Name: Municipality: Northing	87 ft	
+ Thickr Mater Site: Well ID: Conces County: Easting Zone:	ial Colour: ON sion:	LIMESTONE, SHALE, LAYERED	Material: Lot: Concession Name: Municipality: Northing Nad83: Utm Reliability: Construction	87 ft 020	
+ Thickr Mater Site: Well ID: Conces County: Easting Zone: Primary	ial Colour: ON sion: Nad83: Water Use: ater Use:	1522704 OTTAWA-CARLETON	Material: Lot: Concession Name: Municipality: Northing Nad83: Utm Reliability: Construction Date: Well Depth: Static Water	87 ft 020 GLOUCESTER TOWNSHIP unknown UTM	
+ Thickr Mater Site: Well ID: Conces County: Easting Zone: Primary Sec. Wa Pump R Flow Ra	ial Colour: ON sion: Nad83: Water Use: ater Use: Pate:	1522704 OTTAWA-CARLETON 18 Domestic	Material: Lot: Concession Name: Municipality: Northing Nad83: Utm Reliability: Construction Date: Well Depth: Static Water Level: Clear/Cloudy: Final Well	87 ft 020 GLOUCESTER TOWNSHIP unknown UTM 23-SEP-88 59 ft	
+ Thickr Mater Site: Well ID: Conces County: Easting Zone: Primary Sec. Wa Pump R Flow Ra Specific	ial Colour: ON sion: Nad83: Water Use: ater Use: ate: Capacity: rction Method:	1522704 OTTAWA-CARLETON 18 Domestic	Material: Lot: Concession Name: Municipality: Northing Nad83: Utm Reliability: Construction Date: Well Depth: Static Water Level: Clear/Cloudy:	87 ft 020 GLOUCESTER TOWNSHIP unknown UTM 23-SEP-88 59 ft 10 ft CLOUDY	

88

Database:

Water Type:	FRESH	drock: Casing Material:	FRESH	
Details				
Thickness: Material Colour:	GREY LIMESTONE	Original Depth: Material:	59 ft 1 ft	
+ Thickness: Material Colour:	GREY CLAY	Original Depth: Material:	40 ft 30 ft	
+ Thickness: Material Colour:	GREY GRAVEL, SAND	Original Depth: Material:	58 ft 18 ft	
+ Thickness: Material Colour:	BROWN SAND	Original Depth: Material:	10 ft 10 ft	
<u>Site:</u> ON				Database: WWIS
Well ID:	1524118	Lot:	020	
Concession:		Concession	020	
County: Easting Nad83:	OTTAWA-CARLETON	Name: Municipality: Northing Nad83:	GLOUCESTER TOWNSHIP	
Zone: Primary Water Use:	18 Domestic	Utm Reliability: Construction Date:	unknown UTM 04-OCT-89	
Sec. Water Use: Pump Rate:	20 GPM	Well Depth: Static Water Level:	63 ft 8 ft	
Flow Rate: Specific Capacity:		Clear/Cloudy: Final Well	CLOUDY Recharge Well	
Construction Method: Elevation (m):	Air Precussion	Status: Flowing (y/n): Elevation	Ν	
Depth to Bedrock:	26	Reliability: Overburden/Be drock:	Bedrock	
Water Type:	FRESH	Casing Material:	FRESH	
Details				
Thickness: Material Colour: +	GREY CLAY	Original Depth: Material:	26 ft 26 ft	
' Thickness: Material Colour:	GREY LIMESTONE	Original Depth: Material:	63 ft 37 ft	
<u>Site:</u> ON				Database: WWIS
Well ID: Concession:	1522715	Lot: Concession	012	
County: Easting Nad83:	OTTAWA-CARLETON	Name: Municipality: Northing	GLOUCESTER TOWNSHIP	
Zone: Primary Water Use:	18 Domestic	Nad83: Utm Reliability: Construction Date:	unknown UTM 17-AUG-88	

89

erisinfo.comEcoLog ERIS Ltd.Order #: 2Phase I Environmental Site AssessmentRiver Rd Earl Armstrong Rd Ottawa ON

Order #: 20140829049

Sec. Water Use:		Well Depth:	63 ft
Pump Rate:	40 GPM	Static Water Level:	30 ft
Flow Rate:		Clear/Cloudy:	CLOUDY
Specific Capacity:		Final Well Status:	Water Supply
Construction Method: Elevation (m):	Air Precussion	Flowing (y/n): Elevation Reliability:	Ν
Depth to Bedrock:	52	Overburden/Be drock:	Bedrock
Water Type:	FRESH	Casing Material:	FRESH, MINERIAL
Details			
Thickness:	GREY	Original Depth:	63 ft
Material Colour: +	LIMESTONE, FRACTURED	Material:	11 ft
+ Thickness:	GREY	Original Depth:	43 ft
Material Colour:	CLAY	Material:	43 ft
, Thickness:	GREY	Original Depth:	52 ft
Material Colour:	HARDPAN, STONES	Material:	9 ft

## Site:

\_

ΟΝ

Database: WWIS

Well ID: Concession:	1523196	Lot: Concession	012	
County: Easting Nad83:	OTTAWA-CARLETON	Name: Municipality: Northing	NEPEAN TOWNSHIP	
Zone: Primary Water Use:	18	Nad83: Utm Reliability: Construction Date:	unknown UTM 15-JUL-88	
Sec. Water Use: Pump Rate:	20 GPM	Well Depth: Static Water Level:	78 ft 8 ft	
Flow Rate: Specific Capacity:		Clear/Cloudy: Final Well Status:	CLEAR	
Construction Method: Elevation (m):	Air Precussion	Flowing (y/n): Elevation Reliability:	Ν	
Depth to Bedrock:	8	Overburden/Be drock:	Bedrock	
Water Type:	FRESH	Casing Material:	FRESH, MINERIAL	
Details				
Thickness: Material Colour: +	BROWN CLAY, FILL, PACKED	Original Depth: Material:	8 ft 8 ft	
Thickness: Material Colour:	GREY LIMESTONE, SANDSTONE, HARD	Original Depth: Material:	78 ft 70 ft	
<u>Site:</u> ON				Database: WWIS
Well ID: Concession:	1528551	Lot: Concession	025	
	.com EcoLog ERIS Ltd.		Order #: 2	0140829049

Phase I Environmental Site Assessment River Rd Earl Armstrong Rd Ottawa ON

		N (	
County: Easting Nad83:	OTTAWA-CARLETON	Name: Municipality: Northing Nad83:	NEPEAN TOWNSHIP
Zone:	18		
		Utm Reliability:	unknown UTM
Primary Water Use:	Domestic	Construction	20-JUN-95
		Date:	
Sec. Water Use:		Well Depth:	83 ft
Pump Rate:	15 GPM	Static Water	48 ft
,		Level:	
Flow Rate:		Clear/Cloudy:	CLOUDY
		Final Well	Water Supply
Specific Capacity:			Water Supply
		Status:	
Construction Method:	Air Precussion	Flowing (y/n):	Ν
Elevation (m):		Elevation	
		Reliability:	
Depth to Bedrock:	71	Overburden/Be	Bedrock
		drock:	200.000
Mator Tupo:	Not stated	Casing	FRESH, MINERIAL
Water Type:	NUI SIAIEU		FRESH, MIINERIAL
		Material:	
Details			
Thickness:	GREY	Original Depth:	71 ft
Material Colour:	CLAY, TOPSOIL	Material:	71 ft
+		matonali	7.1.10
Thickness:	GREY	Original Depth:	83 ft
	-	Material:	
Material Colour:	LIMESTONE, FRACTURED	Material	12 ft
Site:			
ON			
Well ID:	1530915	Lot:	012
Concession:		Concession	Ĺ
		Name:	
Country	OTTAWA-CARLETON		GLOUCESTER TOWNSHIP
County:	UTTAWA-CARLETON	Municipality:	GLOUCESTER TOWNSHIP
Easting Nad83:		Northing	
		Nad83:	
Zone:	18	Utm Reliability:	unknown UTM
Primary Water Use:	Domestic	Construction	15-OCT-99
		Date:	
Sec. Water Use:		Well Depth:	60 ft
	20 CDM		
Pump Rate:	28 GPM	Static Water	21 ft
		Level:	
			A. A. B.

Flow Rate: Specific Capacity:

Depth to Bedrock:

Construction Method: Air Precussion Elevation (m):

45

Water Type: FRESH

--- Details ---Thickness: Material Colour: GRAVEL, BOULDERS + Thickness: GREY Material Colour: LIMESTONE + Thickness:

Thickness: Material Colour:

91

erisinfo.com EcoLog ERIS Ltd.

CLAY

Phase I Environmental Site Assessment River Rd Earl Armstrong Rd Ottawa ON

CLOUDY

Bedrock

45 ft

31 ft

60 ft

15 ft

14 ft

14 ft

FRESH, MINERIAL

Order #: 20140829049

Ν

Water Supply

Clear/Cloudy:

Flowing (y/n):

Overburden/Be

Original Depth:

Original Depth:

Original Depth:

Final Well

Elevation Reliability:

Status:

drock:

Casing

Material:

Material:

Material:

Material:

Database:

#### Site:

ON

Database: **WWIS** 

Well ID: Concession:	1535508	Lot: Concession Name:	012
County: Easting Nad83:	OTTAWA-CARLETON	Municipality: Northing Nad83:	OTTAWA CITY
Zone:		Utm Reliability:	40.1111/05
Primary Water Use:		Construction Date:	10-MAY-05
Sec. Water Use:		Well Depth:	
Pump Rate:		Static Water	
		Level:	
Flow Rate: Specific Capacity:		Clear/Cloudy: Final Well	
opcome capacity.		Status:	
Construction Method:	Other Method	Flowing (y/n):	
Elevation (m):		Elevation Reliability:	
Depth to Bedrock:		Overburden/Be	No formation data
		drock:	
Water Type:		Casing	
		Material:	

## Site:

ON

Well ID: 1520054 012 Lot: Concession Concession: Name: County: OTTAWA-CARLETON Municipality: NEPEAN TOWNSHIP Easting Nad83: Northing Nad83: Zone: 18 Utm Reliability: unknown UTM Primary Water Use: Domestic Construction 08-JUL-85 Date: Sec. Water Use: Well Depth: 75 ft Pump Rate: 50 GPM Static Water 0 ft Level: Flow Rate: Clear/Cloudy: CLEAR Specific Capacity: Final Well Water Supply Status: Construction Method: Rotary (Air) Flowing (y/n): Ν Elevation (m): Elevation Reliability: Overburden/Be Depth to Bedrock: 60 Bedrock drock: FRESH FRESH Water Type: Casing Material: --- Details ---Thickness: GREY Original Depth: 75 ft Material Colour: LIMESTONE, ROCK, HARD Material: 7 ft Thickness: Original Depth: 1 ft BROWN Material Colour: FILL, LOOSE, PACKED Material: 1 ft

## 92

Thickness:

erisinfo.com | EcoLog ERIS Ltd.

BROWN

Order #: 20140829049 Phase I Environmental Site Assessment River Rd Earl Armstrong Rd Ottawa ON

2 ft

Original Depth:

Database: **WWIS** 

Material Colour: +	SILT, SAND, PACKED	Material:	1 ft
Thickness: Material Colour: +	BROWN CLAY, PACKED	Original Depth: Material:	14 ft 12 ft
Thickness: Material Colour: +	GREY CLAY, BOULDERS, CEMENTED	Original Depth: Material:	60 ft 46 ft
Thickness: Material Colour:	GREY ROCK, GRAVEL, FRACTURED	Original Depth: Material:	68 ft 8 ft

Database: WWIS

ON				WWIS
Well ID: Concession:	1524120	Lot: Concession	020	
County: Easting Nad83:	OTTAWA-CARLETON	Name: Municipality: Northing Nad83:	GLOUCESTER TOWNSHIP	
Zone: Primary Water Use:	18 Domestic	Utm Reliability: Construction Date:	unknown UTM 04-OCT-89	
Sec. Water Use: Pump Rate:	20 GPM	Well Depth: Static Water Level:	63 ft 8 ft	
Flow Rate: Specific Capacity:		Clear/Cloudy: Final Well Status:	CLOUDY Water Supply	
Construction Method: Elevation (m):	Air Precussion	Flowing (y/n): Elevation Reliability:	Ν	
Depth to Bedrock:	27	Overburden/Be drock:	Bedrock	
Water Type:	FRESH	Casing Material:	FRESH, MINERIAL	
Details				
Thickness:	GREY	Original Depth:	27 ft	
Material Colour: +	CLAY	Material:	27 ft	
Thickness:	GREY	Original Depth:	63 ft	
Material Colour:	LIMESTONE	Material:	36 ft	
<u>Site:</u> ON				Database: WWIS

Well ID: Concession:	1527942	Lot: Concession Name:	020
County: Easting Nad83:	OTTAWA-CARLETON	Name. Municipality: Northing Nad83:	NEPEAN TOWNSHIP
Zone:	18	Utm Reliability:	unknown UTM
Primary Water Use:		Construction	03-JUN-94
		Date:	
Sec. Water Use:		Well Depth:	97 ft
Pump Rate:	25 GPM	Static Water	4 ft
		Level:	
Flow Rate:		Clear/Cloudy:	CLOUDY
Specific Capacity:		Final Well	
		Status:	
Construction Method:	Not Known	Flowing (y/n):	Ν
93 <u>erisinfo</u>	<u>b.com</u> EcoLog ERIS Ltd.		Order #: 20140829049

erisinfo.com | EcoLog ERIS Ltd. Order #: 2 Phase I Environmental Site Assessment River Rd Earl Armstrong Rd Ottawa ON

Elevation (m): Depth to Bedrock: Water Type:	16 FRESH	Elevation Reliability: Overburden/Be drock: Casing Material:	Bedrock FRESH, MINERIAL	
Details Thickness: Material Colour: + Thickness: Material Colour: + Thickness: Material Colour:	BLACK LIMESTONE GREY CLAY, BOULDERS, PACKED GREY LIMESTONE	Original Depth: Material: Original Depth: Material: Original Depth: Material:	97 ft 27 ft 16 ft 16 ft 70 ft 54 ft	
<u>Site:</u> ON				Database: WWIS
Well ID: Concession:	1534331	Lot: Concession Name:	020 OF	
County: Easting Nad83:	OTTAWA-CARLETON	Name. Municipality: Northing Nad83:	GLOUCESTER TOWNSHIP	
Zone: Primary Water Use: Sec. Water Use:	18 Domestic	Utm Reliability: Construction Date: Well Depth:	unknown UTM 25-SEP-03	
Pump Rate:		Static Water Level: Clear/Cloudy:		
Specific Capacity: Construction Method:	Not Known	Final Well Status: Flowing (y/n):	Abandoned-Other	
Elevation (m):		Elevation Reliability:		
Depth to Bedrock: Water Type:		Overburden/Be drock: Casing Material:	No formation data	
		material.		

C:	4-	
51	те	
		-

ΟΝ

## Database: WWIS

Order #: 20140829049

Well ID:	1525335	Lot:	020
Concession:		Concession	
		Name:	
County:	OTTAWA-CARLETON	Municipality:	GLOUCESTER TOWNSHIP
Easting Nad83:		Northing	
		Nad83:	
Zone:	18	Utm Reliability:	unknown UTM
Primary Water Use:	Domestic	Construction	06-DEC-90
-		Date:	
Sec. Water Use:		Well Depth:	55 ft
Pump Rate:	10 GPM	Static Water	20 ft
		Level:	
Flow Rate:		Clear/Cloudy:	CLEAR
Specific Capacity:		Final Well	Water Supply
, ,		Status:	

erisinfo.com | EcoLog ERIS Ltd. Order #: 2 Phase I Environmental Site Assessment River Rd Earl Armstrong Rd Ottawa ON

94

Construction Method: Elevation (m): Depth to Bedrock:	Rotary (Air) 48	Flowing (y/n): Elevation Reliability: Overburden/Be drock:	N Bedrock
Water Type:	FRESH	Casing Material:	FRESH
Details			
Thickness:		Original Depth:	14 ft
Material Colour: +	CLAY	Material:	14 ft
Thickness:		Original Depth:	30 ft
Material Colour: +	HARDPAN	Material:	16 ft
Thickness:		Original Depth:	48 ft
Material Colour: +	GRAVEL, SAND	Material:	18 ft
Thickness:		Original Depth:	55 ft
Material Colour:	LIMESTONE	Material:	7 ft

ΟΝ

\_

Database: WWIS

Well ID: Concession:	1531525 01	Lot: Concession	011
County: Easting Nad83:	OTTAWA-CARLETON	Name: Municipality: Northing Nad83:	GLOUCESTER TOWNSHIP
Zone: Primary Water Use:	18 Domestic	Utm Reliability: Construction Date:	unknown UTM 13-SEP-00
Sec. Water Use: Pump Rate:	15 GPM	Well Depth: Static Water Level:	122 ft 42 ft
Flow Rate: Specific Capacity:		Clear/Cloudy: Final Well Status:	CLOUDY Water Supply
Construction Method: Elevation (m):	Rotary (Air)	Flowing (y/n): Elevation Reliability:	Ν
Depth to Bedrock:	71	Overburden/Be drock:	Bedrock
Water Type:	Not stated	Casing Material:	FRESH
Details		Original Darth	20.4
Thickness: Material Colour: +	GREY CLAY	Original Depth: Material:	30 ft 30 ft
Thickness: Material Colour:	GREY SAND, BOULDERS	Original Depth: Material:	71 ft 41 ft
+ Thickness: Material Colour:	GREY LIMESTONE	Original Depth: Material:	122 ft 51 ft
<u>Site:</u> ON			Database: WW/S
Well ID: Concession:	1534269	Lot: Concession	011
95 <u>erisinfo</u>	.com EcoLog ERIS Ltd.		Order #: 20140829049

Phase I Environmental Site Assessment River Rd Earl Armstrong Rd Ottawa ON

County: Easting Nad83:	OTTAWA-CARLETON	Name: Municipality: Northing Nad83:	NEPEAN TOWNSHIP
Zone:	18	Utm Reliability:	unknown UTM
Primary Water Use:	Not Used	Construction	26-SEP-03
Sec. Water Use: Pump Rate:		Date: Well Depth: Static Water Level:	
Flow Rate:		Clear/Cloudy:	
Specific Capacity:		Final Well Status:	Not A Well
Construction Method: Elevation (m):	Other Method	Flowing (y/n): Elevation Reliability:	
Depth to Bedrock:		Overburden/Be drock:	No formation data
Water Type:		Casing Material:	

ΟΝ

Database: WWIS

	96         erisinfo.com         EcoLog ERIS Ltd.         Order #: 20140829049           Phase I Environmental Site Assessment         River Rd Earl Armstrong Rd Ottawa ON			
Well ID:	1527659	Lot:	022	
<u>Site:</u> ON			Database: WWIS	
+ Thickness: Material Colour:	GREY HARDPAN, GRAVEL	Original Depth: Material:	50 ft 5 ft	
+ Thickness: Material Colour: +	GREY HARDPAN	Original Depth: Material:	45 ft 10 ft	
Details Thickness: Material Colour:	GREY CLAY, STONES	Original Depth: Material:	35 ft 35 ft	
Water Type:	FRESH	drock: Casing Material:	FRESH	
Construction Method: Elevation (m): Depth to Bedrock:	Air Precussion	Flowing (y/n): Elevation Reliability: Overburden/Be	N Overburden	
Flow Rate: Specific Capacity:		Level: Clear/Cloudy: Final Well Status:	CLOUDY Water Supply	
Sec. Water Use: Pump Rate:	20 GPM	Date: Well Depth: Static Water	50 ft 30 ft	
Zone: Primary Water Use:	18 Domestic	Nad83: Utm Reliability: Construction	unknown UTM 19-DEC-88	
Concession: County: Easting Nad83:	OTTAWA-CARLETON	Concession Name: Municipality: Northing	NEPEAN TOWNSHIP	
Well ID:	1523111	Lot:	022	

Concession:		Concession Name:	
County: Easting Nad83:	OTTAWA-CARLETON	Municipality: Northing Nad83:	GLOUCESTER TOWNSHIP
Zone:	18	Utm Reliability:	unknown UTM
Primary Water Use:	Domestic	Construction Date:	27-NOV-93
Sec. Water Use:		Well Depth:	75 ft
Pump Rate:	30 GPM	Static Water Level:	22 ft
Flow Rate:		Clear/Cloudy:	
Specific Capacity:		Final Well	Water Supply
		Status:	
Construction Method: Elevation (m):	Cable Tool	Flowing (y/n): Elevation Reliability:	Ν
Depth to Bedrock:	24	Overburden/Be drock:	Bedrock
Water Type:	FRESH	Casing Material:	FRESH
Details			
Thickness:	BROWN	Original Depth:	24 ft
Material Colour: +	SAND, GRAVEL, STONES	Material:	24 ft
Thickness:	GREY	Original Depth:	75 ft
Material Colour:	LIMESTONE, ROCK, HARD	Material:	51 ft

## Site:

ON

Database: WWIS

0/1			
Well ID: Concession:	1521468	Lot: Concession	022
		Name:	
County: Easting Nad83:	OTTAWA-CARLETON	Municipality: Northing Nad83:	GLOUCESTER TOWNSHIP
Zone:	18	Utm Reliability:	unknown UTM
Primary Water Use:	Domestic	Construction	30-APR-87
Thinary Water Ose.	Domestic	Date:	30-AI 10-07
Sec. Water Use:		Well Depth:	125 ft
Pump Rate:	10 GPM	Static Water	15 ft
Fump Nate.	10 GFM	Level:	1511
Flow Rate:		Clear/Cloudy:	CLEAR
Specific Capacity:		Final Well	Water Supply
Specific Capacity.		Status:	Water Supply
Construction Method:	Air Precussion	Flowing (y/n):	Ν
Elevation (m):	All Trecussion	Elevation	IN
Elevation (m).		Reliability:	
Depth to Bedrock:	56	Overburden/Be	Bedrock
Deptil to Bedrock.	30	drock:	Dedrock
Water Type:	FRESH	Casing	FRESH, MINERIAL
Water Type.	TREON	Material:	
		material.	
Details			
Thickness:	GREY	Original Depth:	50 ft
Material Colour:		Material:	15 ft
	HARDPAN, BOULDERS, PACKED	Malenal.	15 11
+ Thickness:	GREY	Original Depth:	56 ft
Material Colour:	SAND, GRAVEL	Material:	6 ft
	SAND, GRAVEL	พิลเษาลา.	011
+ Thickness:	GREY	Original Donth:	35 ft
THICKNESS.	GREI	Original Depth:	50 H
97 erisinfo	com Ecol og EPIS I td		Order #: 20140829049
	.com EcoLog ERIS Ltd.		

erisinfo.com | EcoLog ERIS Ltd. Order #: 2 Phase I Environmental Site Assessment River Rd Earl Armstrong Rd Ottawa ON

Material Colour:	CLAY, PACKED	Material:	18 ft
Thickness: Material Colour:	BROWN CLAY, PACKED	Original Depth: Material:	17 ft 17 ft
+ Thickness: Material Colour:	GREY SANDSTONE, HARD	Original Depth: Material:	125 ft 69 ft

ΟΝ

Database: WWIS

•			
Well ID: Concession:	1519738	Lot: Concession Name:	021
County: Easting Nad83:	OTTAWA-CARLETON	Municipality: Northing Nad83:	NEPEAN TOWNSHIP
Zone:	18	Utm Reliability:	unknown UTM
Primary Water Use:	Domestic	Construction Date:	03-JUN-85
Sec. Water Use: Pump Rate:	10 GPM	Well Depth: Static Water Level:	165 ft
Flow Rate:		Clear/Cloudy:	CLOUDY
Specific Capacity:		Final Well	Water Supply
Construction Method: Elevation (m):	Air Precussion	Flowing (y/n): Elevation Reliability:	Ν
Depth to Bedrock:	112	Overburden/Be drock:	Bedrock
Water Type:	FRESH	Casing Material:	FRESH, MINERIAL
Details			
Thickness:	GREY	Original Depth:	112 ft
Material Colour:	HARDPAN, STONES	Material:	24 ft
+			
Thickness:	GREY	Original Depth:	165 ft
Material Colour:	LIMESTONE	Material:	53 ft
+		<b>.</b>	
Thickness:	GREY	Original Depth:	88 ft
Material Colour:	CLAY	Material:	88 ft

## <u>Site:</u>

ON

Well ID: Concession:	1519741	Lot: Concession Name:	021
County: Easting Nad83:	OTTAWA-CARLETON	Name. Municipality: Northing Nad83:	NEPEAN TOWNSHIP
Zone:	18	Utm Reliability:	unknown UTM
Primary Water Use:	Domestic	Construction	16-MAY-85
-		Date:	
Sec. Water Use:		Well Depth:	84 ft
Pump Rate:	30 GPM	Static Water	O ft
		Level:	
Flow Rate:		Clear/Cloudy:	CLEAR
Specific Capacity:		Final Well	Water Supply
		Status:	
Construction Method:	Cable Tool	Flowing (y/n):	Ν
98 <u>erisinfo</u>	.com EcoLog ERIS Ltd.		Order #: 20140829049

erisinfo.comEcoLog ERIS Ltd.Order #: 2Phase I Environmental Site AssessmentRiver Rd Earl Armstrong Rd Ottawa ON

Database: WWIS

Elevation (m):		Elevation Reliability:	
Depth to Bedrock:	81	Overburden/Be drock:	Bedrock
Water Type:	FRESH	Casing Material:	FRESH, MINERIAL
Details			
Thickness:	BROWN	Original Depth:	16 ft
Material Colour:	CLAY, PACKED	Material:	16 ft
+			
Thickness:	BLUE	Original Depth:	65 ft
Material Colour:	CLAY, LOOSE	Material:	49 ft
+			
Thickness:	GREY	Original Depth:	81 ft
Material Colour:	SAND, GRAVEL, BOULDERS	Material:	16 ft
+			
Thickness:	GREY	Original Depth:	84 ft
Material Colour:	LIMESTONE	Material:	3 ft

Site:

ON

## Database: WWIS

Well ID:	1531407	Lot:	021	
<u>Site:</u> ON				Database: WWIS
Thickness: Material Colour:	GREY LIMESTONE	Original Depth: Material:	55 ft 17 ft	
Details Thickness: Material Colour: +	GREY CLAY	Original Depth: Material:	38 ft 38 ft	
Water Type:	FRESH	Casing Material:	FRESH	
Depth to Bedrock:	38	Renability. Overburden/Be drock:	Bedrock	
Construction Method: Elevation (m):	Air Precussion	Flowing (y/n): Elevation Reliability:	Ν	
Flow Rate: Specific Capacity:		Clear/Cloudy: Final Well Status:	CLOUDY Water Supply	
Sec. Water Use: Pump Rate:	12 GPM	Date. Well Depth: Static Water Level:	55 ft 18 ft	
Zone: Primary Water Use:	18 Domestic	Utm Reliability: Construction Date:	unknown UTM 10-SEP-79	
County: Easting Nad83:	OTTAWA-CARLETON	Municipality: Northing Nad83:	GLOUCESTER TOWNSHIP	
Well ID: Concession:	1517130	Lot: Concession Name:	011	

Well ID: Concession:	1531407 01	Lot: Concession Name:	021 CON
County: Easting Nad83:	OTTAWA-CARLETON	Name. Municipality: Northing Nad83:	GLOUCESTER TOWNSHIP

99

erisinfo.comEcoLog ERIS Ltd.Order #: 20140829049Phase I Environmental Site AssessmentRiver Rd Earl Armstrong Rd Ottawa ON

Zone: Primary Water Use:	18 Domestic	Utm Reliability: Construction Date:	unknown UTM 27-SEP-00
Sec. Water Use: Pump Rate:	6 GPM	Well Depth: Static Water Level:	150 ft 32 ft
Flow Rate: Specific Capacity:		Clear/Cloudy: Final Well Status:	CLOUDY Water Supply
Construction Method: Elevation (m):	Rotary (Air)	Flowing (y/n): Elevation Reliability:	Ν
Depth to Bedrock:	0	Overburden/Be drock:	Overburden below Bedrock
Water Type:	Not stated	Casing Material:	FRESH, MINERIAL
Details			
Thickness: Material Colour: +	BROWN LIMESTONE	Original Depth: Material:	12 ft 12 ft
+ Thickness: Material Colour: +	GREY LIMESTONE, HARD	Original Depth: Material:	150 ft 92 ft
Thickness: Material Colour: +	GREY SAND, STONES	Original Depth: Material:	58 ft 26 ft
Thickness: Material Colour:	BROWN CLAY, SANDY	Original Depth: Material:	32 ft 20 ft

ΟΝ

# Database: WWIS

Well ID: Concession:	1520631	Lot: Concession	023
County: Easting Nad83:	OTTAWA-CARLETON	Name: Municipality: Northing Nad83:	GLOUCESTER TOWNSHIP
Zone:	18	Utm Reliability:	unknown UTM
Primary Water Use:	Domestic	Construction Date:	05-MAY-86
Sec. Water Use:		Well Depth:	63 ft
Pump Rate:	20 GPM	Static Water Level:	10 ft
Flow Rate:		Clear/Cloudy:	CLOUDY
Specific Capacity:		Final Well	Water Supply
Construction Method: Elevation (m):	Air Precussion	Flowing (y/n): Elevation Reliability:	Ν
Depth to Bedrock:	19	Overburden/Be drock:	Bedrock
Water Type:	FRESH	Casing Material:	FRESH, MINERIAL
Details			
Thickness:	GREY	Original Depth:	15 ft
Material Colour: +	CLAY	Material:	15 ft
Thickness:	GREY	Original Depth:	19 ft
Material Colour: +	HARDPAN, STONES	Material:	4 ft

100

erisinfo.com | EcoLog ERIS Ltd. Order #: 2 Phase I Environmental Site Assessment River Rd Earl Armstrong Rd Ottawa ON

Thickness: Material Colour:	GREY LIMESTONE	Original Depth: Material:	63 ft 44 ft	
<u>Site:</u> ON				Database: WWIS
Well ID: Concession:	1534384	Lot: Concession Name:	024	
County: Easting Nad83:	OTTAWA-CARLETON	Municipality: Northing Nad83:	NEPEAN TOWNSHIP	
Zone:	18	Utm Reliability:	unknown UTM	
Primary Water Use:	Not Used	Construction Date:	22-NOV-03	
Sec. Water Use:		Well Depth:		
Pump Rate:		Static Water Level:		
Flow Rate:		Clear/Cloudy:		
Specific Capacity:		Final Well	Abandoned-Other	
Construction Method:	Other Method	Status: Flowing (y/n):		
Elevation (m):		Elevation		
Depth to Bedrock:		Reliability: Overburden/Be drock:	No formation data	
Water Type:		Casing Material:		
<u>Site:</u> ON				Database: WWIS
Well ID:	1530764	l ot:	024	

Well ID: Concession:	1530764	Lot: Concession Name:	024
County: Easting Nad83:	OTTAWA-CARLETON	Municipality: Northing Nad83:	GLOUCESTER TOWNSHIP
Zone: Primary Water Use:	18	Utm Reliability: Construction Date:	unknown UTM 17-JUL-99
Sec. Water Use: Pump Rate:		Well Depth: Static Water Level:	
Flow Rate: Specific Capacity:		Clear/Cloudy: Final Well Status:	
Construction Method: Elevation (m):	Not Known	Flowing (y/n): Elevation Reliability:	
Depth to Bedrock:		Overburden/Be drock:	No formation data
Water Type:		Casing Material:	

<u>Site:</u> ON	,			Database: WWIS
Well ID: Concession:	1528230	Lot: Concession	025	
101	erisinfo.com EcoLog ERIS Ltd. Phase I Environmental Site Assessment	River Rd Earl Ar	mstrong Rd	Order #: 20140829049 Ottawa ON

County: Easting Nad83:	OTTAWA-CARLETON	Name: Municipality: Northing Nad83:	GLOUCESTER TOWNSHIP
Zone: Primary Water Use:	18 Industrial	Utm Reliability: Construction Date:	unknown UTM 13-SEP-94
Sec. Water Use: Pump Rate:	5 GPM	Well Depth: Static Water Level:	103 ft 14 ft
Flow Rate: Specific Capacity:		Clear/Cloudy: Final Well Status:	CLEAR Water Supply
Construction Method: Elevation (m):	Rotary (Air)	Flowing (y/n): Elevation Reliability:	Ν
Depth to Bedrock:	8	Overburden/Be drock:	Bedrock
Water Type:	FRESH	Casing Material:	FRESH, MINERIAL
Details			
Thickness: Material Colour:	GREY HARDPAN, BOULDERS, PACKED	Original Depth: Material:	8 ft 6 ft
+ Thickness: Material Colour:	GREY SHALE, LAYERED, POROUS	Original Depth: Material:	11 ft 3 ft
+ Thickness: Material Colour:	GREY SHALE, SOFT	Original Depth: Material:	103 ft 92 ft
+ Thickness: Material Colour:	GREY STONES, PACKED, HARD	Original Depth: Material:	2 ft 2 ft

ΟΝ

Database: WWIS

Well ID: Concession:	1517129	Lot: Concession	024
County: Easting Nad83:	OTTAWA-CARLETON	Name: Municipality: Northing Nad83:	GLOUCESTER TOWNSHIP
Zone:	18	Utm Reliability:	unknown UTM
Primary Water Use:	Domestic	Construction Date:	14-JUN-79
Sec. Water Use:		Well Depth:	60 ft
Pump Rate:	20 GPM	Static Water Level:	15 ft
Flow Rate:		Clear/Cloudy:	CLOUDY
Specific Capacity:		Final Well	Water Supply
Construction Method: Elevation (m):	Air Precussion	Flowing (y/n): Elevation Reliability:	Ν
Depth to Bedrock:	45	Overburden/Be drock:	Bedrock
Water Type:	FRESH	Casing Material:	FRESH
Details			
Thickness:	GREY	Original Depth:	45 ft
Material Colour:	HARDPAN	Material:	10 ft

102

erisinfo.comEcoLog ERIS Ltd.Order #: 2Phase I Environmental Site AssessmentRiver Rd Earl Armstrong Rd Ottawa ON

Thickness: Material Colour:	GREY LIMESTONE	Original Depth: Material:	60 ft 15 ft
+ Thickness: Material Colour:	GREY CLAY	Original Depth: Material:	35 ft 35 ft

ΟΝ

#### Database: WWIS

Well ID: Concession: County:	1522184 OTTAWA-CARLETON	Lot: Concession Name: Municipality:	025 GLOUCESTER TOWNSHIP
Easting Nad83:		Northing Nad83:	
Zone:	18	Utm Reliability:	unknown UTM
Primary Water Use:	Domestic	Construction Date:	08-DEC-87
Sec. Water Use:		Well Depth:	60 ft
Pump Rate:	20 GPM	Static Water Level:	15 ft
Flow Rate:		Clear/Cloudy:	CLEAR
Specific Capacity:		Final Well Status:	Water Supply
Construction Method: Elevation (m):	Air Precussion	Flowing (y/n): Elevation Reliability:	Ν
Depth to Bedrock:	23	Overburden/Be drock:	Bedrock
Water Type:	FRESH	Casing Material:	FRESH, MINERIAL
Details			
Thickness:	BROWN	Original Depth:	14 ft
Material Colour:	CLAY, PACKED	Material:	14 ft
+			
Thickness:	GREY	Original Depth:	23 ft
Material Colour:	CLAY, BOULDERS	Material:	9 ft
+			00 (
Thickness:	GREY	Original Depth:	60 ft
Material Colour:	LIMESTONE, MEDIUM-GRAINED	Material:	37 ft

## <u>Site:</u>

#### OTTAWA ON

Well ID: Concession:	7150705	Lot: Concession Name:	
County: Easting Nad83:	OTTAWA-CARLETON	Municipality: Northing Nad83:	OTTAWA CITY
Zone:		Utm Reliability:	unknown UTM
Primary Water Use:		Construction Date:	16-JUL-10
Sec. Water Use:		Well Depth:	m
Pump Rate:		Static Water	
		Level:	
Flow Rate:		Clear/Cloudy:	
Specific Capacity:		Final Well	Abandoned-Other
		Status:	
Construction Method:		Flowing (y/n):	
Elevation (m):		Elevation	

103

erisinfo.comEcoLog ERIS Ltd.Order #: 2Phase I Environmental Site AssessmentRiver Rd Earl Armstrong Rd Ottawa ON

Order #: 20140829049

Database: WWIS

#### Depth to Bedrock:

Water Type:

--- Details ---Thickness: Material Colour:

ON

#### <u>Site:</u>

Reliability: Overburden/Be drock: Casing Material:

Original Depth: m Material: m

Database:

**WWIS** 

-			
Well ID: Concession:	1525383	Lot: Concession	025 RF
County: Easting Nad83:	OTTAWA-CARLETON	Name: Municipality: Northing	NEPEAN TOWNSHIP
Zone: Primary Water Use:	18 Domestic	Nad83: Utm Reliability: Construction	unknown UTM 11-MAR-91
Sec. Water Use:		Date: Well Depth:	175 ft
Pump Rate: Flow Rate:	6 GPM	Static Water Level: Clear/Cloudy:	20 ft CLEAR
Specific Capacity:		Final Well Status:	Water Supply
Construction Method: Elevation (m):	Air Precussion	Flowing (y/n): Elevation Reliability:	Ν
Depth to Bedrock:	52	Overburden/Be drock:	Bedrock
Water Type:	Not stated	Casing Material:	FRESH, MINERIAL
Details			
Thickness:	BROWN	Original Depth:	8 ft
Material Colour:	SAND, DRY	Material:	8 ft
Thickness: Material Colour:	GREY CLAY, STICKY	Original Depth: Material:	43 ft 35 ft
+ Thickness: Material Colour:	GREY SAND, WATER-BEARING	Original Depth: Material:	52 ft 9 ft
+ Thickness: Material Colour:	GREY LIMESTONE	Original Depth: Material:	120 ft 68 ft
+ Thickness: Material Colour:	GREY SANDSTONE	Original Depth: Material:	175 ft 55 ft

# Appendix: Database Descriptions

Ecolog Environmental Risk Information Services Ltd can search the following databases. The extent of Historical information varies with each database and current information is determined by what is publicly available to Ecolog ERIS at the time of update. <u>Note</u>: Databases denoted with " \* " indicates that the database will no longer be updated. See the individual database description for more information.

#### Abandoned Aggregate Inventory:

The MAAP Program maintains a database of all abandoned pits and quarries. Please note that the database is only referenced by lot and concession and city/town location. The database provides information regarding the location, type, size, land use, status and general comments.\*

Government Publication Date: Sept 2002\*

#### Aggregate Inventory:

The Ontario Ministry of Natural Resources maintains a database of all active pits and quarries. The database provides information regarding the registered owner/operator, location name, operation type, approval type, and maximum annual tonnage.

Government Publication Date: Up to Aug 2012

#### Abandoned Mine Information System:

The Abandoned Mines Information System contains data on known abandoned and inactive mines located on both Crown and privately held lands. The information was provided by the Ministry of Northern Development and Mines (MNDM), with the following disclaimer: "the database provided has been compiled from various sources, and the Ministry of Northern Development and Mines makes no representation and takes no responsibility that such information is accurate, current or complete". Reported information includes official mine name, status, background information, mine start/end date, primary commodity, mine features, hazards and remediation. *Government Publication Date: 1800-Jan 2014* 

### Anderson's Waste Disposal Sites:

The information provided in this database was collected by examining various historical documents which aimed to characterize the likely position of former waste disposal sites from 1860 to present. The research initiative behind the creation of this database was to identify those sites that are missing from the Ontario MOE Waste Disposal Site Inventory, as well as to provide revisions and corrections to the positions and descriptions of sites currently listed in the MOE inventory. In addition to historic waste disposal facilities, the database also identifies certain auto wreckers and scrap yards that have been extrapolated from documentary sources. Please note that the data is not warranted to be complete, exhaustive or authoritive. The information was collected for research purposes only.

### Automobile Wrecking & Supplies:

This database provides an inventory of all known locations that are involved in the scrap metal, automobile wrecking/recycling, and automobile parts & supplies industry. Information is provided on the company name, location and business type.

Government Publication Date: 2001-Jun 2010

Provincial AGR

AAGR

Provincial

# Provincial AMIS

Private

Private

AUWR

ANDR

#### erisinfo.com | EcoLog ERIS Ltd. Order #: 20140829049 Phase I Environmental Site Assessment River Rd Earl Armstrong Rd Ottawa ON

### Borehole:

A borehole is the generalized term for any narrow shaft drilled in the ground, either vertically or horizontally. The information here includes geotechnical investigations or environmental site assessments, mineral exploration, or as a pilot hole for installing piers or underground utilities. Information is from many sources such as the Ministry of Transportation (MTO) boreholes from engineering reports and projects from the 1950 to 1990's in Southern Ontario. Boreholes from the Ontario Geological Survey (OGS) including The Urban Geology Analysis Information System (UGAIS) and the York Peel Durham Toronto (YPDT) database of the Conservation Authority Moraine Coalition. This database will include fields such as location, stratigraphy, depth, elevation, year drilled, etc. For all water well data or oil and gas well data for Ontario please refer to WWIS and OOGW.

Government Publication Date: 1875-Aug 2011

# Certificates of Approval:

This database contains the following types of approvals: Air & Noise, Industrial Sewage, Municipal & Private Sewage, Waste Management Systems and Renewable Energy Approvals. The MOE in Ontario states that any facility that releases emissions to the atmosphere, discharges contaminants to ground or surface water, provides potable water supplies, or stores, transports or disposes of waste, must have a Certificate of Approval before it can operate lawfully. Fields include approval number, business name, address, approval date, approval type and status. This database will no longer be updated, as CofA's have been replaced by either Environmental Activity and Sector Registry (EASR) or Environmental Compliance Approval (ECA). Please refer to those individual databases for any information after Oct.31, 2011. Government Publication Date: 1985-Oct 30, 2011\*

### Commercial Fuel Oil Tanks:

Since May 2002, Ontario developed a new act where it became mandatory for fuel oil tanks to be registered with Technical Standards & Safety Authority (TSSA). This data would include all commercial underground fuel oil tanks in Ontario with fields such as location, registration number, tank material, age of tank and tank size. Government Publication Date: 1948-Apr 2013

# Chemical Register:

This database includes information from both a one time study conducted in 1992 and private source and is a listing of facilities that manufacture or distribute chemicals. The production of these chemical substances may involve one or more chemical reactions and/or chemical separation processes (i.e. fractionation, solvent extraction, crystallization, etc.). Government Publication Date: 1992, 1999-Jun 2010

# Inventory of Coal Gasification Plants and Coal Tar Sites:

COAL This inventory includes both the "Inventory of Coal Gasification Plant Waste Sites in Ontario-April 1987" and the Inventory of Industrial Sites Producing or Using Coal Tar and Related Tars in Ontario-November 1988) collected by the MOE. It identifies industrial sites that produced and continue to produce or use coal tar and other related tars. Detailed information is available and includes: facility type, size, land use, information on adjoining properties, soil condition, site operators/occupants, site description, potential environmental impacts and historic maps available. This was a one-time inventory.\*

Government Publication Date: Apr 1987 and Nov 1988\*

# Compliance and Convictions:

Provincial CONV This database summarizes the fines and convictions handed down by the Ontario courts beginning in 1989. Companies and individuals named here have been found guilty of environmental offenses in Ontario courts of law. Government Publication Date: 1989-Feb 2014

# Certificates of Property Use:

This is a subset taken from Ontario's Environmental Registry (EBR) database. It will include all CPU's on the registry such as (EPA s. 168.6) - Certificate of Property Use. Government Publication Date: 1994-Aug 2014

106



CA

CFOT

Provincial

Provincial

CPU

Provincial BORE

Provincial

Provincial

Private

#### erisinfo.com | EcoLog ERIS Ltd. Order #: 20140829049 Phase I Environmental Site Assessment River Rd Earl Armstrong Rd Ottawa ON

#### Drill Hole Database:

The Ontario Drill Hole Database contains information on more than 113,000 percussion, overburden, sonic and diamond drill holes from assessment files on record with the department of Mines and Minerals. Please note that limited data is available for southern Ontario, as it was the last area to be completed. The database was created when surveys submitted to the Ministry were converted in the Assessment File Research Image Database (AFRI) project. However, the degree of accuracy (coordinates) as to the exact location of drill holes is dependent upon the source document submitted to the MNDM. Levels of accuracy used to locate holes are: centering on the mining claim; a sketch of the mining claim; a 1:50,000 map; a detailed company map; or from submitted a "Report of Work". Government Publication Date: 1886-Jan 2014

Environmental Activity and Sector Registry: Provincial EASR On October 31, 2011, a smarter, faster environmental approvals system came into effect in Ontario. The EASR allows businesses to register certain activities with the ministry, rather than apply for an approval. The registry is available for common systems and processes, to which preset rules of operation can be applied. The EASR is currently available for: heating systems, standby power systems and automotive refinishing. Businesses whose activities aren't subject to the EASR may apply for an ECA (Environmental Compliance Approval), Please see our ECA database. Government Publication Date: Oct 31 2011-Aug 2014

### Environmental Registry:

The Environmental Registry lists proposals, decisions and exceptions regarding policies, Acts, instruments, or regulations that could significantly affect the environment. Through the Registry, thirteen provincial ministries notify the public of upcoming proposals and invite their comments. For example, if a local business is requesting a permit, license, or certificate of approval to release substances into the air or water; these are notified on the registry. Data includes: Approval for discharge into the natural environment other than water (i.e. Air) - EPA s. 9, Approval for sewage works -OWRA s. 53(1), and EPA s. 27 - Approval for a waste disposal site. For information regarding Permit to Take Water (PTTW), Certificate of Property Use (CPU) and (ORD) Orders please refer to those individual databases. Government Publication Date: 1994-Aug 2014

### Environmental Compliance Approval:

On October 31, 2011, a smarter, faster environmental approvals system came into effect in Ontario. In the past, a business had to apply for multiple approvals (known as certificates of approval) for individual processes and pieces of equipment. Today, a business either registers itself, or applies for a single approval, depending on the types of activities it conducts. Businesses whose activities aren't subject to the EASR may apply for an ECA. A single ECA addresses all of a business's emissions, discharges and wastes. Separate approvals for air, noise and waste are no longer required. This database will also include Renewable Energy Approvals. For CofA's prior to Nov 1st, 2011, please refer to the CA database. For all Waste Disposal Sites please refer to the WDS database. Government Publication Date: Oct 31, 2011-Aug 2014

# Environmental Effects Monitoring:

The Environmental Effects Monitoring program assesses the effects of effluent from industrial or other sources on fish, fish habitat and human usage of fisheries resources. Since 1992, pulp and paper mills have been required to conduct EEM studies under the Pulp and Paper Effluent Regulations. This database provides information on the mill name, geographical location and sub-lethal toxicity data. Government Publication Date: 1992-2007\*

# ERIS Historical Searches:

EcoLog ERIS has compiled a database of all environmental risk reports completed since March 1999. Available fields for this database include: site location, date of report, type of report, and search radius. As per all other databases, the ERIS database can be referenced on both the map and "Statistical Profile" page. Government Publication Date: 1999-Mar 2013

Provincial

Provincial

Provincial

DRL

EBR

Federal **EEM** 

Private

EHS



# erisinfo.com EcoLog ERIS Ltd. Order #: 20140829049 Phase I Environmental Site Assessment River Rd Earl Armstrong Rd Ottawa ON

# Environmental Issues Inventory System:

The Environmental Issues Inventory System was developed through the implementation of the Environmental Issues and Remediation Plan. This plan was established to determine the location and severity of contaminated sites on inhabited First Nation reserves, and where necessary, to remediate those that posed a risk to health and safety; and to prevent future environmental problems. The EIIS provides information on the reserve under investigation, inventory number, name of site, environmental issue, site action (Remediation, Site Assessment), and date investigation completed. *Government Publication Date: 1992-2001*\*

### List of TSSA Expired Facilities:

This is a list of all expired facilities that fall under the TSSA (TSSA Act & Safety Regulations), including the six regulations that exist under the Fuels Safety Division. It will include facilities such as private fuel outlets, bulk plants, fuel oil tanks, gasoline stations, marinas, propane filling stations, liquid fuel tanks, piping systems, etc. These tanks have been removed and automatically fall under the expired facilities inventory held by TSSA. *Government Publication Date: Current to May 2013* 

Federal Convictions:

Environment Canada maintains a database referred to as the "Environmental Registry" that details prosecutions under the Canadian Environmental Protection Act (CEPA) and the Fisheries Act (FA). Information is provided on the company name, location, charge date, offence and penalty. *Government Publication Date: 1988-Jun 2007*\*

Contaminated Sites on Federal Land:

The Federal Contaminated Sites Inventory includes information on all known federal contaminated sites under the custodianship of departments, agencies and consolidated Crown corporations as well as those that are being or have been investigated to determine whether they have contamination arising from past use that could pose a risk to human health or the environment. The inventory also includes non-federal contaminated sites for which the Government of Canada has accepted some or all financial responsibility. It does not include sites where contamination has been caused by, and which are under the control of, enterprise Crown corporations, private individuals, firms or other levels of government.

Government Publication Date: June 2000-Jul 2014

### Fisheries & Oceans Fuel Tanks:

Fisheries & Oceans Canada maintains an inventory of all aboveground & underground fuel storage tanks located on Fisheries & Oceans property or controlled by DFO. Our inventory provides information on the site name, location, tank owner, tank operator, facility type, storage tank location, tank contents & capacity, and date of tank installation. *Government Publication Date: 1964-Sept 2003* 

# Fuel Storage Tank:

The Technical Standards & Safety Authority (TSSA), under the Technical Standards & Safety Act of 2000 maintains a database of registered private and retail fuel storage tanks in Ontario with fields such as location, tank status, license date, tank type, tank capacity, fuel type, installation year and facility type. *Government Publication Date: 2010-May 2013* 

# Fuel Storage Tank - Historic:

The Technical Standards & Safety Authority (TSSA), under the Technical Standards & Safety Act of 2000 maintains a database of registered private and retail fuel storage tanks in Ontario with fields such as location, tank status, license date, tank type, tank capacity, fuel type, installation year and facility type. *Government Publication Date: Pre-Jan 2010\** 

#### Federal EIIS

Provincial EXP

**FCON** 

FCS

FOFT

Federal

Federal

Federal

# Provincial FST

Provincial FSTH

#### **Ontario Regulation 347 Waste Generators Summary:**

Regulation 347 of the Ontario EPA defines a waste generation site as any site, equipment and/or operation involved in the production, collection, handling and/or storage of regulated wastes. A generator of regulated waste is required to register the waste generation site and each waste produced, collected, handled, or stored at the site. This database contains the registration number, company name and address of registered generators including the types of hazardous wastes generated. It includes data on waste generating facilities such as: drycleaners, waste treatment and disposal facilities, machine shops, electric power distribution etc. This information is a summary of all years from 1986 including the most currently available data. Some records may contain, within the company name, the phrase "See & Use..." followed by a series of letters and numbers. This occurs when one company is amalgamated with or taken over by another registered company. The number listed as "See & Use", refers to the new ownership and the other identification number refers to the original ownership. This phrase serves as a link between the 2 companies until operations have been fully transferred.

Government Publication Date: 1986-Apr 2014

#### **TSSA Historic Incidents:**

This database will cover all incidences recorded by TSSA with their older system, before they moved to their new management system. TSSA's Fuels Safety Program administers the Technical Standards & Safety Act 2000, providing fuel-related safety services associated with the safe transportation, storage, handling and use of fuels such as gasoline, diesel, propane, natural gas and hydrogen. Under this Act, TSSA regulates fuel suppliers, storage facilities, transport trucks, pipelines, contractors and equipment or appliances that use fuels. The TSSA works to protect the public, the environment and property from fuel-related hazards such as spills, fires and explosions. This database will include spills and leaks from pipelines, diesel, fuel oil, gasoline, natural gas, propane and hydrogen recorded by the TSSA. Government Publication Date: 2006-June 2009

#### Indian & Northern Affairs Fuel Tanks:

The Department of Indian & Northern Affairs Canada (INAC) maintains an inventory of all aboveground & underground fuel storage tanks located on both federal and crown land. Our inventory provides information on the reserve name, location, facility type, site/facility name, tank type, material & ID number, tank contents & capacity, and date of tank installation.

Government Publication Date: 1950-Aug 2003\*

#### **TSSA Incidents:**

TSSA's Fuels Safety Program administers the Technical Standards & Safety Act 2000, providing fuel-related safety services associated with the safe transportation, storage, handling and use of fuels such as gasoline, diesel, propane, natural gas and hydrogen. Under this Act, TSSA regulates fuel suppliers, storage facilities, transport trucks, pipelines, contractors and equipment or appliances that use fuels. Includes incidents from fuel-related hazards such as spills, fires and explosions. This database will include spills and leaks from diesel, fuel oil, gasoline, natural gas, propane and hydrogen recorded by the TSSA.

Government Publication Date: June 2009-Apr 2013

#### Landfill Inventory Management Ontario:

The Landfill Inventory Management Ontario (LIMO) database is updated every year, as the ministry compiles new and updated information. The inventory will include small and large landfills. Additionally, each year the ministry will request operators of the larger landfills complete a landfill data collection form that will be used to update LIMO and will include the following information from the previous operating year. This will include additional information such as estimated amount of total waste received, landfill capacity, estimated total remaining landfill capacity, fill rates, engineering designs, reporting and monitoring details, size of location, service area, approved waste types, leachate of site treatment, contaminant attenuation zone and more. The small landfills will include information such as site owner, site location and certificate of approval # and status.

Government Publication Date: 2012

109

Federal IAFT

HINC

Provincial LIMO

INC

Provincial

Provincial **GEN** 

Provincial

#### erisinfo.com | EcoLog ERIS Ltd. Order #: 20140829049 Phase I Environmental Site Assessment River Rd Earl Armstrong Rd Ottawa ON

DND lands. Where available, our inventory provides information on the base name, location, type of waste received, area of site, depth of site, year site opened/closed and status. Government Publication Date: 2001-Apr 2007\*

The Department of National Defence and the Canadian Forces maintains an inventory of spills to land and water. All spill sites have been classified under the "Transportation of Dangerous Goods Act - 1992". Our inventory provides information on the facility name, location, spill ID #, spill date, type of spill, as well as the quantity of substance spilled & recovered. Government Publication Date: Mar 1999-Aug 2010

capacity, tank contents, tank class, date of tank installation, date tank last used, and status of tank as of May 2001. This database will no longer be updated due to the new National Security protocols which have prohibited any release of this database. Government Publication Date: Up to May 2001\* Federal NDSP

Federal National Defence & Canadian Forces Fuel Tanks: NDFT

In 1974 Environment Canada established the National Analysis of Trends in Emergencies System (NATES) database, for the voluntary reporting of significant spill incidents. The data was to be used to assist in directing the work of the emergencies program. NATES ran from 1974 to 1994. Extensive information is available within this database including company names, place where the spill occurred, date of spill, cause, reason and source of spill, damage incurred, and amount, concentration, and volume of materials released. Government Publication Date: 1974-1994\*

# National Analysis of Trends in Emergencies System (NATES):

Provincial **MNR** 

that provides over 290 listings on mines (listed as public companies) dealing primarily with precious metals and hard rocks. Listed are mines that are currently in operation, closed, suspended, or are still being developed (advanced projects). Their locations are provided as geographic coordinates (x, y and/or longitude, latitude). As of 2002, data pertaining to Canadian smelters and refineries has been appended to this database. Government Publication Date: 1998-2009

Mineral Occurrences: In the early 70's, the Ministry of Northern Development and Mines created an inventory of approximately 19,000 mineral occurrences in Ontario, in regard to metallic and industrial minerals, as well as some information on building stones and aggregate deposits. Please note that the "Horizontal Positional Accuracy" is approximately +/- 200 m. Many reference elements for each record were derived from field sketches using pace or chain/tape measurements against claim posts or topographic features in the area. The primary limiting factor for the level of positional accuracy is the scale of the source material. The testing of horizontal accuracy of the source materials was accomplished by comparing the planimetric (X and Y) coordinates of that point with the coordinates of the same point as defined from a source of higher accuracy. Government Publication Date: 1846-Apr 2013

# This information is collected from the Canadian & American Mines Handbook. The Mines database is a national database

Canadian Mine Locations:

Non-Compliance Reports:

110

Provincial NCPL The Ministry of the Environment provides information about non-compliant discharges of contaminants to air and water that exceed legal allowable limits, from regulated industrial and municipal facilities. A reported non-compliance failure may be in regard to a Control Order, Certificate of Approval, Sectoral Regulation or specific regulation/act. Government Publication Date: 1994-2012

The Department of National Defence and the Canadian Forces maintains an inventory of all aboveground & underground fuel storage tanks located on DND lands. Our inventory provides information on the base name, location, tank type &

National Defence & Canadian Forces Spills:

#### National Defence & Canadian Forces Waste Disposal Sites: Federal NDWD The Department of National Defence and the Canadian Forces maintains an inventory of waste disposal sites located on

#### Private

MINE

NATE

# Federal

# National PCB Inventory:

Environment Canada's National PCB inventory includes information on in-use PCB containing equipment in Canada including federal, provincial and private facilities. All federal out-of-service PCB containing equipment and all PCB waste owned by the federal government or by federally regulated industries such as airlines, railway companies, broadcasting companies, telephone and telecommunications companies, pipeline companies, etc. are also listed. Although it is not Environment Canada's mandate to collect data on non-federal PCB waste, the National PCB inventory includes some information on provincial and private PCB waste and storage sites. Some addresses provided may be Head Office addresses and are not necessarily the location of where the waste is being used or stored. Government Publication Date: 1988-2008\*

### National Pollutant Release Inventory:

Environment Canada has defined the National Pollutant Release Inventory ("NPRI") as a federal government initiative designed to collect comprehensive national data regarding releases to air, water, or land, and waste transfers for recycling for more than 300 listed substances. Government Publication Date: 1993-2012

Oil and Gas Wells: ÓGW The Nickle's Energy Group (publisher of the Daily Oil Bulletin) collects information on drilling activity including operator and well statistics. The well information database includes name, location, class, status and depth. The main Nickle's database is updated on a daily basis, however, this database is updated on a monthly basis. More information is available at www.nickles.com.

Government Publication Date: 1988-Jun 2014

# **Ontario Oil and Gas Wells:**

In 1998, the MNR handed over to the Ontario Oil, Gas and Salt Resources Corporation, the responsibility of maintaining a database of oil and gas wells drilled in Ontario. The OGSR Library has over 20,000+ wells in their database. Information available for all wells in the ERIS database include well owner/operator, location, permit issue date, well cap date, licence no., status, depth and the primary target (rock unit) of the well being drilled. All geology/stratigraphy table information, plus all water table information is also provide for each well record. Government Publication Date: 1800-2013

# Inventory of PCB Storage Sites:

The Ontario Ministry of Environment, Waste Management Branch, maintains an inventory of PCB storage sites within the province. Ontario Regulation 11/82 (Waste Management - PCB) and Regulation 347 (Generator Waste Management) under the Ontario EPA requires the registration of inactive PCB storage equipment and/or disposal sites of PCB waste with the Ontario Ministry of Environment. This database contains information on: 1) waste quantities; 2) major and minor sites storing liquid or solid waste; and 3) a waste storage inventory. Government Publication Date: 1987-Oct 2004

111

# National Environmental Emergencies System (NEES):

In 2000, the Emergencies program implemented NEES, a reporting system for spills of hazardous substances. For the most part, this system only captured data from the Atlantic Provinces, some from Quebec and Ontario and a portion from British Columbia. Data for Alberta, Saskatchewan, Manitoba and the Territories was not captured. However, NEES is also a repository for all previous Environment Canada spill datasets. NEES is composed of the historic datasets ' or Trends ' which dates from approximately 1974 to present. NEES Trends is a compilation of historic databases, which were merged and includes data from NATES (National Analysis of Trends in Emergencies System), ARTS (Atlantic Regional Trends System), and NEES. In 2001, the Emergencies Program determined that variations in reporting regimes and requirements between federal and provincial agencies made national spill reporting and trend analysis difficult to achieve. As a consequence, the department has focused efforts on capturing data on spills of substances which fall under its legislative authority only (CEPA and FA). As such, the NEES database will be decommissioned in December 2004. Government Publication Date: 1974-2003\*

# Private

Provincial OOGW

Provincial OPCB

Federal NPCB

Federal

NEES

Federal NPRI

#### erisinfo.com | EcoLog ERIS Ltd. Order #: 20140829049 Phase I Environmental Site Assessment River Rd Earl Armstrong Rd Ottawa ON

### Orders:

This is a subset taken from Ontario's Environmental Registry (EBR) database. It will include all Orders on the registry such as (EPA s. 17) - Order for remedial work, (EPA s. 18) - Order for preventative measures, (EPA s. 43) - Order for removal of waste and restoration of site, (EPA s. 44) - Order for conformity with Act for waste disposal sites, (EPA s. 136) - Order for performance of environmental measures. Government Publication Date: 1994-Aug 2014

Private Canadian Pulp and Paper: PAP This information is part of the Pulp and Paper Canada Directory. The Directory provides a comprehensive listing of the locations of pulp and paper mills and the products that they produce. Government Publication Date: 1999, 2002, 2004, 2005, 2009

Parks Canada Fuel Storage Tanks:

Canadian Heritage maintains an inventory of all known fuel storage tanks operated by Parks Canada, in both National Parks and at National Historic Sites. The database details information on site name, location, tank install/removal date, capacity, fuel type, facility type, tank design and owner/operator. Government Publication Date: 1920-Jan 2005\*

Pesticide Register:

The Ontario Ministry of Environment maintains a database of all manufacturers and vendors of registered pesticides. Government Publication Date: 1988-Jun 2013

TSSA Pipeline Incidents: PINC TSSA's Fuels Safety Program administers the Technical Standards & Safety Act 2000, providing fuel-related safety services associated with the safe transportation, storage, handling and use of fuels such as gasoline, diesel, propane, natural gas and hydrogen. Under this Act, TSSA regulates fuel suppliers, storage facilities, transport trucks, pipelines, contractors and equipment or appliances that use fuels. This database will include spills, strike and leaks from recorded by the TSSA.

Government Publication Date: June 2009-Mar 2012

### Private and Retail Fuel Storage Tanks:

The Fuels Safety Branch of the Ontario Ministry of Consumer and Commercial Relations maintained a database of all registered private fuel storage tanks and licensed retail fuel outlets. This database includes an inventory of locations that have gasoline, oil, waste oil, natural gas and/or propane storage tanks on their property. The MCCR no longer collects this information. This information is now collected by the Technical Standards and Safety Authority (TSSA). Government Publication Date: 1989-1996\*

Permit to Take Water:

This is a subset taken from Ontario's Environmental Registry (EBR) database. It will include all PTTW's on the registry such as OWRA s. 34 - Permit to take water. Government Publication Date: 1994-Aug 2014

#### **Ontario Regulation 347 Waste Receivers Summary:**

Part V of the Ontario Environmental Protection Act ("EPA") regulates the disposal of regulated waste through an operating waste management system or a waste disposal site operated or used pursuant to the terms and conditions of a Certificate of Approval or a Provisional Certificate of Approval. Regulation 347 of the Ontario EPA defines a waste receiving site as any site or facility to which waste is transferred by a waste carrier. A receiver of regulated waste is required to register the waste receiving facility. This database represents registered receivers of regulated wastes, identified by registration number, company name and address, and includes receivers of waste such as: landfills, incinerators, transfer stations, PCB storage sites, sludge farms and water pollution control plants. This information is a summary of all years from 1986 including the most currently available data.

Government Publication Date: 1986-2012

Provincial PRT

Provincial **PTTW** 

REC

Provincial

Provincial

ÓRD

PCFT

PES

Federal

Provincial

Provincial

#### Record of Site Condition:

The Record of Site Condition (RSC) is part of the Ministry of the Environment's Brownfields Environmental Site Registry. Protection from environmental cleanup orders for property owners is contingent upon documentation known as a record of site condition (RSC) being filed in the Environmental Site Registry. In order to file an RSC, the property must have been properly assessed and shown to meet the soil, sediment and groundwater standards appropriate for the use (such as residential) proposed to take place on the property. The Record of Site Condition Regulation (O. Reg. 153/04) details requirements related to site assessment and clean up.

RSCs filed after July 1, 2011 will also be included as part of the new (O.Reg. 511/09). Government Publication Date: 1997-Sept 2001, Oct 2004-Aug 2014

# <u>Retail Fuel Storage Tanks:</u>

This database includes an inventory of retail fuel outlet locations (including marinas) that have on their property gasoline, oil, waste oil, natural gas and / or propane storage tanks. Government Publication Date: 1999-Jun 2010

Private Scott's Manufacturing Directory: Scott's Directories is a data bank containing information on over 200,000 manufacturers across Canada. Even though Scott's listings are voluntary, it is the most comprehensive database of Canadian manufacturers available. Information concerning a company's address, plant size, and main products are included in this database.

Government Publication Date: 1992-Mar 2011

SPL Provincial Ontario Spills: This database identifies information such as location (approximate), type and quantity of contaminant, date of spill, environmental impact, cause, nature of impact, etc. Information from 1988-2002 was part of the ORIS (Occurrence Reporting Information System). The SAC (Spills Action Centre) handles all spills reported in Ontario. Regulations for spills in Ontario are part of the MOE's Environmental Protection Act, Part X. Government Publication Date: 1988-Feb 2014

Wastewater Discharger Registration Database: Provincial SRDS Information under this heading is combination of the following 2 programs. The Municipal/Industrial Strategy for Abatement (MISA) division of the Ontario Ministry of Environment maintained a database of all direct dischargers of toxic pollutants within nine sectors including: Electric Power Generation; Mining; Petroleum Refining; Organic Chemicals; Inorganic Chemicals; Pulp & Paper; Metal Casting; Iron & Steel; and Quarries. All sampling information is now collected and stored within the Sample Result Data Store (SRDS). Government Publication Date: 1990-2011

# Anderson's Storage Tanks:

Private The information provided in this database was collected by examining various historical documents, which identified the location of former storage tanks, containing substances such as fuel, water, gas, oil, and other various types of miscellaneous products. Information is available in regard to business operating at tank site, tank location, permit year, permit & installation type, no. of tanks installed & configuration and tank capacity. Data contained within this database pertains only to the city of Toronto and is not warranted to be complete, exhaustive or authoritative. The information was collected for research purposes only.

Government Publication Date: 1915-1953\*

113

# Transport Canada Fuel Storage Tanks:

With the provinces of BC, MB, NB, NF, ON, PE, and QC; Transport Canada currently owns and operates 90 fuel storage tanks. Our inventory provides information on the site name, location, tank age, capacity and fuel type. Government Publication Date: 1970-Mar 2007

#### TSSA Variances for Abandonment of Underground Storage Tanks: Provincial VAR The TSSA, Under the Liquid Fuels Handling Code and the Fuel Oil Code, all underground storage tanks must be removed within two years of disuse. If removal of a tank is not feasible, you may apply to seek a variance from this code requirement. This is a list of all variances granted for abandoned tanks.

# Provincial

RSC

SCT

Private RST

Federal

TANK

TOFT

#### Waste Disposal Sites - MOE CA Inventory:

The Ontario Ministry of Environment, Waste Management Branch, maintains an inventory of known open (active or inactive) and closed disposal sites in the Province of Ontario. Active sites maintain a Certificate of Approval, are approved to receive and are receiving waste. Inactive sites maintain Certificate(s) of Approval but are not receiving waste. Closed sites are not receiving waste. The data contained within this database was compiled from the MOE's Certificate of Approval database. Locations of these sites may be cross-referenced to the Anderson database described under ERIS's Private Source Database section, by the CA number. All new Environmental Compliance Approvals handed out after Oct 31, 2011 for Waste Disposal Sites will still be found in this database. Government Publication Date: 1970-Aug 2014

#### Waste Disposal Sites - MOE 1991 Historical Approval Inventory:

Provincial In June 1991, the Ontario Ministry of Environment, Waste Management Branch, published the "June 1991 Waste Disposal Site Inventory", of all known active and closed waste disposal sites as of October 30st, 1990. For each "active" site as of October 31st 1990, information is provided on site location, site/CA number, waste type, site status and site classification. For each "closed" site as of October 31st 1990, information is provided on site location, site/CA number, closure date and site classification. Locations of these sites may be cross-referenced to the Anderson database described under ERIS's Private Source Database section, by the CA number. Government Publication Date: Up to Oct 1990\*

#### Water Well Information System:

This database describes locations and characteristics of water wells found within Ontario in accordance with Regulation 903. It includes such information as coordinates, construction date, well depth, primary and secondary use, pump rate, static water level, well status, etc. Also included are detailed stratigraphy information, approximate depth to bedrock and the approximate depth to the water table.

Government Publication Date: 1955-Mar 2014

Provincial

WDS

**WDSH** 

Provincial **WWIS** 

# Definitions

**<u>Database Descriptions</u>**: This section provides a detailed explanation for each database including: source, information available, time coverage, and acronyms used. They are listed in alphabetic order.

**Detail Report**. This is the section of the report which provides the most detail for each individual record. Records are summarized by location, starting with the project property followed by records in closest proximity.

**Distance:** The distance value is the distance between plotted points, not necessarily the distance between the sites' boundaries". All values are an approximation.

**Direction:** The direction value is the compass direction of the site in respect to the project property and/or center point of the report.

**<u>Elevation</u>**: The elevation value is taken from the location at which the records for the site address have been plotted. All values are an approximation. Source: Google Elevation API.

**Executive Summary:** This portion of the report is divided into 3 sections:

'Report Summary'- Displays a chart indicating how many records fall on the project property and, within the report search radii.

'Site Report Summary'-Project Property'- This section lists all the records which fall on the project property. For more details, see the 'Detail Report' section.

'Site Report Summary-Surrounding Properties'- This section summarizes all records on adjacent properties, listing them in order of proximity from the project property. For more details, see the 'Detail Report' section.

**Map Key:** The map key number is assigned according to closest proximity from the project property. Map Key numbers always start at #1. The project property will always have a map key of '1' if records are available. If there is a number in brackets beside the main number, this will indicate the number of records on that specific property. If there is no number in brackets, there is only one record for that property.

The symbol and colour used indicates 'elevation': the red inverted triangle will dictate 'ERIS Sites with Lower Elevation', the yellow triangle will dictate 'ERIS Sites with Higher Elevation' and the orange square will dictate 'ERIS Sites with Same Elevation.'

<u>Unplottables</u>: These are records that could not be mapped due to various reasons, including limited geographic information. These records may or may not be in your study area, and were included as reference.



Head Office: 80 Valleybrook Dr, Toronto, ON M3B 259 Physical Address: 38 Lesmill Rd, Toronto, ON M3B 2T5 Phone: 416-510-5204 • Fax: 416-510-5133 info@erisinfo.com • www.erisinfo.com

## **City Directory Information Source**

Vernon's Ottawa, ON City Directory

<b>PROJECT NUMBER</b> : 20140829049	
Site Address:	River Road & Earl Armstrong Road, Ottawa, Ontario
Year: 2011	
Site Listing:	- None Specified
Adjacent Properties:	
650 Earl Armstrong Road	- Address Not Listed
665 Earl Armstrong Road	<ul> <li>Bank of Nova Scotia</li> <li>Riverside South Medical Centre</li> <li>Goodfellow Cleaners Inc</li> </ul>
	- Riverside South Dental Centre
	<ul> <li>Changes for Women</li> <li>Riverside South Chiropractic Centre</li> </ul>
	- Tiny Hoppers

	- Professional Physiotherapy Centres
	- Scalantes Hair Design
	- Broadway Bar & Grill
671 River Road	- River Road Medical Clinic
	- Vineyards Estate Wines
	- Moncion's Independent Grocer
	- Drugstore Pharmacy
685 River Road	- Goodlife Fitness Clubs
	- Dr Delgado Medical Clinic
	- Teloip Inc
	- MacEwen Petroleum Inc
708 River Road	- Address Not Listed
750 River Road	- Address Not Listed
673 Rideau Road	- Ottawa Interlock
4650 Spratt Road	- Address Not Listed

<b>PROJECT NUMBER</b> : 20140829049	
Site Address:	River Road & Earl Armstrong Road, Ottawa, Ontario
Year: 2006/07	

Site Listing:	- None Specified
Adjacent Properties:	
650 Earl Armstrong Road	- Address Not Listed
665 Earl Armstrong Road	- Riverside South Medical Centre
	- Goodfellow Cleaners Inc
	- Riverside South Dental Centre
	- Riverside South Chiropractic Centre
	- Gabriel Pizza
	- Changes for Women
	- Tiny Hoppers
	- Professional Physiotherapy Centres
	- Furelli Hair Design
	- Broadway Bar & Grill
	- Puretan Tanning Studio
671 River Road	- Moncion's Independent Grocer
685 River Road	- Goodlife Fitness Clubs
	- Drugstore Pharmacy
	- MacEwen Petroleum Inc
708 River Road	- Address Not Listed

750 River Road	- Address Not Listed
673 Rideau Road	- Address Not Listed
4650 Spratt Road	- Address Not Listed

<b>PROJECT NUMBER</b> : 20140829049	
Site Address:	River Road & Earl Armstrong Road, Ottawa, Ontario
Year: 2001/02	
Site Listing:	- None Specified
Adjacent Properties:	
650 Earl Armstrong Road	- Address Not Listed
665 Earl Armstrong Road	- Address Not Listed
671 River Road	- Address Not Listed
685 River Road	- Address Not Listed
708 River Road	- Address Not Listed
750 River Road	- Address Not Listed

673 Rideau Road	- Address Not Listed
4650 Spratt Road	- Address Not Listed

River Road & Earl Armstrong Road, Ottawa, Ontario
- None Specified
- None Specified
- None Specified
- Address Not Listed
- Address Not Listed
- Address Not Listed
- Address Not Listed
- Address Not Listed
- Address Not Listed

673 Rideau Road	- Address Not Listed
4650 Spratt Road	- Address Not Listed

<b>PROJECT NUMBER</b> : 20140829049	
Site Address:	River Road & Earl Armstrong Road, Ottawa, Ontario
Year: 1992	
Site Listing:	- None Specified
Adjacent Properties:	
650 Earl Armstrong Road	- Address Not Listed
665 Earl Armstrong Road	- Address Not Listed
671 River Road	- Address Not Listed
685 River Road	- Address Not Listed
708 River Road	- Address Not Listed
750 River Road	- Address Not Listed
673 Rideau Road	- Address Not Listed

4650 Spratt Road	- Address Not Listed

<b>PROJECT NUMBER</b> : 20140829049	
Site Address:	River Road & Earl Armstrong Road, Ottawa, Ontario
Year: 1987	
Site Listing:	- None Specified
Adjacent Properties:	
650 Earl Armstrong Road	- Address Not Listed
665 Earl Armstrong Road	- Address Not Listed
671 River Road	- Address Not Listed
685 River Road	- Address Not Listed
708 River Road	- Address Not Listed
750 River Road	- Address Not Listed
673 Rideau Road	- Address Not Listed

<b>PROJECT NUMBER</b> : 20140829049	
Site Address:	River Road & Earl Armstrong Road, Ottawa, Ontario
Year: 1981/82	
1eal: 190402	
Site Listing:	- None Specified
Adjacent Properties:	
650 Earl Armstrong Road	- Address Not Listed
665 Earl Armstrong Road	- Address Not Listed
671 River Road	- Address Not Listed
685 River Road	- Address Not Listed
708 River Road	- Address Not Listed
750 River Road	- Address Not Listed
673 Rideau Road	- Address Not Listed
4650 Spratt Road	- Address Not Listed

<b>PROJECT NUMBER</b> : 20140829049	
Site Address:	River Road & Earl Armstrong Road, Ottawa, Ontario
Year: 1977/78	
Site Listing:	- None Specified
Adjacent Properties:	
650 Earl Armstrong Road	- Address Not Listed
665 Earl Armstrong Road	- Address Not Listed
671 River Road	- Address Not Listed
685 River Road	- Address Not Listed
708 River Road	- Address Not Listed
750 River Road	- Address Not Listed
673 Rideau Road	- Address Not Listed
4650 Spratt Road	- Address Not Listed

<b>PROJECT NUMBER</b> : 20140829049	
Site Address:	River Road & Earl Armstrong Road, Ottawa, Ontario
Year: 1972	
Site Listing:	- None Specified
Adjacent Properties:	
650 Earl Armstrong Road	- Address Not Listed
665 Earl Armstrong Road	- Address Not Listed
671 River Road	- Address Not Listed
685 River Road	- Address Not Listed
708 River Road	- Address Not Listed
750 River Road	- Address Not Listed
673 Rideau Road	- Address Not Listed
4650 Spratt Road	- Address Not Listed

<b>PROJECT NUMBER</b> : 20140829049	
Site Address:	River Road & Earl Armstrong Road, Ottawa, Ontario
Year: 1967	
Site Listing:	- None Specified
Adjacent Properties:	
650 Earl Armstrong Road	- Address Not Listed
665 Earl Armstrong Road	- Address Not Listed
671 River Road	- Address Not Listed
685 River Road	- Address Not Listed
708 River Road	- Address Not Listed
750 River Road	- Address Not Listed
673 Rideau Road	- Address Not Listed
4650 Spratt Road	- Address Not Listed

PROJECT NUMBER: 20140829049	

Site Address:	River Road & Earl Armstrong Road, Ottawa, Ontario
Year: 1962	
Site Listing:	- None Specified
Adjacent Properties:	
650 Earl Armstrong Road	- Address Not Listed
665 Earl Armstrong Road	- Address Not Listed
671 River Road	- Address Not Listed
685 River Road	- Address Not Listed
708 River Road	- Address Not Listed
750 River Road	- Address Not Listed
673 Rideau Road	- Address Not Listed
4650 Spratt Road	- Address Not Listed

-All listings for businesses were listed as they are in the city directory.

-Listings that are residential are listed as "residential" with the number of tenants. The name of the residential tenant is not listed in the above city directory



# **APPENDIX B**

**Regulatory Responses** 





**DATE** August 29, 2014

TO Ministry of the Environment

**PROJECT No.** 1407021

FAX No. 613-521-5437

**TOTAL PAGES 2** (Including cover sheet)

FROM Nicole MacDonald

EMAIL nlmacdonald@golder.com

# RE: INFORMATION REQUEST - PHASE I ENVIRONMENTAL SITE ASSESSMENT RIVERSIDE SOUTH PHASE 12 – 708 RIVER ROAD, OTTAWA, ONTARIO

We are in the process of preparing a Phase I Environmental Site Assessment for the property noted above. For your reference we have included a site plan showing the location of the site.

It is requested that the Ministry provide an Index Review Report with respect to the following:

- Active Orders under the Environmental Protection Act (EPA), the Ontario Water Resources Act (OWRA), and the Pesticides Act (PA); and,
- Approvals under Sections 9 and 39 of the EPA as well as Sections 52 and 53 of the OWRA.

Your usual prompt attention to this matter is appreciated. Should you have any questions please contact our office.

#### GOLDER ASSOCIATES LTD.

MMacDonald.

Nicole MacDonald, B.Eng. Environmental Consultant

NLM

Hard copy to follow by mail: 🔲 Yes 🛛 🔽 No

Please advise immediately if any pages are not received. The document(s) included in this transmission are intended only for the recipient(s) names above and contain privileged and confidential information. Any unauthorized disclosure, dissemination or copying of this transmission is strictly prohibited. If you have received this transmission in error, please immediately notify our receptionist by telephone and destroy this transmission. Thank you.

n:\active\2014\1122 - clg\1407021 urbandale corporation - rs phase 12 - 708 river rd\2 technical\3 info requests\moe request 708 river.docx



Golder Associates Ltd. 32 Steacie Drive, Kanata, Ontario, Canada K2K 2A9 Tel: +1 (613) 592 9600 Fax: +1 (613) 592 9601 www.golder.com Golder Associates: Operations in Africa, Asia, Australasia, Europe, North America and South America

Golder, Golder Associates and the GA globe design are trademarks of Golder Associates Corporation.

	MODE =	MEMORY	TRANSMIS	SSION	START=AUC	G-29	13:32	END=AUG-29	13:33
	FILE	NO.=332	2						
STN NO.	COMM.		STATION	NAME/EMAIL	ADDRESS/TELEPHONE NO	).	PAGES	DURATION	
001	OK		<b>酉</b> 9613521	5437			002/002	00:00:31	
				*		-			-



#### FACSIMILE

. \*\*\*\*\*\*\*\*

DATE August 29, 2014 TO Ministry of the Environment PROJECT No. 1407021

\_ \*\*\*\*\* \_

FAX No. 613-521-5437

TOTAL PAGES 2 (Including cover sheet)

FROM Nicole MacDonald

EMAIL nimacdonald@golder.com

RE: INFORMATION REQUEST - PHASE I ENVIRONMENTAL SITE ASSESSMENT RIVERSIDE SOUTH PHASE 12 - 708 RIVER ROAD, OTTAWA, ONTARIO

We are in the process of preparing a Phase I Environmental Site Assessment for the property noted above. For your reference we have included a site plan showing the location of the site.

It is requested that the Ministry provide an Index Review Report with respect to the following:

Active Orders under the Environmental Protection Act (EPA), the Ontario Water Resources Act (OWRA), and the Pesticides Act (PA); and,

Approvals under Sections 9 and 39 of the EPA as well as Sections 52 and 53 of the OWRA.

Your usual prompt attention to this matter is appreciated. Should you have any questions please contact our office.

GOLDER ASSOCIATES LTD.

MMacDonlel.

Nicole MacDonald, B.Eng. Environmental Consultant

NLM

Hard copy to follow by mail: TYes P No

Please advise immediately if any pages are not received. The documan(s) included in this transmission are intended only for the recipient(s) names above and contain privileged and confidential information. Any unauthorized disclosure, dissemination or copying of this transmission is stirctly prohibited. If you have received this transmission in error, please immediately notly our receptionist by telephone and destroy this transmission. Them's you.

n:/active/2014/1122 - dg/1407021 urbandale corporation - ra phase 12 - 708 river rd/2 technical/3 into requests/moe request 708 river.docx



#### Golder Aesociates Lid. 32 Steacio Drive, Kanata, Ontario, Canada K2K 2A9 Tel: +1 (613) 592 9600 Fax: +1 (613) 592 9601 www.golder.com

Associates: Operations in Africa, Asia, Australasia, Europe, North America and South Americ

Golder, Golder Associates and the GA globe design are trademarks of Golder Associates Corporation

Ministry of the Environment and Climate Change Ottawa District Office 2430 Don Reid Drive, Suite 103 Ottawa Ontario K1H 1E1 613-521-3450 or 1-800-860-2195 Fax: 613-521-5437 Ministère de l'Environnement et de l'Action en matière de changement climatique Bureau du district d'Ottawa 2430, promenade Don Reid, Unité 103 Ottawa (Ontario) K1H 1E1 613-521-3450 ou 1-800-860-2195 Téléc. : 613-521-5437



OTT File No: 32

### INDEX REVIEW REPORT COMMERCIAL/INDUSTRIAL/AGRICULTURAL

Attention:	Nicole MacDonald	Your File: 1407021
	Golder Associates	Date Received: August 29, 2014

Thank you for your inquiry requesting a search of records from the Ministry of the Environment and Climate Change (ministry). The ministry encourages you to use the available on-line resources to access publically-available information which may assist with your inquiry.

PROPERTY	OWNER AND LOC	ATION	
Location:	Municipality:	Ottawa	
	Address:	708 River Road Lot Concession	

#### INDEX OF NAMES FOR ORDERS

We have searched the Ottawa District Index Record of Active Orders under the Environmental Protection Act (EPA), Ontario Water Resources Act (OWRA) and the Pesticides Act (PA) issued to: and the following information has been found:

No Active Orders are outstanding

**Please Note:** For information related to any ministry Orders issued to the property in question, please request this information from the property owner. If you would like further information regarding a specific Order issued, please contact the Ottawa District Office.

Date of Search: September 4, 2014

#### RECORD OF SITE CONDITION

For information on **Records of Site Condition** filed on the Environmental Site Registry since October 1, 2004, please use the following link:

http://www.ene.gov.on.ca/environment/en/subject/brownfields/STDPROD\_075742.html

#### INDEX REVIEW REPORT COMMERCIAL/INDUSTRIAL/AGRICULTURAL

#### **INDEX OF NAMES FOR APPROVALS ISSUED SINCE 1999**

A search of the Index Record of names of all persons to whom approvals have been issued, maintained by the Director, Approvals Branch and the Regional Director, Eastern Region, and the District Manager, Ottawa District, under Section 19 EPA and Section 13 OWRA and the following information has been provided :

**Issue Date** 

Туре	Number	Issued To	

Section 9 EPA (Air)

Section 39 EPA (Waste Management)

Section 52 OWRA (Water)

Section 53 OWRA (Municipal/Private) Industrial Sewage)

Other

The ministry's Access Environment is an on-line, map-based search tool designed to allow the public, guick and easy access to MOE approvals and registration information from December 1999 onward. Access Environment currently displays Environmental Compliance Approvals (ECA), Renewable Energy Approvals (REA) and registrations on the Environmental Activity and Sector Registry (EASR). ECAs include all Certificates of Approval (CofAs) previously issued under the Environmental Protection Act (EPA) and approvals previously issued under s.53 of the Ontario Water Resources Act (OWRA). You can access this information from the MOE website or at the following link:

www.accessenvironment.ene.gov.on.ca/AEWeb/ae/GoSearch.action?search=basic&lang=en

Copies of ECAs prior to 1999 can be obtained through a request to the ministry's Information Unit at the Environmental Approvals, Access and Service Integration Branch – the form is available at: http://www.ontario.ca/environment-and-energy/request-copy-environmental-compliance-approval

#### Please Note:

 $\boxtimes$ 

1) The information provided above is based solely on the address(es) and name(s) of the present and past owners provided by you.

2) The Index Record of Names to whom approvals have been issued, maintained by the Regional Director and District Manager, has been searched back to 1999. 3)

A search of our records does NOT indicate whether there are:

- other uses for which an approval may have been required, nor

- other uses on the property or in the vicinity that may affect the suitability of the property, for the use proposed to be made of it

If a comprehensive knowledge of the property and the nearby lands and their environmental condition is required, you must examine them and other relevant records yourself, with the aid of a qualified person, if needed.

No Approvals have been issued.

Date of Search: September 4, 2014

#### INDEX REVIEW REPORT COMMERCIAL/INDUSTRIAL/AGRICULTURAL

Additional site information related to the **location of landfill sites** in the province can be found at the following link:

http://www.ontario.ca/environment-and-energy/small-landfill-sites

http://www.ontario.ca/environment-and-energy/map-large-landfill-sites

The ministry's **Hazardous Waste Information Network (HWIN**) can also be accessed to search for information on generators, carriers, and receivers of subject waste in the province at the following link: <u>www.hwin.ca</u>

The ministry's **Environmental Compliance Reports** provide information about contaminant discharges to water and emissions to air that exceed limits found in legislation, <u>environmental approvals</u>, orders and/or policies/guidelines and can be accessed at the following link: <u>http://www.ontario.ca/environment-and-energy/environmental-compliance-reports</u>

Information on **environmental penalties**, which are monetary penalties that can be imposed by the ministry for some industrial spills, can be assessed at the following link: <u>http://www.ontario.ca/government/search-results?guery=Environmental+penalties&op=Search</u>

Additional ministry information can be accessed through the **Government of Ontario's Open Data Catalogue**: <u>http://www.ontario.ca/government/open-data-ontario</u>

The ministry also encourages you to consider best practices and standards of care used within the legal community and through your associations as a guide to obtaining information related to specific property for any legal purpose.

We trust this information will help meet your requirements quickly and effectively.

Please advise your colleagues that responses to requests for searches always take some time. As a result the Ministry of the Environment and Climate Change may not be able to meet deadlines imposed by other parties on real estate and other transactions.

Thank you for your inquiry.

/	$\frown$			
Signature: Contact Name: Title:	Johanne Veilleux Administrative Assistant			
Address:	Ministry of the Environment and Climate Chang 2430 Don Reid Drive, Unit 103 Ottawa, ON K1H 1E1	je		34 12
Phone:	(613) 521-3450 Ext 221	Date:	September 4, 2014	E&OE

**Please Note:** If you would like to receive an email with all the environmental links above, please contact me at <u>johanne.veilleux@ontario.ca</u> and I will be pleased to send them to you.



DATE August 29, 2014

TO City of Ottawa Development Approvals Division

#### **PROJECT No.** 1407021

FAX No. 613-560-6006

**TOTAL PAGES 6** (Including cover sheet)

FROM Nicole MacDonald

**EMAIL** nicole\_macdonald@golder.com

# RE: INFORMATION REQUEST - PHASE I ENVIRONMENTAL SITE ASSESSMENT 708 RIVER ROAD, MANOTICK (OTTAWA)

To whom it may concern,

We are in the process of preparing a Phase I Environmental Site Assessment for the above noted property and are requesting that the City provide information from their files with respect to this property.

As per your requirements we have included the Request for Information – Phase I Environmental Site Assessment form, a disclaimer form, property owner authorization and key plan.

The information that we are requesting includes, but is not limited to, the following:

- Active Orders under the Environmental Protection Act (EPA), the Ontario Water Resources Act (OWRA), and the Pesticides Act (PA)
- Approvals
- Reports relating to environmental concerns
- Records of non-compliance or regulatory concerns
- Dumping infractions, spills or discharges to the environment
- Violations of sewer use or environmental by-laws
- Historic information related to landfill or dumpsites on or in proximity to the property
- Any other environmental information





Your usual prompt attention to this matter is appreciated. Should you have any questions please contact our office.

#### GOLDER ASSOCIATES LTD.

MMacDonald.

Nicole MacDonald, B.Eng. Environmental Consultant

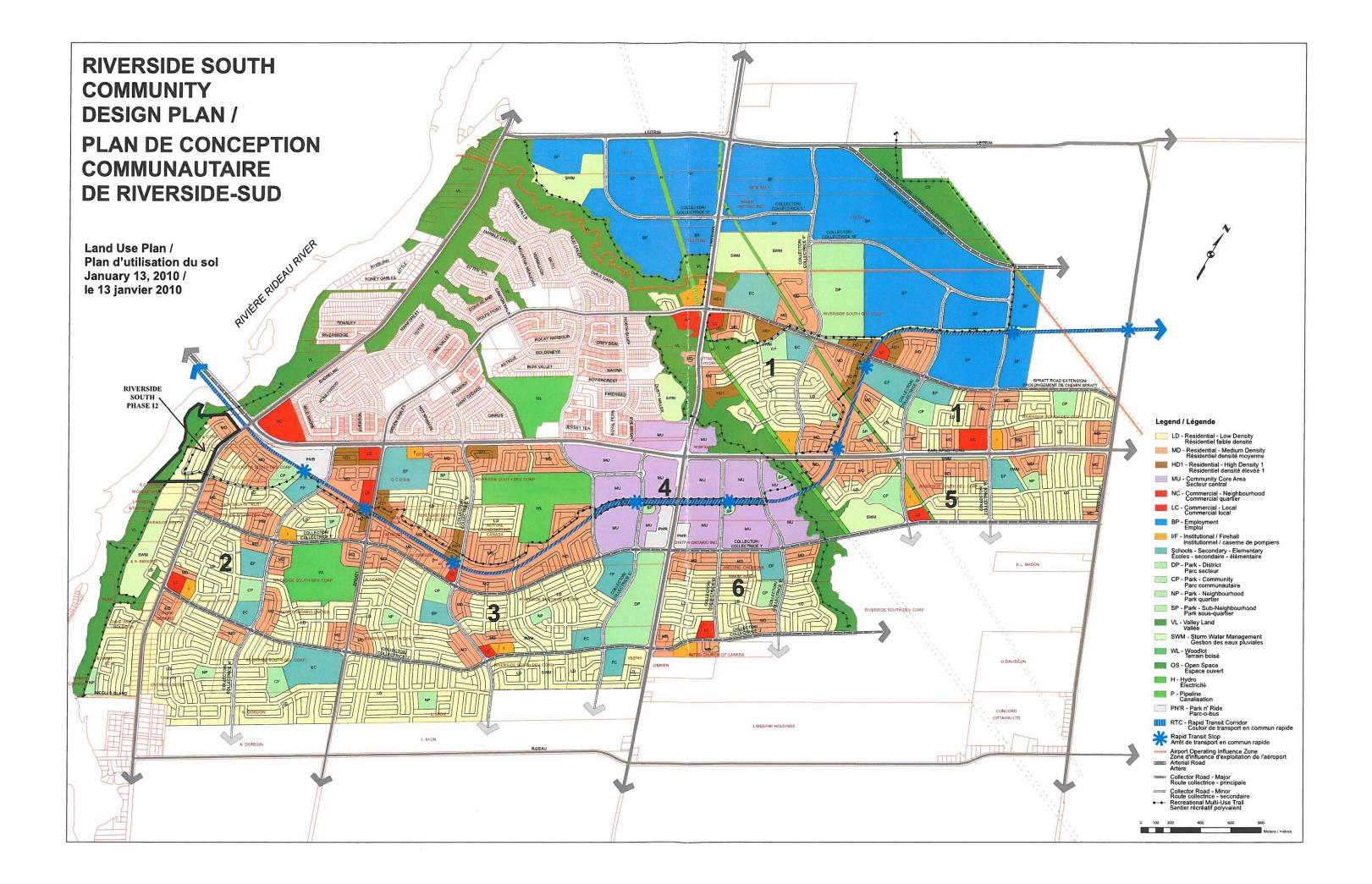
NLM

Hard copy to follow by mail: TYes Ves No

Please advise immediately if any pages are not received. The document(s) included in this transmission are intended only for the recipient(s) names above and contain privileged and confidential information. Any unauthorized disclosure, dissemination or copying of this transmission is strictly prohibited. If you have received this transmission in error, please immediately notify our receptionist by telephone and destroy this transmission. Thank you.

n:\active\2014\1122 - clg\1407021 urbandale corporation - rs phase 12 - 708 river rd\2 technical\3 info requests\hlui - 708 river\city of ottawa request 708 river.docx





# CONFIDENTIAL

File No.:1407021Deadline for Response:Sept. 15/14

Phase 1 – Environmental Site Assessment

**Request for Information** 

(Informal Request)\*

# **1. REQUESTER INFORMATION**

- a) Name of Requester: <u>Golder Associates</u>
- b) Address of Requester: <u>32 Steacie Drive, Ottawa, ON, K2K 2A9</u>
- c) Telephone Number: <u>613-592-9600</u>
- d) Site Address: Lot: <u>708 River Road</u> Concession: Street: <u>708 River Road</u> City/Town: <u>Ottawa</u> Postal Code: <u>K4M 1B2</u>
- e) Legal Plan Attached: Yes ( ) No (X)
- f) Site Owner: <u>Urbandale Corporation</u>
- g) Adjacent Property Owners: <u>Residential / Municipal</u>
- h) Date of Ownership: <u>Unknown</u> Previous Owner(s): <u>Unknown (agricultural)</u>
- i) Type of Site: (X) vacant, () residential, () commercial, () other (specify)
- j) Requestors relationship to Site: Consultant
- k) Date of Previous Request: N/A
- 1) Date of Previous ESA: <u>N/A</u>
- m) Information Requested: <u>As per cover sheet</u>

# **2. CONFIDENTIALITY**

- a) Consent Required: (X) Owner () Tenant () Purchaser () Legal\*\*
- b) Consent Obtained: (X) Owner () Tenant () Purchaser () Legal\*\*

\*(If formal MFIPPA request, please forward to Corporate Access and Privacy Coordinator, Clerk's Department)

\*\*(Consent letters must contain the information required, give authorization to requestor, and be dated and signed)

# DISCLAIMER For use with HLUI Database

CITY OF OTTAWA ("the City") is the owner of the HISTORICAL LAND USE INVENTORY ("HLUI"), a database of information on the type and location of land uses within the geographic area of Ottawa, which had or have the potential to cause contamination in soil, groundwater or surface water.

#### The City, in providing information from the HLUI, to GOLDER ASSOCIATES ("the Requester") does so only under the following conditions and understanding:

- 1. This is a free service offered by the City.
- The information which is contained in the HLUI has been compiled from publicly available records and 2. other sources of information. The HLUI may contain erroneous information given that such records and sources of information may be flawed. Changes in municipal addresses over time may have introduced error in such records and sources of information. The City is not responsible for any errors or omissions in the HLUI and reserves the right to change and update the HLUI without further notice. The City does not, however, make any commitment to update the HLUI. Accordingly, all information from the HLUI is provided "as is".
- 3. City staff will perform a search of the HLUI based on the information given by the Requester. City staff will make every effort to be accurate, however, the City does not provide an assurance, guarantee, warranty, representation (express or implied), as to the availability, accuracy, completeness or currency of information which will be provided to the Requester. The HLUI in no way confirms the presence or absence of contamination or pollution of any kind. The information to be provided by the City to the Requester is provided on the assumption that no person shall rely on it without undertaking independent verification of it for any purpose whatsoever and all liability to any such person is denied.
- 4. The City, its employees, servants, agents, boards, officials or contractors take no responsibility for any actions, claims, losses, liability, judgments, demands, expenses, costs, damages or harm suffered by any person whatsoever including negligence in compiling or disseminating information in the HLUI.
- 5. Copyright is reserved to the City.
- 6. Any use of the information provided from the HLUI which a third party makes, or any reliance on or decisions to be based on it, are the responsibilities of such third parties. The City, its employees, servants, agents, boards, officials or contractors accept no responsibility for any damages, if any, suffered by a third party as a result of decisions made as a result of an information search of the HLUI.
- 7. Any use of this service by the Requestor indicates an acknowledgement, acceptance and limits of this disclaimer.
- 8. All information collected under this request and all records provided in response to this request are subject to the provisions of the Municipal Freedom of Information and Protection of Privacy Act, R.S.O. 1990,c. M56, as amended.

Signed: MMacDould .

Per: Nicole MacDonald (Please print name) **Title: Environmental Consultant** Company: Golder Associates Ltd. Dated: \_August 29, 2014\_

This form has been prepared by Golder Associates, for client use, with regard to submissions to the City of Ottawa ("City") for environmental related information on the property noted below. It will be used by Golder Associates, who have been retained to carry out a Phase I Environmental Site Assessment.

This form is to be completed by the <u>property owner/agent</u> and forwarded to Golder Associates Ltd. who will then append it with a request for information to the City. The intent of the form is to notify the City that Golder Associates Ltd. is authorised to access the requested environmental information.

#### **Property Location Information:**

Civic Address	708 River Road, Ottawa, ON, K4M 1B2
Legal Description	

**Property Contact Information:** 

Owner	Urbandale. Corporation
Phone Number	613-731-6331
Fax Number	613-731-9226
Owner Representative Owner Representative Signature	Marg Jarvis Ally John X
Date	Aug. 26,2014



File Number: C10-01-14-0219

November 19, 2014

Nicole MacDonald Golder Associates 32 Steacie Drive

Sent via email [nicole\_macdonald@golder.com]

Dear Ms. MacDonald,

Re: Information Request 708 River Road, Ottawa, Ontario ("Subject Property")

## Internal Department Circulation

The Planning and Growth Management Department has the following information in response to your request for information regarding the Subject Property:

• No information was returned on the Subject Property from Departmental circulation.

### Search of Historical Land Use Inventory

This acknowledges receipt of the signed Disclaimer regarding your request for information from the City's Historical Land Use Inventory (HLUI 2005) database for the Subject Property.

A search of the HLUI database revealed the following information:

• There are no activities associated with the Subject Property.

The HLUI database was also searched for activity associated with properties located within 50m of the Subject Property. The search revealed the following:

• There are no activities associated with the properties located within 50m of the Subject Property.

Additional information may be obtained by contacting:

Shaping our future together Ensemble, formons notre avenir City of Ottawa Infrastructure Services and Community Sustainability Department Planning and Growth Management Branch

110 Laurier Avenue West, 4th Floor Ottawa, ON K1P 1J1 Tel: (613) 580-2424 ext. 14743 Fax: (613) 560-6006 www.ottawa.ca Ville d'Ottawa Services d'infrastructure et Viabilité des collectivités Direction de l'approbation des demandes d'aménagement et d'infrastructure

110, avenue Laurier Ouest, 4e étage Ottawa (Ontario) K1P 1J1 Tél.: (613) 580-2424 ext. 14743 Téléc: (613) 560-6006 www.ottawa.ca

#### **Ontario's Environmental Registry**

The Environmental Registry found at <u>http://www.ebr.gov.on.ca/ERS-WEB-External/</u> contains "public notices" about environmental matters being proposed by all government ministries covered by the Environmental Bill of Rights. The public notices may contain information about proposed new laws, regulations, policies and programs or about proposals to change or eliminate existing ones. By using keys words i.e. name of proponent/owner and the address one can ascertain if there is any information on the proponent and address under the following categories: Ministry, keywords, notice types, Notice Status, Acts, Instruments and published date (all years).

## **The Ontario Land Registry Office**

Registration of real property is recorded in the Ontario Land Registry Office through the Land Titles Act or the Registry Act. Documents relating to title and other agreements that may affect your property are available to the public for a fee. It is recommended that a property search at the Land Registry Office be included in any investigation as to the historic use of your property. The City of Ottawa cannot comment on any documents to which it is not a party.

Court House 161 Elgin Street 4th Floor Ottawa ON K2P 2K1 Tel: (613) 239-1230 Fax: (613) 239-1422

Please note, as per the HLUI Disclaimer, that the information contained in the HLUI database has been compiled from publicly available records and other sources of information. The HLUI may contain erroneous information given that the records used as sources of information may be flawed. For instance, changes in municipal addresses over time may introduce error. Accordingly, all information from the HLUI database is provided on an "as is" basis with no representation or warranty by the City with respect to the information's accuracy or exhaustiveness in responding to the request.

Furthermore, the HLUI database and the results of this search in no way confirm the presence or absence of contamination or pollution of any kind. This information is provided on the assumption that it will not be relied upon by any person for any purpose whatsoever. The City of Ottawa denies all liability to any persons attempting to rely on any information provided from the HLUI database.

Please note that in responding to your request, the City of Ottawa does not guarantee or comment on the environmental condition of the Subject Property. You may wish to contact the Ontario Ministry of Environment for additional information.

If you have any further questions or comments, please contact Alejandra Garavito at 613-580-2424 ext. 14743 or HLUI@ottawa.ca.

Sincerely,

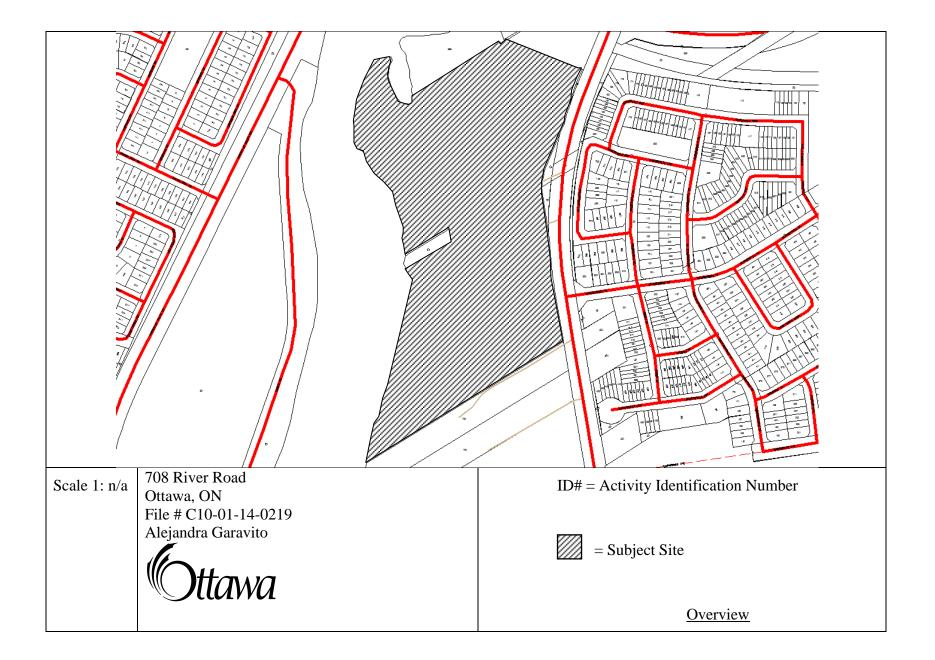
alyntifuito

For David Wise, MUP, MCIP, RPP Program Manager Development Review (Suburban Services) - West Planning and Growth Management Department

DW/AG

Attach: 1

cc: File no. C10-01-14-0219





**DATE** August 29, 2014

TO Ministry of Natural Resources

**PROJECT No.** 1407021

FAX No. 705-755-1677

**TOTAL PAGES 2** (Including cover sheet)

EMAIL nlmacdonald@golder.com

FROM Nicole MacDonald

# RE: INFORMATION REQUEST - PHASE I ENVIRONMENTAL SITE ASSESSMENT RIVERSIDE SOUTH PHASE 12 – 708 RIVER ROAD, OTTAWA, ONTARIO

We are in the process of preparing a Phase I Environmental Site Assessment for the property noted above. For your reference we have included a site plan showing the location of the site.

It is requested that the Ministry provide an Index Review Report with respect to the following:

- Information relating to areas of natural significance in the vicinity of the Site; and,
- Any other environmental concerns that may be related to the Site and surrounding area.

Your usual prompt attention to this matter is appreciated. Should you have any questions please contact our office.

## GOLDER ASSOCIATES LTD.

MMacDonald.

Nicole MacDonald, B.Eng. Environmental Consultant

NLM

Hard copy to follow by mail: 
Yes 
No


Please advise immediately if any pages are not received. The document(s) included in this transmission are intended only for the recipient(s) names above and contain privileged and confidential information. Any unauthorized disclosure, dissemination or copying of this transmission is strictly prohibited. If you have received this transmission in error, please immediately notify our receptionist by telephone and destroy this transmission. Thank you.

n:\active\2014\1122 - clg\1407021 urbandale corporation - rs phase 12 - 708 river rd\2 technical\3 info requests\mnr request 708 river road.docx



Golder Associates Ltd. 32 Steacie Drive, Kanata, Ontario, Canada K2K 2A9 Tel: +1 (613) 592 9600 Fax: +1 (613) 592 9601 www.golder.com Golder Associates: Operations in Africa, Asia, Australasia, Europe, North America and South America

Golder, Golder Associates and the GA globe design are trademarks of Golder Associates Corporation.



END=AUG-29 13:17 START=AUG-29 13:16 MODE = MEMORY TRANSMISSION FILE NO.=330

DURATION STATION NAME/EMAIL ADDRESS/TELEPHONE NO. PAGES COMM. STN NO. 002/002 00:00:45 OK a917057551677 001



#### FACSIMILE

\*\*\*\*\*\*\*

DATE August 29, 2014 TO Ministry of Natural Resources PROJECT No. 1407021 FAX No. 705-755-1677

\*\*\*\*\* -

TOTAL PAGES 2 (Including cover sheet)

FROM Nicole MacDonald

EMAIL nimacdonald@golder.com

RE: INFORMATION REQUEST - PHASE I ENVIRONMENTAL SITE ASSESSMENT RIVERSIDE SOUTH PHASE 12-708 RIVER ROAD, OTTAWA, ONTARIO

We are in the process of preparing a Phase I Environmental Site Assessment for the property noted above. For your reference we have included a site plan showing the location of the site.

It is requested that the Ministry provide an Index Review Report with respect to the following:

Information relating to areas of natural significance in the vicinity of the Site; and, 103

Any other environmental concerns that may be related to the Site and surrounding area.

Your usual prompt attention to this matter is appreciated. Should you have any questions please contact our office.

GOLDER ASSOCIATES LTD.

MacDould .

Nicole MacDonald, B.Eng. Environmental Consultant

NLM

Hard copy to follow by mail: TYes R No

Please advise immediately if any pages are not received. The document(s) included in this transmission are intended only for the recipient(s) names above and contain privileges and confidential intometice, Ary unautorized discipiture, dissemination or copying of this transmission is strictly prohibited. If you have received this transmission in error, please immedia notify our receipionisity telephone and ostroy this transmission. Thank you.

ntactive/2014/1122 - cig/1407021 urbandale corporation - rs phase 12 - 708 river rdv2 technice//3 info requests/mmv request 708 river road.



#### Golder Associates Ltd. 32 Staacie Drive, Kanala, Onlatio, Canada K2K 2A9 Tel: +1 (613) 592 9600 Fax: +1 (613) 592 9601 www.goldo

Golder Associates: Operations in Africa, Asia, Australasia, Europe, North America and South America

Golder, Golder Associates and the GA globe design are tracements of Golder Associates Corpora

#### Ministry of Natural Resources and Forestry

Kemptville District

10 Campus Drive Postal Box 2002 Kemptville ON K0G 1J0 Tel.: 613 258-8204 Fax: 613 258-3920 Ministère des Richesses naturelles et des Forêts

District de Kemptville





Mon. Sep 29, 2014

Nicole MacDonald Golder 32 Steacie Drive Kanata, Ontario K2A 2A9

nlmacdonald@golder.com

Attention: Nicole MacDonald

Subject:Information Request - Riverside South Phase 12Site Address:708 River Rd, OttawaOur File No.2014 GLO-2796

## Natural Heritage Values

The Ministry of Natural Resources and Forestry (MNRF) Kemptville District has carried out a preliminary review of the area in order to identify any potential natural resource and natural heritage values.

Natural heritage features and values contribute to the province's rich biodiversity and provide habitat for a variety of species. The following Natural Heritage values were identified:

- River (Non-Sensitive)
- Unevaluated Wetland (Not evaluated per OWES)
- Significant Woodlands

Municipal Official Plans contain additional information related to natural heritage features. Please see the local municipal Official Plan for more information such as specific policies and direction pertaining to activities which may impact natural heritage features. For planning advice or Official Plan interpretation, please contact the local municipality.

Where natural values and natural hazards exist (e.g., floodplains), there may be additional approvals and permitting required from the local Conservation Authority. The MNR strongly recommends contacting the local Conservation Authority for further information and approvals.

Please see the MNR Kemptville Information Guide (2012) for contact information pertaining to Conservation Authorities located within the Kemptville District area.

For additional information and online mapping tools, please see the Natural Heritage Information Centre (NHIC), where additional data and files can be downloaded in both list and digital format. In addition sensitive species information can be requested and accessed through the NHIC at <u>NHICrequests@ontario.ca</u>.

In addition, the following Fish species were identified: alewife, banded killifish, black crappie, blackchin shiner, blacknose shiner, bluegill, bluntnose minnow, brassy minnow, brook silverside, brook stickleback, brown bullhead, Carps and Minnows, common carp, common shiner, creek chub, eastern silvery minnow, emerald shiner, fallfish, fathead minnow, golden shiner, greater redhorse, johnny darter, johnny darter/tesselated darter, largemouth bass, logperch, longnose dace, mimic shiner, Moxostoma sp., muskellunge, northern pike, northern redbelly dace, rock bass, shorthead redhorse, silver redhorse, smallmouth bass, spottail shiner, trout-perch, walleye, white sucker.

As per the Natural Heritage Reference Manual (Section 13; OMNR 2010) the MNR strongly recommends that an Ecological Site Assessment be carried out to more thoroughly determine the presence of natural heritage features, and Species at Risk and their habitat located on site. The MNRF can provide survey methodology for particular species at risk and their habitats. In addition, the local planning authority may have more details pertaining to the requirements of the assessment process, which will result in allow for the municipality to make planning decisions which are consistent with the Provincial Policy Statement (2014).

# Species at Risk

It is important to understand which species and habitats exist in the area and the implications of the Endangered Species Act (ESA, 2007). A review of the Natural Heritage Information Centre (NHIC) and internal records indicate that there is a potential for the following Threatened (THR) and/or Endangered (END) species on the site or in proximity to it:

- Blanding's Turtle (THR)
- Butternut (END)

All Endangered and Threatened species receive individual protection under section 9 of the ESA and receive general habitat protection under Section 10 of the ESA, 2007. Thus any potential works should consider disturbance of possible important habitat (e.g. nesting sites). Please note that as of June 30, 2013 general habitat protection applies to all Threatened and Endangered species. The habitat of these listed species is protected from damage and destruction and certain activities may require authorization(s) under the ESA.

If the proposed activity is known to have an impact on the species mentioned above or any other SAR, an authorization under the Endangered Species Act, 2007 (ESA) may be required. It is recommended that MNR Kemptville be contacted prior to any activities being carried out to discuss potential survey and mitigation measures to avoid contravention of the ESA.

In addition, one or more Special Concern species has been documented to occur either on the site or nearby. Species listed as Special Concern are not protected under the ESA, 2007. However, please note that some of these species may be protected under the Fish and Wildlife Conservation Act. Species of Special Concern for consideration:

• Snapping Turtle (SC)

If any of these or any other species at risk are discovered throughout the course of the work, and/or should any species at risk or their habitat be potentially impacted by on site activities, MNR should be contacted immediately and operations be modified to avoid any negative impacts to species at risk or their habitat until further direction is provided by MNRF.

Please note that information regarding species at risk represents the MNRF's best current available information, however, it is important to note that a lack of information for a site does not mean that additional features and values are not present. i.e.: Species at Risk (SAR) or their habitat could still be present at the location or in the immediate area. It is the responsibility of the proponent to ensure that species at risk are not killed, harmed, or harassed; or their habitat is not damaged or destroyed through the activities carried out on the site. The MNR continues to strongly encourage <u>ecological site assessments</u> to determine the potential for SAR habitat and occurrences. When a SAR or potential habitat for a SAR does occur on a site, it is recommended that the proponent contact the MNR for technical advice and to discuss what activities can occur without contravention of the Act. If an activity is proposed that will contravene the ESA (such as Section 9 or 10), the proponent must contact the MNR to discuss the potential for a permit (Section 17). For specific questions regarding the Endangered Species Act (2007) or SAR, please contact a district Management Biologist at <u>sar.kemptville@ontario.ca</u>. For more information regarding the ESA (2007), please see attached ESA Information Sheet.

As of July 1, 2013, the approvals processes for a number of activities that have the potential to impact SAR or their habitat were changed in an effort to streamline approvals processes while continuing to protect and sustainably manage Ontario's natural resources. For those activities that require registration with the Ministry, businesses and individuals will be able to do so through a new online system. For further information on which activities are authorized through this new online registration process and how to apply, please refer to the following website:

<u>http://www.mnr.gov.on.ca/en/About/2ColumnSubPage/STDPROD\_104342.html</u>. General inquiries may be directed towards Kemptville District MNR, while questions and comments involving the new online forms can be directed to the Registry Approvals Service Centre (RASC) at 1-855-613-4256 or mnr.rasc@ontario.ca.

Please note: The advice in this letter may become invalid if:

- The Committee on the Status of Species at Risk in Ontario (COSSARO) re-assesses the status of the above-named species OR adds a species to the SARO List such that the section 9 and/or 10 protection provisions apply to those species.
- Additional occurrences of species are discovered.
- Habitat protection comes into force for one of the above-mentioned species through the creation of a habitat regulation (see general habitat protection above).

This letter is valid until: Tue. Sep 29, 2015

MNRF is streamlining and automating its approvals processes for natural resource-related activities. Some activities that may otherwise contravene the ESA may be eligible to proceed without a permit from MNRF provided that regulatory conditions are met for the ongoing protection of species at risk and their habitats. There are regulatory provisions for projects that have attained a specified level of approval prior to, or shortly after, the specified species or its habitat became protected under the ESA. There requirements include registering the activity with the Ministry of Natural Resources and Forestry, taking steps to immediately minimize adverse effects on species and habitat, and developing a mitigation plan. Anyone intending to use this regulatory provision is strongly advised to review Ontario Regulation 242/08 under the Endangered Species Act, 2007 for the full legal requirements.

For more information please check out the following link <u>http://www.ontario.ca/environment-and-energy/development-and-infrastructure-projects-and-endangered-or-threatened-species</u>

The MNRF would like to advise, by way of this letter, that we continue to be circulated on information with regards to this project. If you have any questions or require clarification please do not hesitate to contact me.

Sincerely,

Lyn Garrah District Planner lyn.garrah@ontario.ca

Encl.\ -ESA Infosheet -NHIC/LIO Infosheet

# MacDonald, Nicole

_		
Era	5	
FIU		
		-

Sent: To: Subject: squibell@tssa.org on behalf of Public Information Services <publicinformationservices@tssa.org> Friday, August 29, 2014 12:15 PM MacDonald, Nicole Re: Request for Info: 708 River Road, Ottawa, ON

Hi Nicole,

Thank you for your inquiry.

We have no record in our database of any fuel storage tanks at the subject address (addresses).

For a further search in our archives please submit your request in writing to Public Information Services via e-mail (<u>publicinformationservices@tssa.org</u>) or through mail along with a fee of \$56.50 (including HST) per location. The fee is payable with credit card (Visa or MasterCard) or with a Cheque made payable to TSSA.

Although TSSA believes the information provided pursuant to your request is accurate, please note that TSSA does not warrant this information in any way whatsoever.

Thank you and have a great day!

Regards,

Sarah Quibell

Public Information Services

TECHNICAL STANDARDS & SAFETY AUTHORITY "Putting Public Safety First" 14th Floor, Centre Tower 3300 Bloor Street West Toronto, ON M8X 2X4

<u>www.tssa.org</u> Toll-Free: 1-877-682-8772 On Fri, Aug 29, 2014 at 12:01 PM, MacDonald, Nicole <<u>Nicole\_MacDonald@golder.com</u>> wrote:

To whom it may concern,

We are in the process of preparing a Phase I Environmental Site Assessment for a site located 708 River Road, Ottawa, ON. I have attached a figure with the site location labeled, for clarity.

Could you please review your records to determine if any bulk fuel underground storage tanks (USTs) were registered on or near the above-mentioned site and if there are records of fuel spills, accidents or incidents on or near the site.

Thank you,



Nicole MacDonald (B.Eng.) | Environmental Consultant | CLAW Environmental Services Inc.

32 Steacie Drive, Kanata, Ontario, Canada K2K 2A9 T: <u>+1 (613) 592 4006 x4246</u> | F: <u>+1 (613) 592 9601</u> | C: <u>+1 (613) 266 2314</u>

E: nmacdonald@claw.ca

#### www.claw.ca

This e-mail transmission is confidential and may contain proprietary information for the exclusive use of the intended recipient. Any use, distribution or copying of this transmission, other than by the intended recipient, is strictly prohibited. If you are not the intended recipient, please notify the sender and delete all copies. Electronic media is susceptible to unauthorized modification, deterioration, and incompatibility. Accordingly, the electronic media version of any work product may not be relied upon.


Please consider the environment before printing this email.

This electronic message and any attached documents are intended only for the named recipients. This communication from the Technical Standards and Safety Authority may contain information that is privileged, confidential or otherwise protected from disclosure and it must not be disclosed, copied, forwarded or distributed without authorization. If you have received this message in error, please notify the sender immediately and delete the original message.









0 80 160 320 SCALE 1:8,000 METRES

LEGEND PHASE I ESA STUDY AREA PHASE I ESA SITE BOUNDARY

#### NOTES

THIS FIGURE IS TO BE READ IN CONJUNCTION WITH THE ACCOMPANYING GOLDER ASSOCIATES LTD. REPORT NO.1407021

#### REFERENCE

1956 AERIAL PHOTO - NATIONAL AIR PHOTO LIBRARY -A14755-110-1955 PROJECTION: TRANSVERSE MERCATOR DATUM: NAD 83 COORDINATE SYSTEM: MTM ZONE 9 VERTICAL DATUM: CGVD28

#### CLIENT URBANDALE CORPORATION

PROJECT PHASE I ENVIRONMENTAL ASSESSMENT 708 RIVER ROAD OTTAWA, ONTARIO TITLE

#### **1955 AERIAL PHOTO**



 YYYY-MM-DD
 2014-12-10

 PREPARED
 ABD

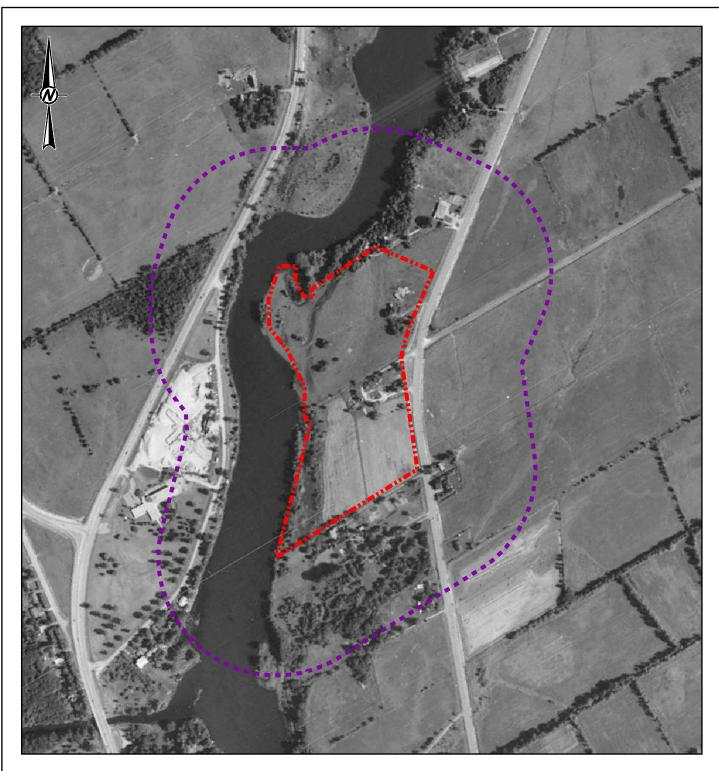
 DESIGN
 NM

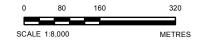
 REVIEW
 NLM

 APPROVED
 DHP

 Rev.
 APPENDIX

 0
 C1





LEGEND PHASE I ESA STUDY AREA PHASE I ESA SITE BOUNDARY

#### NOTES

THIS FIGURE IS TO BE READ IN CONJUNCTION WITH THE ACCOMPANYING GOLDER ASSOCIATES LTD. REPORT NO.1407021

#### REFERENCE

1956 AERIAL PHOTO - NATIONAL AIR PHOTO LIBRARY - A31478-161-1987 PROJECTION: TRANSVERSE MERCATOR DATUM: NAD 83 COORDINATE SYSTEM: MTM ZONE 9 VERTICAL DATUM: CGVD28

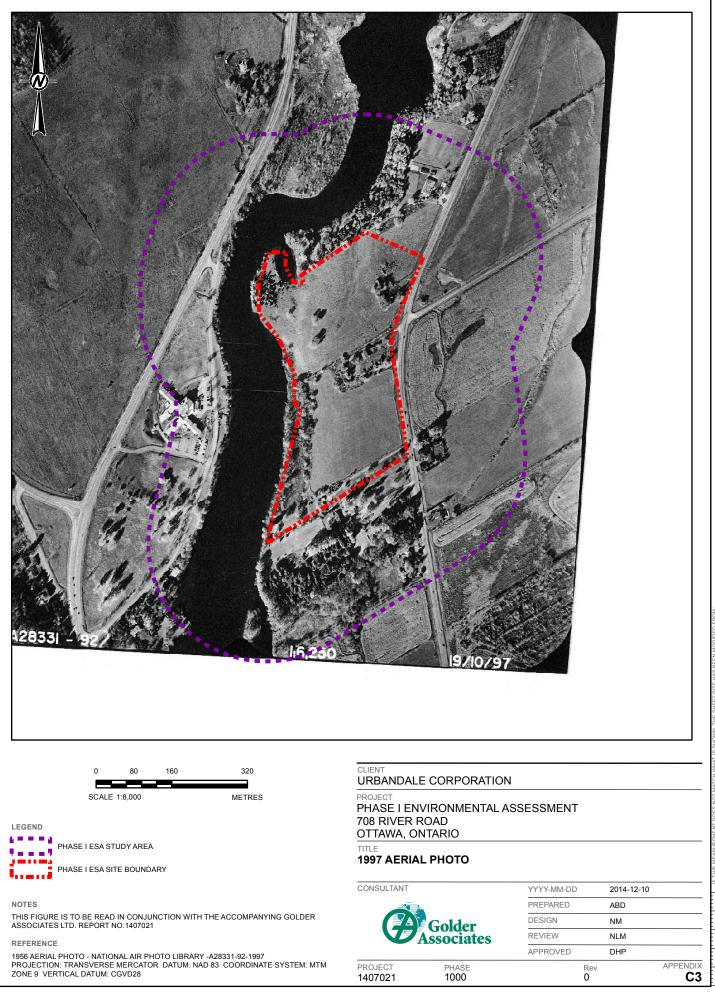
#### CLIENT URBANDALE CORPORATION

PROJECT PHASE I ENVIRONMENTAL ASSESSMENT 708 RIVER ROAD OTTAWA, ONTARIO TITLE

#### **1987 AERIAL PHOTO**



YYYY-MM-DD		2014-12-10	
PREPARED		ABD	
DESIGN		NM	
REVIEW		NLM	
APPROVED		DHP	
	Rev. 0		APPENDIX





# **APPENDIX D**

**Site Photographs** 







Photograph 1: Looking south along River Road from the north-east corner of the Site; overhead power lines and drainage ditch on west side of River Road.



Photograph 2: Looking north-east from the north-east corner of the Site; shopping plaza beyond intersection of River Road and Earl Armstrong Road.







Photograph 3: Looking north from the north-east corner of the Site; trucks and equipment on former construction area for Armstrong-Strandherd Bridge.



Photograph 4: Looking west into the Site from the east side of the Site; vacant lands and some trees with a large depression in the land.







Photograph 5: North property boundary marker and residential properties on the surrounding property north of the Site.



Photograph 6: Looking west/north-west from the northern portion of the Site; an old fence separates the residential property to the north from the Site.







Photograph 7: Downward slope on the west side of the Site towards the Rideau River.



Photograph 8: Looking west from the west side of the Site; vacant land with overgrown vegetation and bushes along the Rideau River.







Photograph 9: Rideau River to the west of the Site.



**Photograph 10:** Old fence beside the drainage ditch running along River Road.







Photograph 11: Looking north into the northern half of the Site; vacant land that is quite uneven.



Photograph 12: Looking south from the centre of the Site; an old fence runs east-west, bisecting the Site into two halves; vacant field in the southern half of the Site.







Photograph 13: Looking east from the east side of the Site; River Road followed by a residential area.

\\golder.gds\gal\Ottawa\Active\2014\1122 - CLG\1407021 Urbandale Corporation - RS Phase 12 - 708 River Rd\4 Preparation of Deliverables\Appendix D - Site Photos\Appendix D - Site Photos 1407021.doc



As a global, employee-owned organisation with over 50 years of experience, Golder Associates is driven by our purpose to engineer earth's development while preserving earth's integrity. We deliver solutions that help our clients achieve their sustainable development goals by providing a wide range of independent consulting, design and construction services in our specialist areas of earth, environment and energy.

For more information, visit golder.com

Africa Australasia Europe

+ 27 11 254 4800 + 86 21 6258 5522

+ 61 3 8862 3500

+ 356 21 42 30 20

North America + 1 800 275 3281

South America + 56 2 2616 2000

solutions@golder.com www.golder.com

Golder Associates Ltd. 32 Steacie Drive Kanata, Ontario, K2K 2A9 Canada T: +1 (613) 592 9600

