



TABLE OF CONTENTS

1	BACKGROUND	1
1.1.	DOCUMENT PURPOSE	1
1.2.	PRECEDENTS & LIMITATIONS	1
1.3.	METHODOLOGY	1
2	PROPERTY & HERITAGE RESOURCE DESCRIPTION	2
2.1.	SITE DESCRIPTION	2
2.2.	HERITAGE RESOURCES	3
2.3.	PHOTOGRAPHS	4
2.4.	SITE HISTORY	8
2.5.	"AS-IS" SITE INVESTIGATIONS	14
3	NEIGHBOURHOOD CONTEXT	. 15
3.1.	ABOUT THE IMMEDIATE NEIGHBOURHOOD	15
3.2.	HERITAGE RESOURCES IN THE SURROUNDING AREA	19
3.3.	ABOUT THE LARGER AREA	22
	PERCEIVED CHARACTER-DEFINING ELEMENTS OVERV	IEW
		. 25
4	INTRODUCTION	. 25
4.1.	INTRODUCTION	25
4.2.	1194-1196 WELLINGTON	25
5	PROPOSED DEVELOPMENT	. 27
5.1.	DESCRIPTION	27
5.2.	GRAPHIC MATERIAL REVIEWED	28
6	POTENTIAL HERITAGE IMPACT OF THE PROPOSED DEVELOPMENT	. 32
6.1. HER	ADJACENT PROPERTIES LISTED ON THE HERITAGE REGISTER AND/OR ONTAR	
7 DEV	POTENTIAL MITIGATION MEASURES FOR CONSIDERATION DURING DESIGN ELOPMENT	. 36
7.1.	POTENTIAL PHYSICAL IMPACT	36
7.2.	POTENTIAL VISUAL IMPACT	36
7.3.	POTENTIAL ASSOCIATIVE IMPACT	36

8	CONCLUSIONS	7
A1	PROPERTY INFORMATION SHEETS	8
A2	AUTHOR QUALIFICATIONS4	1
А3	3D SCANS AND BIM MODEL4	3
A4	SHADOW STUDY4	6
A5	HERITAGE INVESTIGATION OPENINGS REPORT	7

BACKGROUND

THIS REPORT IS NOT INTENDED TO **FULFILL THE REQUIREMENTS OF A FULL CULTURAL HERITAGE IMPACT** STUDY THAT IS PREPARED AS PART OF A SITE PLAN APPROVAL SUBMISSION. THE CONCLUSIONS CONTAINED HEREIN REFLECT THE EARLY STAGE OF CONCEPT DESIGN DEVELOPMENT.

1.1. Document Purpose

The proponent proposed a redevelopment of the property located at 1186-1194 Wellington Street West in Ottawa's Hintonburg neighbourhood. The purpose of this Heritage Considerations Review is to observe the potential impact of the proposed development on buildings of historic interest within the existing property and the immediate surrounding area, at the early stage of concept design development (zoning amendment application). To aid in evaluating the potential impact of a proposed development, a summary of heritage value is included for each building of historical interest. The heritage observations are exclusively limited to potential measures, intended to enhance the responsiveness of the proposed development, relative to the perceived heritage value of the subject property and do not fully consider the impact on the broader neighbourhood. At the time of this report's preparation, the Cornerstone House of Refuge Apostolic Church (CHORAC) at 1196 Wellington West is listed on the Ottawa Heritage Register, however no parts of the subject property possess an OHA Part IV designation.

1.2. Precedents & Limitations

To be relevant and effective, on a project-by-project basis, heritage conservation planning must consider related planning issues and broader Municipal objectives. When the design of a proposed development is evaluated, its merits are determined by examining a matrix of elements and considerations. This evaluation is exclusive to this study, and non-transferable to another future development.

Planning issues beyond this specific mandate will be dealt with separately, as appropriate. Heritage planning is a component part of overall community planning.

1.3. Methodology

As part of due diligence evaluation for decisions on property purchase, the Owner retained MTBA Associates Inc. to undertake a Due Diligence Heritage Review. At the time, it was determined that the Heritage Register listing may have been due to the potential for heritage fabric (covered by renovations?) on the NW entry corner of the former Elmdale Theatre. It was agreed with City Heritage planning staff that the Conservation Approach would be to undertake an investigation to ascertain if any of this fabric existed, with the results guiding the Heritage recommendations for executing the project in that area of the site. This was done and the results have been incorporated herein.

2 PROPERTY & HERITAGE RESOURCE DESCRIPTION

2.1. Site Description

The proposed project at 1186-1194 Wellington Street West is located on the border of the Hintonburg and Wellington Village neighbourhoods, in Ottawa West. The area is characterised by low to mid-rise detached homes, apartments and recent developments that range between 9 and 14-storeys. This boundary includes a parking lot and 2 attached structures fronting Wellington, including a contemporary 2-storey building with office space on the second floor and a pharmacy on the ground floor (1188-1190 Wellington St W), as well as the Cornerstone House of Refuge Apostolic Church (1194-1196 Wellington St W), formerly the Elmdale Theatre. The property is located at the intersection of Parkdale Avenue and Wellington St West. Wellington West is a Traditional Mainstreet, transit priority corridor and a "Spine Route" in the City's the Primary Urban Cycling network. Parkdale Avenue is an important arterial route connecting the neighbourhood to the Ottawa River to the north and providing a significant connection to the 417 Highway to the south.

The subject property is engrained in the history of Ottawa's industrial past. In 1818, Ottawa's earliest road, Richmond Road (now Wellington St W), was built from Richmond Landing, on LeBreton Flats, to the town of Richmond, named after the Duke of Richmond. This area was originally part of Nepean Township, making up a series of farms that ran along Richmond Rd. The area remained low-density farmland until the late 19th century, when it became the Village of Hintonburg.

The Traditional Mainstreet character and expansion of the neighbourhood increased with the arrival of the streetcar and an industrial quarter north of Wellington St. The neighbourhoods west of the subject property remained relatively undeveloped until the 1920's, explaining the presence of less-distinguished commercial buildings. With the construction of the former Grace Hospital at Parkdale Ave/Wellington St in the early 20th century, other religious institutions began to define the character of the west-end. The neighbourhood was, and remains, a diverse mixed-use area, with characteristic pre-war one to three-storey buildings. Today, a handful of properties in the immediate area have been listed on the Ottawa Heritage Register and under the Ontario Heritage Act.

Currently, the intersection of Parkdale and Wellington St W is considered the gateway to Hintonburg and Wellington Village, and is home to locally-owned restaurants, cafes, retail shops, grocery stores and health services. The area maintains a strong connection with the street, enhancing pedestrian walkability and community closeness.

2.2. Heritage Resources


The subject property of 1186-1194 Wellington St W includes the two-storey office and pharmacy, and the Cornerstone House of Refuge Apostolic Church (CHORAC), at 1194-1196 Wellington St W. Prior to the church acquiring the property in 1994, the property was home to the Elmdale Theatre, which opened in 1947. The theatre was purchased by Odeon Theatres in 1948 and eventually twinned in 1981. The building operated as a cinema until the early 1990's, when it was rented, and then subsequently purchased, by the House of God, and later named the Cornerstone House of Refuge Apostolic Church. In 2011, the Community Design Plan, or CDP, for Wellington Street, was undertaken to guide the development of private lands and any undertakings of public works (both the City and other government agencies) within the study area. The CDP was adopted in full by City Council on May 25, 2011, and as part of the Wellington West Community Design Program, the property at 1194-1196 Wellington St W (CHORAC) was added to the city of Ottawa Heritage Register.

Map showing subject site (1186-1194 Wellington St W, within the surrounding neighbourhood. Key landmarks, parks and heritage locations noted on the map.



2.3. Photographs

2 Cornerstone House of Refuge Apostolic Church, former Elmdale Theatre, corner of Wellington St W and Hamilton Avenue North. MTBA.



3 Corner fronting Wellington St W. MTBA.



4 View from Wellington St W looking southwest. *MTBA*.



View of property along Parkdale Avenue, looking west, and current Rexall parking lot. MTBA.



Back of development property facing Parkdale Avenue, looking east, and rear of St Albertus church. MTBA.



7 Back of the site, looking north, including the current Rexall Pharmacy loading zone. MTBA.



8 View down Hamilton Avenue looking south from Wellington. *MTBA*.



9 View from Wellington St W looking east. MTBA.



10 Mainstreet character along Wellington St W., just east of the site by a few blocks. *MTBA*.



11 Typical low-rise and mid-rise residential buildings south of Wellington St W, with mix of recent and pre-1945 singlefamily homes. MTBA.



12 Traditional low-rise residential neighbourhood, south of Wellington. МТВА.



13 Original early 20th century residential semi-detached red-brick construction. МТВА.



2.4. Site History

General Historical Overview

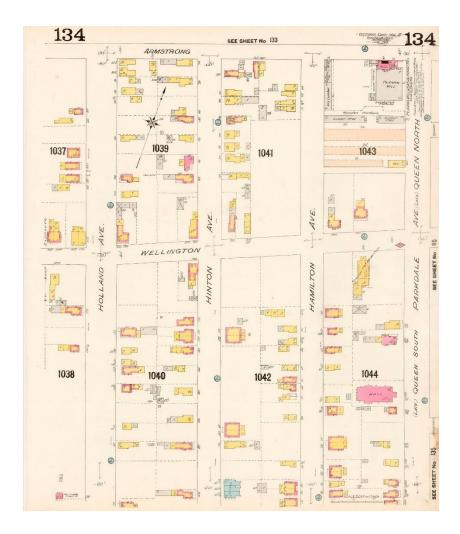
The subject property, at 1196-1196 Wellington St W (CHORAC), is located in the Ottawa neighbourhood of Hintonburg, on Wellington St W at Parkdale Ave. This corner is considered the gateway to Hintonburg to the east, and link to Wellington Village to the west. This location was originally part of the Hinton farm. The farm was first subdivided in 1874, and several lots sold. With the railway development and increasing development in the area, the Hintons decided to open part of their farm for development along Parkdale.

14 In 1875, Robert Hinton had the original farm homestead demolished and built this 21-room house in its place. (Approximate location of the currently existing Home Hardware, a few blocks from the subject site.). Kitchissippi Times.



Development was mainly residential, however, as the neighbourhood expanded, Wellington W became a main street, and mixed commercial development grew in the area. Though only a few of these original lots would be sold (from the original subdivision), much of the property was retained by the family for nearly 40 years and remained empty.


15 According to the 1902 City of Ottawa Insurance Maps (revised in 1912), one of the lots was occupied by Ottawa Cut Glass Company, however much of the adjacent land was still vacant. Library and Archives Canada.



In 1917, the lot was purchased by Harry P. Hudson, who was a Doctor in Aylmer for 45 years. Hudson also sat on the vacant property for nearly 30 years, before finally selling on January 2nd, 1946, to Reuben Zumar. The sale price on the large lot was \$3,500.00.

The lot was purchased by Zumar with the intent of building a theatre. The construction permit was issued by the City Building Department in 1946, and the theatre took over a year to build, opening on September 9, 1947. The theatre was stadium-style, with 882 seats all on one floor.

16 Elmdale Theatre c.1947. Lost Ottawa.



17 Elmdale Theatre c. 1950. *City of Ottawa Archives*.



18 Exterior of the Elmdale Theatre and corner of Wellington Ave W and Hamilton Ave N in 1956. *City of Ottawa Archives, CA038871*.



19 Elmdale Theatre, corner of Hamilton Avenue and Wellington West, 1962. City of Ottawa Archives, CA24804.



20 Elmdale Theatre c. 1973, showing early renovations that removed the original heritage fabric. Flikr.



21 Elmdale Theatre, corner of Hamilton Avenue and Wellington West, 1991, showing early renovations that removed the original heritage fabric. City of Ottawa Archives, CA024334




The new theatre building also included one commercial storefront space, facing Wellington W at the east end of the building (1194 Wellington St W). The first occupant was Morley's Fashions, a clothing store.

Theatre ownership changed hands numerous times early on. Odeon Theatres Ltd. purchased the theatre in November 1948, after they shut down their other local cinema, the Nola Theatre, also in Hintonburg. Additionally, the building saw several renovations over the years, mainly to its interior, however not exclusively. In 1965 renovations included new curtains, new carpets, a new screen, new upholstered seats, a renovated lobby, and mezzanine, an updated exterior, and a new marquee. In 1981, the Elmdale went through an additional renovation, this time to convert to a two-cinema house. Purchased by Odeon Theatres Canada, it became two cinemas of approximately 400 seats each, with a wall down the centre.

On June 30th, 1988, the theatre was sold by Cineplex Odeon to a group of partners, and the Elmdale went up for sale in 1991. The Cornerstone House of Refuge Apostolic Church (CHORAC) rented space in the facilities from 1992 until September 1994, when the theatre was sold to the Church. The church group renovated the theatre and has used the building as their place of worship ever since. The building has seen some façade updates since the church acquired the building, starting around 2007.

22 1196 Wellington St W. after CHORAC purchase. *Kitchissippi Museum*.



Despite the modifications to the building over time, 1194 Wellington St W remains significant to the area's history. The experience of the classic neighbourhood theatre creates a strong sense of nostalgia and memory, resonating strongly in the community, and the broader Ottawa area.

²³ Image of Andrew King's original artwork, *Elmdale Theatre 1947*. Part of the Tamarack Paintings, 2014. Andrewkingstudio.com



2.5. "As-Is" Site Investigations

As part of the site investigations of heritage assets, MTBA retained subconsultants If/Then Inc, to scan the existing conditions of the site. Using 3D laser scanning technology, If/Then provided MTBA with point clouds and a 3D model. This process allows for an accurate recording of 'as-is' condition of the property and its heritage assets.

24 Photo capture of 3D Building Information Model (BIM) of the property, Wellington elevation. *If/Then Architecture Inc.*



25 Photo capture of 3D Building Information Model (BIM) of the property, Hamilton elevation. *If/Then Architecture Inc.*



26 Photo capture of 3D Building Information Model (BIM) of the property, Hamilton/Wellington junction. *If/Then Architecture Inc.*



NEIGHBOURHOOD CONTEXT

3.1. About the Immediate Neighbourhood

Modern-day Wellington St W (previously Richmond Road) is one of Ottawa's oldest roads, dating to its development in 1818 linking various villas and farmhouses to the downtown core. Its proximity to the Chaudière Falls and related industries expanded the residential development of Ottawa's West end in the mid-1800's. Soon after, a recognizable core was established at the junction of Wellington St W and Parkdale Avenue. In 1907, Hintonburg was annexed to the City of Ottawa and expanded west with the arrival of the streetcar along Wellington. In the 1920's the streetcar encouraged the development of residential neighbourhoods, typically middle-class red brick construction south of Wellington St, while wood clad structures were inhabited by the working class to the north. This contributed to Hintonburg's diverse architectural styles and Mainstreet character, which saw the development of commercial, institutional, religious, and residential buildings in the first half of the 20th century.

General Historical Overview

Wellington West's Traditional Mainstreet status is characterized by its pre-1945 one to three-storey buildings, intended for commercial use and storefronts. The area continued to expand post-1945, with development along Wellington including nine to sixteen-storey residential towers. The development of mid to high-rise residential buildings and vehicular-centric development encouraged the establishment of public spaces and parks, that connect the high-rise development to the traditional main street and commercial core today.

27 Cattle Pasture, Hintonburg, 1910. Library and Archives Canada, PA-009703.



28 1191 Wellington St W, across street from site, (now World of Maps) under construction. *Kitchissippi Times*.



29 The Bank of Nova Scotia Wellington and Rosemount Ottawa branch, 1932. A few blocks from the subject site.
Photograph courtesy of the Scotiabank Archives. *Kitchissippi Times*.



30 Wellington St W and Holland Avenue Junction c. 1955. Urbsite.



31 Photograph of residential home 963 Wellington Street West, 1968. City of Ottawa Archives, CA 26014.



32 Streetcar running along Wellington Street West c. 1959. Kitchissipi.com



Historical Aerial Photographs

33 Aerial Photograph 1928. GeoOttawa.



34 Aerial Photograph 1965. GeoOttawa.



35 Aerial Photograph 1991. *GeoOttawa*.



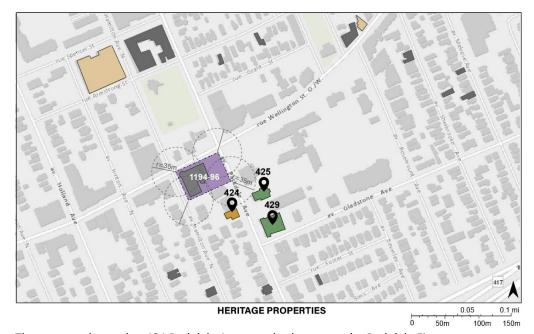
36 Aerial Photograph 2017. GeoOttawa.



3.2. Heritage Resources in the Surrounding Area

Three properties have been identified as having Cultural Heritage recognition in the immediate area of the site, two of which are listed on the City of Ottawa Heritage Reference List. The City of Ottawa's Heritage Register allows non-designated properties to have cultural heritage recognition within a municipality. Listing heritage properties can provide temporary protection for demolition orders however it provides no restrictions or guidelines regarding alterations to the property's heritage assets. The proximity of heritage registered sites to the development site illustrates the importance of the historic fabric of the neighbourhood.

37 Map of development site showing potentially affected heritage properties in the immediate area and larger neighbourhood.



The property located at 424 Parkdale Avenue, also known as the Parkdale Fire Station, is individually designated under Part IV of the Ontario Heritage Act for satisfying criteria based on design values, historical or associative values and/or contextual values.

LEGEND DEVELOPMENT SITE POTENTIALLY AFFECTED HERITAGE PROPERTIES (PART IV) NEARBY HERITAGE PROPERTIES (PART IV) POTENTIALLY AFFECTED PROPERTIES ON HERITAGE REGISTER NEARBY PROPERTIES ON HERITAGE REGISTER

429 Parkdale Avenue, Parkdale United Church

The property at 429 Parkdale Avenue was built in 1931 for the Parkdale United Church congregation, by local architects J.A. Ewart, Richards & Abra. It was designed in the Gothic Revival Style, characterised by its irregular brick massing and thin decorative elements. The property includes cornerstones from earlier churches in the area, including the Hintonburg Methodist Church built in 1903, the Bettany Presbyterian in 1911, and the Rosemount Methodist in 1916. The church features decorative stone accents, stone capped buttresses and brick banding on its campanile (bell tower). The building establishes a sense of hierarchy by contrasting the exposed stone foundation and large wooden doors at ground level with its smaller segmented arched windows at clerestory level.

38 Parkdale United Church at corner of Parkdale Avenue and Gladstone Avenue. *MTBA*



425 Parkdale Avenue, Forward House

The property located at 425 Parkdale Avenue, also known as the Forward House, was built in 1900 as a detached house. It has recently been converted into a senior's residence. The home was constructed for James A. Forward, consequently naming Forward Avenue, on the north side of Wellington Avenue. It was built in a modest Victorian-style, characterised by its cross-gable roof, decorative wood bargeboard veranda with pediment, segmented arched windows with lunettes and stone sills. It is constructed of red brick with an exposed stone foundation. The property has undergone recent upgrades to meet accessibility standards, including an exterior ramp.

39 Forward House at 425 Parkdale Avenue. МТВА.



424 Parkdale Avenue, Parkdale Fire Station

The Parkdale Fire Station at 424 Parkdale Avenue is listed under Part IV of the Ontario Heritage Act, with individual heritage designation. It was built in 1929 to designs by Ottawa Architecture firm, Millson, Burgess and Hazelgrove. It is one of three remaining fire stations in Ottawa, built pre-1930. The building has undergone extensive upgrades and served as a modern professional fire station until 1986. Due to these upgrades, the interior has not been included in the property's designation, which was issued in 1996. The exterior carries an important environmental value for its neighbourhood character and is considered a community landmark. The building features a simply decorated exterior with brick and stone detailing, including brick columns with stone caps. Its architectural value includes the brick hose drying tower, and its inclined roof structure. The first floor has two large bays for quick exit and entry of the fire engines, along with a pedestrian entry on the front façade. Its notable "Station No. 11" cast iron lettering is an original Character Defining Element. Today, the fire station is used as a venue and culinary school.

40 Parkdale Fire Station, designated under Part IV of the Ontario Heritage Act. МТВА.



3.3. About the Larger Area

According to the Wellington Street West Community Design Plan (CDP), projections estimate a significant increase in the number of dwelling units in the area, at the rate of approximately 38 dwellings per year. The Wellington Street W main street is expected to absorb the majority of the new dwelling units, through a series of redevelopment projects including additional retail space, increased density, and future transportation facilities. With these expected development projects, conserving the current character of the neighbourhood is a priority, ensuring neighbourhood landmarks, activities and built form are respected.

Parkdale Market

The Parkdale Market remains an important community event and location in the Hintonburg-Mechanicsville neighbourhood and is widely regarded as the "heart of the community." It was officially established in 1940, previously known unofficially as the 'West-End Market' as early as 1924. A petition was signed in 1925 to pass a debenture to acquire necessary infrastructure for the market's needs and in 1926 two lavatories with sewer connections were installed. As testimony to an engrained community history, the Community Design Plan (CDP) concludes the residents' desire to preserve the Parkdale Market and neighbouring Parkdale Park, particularly voicing their concern for future development around the market should serve, enhance, and strengthen its relationship to the neighbourhood.

41 Parkdale Market. Wellington West Website.



Arts District

Equally important is the community's Arts District, which lies north of the Parkdale Market between Hinton and Hamilton Avenue. The area features a series of galleries and community workshop spaces in the former Capital Wire and Cloth Building at 7 Hinton Avenue. The Art District's location next to the Parkdale Market generates a strong community hub and references the neighbourhood's industrial past.

Parkdale Avenue

Parkdale Avenue divides the mixed-use built form in the west from the low-rise residential neighbourhoods to the east and is recognized as the busiest intersection along Wellington St W. The neighbourhood south of Wellington, between Parkdale Avenue and Rosemount Avenue holds an institutional core, including the Parkdale United Church, Connaught Public School, Salvation Army's Grace Manor, and the Wellington West Retirement community development project.

Parkdale Avenue remains one of the main vistas to the Hintonburg neighbourhood, connecting to Carling Avenue and the Central Experimental Farm. This connectivity allowed for the strategic location for many institutional buildings along Parkdale Avenue, including the St. Albertus German Church, Abbeyfield Retirement home and the Parkdale United Church. The Parkdale and Holland intersections are therefore considered the 'gateways' to the Hintonburg/Mechanicsville neighbourhood. The CDP highlights policies intended to protect the historical and geographic strengths of the built form at the Parkdale Avenue and Holland Avenue intersections, by favouring development that maximizes the presence of people and activities. These policies include the development of "book-end" high-rise buildings at the major intersections.

42 St. Albertus German Speaking Catholic Parish at 416 Parkdale Avenue, formerly known as the Salvation Army Church. МТВА.



43 Queen of the Most Holy Rosary Roman Catholic Church at 1153 Wellington Street W. MTBA.



Properties between Parkdale and Hamilton distinctly divide the mixed-use core, including "through-lots" to the north that back onto Parkdale Park and the low-scale houses with mixed commercial and residential uses to the south. The development site's location along Hamilton Street ensures connectivity to the Parkdale Market and Park across from Wellington. The CDP outlines design visions for the area that include design elements along both Parkdale and Hamilton to improve the Parkdale Market and Art District's visibility.

Wellington Street West is characterised by continuous storefront buildings, creating a low-scale village character. Wellington's post-1945 developed area features nine to sixteen-storey buildings and other vehicle-centric buildings, allowing for a Mainstreet character with both storefront buildings and gaps for future public realms. The area between Rosemount and Parkdale along Wellington has seen development projects for retirement home complexes and including 1140 Wellington and Signature's Wellington West home. Salvation Army's Grace Manor long-term care facility can also be seen as an established presence of an increasing aging demographic with a willingness to remain within the Hintonburg community.

44 Wellington West Retirement
Community tower, and Canada Post
Office along Parkdale Avenue.



45 Redevelopment project at 1140
Wellington Street W, including the retention of the Bethany Hope Centre (BHC), completed between 2013-2016.



PERCEIVED CHARACTER-DEFINING **ELEMENTS OVERVIEWINTRODUCTION**

4.1. Introduction

Absent a Heritage Character Statement (since this property is not designated under Part IV or Part V of the Ontario Heritage Act), this report's authors provide herein a preliminary analysis of potential character-defining elements of the former Elmdale Theatre building within the subject property, that is listed in the City of Ottawa's Heritage Register. The purpose of preparing this overview is to establish a baseline to analyze the potential impact of the proposed development. As a note, neighbouring properties are designated under both the Ottawa Heritage Register and Part IV of the Ontario Heritage Act. Those located inside the mandated radius for consideration/evaluation of potential impact by the City of Ottawa are noted in Section 3.2.

4.2. 1194-1196 Wellington

Perceived Architectural Character-Defining Elements

In the authors' view, the corner entry architectural element of the former Elmdale Theatre (1947) is the only perceived heritage attribute of the subject properties. It contrasts with the severely minimal, rectilinear "warehouse box" of the rest of the building. Clearly, the original architects were putting all effort and funds into the "first impression arrival experience" for the cinemagoer, with the curving marquee, lighting and Moderne detailing just at this one location. Unfortunately, much, or all the heritage fabric has been removed by subsequent renovations and retrofits. The character-defining elements of this one heritage attribute are clearly visible in the 1950's photographs and included, at the time***:

- the sweeping curved corner wall up to the second storey parapet;
- the sweeping curved corner marquee, with its tripartite arrangements of wings and bands, continuous lighting, reflective smooth soffit with integrated down lighting;
- the corner column, stout in proportion and hard polished finish
- the metal* and glass entry door system, with expressive hardware and polished finish;
- the metal* scalloped or fluted wall dado-base;
- the hard polished "Vitrolite" wall cladding;
- the square display panels on either side of the entry doors;
- the square glass block window opening above the corner column on the second floor:

- the arrangements, proportions, set-backs, and over-hangs which together form the composition of a carved-out entry; and
- the classic protruding cinema signage (since removed).

***To reiterate, all or most of the heritage fabric no longer exists, rendering this statement as requiring an asterisk, since the result is that there are no heritage materials, only forms remaining. For more information, please see Field Review of Site Investigations in Appendix 4.

Environmental Character-Defining Elements

1. None.

Perceived Historical/Associative Character-Defining Elements

- 1. Structure speaks to the continuing transition of Wellington St W from residential to main street commercial.
- 2. Structure reflects adaptability of the original construction when combined to secondary additions in the rear to accommodate a range of uses beyond the originally intended commercial/theatre use.

In conclusion, an on-site investigation that took openings at strategic locations (see methodology above and in Appendix 4) confirmed that the original heritage materials no longer exist. Therefore, as per Ontario Regulation, the asset's "heritage value or interest" lies not in remaining materials, but in the intangible heritage of community gatherings at the local cinema, and in the simple form of the corner entry and sweeping curved marquee canopy, that evoke the memories of that community heritage activity.

^{*}This metal could be aluminum, stainless steel, or monel metal.

PROPOSED DEVELOPMENT

KEY PROPOSED DEVELOPMENT **HIGHLIGHTS – SUBJECT TO CHANGE AS DEVELOPMENT EVOLVES**

HEIGHT: 18 STOREY TOWER, 6 STOREY PODIUM.

GROUND FLOOR USES: COMMERCIAL AMENITY AND RESIDENTIAL LOBBY. UNDERGROUND: 3 LEVEL UNDERGROUND PARKING.

5.1. Description

The proposed development being considered for the current submission includes the full redevelopment of the subject property and results in the demolition of all existing structures on the site.

The proposed development includes the following primary components:

- A 6-storey podium and 18-storey tower at the eastern corner, with two stepbacks along Wellington Avenue West, one at the first floor and the other at the seventh floor;
- 2. An 18-storey tower with one stepback along Parkdale Avenue, at the seventh floor;
- 3. A 6-storey podium abutting Hamilton Avenue North with no stepbacks;
- 4. A one-storey connection along the southern edge of the property. This connection provides access to the underground parking at the existing rear lane and has two stepbacks; one at the ground floor and one at the first
- 5. A recessed corner plaza at the junction of Wellington Avenue West and Parkdale Avenue, with covered seating for bus queues, as an entrance to the commercial units at the ground floor;
- 6. A sweeping curved corner marquee at the ground floor, at the corner of Wellington Avenue West and Hamilton Avenue North; and
- 7. Two rooftop features including a green roof at the first floor, and a terrace at the seventh floor, distinguishing the primary architectural masses.

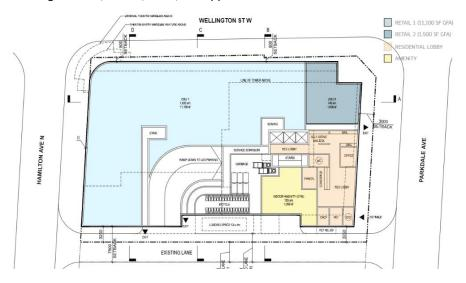
The pedestrian experience varies depending on the Wellington West frontage. The redevelopment of the corners of Parkdale/Wellington, with a range of uses at-grade to attract pedestrians and encourage publicly accessible spaces to animate, is viewed as a positive inclusion specifically in creating a gateway corner feature at the corner of Wellington Street and Parkdale Avenue, through the implementation of architectural elements.

Vehicular circulation for the development is accomplished via the underground parking garage and exit from existing rear laneway to Parkdale and Hamilton Avenue North. Automobiles can access the underground parking at the same access point.

5.2. Graphic Material Reviewed

The following summary of graphic material is based on the early schematic design documentation prepared for the Urban Design Review Panel (UDRP) 1186-1194 Wellington St W, June 4, 2021, Pre-application consultation.

46 Ground Floor Plan of the proposed development. *DIALOG*.



47 Looking towards the proposed development from the northwest (portion fronting Wellington St W). DIALOG.



48 Looking towards the proposed development from the south (portion fronting rear laneway). *DIALOG*.



49 Looking towards the proposed development from the southeast (portion fronting Parkdale Ave). DIALOG.



50 Looking southeast towards the proposed development along the corner of Wellington St W and Hamilton Ave N. DIALOG.



51 Intersection of Wellington St W and Parkdale Avenue and pedestrian $experience, looking \ southwest. \ \emph{DIALOG}.$



52 Proposed development site looking northwest along Parkdale Avenue. *DIALOG*.



53 Wellington St W Elevation. *DIALOG*.



54 Hamilton Ave N Elevation. DIALOG.



55 Parkdale Avenue Elevation, east façade. DIALOG.



56 South Elevation along rear laneway. DIALOG.



57 Roof terrace at the seventh floor and view looking north towards the Ottawa River. DIALOG.



6 POTENTIAL HERITAGE IMPACT OF THE PROPOSED DEVELOPMENT

Due to the state of schematic design at the Zoning By-law Amendment stage, there is limited detailing to illustrate the potential mitigation measures. This section and the Mitigation Measures section that follow, are intended as guides for the designers during upcoming phases, as opposed to providing definitive and final statements on the impacts on cultural heritage associated with the proposed development.

6.1. Adjacent Properties Listed on the Heritage Register and/or Ontario Heritage Act

429 Parkdale Avenue, United Church

Potential Adverse Impacts

POTENTIAL ADVERSE PHYSICAL IMPACTS

1. Due to the positioning of the proposed development relative to 429 Parkdale, there is no anticipated physical impact.

POTENTIAL ADVERSE VISUAL IMPACTS

- The scale of the proposed development represents a noticeable increase from the scale of 429 Parkdale Ave. However, it should be noted that the increase is first and foremost reflective of the approved development wrapping around Parkdale Ave and Wellington St W, as well as the scale shift elsewhere on the corridor.
- 2. During the summer season the height and positioning of the proposed development will cast a shadow over 429 Parkdale in the evening. Properties resting south of the subject property will be minorly impacted by the shadow casting. During the summer and spring periods, shadow casting towards 429 Parkdale is largely restricted to the street and portions of the adjacent sidewalk along Gladstone Avenue during sunset.

Potential Positive Impacts

POTENTIAL POSITIVE PHYSICAL IMPACTS

1. Due to the positioning of the proposed development relative to 429 Parkdale Avenue, there is no anticipated physical impact.

POTENTIAL POSITIVE VISUAL IMPACTS

1. The height and programming of the ground floor are in keeping with establishing and contributing positively to a commercial main street character, compatible in the neighbourhood of 429 Parkdale.

POTENTIAL POSITIVE ASSOCIATIVE IMPACTS

1. The presence of ground floor commercial and an increase in residential density within the subject property, are viewed positively relative to the associative value of 429 Parkdale Ave. This is because there will be more people seeking services in the area.

Unique Considerations

1. To the best of the knowledge of the authors, there are no unique considerations for 429 Parkdale Avenue that may influence the level of potential impact associated with the proposed development on this property.

425 Parkdale Avenue, Forward House

Potential Adverse Impacts

POTENTIAL ADVERSE PHYSICAL IMPACTS

Due to the positioning of the proposed development relative to 425 Parkdale, there is no anticipated physical impact.

POTENTIAL ADVERSE VISUAL IMPACTS

- 1. The scale of the proposed development represents a noticeable increase from the scale of 425 Parkdale Ave. However, it should be mentioned that the increase is first and foremost reflective of the approved development wrapping around Parkdale Ave and Wellington St W as well as the scale shift elsewhere on the corridor.
- 2. During the summer season the height and positioning of the proposed development will cast a shadow over 425 Parkdale in the evening. Properties resting south of the subject property will be minorly impacted by the shadow casting. During the summer and spring periods, shadow casting towards 425 Parkdale will cover the property in its entirety during sunset.

POTENTIAL ADVERSE ASSOCIATIVE IMPACTS

1. Incoming traffic to Wellington Avenue from Parkdale may present difficulty for vehicles exiting 425 Parkdale. The same can be said for traffic heading south, at the Gladstone and Parkdale traffic light.

Potential Positive Impacts

POTENTIAL POSITIVE PHYSICAL IMPACTS

Due to the positioning of the proposed development relative to 425 Parkdale, there is no anticipated physical impact.

POTENTIAL POSITIVE VISUAL IMPACTS

1. The height and programming of the ground floor are in keeping with establishing and contributing positively to a commercial main street character, compatible in the neighbourhood of 425 Parkdale.

POTENTIAL POSITIVE ASSOCIATIVE IMPACTS

The presence of ground floor commercial and an increase in residential
density within the subject property, are viewed positively relative to the
associative 425 Parkdale Avenue. This is because there will be more people
seeking shops and services in the area and a reinforcement of commercial
uses within the area.

Unique Considerations

 To the best of the knowledge of the authors, there are no unique considerations for 425 Beechwood Avenue that may influence the level of potential impact associated with the proposed development on this property.

424 Parkdale Avenue, Parkdale Fire Station

Potential Adverse Impacts

POTENTIAL ADVERSE PHYSICAL IMPACTS

1. Due to the positioning of the proposed development relative to 424 Parkdale, there is no anticipated physical impact.

POTENTIAL ADVERSE VISUAL IMPACTS

- Although the inclusion of mid-block connections reduces potential adverse impact associated with the shift in height between 424 Parkdale Avenue and the proposed *development*, the shift will nonetheless be significant due to the proximity of this property to the subject development. However, the church and particularly the 13-storey apartment building between the proposed development and 424 Parkdale, provide excellent mediation of this height shift and therefore in the authors' opinion, the visual impact is acceptable.
- 424 Parkdale will only have minor, insignificant shadow casting by the
 proposed development (only late evening at summer solstice period), due
 to the orientation and to the existing 13-storey building already
 immediately adjacent to 424 Parkdale. See June 21 excerpt from shadow
 study by proponents, attached in Appendix 4.

POTENTIAL ADVERSE ASSOCIATIVE IMPACTS

 Incoming traffic to Wellington Avenue from Parkdale may present difficulty for vehicles exiting 424 Parkdale. The same can be said for traffic heading south, at the Gladstone and Parkdale traffic light.

Potential Positive Impacts

POTENTIAL POSITIVE PHYSICAL IMPACTS

1. Due to the positioning of the proposed development relative to 424 Parkdale, there is no anticipated physical impact.

POTENTIAL POSITIVE ASSOCIATIVE IMPACTS

1. The programming of the proposed development has the potential to positively impact 424 Parkdale Ave and its use by adding residents to the area and by including commercial uses on the ground floor. With additional commercial uses, this portion of 424 Parkdale may potentially become more of a commercial node as more people are drawn to the area. This will minimize risk to ongoing use of the historic place.

POTENTIAL MITIGATION MEASURES FOR CONSIDERATION DURING DESIGN DEVELOPMENT

Due to the state of design development at the Zoning By-law Amendment stage, there is limited detailing that illustrates the potential recommended mitigation measures. This section and the Potential Impacts section that precedes it, are intended to act as a guide for the designers during upcoming phases, as opposed to providing definitive and final statements on the impacts on cultural heritage associated with the proposed development.

7.1. Potential Physical Impact

 During construction of the proposed development, the area should be monitored to avoid unintended impact to adjacent properties. Monitoring for vibration and other disturbances should be of high quality and continuous during construction activity, with instantaneous alarm to reduce risk of damage.

7.2. Potential Visual Impact

- Explore opportunities to add visual interest through the introduction of visual texture in the design and nuance of the lower portion of the building. The intent of this measure is to respond to the lower scaled buildings within the transitioning context. It is also intended to enhance the responsiveness of the proposed development relative to the pedestrian scale. This is particularly applicable to the Hamilton and Parkdale faces of the proposed building.
- 2. Explore opportunities to adjust the positioning, size, scale of the massing to accomplish this.
- Explore opportunities to further refine the form of the NW corner entry
 area, to evoke the form of the former Elmdale Theatre more closely at this
 location and ensure commercial uses at grade have entry/exit opportunity
 at this location.

7.3. Potential Associative Impact

 Promote public use within the eastern-most commercial unit along Wellington, and the potential commercial and patio space within a portion of the outdoor space.

CONCLUSIONS

In the authors' view, there are no significant negative heritage impacts by the proposed development concept, if suggested mitigation measures are followed.

The Conservation Approach to this project, where one building on site, the former Elmdale Theatre cinema, was listed on the City's Heritage register, was:

- 1) Undertake a "Due Diligence" Heritage Considerations Report;
- 2) Undertake a digital recording of the only portion of the cinema deemed to have potential heritage value or interest (NW corner);
- 3) Undertake site Investigative Openings to determine if any original heritage materials remained below successive renovations accumulated over years;
- 4) If no heritage material were found (as was the case see attached report in the Appendix), it would be agreed that preservation of this portion of the building would not be required; and
- 5) Some related Heritage recommendations have been made to protect community intangible and tangible heritage in the immediate vicinity.

This preliminary concept analysis suggests that there are ways to largely mitigate the impact on the perceived character-defining elements of the designated properties in the immediate vicinity and those listed on the City of Ottawa Heritage Register, as the design of the proposed development evolves. These mitigation measures are identified above in **Section 7**. Overall, they focus on evolving the design to respond to the smaller scale of the properties on the Heritage Register, in an even more sensitive manner.

As the design evolves and is refined, an update to this document in the form of a Cultural Heritage Impact Statement (CHIS) could be prepared but would not be required by the City of Ottawa, since the lack of heritage fabric nullifies the reasoning for the former cinema to be on the Register. However, there are properties in the vicinity (maximum 30 m from the subject property), designated under Part IV of the Ontario Heritage Act, that could potentially be somewhat impacted by the proposed development. The CHIS would consider how the proposed mitigation measures suggested herein are/are not considered by the refined design, and what the updated impacts on the perceived character-defining elements are, at the Site Plan Approval stage.

A1 PROPERTY INFORMATION SHEETS

A1.1. 429 Parkdale Avenue

	City of Ottawa Heritage Register
Street Name	Parkdalo
	raikuale
Address/Adresse	429, av Parkdale Ave
Common Name/Building Name	Parkdale United Church
Built As	Place of Worship
Currently Used As	Place of Worship
Construction Time Frame	1931
Architect/Builder J	J.A. Ewart, Richards & Abra
Primary Architectural Style	Gothic Revival
Secondary Architectural Style	
Roofline	Irregular
Storeys	1.5
Primary Cladding	Brick
Description &	Stone accents and stone-capped buttresses. Vertical brick banding on campanile. Gabled bays. Segmental arch windows. Double wooden doors with leaded transom window. Exposed stone foundation.
Previous Reference List	Yes
F	North wall contains cornerstones of earlier churches: Hintonburg Methodist 1903, Bethany Presbyterian 1911, Rosemount Methodist 1916. Memorial Hall was built on the north side in 1951.
Heritage Neighbourhood	Hintonburg – Mechanicsville

A1.2. 425 Parkdale Avenue

Heritage Status	City of Ottawa Heritage Register
Street Name	Parkdale
Address/Adresse	425, av Parkdale Ave
Common Name/Building Name	Forward House
Built As	Detached House
Currently Used As	Residential - Converted Dwelling
Construction Time Frame	1900
Architect/Builder	
Primary Architectural Style	Gothic Revival
Secondary Architectural Style	
Roofline	Other
Storeys	2.5
Primary Cladding	Brick
Architectural Description	L-shaped Victorian Gothic residence with cross-gable roof, decorative wood bargeboard, veranda with pediment, segmental arch windows and lunettes; stone sills and an exposed stone foundation.
Previous Reference List	Yes
Comments	Built as home of James A Forward, after whom Forward Avenue is named.
Heritage Neighbourhood	Hintonburg – Mechanicsville

A1.3. 424 Parkdale Avenue

Heritage Status	Part IV Listed, Ontario Heritage Act
Street Name	Parkdale
Address/Adresse	424, av Parkdale Ave
Common Name/Building Name	Parkdale Fire Station (Fire Station 11)
Built As	Fire Station
Currently Used As	Commercial
Construction Time Frame	1924
Architect/Builder	Richard H. Millson, Cecil Burgess and Albert J. Hazelgrove
Primary Architectural Style	Eclectic
Secondary Architectural Style	
Roofline	Flat + Tower
Storeys	2
Primary Cladding	Brick
Architectural Description	
Previous Reference List	
Comments	
Heritage Neighbourhood	City of Ottawa

A2 AUTHOR QUALIFICATIONS

Heritage & Places of Significance

MTBA's expertise in heritage development issues spans the full spectrum, from Heritage Conservation District (HCD) Studies to Cultural Heritage Impact Statements (CHIS) to adaptive reuse, and advising on development within heritage environments or with heritage structures, to suit an existing context. MTBA has high level expertise in heritage value and heritage intervention evaluations for sites considered to be places of significance.

Community & Consensus

MTBA works within both the planning and architectural environments to effectively deliver projects of a complex nature, such as challenges with zoning, public relations, or technical conservation. Working creatively with property owners and developers, municipal and provincial heritage, and planning professionals, community, and special-interest groups, as well as a broad array of stakeholders, MTBA uses wide experience facilitating workshops and design charrettes on both sides of development issues. MTBA has gained a reputation as leading community and urban conservation experts in Eastern Ontario and Western Quebec, including building and community sustainability.

Summary of Relevant Cultural Heritage Impact Statements

MTBA Associates Inc, have completed numerous Cultural Heritage Impact Statements, or similar documents, including the following selected from recent files:

- 99 Fifth Avenue, Ottawa, ON
- Kingston North Block Development, Kingston, ON
- Chateau Laurier Proposed Addition (first version), Ottawa, ON
- 205 Crichton Street Residential Addition, New Edinburgh Conservation District, Ottawa, ON
- 453 Bank Street Proposed Mixed Use Development (with Contentworks), Ottawa, ON
- 233 Armstrong Proposed Mixed Use Development, Ottawa, ON
- 72 Crichton Street Residential Addition, New Edinburgh Conservation District, Ottawa, ON
- 174 Bolton Street Multi-Unit Residential Development, Lowertown West Conservation District, Ottawa, ON
- Purdy's Mill Multi-Unit Residential Development adjacent to National Historic Site, Kingston, ON
- 1003 Prince of Wales Residential Development adjacent to a National Historic Site and UNESCO World Heritage Site, Ottawa, ON

Expertise

MARK BRANDT, Senior Conservation Architect & Urbanist, OAA, RAIC, LEED AP BD&C, CAHP, APT, is a registered professional Architect, Urbanist and Conservation Consultant with over 30 years of experience in these fields. Brandt has been called as an expert witness for both the Ontario Conservation Review Board and the Ontario Municipal Board. Clients from a range of both private and public sectors, such as real estate developers, the Ontario Heritage Trust, Government of Canada, National Capital Commission, municipalities, school boards, community associations, and many others, appreciate the broad expertise that Brandt and the Team at MTBA bring to a project, including natural and cultural conservation and cultural heritage landscapes and districts.

Mark is the former Chair of the City of Ottawa Heritage Advisory Committee (LACAC). He sits on the Board of the Association for Preservation Technology International (Co-Chair, Technical Committee for Sustainable Preservation) and is a former Board Member of the Canadian Green Building Council Ottawa Region (Chair, Existing Buildings Committee). He is a former Board Member of the Canadian Association of Heritage Professionals (CAHP) and the Algonquin College Architecture Advisory Committee, was awarded the Ontario Conservation Achievement Award and is Past President of HODI Historic Ottawa Developments Inc., among many other professional and community positions and awards.

EMILY GUY, Research Lead & Project Coordinator, brings extensive research experience and has a Bachelor and Master's degree in history, as well as a Master's in education. Emily's Professional Development focusses on Heritage Planning courses, including Cultural Resource Management at the University of Victoria. She is a key Project Manager at MTBA and works closely with the Technical team on a variety of heritage conservation projects.

Staff

The Firm runs a staff of nine professionals dedicated to wide-ranging projects, from technical analysis to community design. We work at the nexus of natural & cultural conservation and specialize in the magic that occurs when new meets old. The Firm maintains current media and communication technology, including advanced digital 3D modelling, internet media, and real time video animation, using many platforms and programs.

A3 3D SCANS AND BIM MODEL

As part of the site investigations of heritage assets, MTBA retained subconsultants If/Then Inc, to scan the existing conditions of the site. If/Then provided MTBA with point clouds and a 3D BIM (Building Information Model) model using 3D laser scanning technology. Laser scanning allows for an accurate recording of 'as-is' conditions of the property and its heritage assets. The scans then generate point clouds of information that can be used as a baseline for the creation of a BIM model.

3D Scan of site looking east along Wellington St W. If/Then Architecture Inc.



2 3D Scan of site looking southeast at corner of Wellington St W and Hamilton Ave N. If/Then Architecture Inc.



3 3D Scan of site looking south along Hamilton Ave N. *If/Then Architecture Inc.*



4 3D Scan of site looking west along Wellington St W. *If/Then Architecture Inc.*



5 Photo capture of 3D Building Information Model (BIM) of the property, Hamilton/Wellington junction. If/Then Architecture Inc.




Photo capture of 3D Building Information Model (BIM) of the property, street view. If/Then Architecture Inc.

7 Photo capture of 3D Building Information Model (BIM) of the property, Wellington St W elevation. If/Then Architecture Inc.

8 Photo capture of 3D Building Information Model (BIM) of the property, panoramic view of elevations. If/Then Architecture Inc.

Photo capture of 3D Building Information Model (BIM) of the property, Hamilton elevation. *If/Then* Architecture Inc.



A4 SHADOW STUDY

















A5 HERITAGE INVESTIGATION OPENINGS **REPORT**

20013

Heritage Condition Report

PROJECT 1196 Wellington Street West	
DATE OF VISIT(S) May 11, 2021	WEATHER Sunshine, 13 degrees Celsius
PROJECT # PERMIT # MTBA 20013	ADDRESS 1196 Wellington Street West, Ottawa
CONTRACTOR N/A	OWNER Welldale Limited Partnership
PURPOSE OF VISIT Heritage Envelope Investigative Openings	
ATTENDEES MTBA: Mark Brandt, Emily Guy; Minto: Tyrone Vine; 2 labourers	

1 General

The subject building is on the southeast corner of Wellington and Hamilton streets in Ottawa. MTBA has reviewed the site to ascertain areas where heritage materials and assemblies may be concealed by subsequent renovations and materials added since original construction. This document, a Summary of the site Heritage Investigation, in its original form as an Investigation Plan, helped guide the owner Minto's selected contractor to physically investigate (with on-site review of same by MTBA) the designated areas by creating select openings to carefully "peel away" outer layers of recent materials, without damaging the potential heritage materials below. It was determined on site the best way to do this and precise locations. In its current form, this doc is a recording of the findings of the site investigation.

Also, MTBA has undertaken a heritage recording of this "heritage corner" area in question on the building. This includes a point cloud accurate scalable drawing that can be incorporated into the future new building design set, and a BIM model that can be incorporated into the future technical set (Revit). It is included in this report.

2 Investigative Openings Taken

ITEM #	ITEM
1	Canopy fascia, main (curving) segment
2	Canopy fascia, wing (flat) segment
3	Canopy Soffit
4	Upper Wall, central portion
5	Upper Wall, southwest
6	Column
7	Lower Wall at base
8	Southwest Signage Board
9	Location of original ticket window



3 Corresponding Locations





4 Observations

ITEM #	ITEM	Images	DATE
1/2	Investigative destructive openings were done in one section of identified potential heritage fabric, to limit the amount of damage to existing cover materials (I.e. cement parging and post investigation repair. Canopy fascia, main (curving) segment, parging removed and opening created. Materials observed included parging, mesh, Styrofoam, wood, and aluminum. Opening made in metal sheet revealed lighting fixtures and ceramic insulators of original canopy. Only remaining elements were insulators, old wiring, and sockets. Fixtures had been disconnected, and no other original fabric was observed.	1, 2, 3	May 11, 2021
3	Investigation made in Canopy Soffit to determine if any components of original granite remained. Small opening made to limit exterior damage to existing parging. Removal of parging revealed mesh and Styrofoam, and wood layer. No original fabric observed.	4	May 11, 2021
4/5	Investigative opening of Upper Wall to determine if hard polished finish, or vitrolite remains behind parging. Investigative opening done in one section to limit the amount of damage to existing parging and post investigation repair. Upper Wall, central portion examined. No original fabric observed .	5, 6	May 11, 2021
6	Investigative opening done on Column to determine if any original hard polished finish, or vitrolite remains behind parging. Small opening made in existing parging revealed tiles under parging layer. Opening in tile, revealed concrete backing and no original granite. Tile part of previous renovation work. No original fabric observed.	7, 8	May 11, 2021
7	Similar investigative purpose as investigation 6, Lower Wall at base was examined to determine if hard polished "Vitrolite" wall cladding remains behind parging, under Southwest Signage Board. Wood framing was revealed, no remaining scalloped or fluted wall material observed. Additionally, no original fabric observed from Southwest Signage Board (Investigation 8).	9, 10	May 11, 2021
8	Southwest Signage Board Investigation done to determine if any original fabric, such as the metal, expressive hardware and polished finish remains from theatre signage. Cinema signage had been previously removed (unlike Eastern Signage Board – Investigation 10). Investigation first done in interior electrical/internet room, as well as exterior. Electrical room revealed that only current electrical and internet cable set up remained. Exterior investigation done during investigation 7 (to limit exterior wall damage). No original fabric observed.	11	May 11, 2021
9	Location of original ticket window/wicket observed from historical images. Investigative opening done from interior and exterior to examine if any original fabric remained. Interior exploration revealed plaster, wallpaper, insulation and wooden frame, however no original material, including glass, or frame remained. Exterior investigation conducted by removing parging, which revealed a Styrofoam board covering, and wood framing observed from inside. No original fabric observed.	12, 13, 14, 15, 16, 17	May 11, 2021
10	Investigation of existing East Signage Board done to determine if any original fabric, such as the metal, expressive hardware and polished finish remains from theatre signage. Existing sign was removed to examine wall behind. Electrical and lighting features were present, however no other	18, 19	May 11, 2021

5 Photographs

 Canopy fascia (Investigations 1&2): Location of Investigative Opening – where curved marquee meets flat section, western façade of building.



2 Canopy fascia (Investigations 1&2): Opening of parging revealed mesh, Styrofoam and wood layers. Aluminum (or tin) sheet layer required additional investigation.



Canopy fascia (Investigations 1&2): Opening of metal plate revealed original lighting fixture, original wire and ceramic insulators/sockets. No other original fabric of the marquee could be seen.



4 Soffit (Investigation 3):



5 Canopy Fascia Upper Wall (Investigation 4 & 5): Location of Opening.



Canopy Fascia Upper Wall (Investigation 4 & 5): Removal of parging revealed ceramic tile (Same as column). Tile removal revealed concrete backing. Original fabric not observed.



7 Column base (Investigation 6): Base tile removed to examine if original hard polished finish, or vitrolite, remains behind existing tile or parging. Investigation revealed ceramic tiling from previous renovation. Original Fabric not observed.



8 Column Parging (Investigation 6): Second investigative opening into column parging. Investigation revealed ceramic tile from previous renovation. Further opening on tile revealed cement backing. Original Fabric not observed.




Lower Wall at Base (Investigation 7): conducted to check for metal, expressive hardware and polished finish, scalloped or fluted wall observed in historic photographs.



10 Lower Wall at Base (Investigation 7): Lower Wall at Base, investigation revealed wood board and parging layer. No scalloped or fluted wall observed.



11 Southwest Signage Board theatre signage (Investigation 8): Interior examination from electrical/internet room. No original fabric viewed.




12 Former Ticket Booth (Investigation 9): Initial exterior investigation location.



13 Former Ticket Booth (Investigation 9): Removal of parging revealed mesh and Styrofoam with wood board.



14 Former Ticket Booth Interior (Investigation 9): Approach from interior wall location.



15 Former Ticket Booth Interior (Investigation 9): Interior wall investigation revealed drywall (gyprock), layers of wall paper.



16 Former Ticket Booth Interior (Investigation 9): Further investigation demonstrated insulation and wood layer (which was also noted in exterior investigation)



17 Former Ticket Booth Interior (Investigation 9): Wood framing examined. No original material found.



18 Eastern Signage Board (Investigation 10): Investigation 10): Remaining original fabric limited to lighting.



19 Eastern Signage Board (Investigation 10): Removal of existing signage to investigate if original fabric including lighting fixtures, the metal, expressive hardware and polished finish remain.



PREPARED BY THE CONSULTANT

Emily Guy, MTBA

ALANAS AND TITLS	CICALATURE	0.475
NAME AND TITLE	SIGNATURE	DATE

DISTRIBUTED TO	Welldale Limited Partnership
ATTACHMENTS	N/A
METHOD OF TRANSMISSION	Appendix of Heritage Considerations Document