

HOBIN

## 3D MASSING STUDY Streetviews from Besserer looking E



# HOBIN

## **250** Besserer Street

### 3D MASSING STUDY Streetviews from NorthWest corner









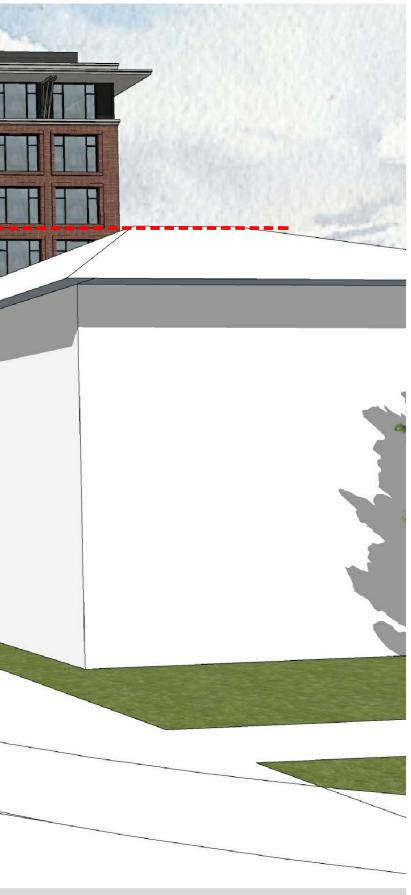




Please note: The camera view angle is set at a higher then eye level to illustrate more of the south elevation. The result is additional floors (3 vs 1) appearing to extend beyond the roofline at 149 Daly Ave. Please reference to the following streetviews taken from a pedestrian scale along Daly Ave for a realistic streetview pedestrian experience illustrating the partial top floor appearing above the rooflines along the street.

### **250** Besserer Street





#### 3D MASSING STUDY Streetviews from King Edward | Aerial above street Looking N










Streetviews from 157-161 Daly Ave.




Streetviews from 157 Daly Ave.




**250** Besserer Street

3D MASSING STUDY Streetviews from Daly Ave.





### 3D MASSING STUDY Aerial View - EAST Elevation



# HOBIN

## **250** Besserer Street

### 3D MASSING STUDY Aerial View - North Elevation





### 3D MASSING STUDY Aerial View - SOUTH Elevation