



REPORT ON

Phase One Environmental Site Assessment 100 New Orchard Avenue Ottawa, Ontario

Submitted to:

New Orchard Investment Inc. 300 Lisgar Street, Unit 909 Ottawa, Ontario K2P 0E2

REPORT

Report Number: 1658362-2000

Distribution:

1 copy - New Orchard Investment Inc. 1 e-copy - New Orchard Investment Inc. 1 copy - Golder Associates Ltd.







Executive Summary

The Executive Summary highlights key points from the report only; for complete information and findings, as well as the limitations, the reader should examine the complete report.

Golder Associates Ltd. (Golder) was retained by New Orchard Investment Inc. ("New Orchard") to conduct a Phase One Environmental Site Assessment ("Phase One ESA") of the property located at 100 New Orchard Avenue in Ottawa, Ontario (herein after referred to as the "Site" or "Phase One Property") as shown on Figures 1 and 2. At the time of the Site reconnaissance, which was conducted on May 31, 2016, the Site consisted of a 952 m² (0.1 hectare) parcel of residential land occupied by a two-storey residential building with one basement level that is divided into four apartment units and a below grade parking garage. There are also two paved driveways and a grassed front and back yard located on the Site.

It is understood that the Phase One Property is to be redeveloped with a residential building with an underground parking garage.

The Phase One ESA was completed in general accordance with Ontario Regulation (O. Reg. 153/04), as amended, and included a review of available current and historical information regarding the Site and surrounding properties, a Site reconnaissance, interviews, evaluation of readily available information, and reporting, subject to the limitations outlined in Section 9.0 of this report. Given that the Site is currently developed residential property and has not been used as an automotive garage, a bulk liquid dispensing facility or a dry cleaning facility, the Site is not considered an enhanced investigation property as defined by O. Reg. 153/04. There is no change in land use proposed; therefore the Phase One ESA has not been completed to support a Record of Site Condition.

Based on the information obtained as part of this Phase One ESA, none of the identified potentially contaminating activities (PCAs) were considered to represent an area of potential environmental concern (APEC) for the Site and a Phase Two ESA is not recommended to be carried out at the Site at this time. However, the following building-related issues of potential environmental concern were identified:

- Based on the age of the building (1945 to 1956), potential ACMs such as floor tiles, dry wall compounds, mortar and window caulking may be present in the Site building; and,
- Based on the age of the building (1945 to 1956, there is a potential for lead-based paints to be present on the walls within this building. Lead may also be present in the solder on the copper water pipes.

As a requirement of the Occupational Health and Safety Act (OH&S Act), a designated substance survey must be completed to confirm the presence/absence of any asbestos and lead containing materials or other designated substances within the on-Site buildings prior to demolition or major renovations of the buildings.

Prior to renovations or demolition of the building, ACMs must be removed in accordance with Ontario Regulation 278/05: Designated Substance - Asbestos on Construction Projects and in Buildings and Repair Operations. Other designated substances must be removed or managed in accordance within the OH&S Act.

i





At the time of preparation of this report, a response to Golder's request for information had not been received from the City of Ottawa, the Ministry of Natural Resources and Forestry, and the Ministry of the Environment and Climate Change. In addition, Golder was unable to access the below grade parking garage of the on-Site residential building during the Site visit. However, based on the body of information acquired, it is considered that the absence of this information should not likely affect the final conclusion of the Phase One ESA. Golder will review responses to these regulatory requests upon their receipt and should the responses affect the findings of this Phase One ESA, they will be forwarded to the Client. There were no material deviations to the Phase One ESA requirements set out in O.Reg. 153/04 that would cause uncertainty or absence of information that would affect the validity of the Phase One Conceptual Site Model or the findings of this Phase One ESA.





Table of Contents

EXE	KECUTIVE SUMMARYi				
1.0	INTRODUCTION				
	1.1	Phase One Property Information	1		
2.0	SCOP	E OF INVESTIGATION	1		
3.0	RECO	RDS REVIEW	2		
	3.1	General	2		
	3.1.1	Phase One Study Area Determination	2		
	3.1.2	First Developed Use Determination	2		
	3.1.3	Fire Insurance Plans	2		
	3.1.4	Chain of Title	2		
	3.1.5	City Directories	3		
	3.1.6	Environmental Reports	3		
	3.2	Environmental Source Information	3		
	3.2.1	EcoLog ERIS Report	3		
	3.2.2	Ministry of the Environment and Climate Change	6		
	3.2.3	City of Ottawa	6		
	3.2.4	Ministry of Natural Resources and Forestry (MNRF)	6		
	3.2.5	Technical Standards and Safety Authority, Fuel Safety Division Records	7		
	3.3	Physical Setting Sources	7		
	3.3.1	Aerial Photographs	7		
	3.3.2	Topography, Hydrology and Geology	10		
	3.3.3	Fill Materials	11		
	3.3.4	Water Bodies and Areas of Natural Significance	12		
	3.3.5	Well Records	12		
	3.4	Site Operating Records	12		
4.0	INTER	VIEWS	12		
5.0	SITE F	RECONNAISSANCE	13		
	5.1	General Requirements	13		
	5.2	Specific Observations at Phase One Property	13		





	5.2.1	Enhanced Investigation Property	16
	5.3	Surrounding Land Use	16
	5.4	Written Description of Investigation	17
6.0	REVIEV	V AND EVALUATION OF INFORMATION	18
	6.1	Current and Past Uses of the Site	18
	6.2	Potentially Contaminating Activity	18
	6.3	Areas of Potential Environmental Concern	20
	6.4	Conceptual Site Model	20
	6.4.1	Uncertainty and Absence of Information	22
7.0	CONCL	USIONS	24
	7.1	Record of Site Condition Based on Phase One Environmental Site Assessment Alone	24
8.0	REFER	ENCES	24
9.0	LIMITA	TIONS AND USE OF REPORT	25
10.0	STATE	MENT OF COMPLETION	26
11 N	CI OSII	DF	26

FIGURES

Figure 1: Key Plan

Figure 2: Site Plan

Figure 3: Topographic Map and Areas of Natural Significance

Figure 4: Surficial Geology

Figure 5: Drift Thickness

Figure 6: Bedrock Geology

Figure 7: Soil Survey Complex (Ontario Soils)

Figure 8: Physiography Map

APPENDIX A

Regulatory Responses

APPENDIX B

EcoLog ERIS Report, City Directories

APPENDIX C

Site Photographs

APPENDIX D

Aerial Photographs





1.0 INTRODUCTION

1.1 Phase One Property Information

Golder Associates Ltd. ("Golder") was retained by New Orchard Investment Inc. ("New Orchard") to conduct a Phase One Environmental Site Assessment ("Phase One ESA") of the following property:

Municipal Address	100 New Orchard Avenue
Property Identification Number	039700012
Legal Description	Concession 10F, Part of Lot 24, City of Ottawa

The Site location is provided on Figure 1. A Site plan is provided on Figure 2.

Authorization to proceed with this investigation was received from Mr. Kevin Zhang on May 31, 2016. The contact information for the Site is:

Site Owner / Client	Address	Contact Information	
New Orchard Investment Inc.	300 Lisgar Street, Unit 909 Ottawa, Ontario K2P 0E2	Mr. Kevin Zhang Office: 613-299-5867 Email: kevinzhang@cgmail.com	

2.0 SCOPE OF INVESTIGATION

A Phase One ESA is a preliminary qualitative assessment of the environmental condition of a property, based on a review of current activities and historical information for the Site and a review of relevant and readily available environmental information for the surrounding properties located within a 250 metre ("m") radius of the boundary of the Site (collectively referred to as the "Phase One Study Area"). The boundary of the Phase One Study Area is presented in Figure 2.

According to Ontario Regulation ("O.Reg.") 153/04 *Records of Site Condition*, the objectives of a Phase One ESA are to:

- 1) Develop a preliminary determination of the likelihood that one or more contaminants have affected any land or water on, in, or under the Site;
- Determine the need for a Phase Two Environment Site Assessment ("ESA");
- 3) Provide a basis for carrying out a Phase Two ESA;
- 4) Provide adequate preliminary information about environmental conditions in the land or water on, in, or under the Site for the conduct of a risk assessment following completion of a Phase Two ESA; and,
- 5) Identify and report on evidence of actual and/or potential contamination on the Site from current and historical activities at the Site or from adjacent properties.





3.0 RECORDS REVIEW

3.1 General

3.1.1 Phase One Study Area Determination

For the purpose of this Phase One ESA, the Phase One Study Area is the area within a 250 m radius of the boundary of the Site. Based on Golder's review of the historical and current information compiled as part of this Phase One ESA for the area surrounding the Site and observations of neighbouring properties made during the Site visit, it was concluded that an assessment of information pertaining to properties within 250 m of the boundary of the Site was sufficient to achieve the objectives of the Phase One ESA.

3.1.2 First Developed Use Determination

The date of first developed use of the Phase One Property was determined based on review of the aerial photographs, the fire insurance plans (FIPs), the city directories and the EcoLog Environment Risk Information Service Ltd. (ERIS) report. The Phase One Property is vacant undeveloped land in the 1945 aerial photograph; however, the 1956 FIP shows that the Phase One Property was occupied by a residential house at that time. Therefore, the first development on the Phase One Property was determined to be sometime between 1945 and 1956, and included the current Site building.

3.1.3 Fire Insurance Plans

Golder conducted a search of available Fire Insurance Plans (FIPs) for the Phase One Property and the surrounding properties within the Phase One Study Area. The only FIP available for the Site and surrounding properties was a 1956 FIP. This FIP indicated that the Site was developed with a residential dwelling fronting on New Orchard Avenue and that the surrounding properties within the Phase One Study Area were mainly occupied by single residential buildings and a few commercial properties. The CP railway is shown running southwest to northeast on the adjacent lands northwest of the Site and is located approximately 10 m from the Site. In addition, the Ottawa Electric Railway is located on the adjacent lands south of the Site running parallel to the CP railway. Noteworthy commercial properties on the surrounding properties south of the Site are as follows:

- A hydro substation is located immediately south of the Site at 106 New Orchard Avenue (currently 108 New Orchard Avenue). The 1956 FIP shows that the substation building is located on the northeast corner of the property and that the transformers are located on the southern portion of the property; and,
- A retail fuel outlet with two associated fuel USTs is located at 1051 Richmond Road (currently 1075 Richmond Road), approximately 155 m south of the Site.

Based on the review of the FIPs, the former presence of a railway, a hydro substation and a retail fuel outlet with fuel USTs within the Phase One Study Area are off-Site PCAs.

3.1.4 Chain of Title

From Golder's review of aerial photography and other information, the Phase One Property has been developed as a residential property since sometime between 1945 and 1956. Chain of Title information was not ordered as it was deemed that the other information from the records review would satisfy the objectives of the records search and that the information to be provided in a Chain of Title would not contribute additional environmental information relevant to the Phase One ESA.





3.1.5 City Directories

Golder ordered a street directory search from EcoLog ERIS. A review of historical street directories for the years 1949, 1954, 1959, 1965, 1969, 1974, 1979, 1984, 1990, 1995/96, 2000/01, 2005/06 and 2011 was completed by EcoLog ERIS for the Phase One Property and select surrounding properties (within 250 m).

Based on Golder's review of the city directory information, the following summarizes the noteworthy findings of the street directory review:

- The Phase One Property, located at 100 New Orchard Avenue, was listed as a residential property with one to two tenants in the 1959 and subsequent directories. The Phase One Property was not listed in the street directories searched prior to 1959;
- 99 New Orchard Avenue was listed as a nursing home in the street directories searched between 1969 and 1984 and as a nursing home and a multi-tenant residential building in the 1990 and subsequent street directories. It is likely that the multi-tenant residential building is referring to the nursing home;
- 108 New Orchard Avenue (formerly 106 Richmond Road) was listed as a multi-tenant residential property in the street directories searched between 1990 and 2011;
- 118 New Orchard Avenue was listed as a multi-tenant residential property in the 1960 and subsequent street directories with the exception of the 1984 and 1990 street directories in which it was not listed;
- 1047 Richmond Road was listed as a car dealership in the 1965 and subsequent street directories;
- 1071 Ambleside Drive was listed as multi-tenant residential property in the 1965 street directories and as a mixed residential and commercial property occupied by a multi-tenant residential building and a variety of commercial companies in the 1969 and subsequent street directories. None of the commercial companies that have been located on this property are considered to be PCAs;

Based on the review of the street directories, no PCAs were identified on the Site. However, the car dealership located at 1047 Richmond Road is likely to have had a service location/automotive garage and as such is considered to be an off-Site PCA.

3.1.6 Environmental Reports

No previous environmental reports related to the Phase One Study Area were available for review.

3.2 Environmental Source Information

3.2.1 EcoLog ERIS Report

Golder contracted EcoLog ERIS to conduct a search of environmental sources, including federal, provincial, and private sector databases, for information on the Phase One Property and Study Area. The EcoLog ERIS report is provided in Appendix B.





The databases searched included the following:

Federal	Provincial	Private	
 Contaminated Sites on Federal Land Environmental Effects Monitoring Environmental Issues Information System Federal Convictions Fisheries & Oceans Fuel Storage Tanks Indian & Northern Affairs Fuel Tanks National Analysis of Trends in Emergencies System (NATES) National Defence & Canadian Forces Fuel Storage Tanks National Defence & Canadian Forces Spills National Defence & Canadian Forces Waste Disposal Sites National Environmental Emergencies System (NEES) National PCB Inventory National PCB Inventory Parks Canada Fuel Storage Tanks Transport Canada Fuel Storage Tanks Transport Canada Fuel Storage Tanks 	 Abandoned Aggregate Inventory Abandoned Inventory Aggregate Mine Information System Borehole Certificates of Approval Certificates of Property Use Commercial Fuel Oil Tanks Compliance and Convictions Drill Hole Database Environmental Activity and Sector Registry Environmental Compliance Approval Environmental Registry Fuel Storage Tank Fuel Storage Tank - Historic Inventory of Coal Gasification Plants and Tar Sites Inventory of PCB Storage Sites Landfill Inventory Management Ontario List of TSSA Expired Facilities Mineral Occurrences Non-Compliance Reports Ontario Oil and Gas Wells Ontario Regulation 347 Waste Generators Summary Ontario Regulation 347 Waste Receivers Summary Ontario Spills Orders Permit to Take Water Pesticide Register Private and Retail Fuel Storage Tanks Record of Site Condition TSSA Historic Incidents TSSA Incidents TSSA Variances for Abandonment of Underground Storage Tanks Waste Disposal Sites - MOECC 1991 Historical Approval Inventory Waste Disposal Sites - MOECC CA Inventory Wastewater Discharger Registration Database Water Well Information System 	 Anderson's Storage Tanks Anderson's Waste Disposal Sites Automobile Wrecking & Supplies Canadian Mine Locations Canadian Pulp and Paper Chemical Register ERIS Historical Searches Oil and Gas Wells Retail Fuel Storage Tanks Scott's Manufacturing Directory 	





The complete EcoLog ERIS report, including a brief description of each of the databases searched for the Phase One ESA, is included in Appendix B.

The following is a summary of the findings as identified within the EcoLog ERIS report for the Site and for the surrounding properties within the Phase One Study Area:

On-Site

The EcoLog ERIS report identified that there were no records found for the Site.

Surrounding Properties within 250 metres of the Site

Noteworthy records for the Phase One Study Area (excluding the Phase One Property) included the following:

- Borehole (BORE) There are seven borehole listings within the Phase One Study Area. The boreholes were completed between May 1953 and September 1972 to depths ranging between 4.3 metres below ground surface (mbgs) and 29.0 mbgs. Limestone bedrock was encountered in six of the boreholes at depths ranging between 3.0 mbgs and 7.0 mbgs. The static water levels were not reported.
- Certificates of Approval (CA) There are four Certificates of Approval (C of As) listings within the Phase One Study Area. One of the C of As was issued for municipal water, one was issued of municipal sewage and two were issued for air.
- Environmental Activity and Sector Registry (EASR) There are two records listed in the EASR database that indicate that car dealerships located at 1047 and 1075 Richmond Road were registered with the EASR as facilities that provide automotive refinishing services. These car dealerships were located approximately 55 m east/southeast and 155 m south of the Site, respectively. There was also one record in the EASR database that indicated that a nursing home (Extendicare Inc.) located at 99 New Orchard Avenue was registered as a provided or operator of a standby power system.
- Environmental Registry (EBR) Car dealerships located at 1047 and 1075 Richmond Road were listed in the Environmental Registry as have requested a C of A for discharge into the natural environmental other than water (i.e. air) in 1997 and 2002, respectively;
- Ontario Regulations 347 Waste Generators Summary (GEN) A nursing home located at 99 New Orchard Avenue was listed as a waste generating site. The records indicate that the nearby nursing home was approved as a waste generator of inorganic laboratory chemicals, waste oils and lubricants, light fuels and oil skimmings and sludge in 2006 and 2010.
- Ontario Spills (SPL) There is one record of a spill occurring within the Phase One Study Area. The spill reportedly occurred at a private residence located at 1162 Byron Avenue, approximately 225 m east of the Site, when 200 L of furnace oil spilled to a floor drain from a heating oil tank due to equipment failure. The record indicated that the spill occurred in 1988 and that environmental impact due to the spill was not anticipated.
- Water Well Information System (WWIS) There are five water wells within the Phase One Study Area. They were constructed between September 1948 and May 2007. The depths of the wells ranged from 3.6 mbgs to 29.26 mbgs and the static water levels ranges from 1.83 mbgs to 9.14 mbgs.





The EcoLog ERIS report identified car dealerships at 1047 and 1075 Richmond Road. At the time of the Site visit, the car dealerships located at these locations had automotive garages. As such, the presence of these car dealerships with associated automotive garages are considered to be off-Site PCAs. A 200 L furnace oil spill was reported to have occurred on the surrounding lands east of the Site; however, given the distance and amount of infrastructure between the Site and the location of the spill and that environmental impact due to the spill was not anticipated, it is not considered to be an issue of potential environmental concern. The EcoLog ERIS report identified a waste generating site within the Phase One Study Area. The presence of waste generators alone is not considered an issue of concern on its own as there is no information as to the handling practices at the identified sites; however, it is an indication of the presence of chemical storage.

3.2.2 Ministry of the Environment and Climate Change

The Ottawa district office of the Ontario Ministry of Environment and Climate Change (MOECC) was contacted (refer to copy of correspondence in Appendix A) to provide an Index Report with respect to active orders and approvals for the Site as detailed below:

- Active orders under the Environmental Protection Act (EPA), the *Ontario Water Resources Act* (OWRA), and the *Pesticides Act* (PA); and,
- Approvals under Sections 9 and 39 of the EPA as well as Sections 52 and 53 of the OWRA.

At the time of preparation of this report a response from the MOECC was not received.

3.2.3 City of Ottawa

Golder forwarded a request (refer to copy of correspondence in Appendix A) to the City of Ottawa ("City"), for the following information:

- Active orders under the EPA, the OWRA, and the PA;
- Approvals;
- Reports relating to environmental concerns;
- Records of non-compliance or regulatory concerns;
- Dumping infractions, spills or discharges to the environment;
- Violations of sewer use or environmental by-laws;
- Historic information related to landfill or dump sites on or in proximity to the Site; and,
- Any other environmental information.

At the time of preparation of this report a response from the City was not received.

3.2.4 Ministry of Natural Resources and Forestry (MNRF)

An information request was sent to the Ministry of Natural Resources and Forestry (MNRF) on September 22, 2016. Records requested included any information relating to areas of natural significance in the vicinity of the Site, as well as any other environmental concerns that may be related to the Site and surrounding area.

At the time of preparation of this report a response from the MNRF was not received.





3.2.5 Technical Standards and Safety Authority, Fuel Safety Division Records

The Technical Standards and Safety Authority (TSSA) maintains records related to registered underground storage tanks ("USTs") for petroleum-related products. The TSSA was contacted to establish the status of the Site and to identify outstanding instructions, incident reports, fuel oil spills or contamination records.

Ms. Prem Lal of the TSSA replied on September 26, 2016 and indicated that the TSSA did not have any records for the addresses searched for the Phase One Property or in the Phase One Study Area.

3.3 Physical Setting Sources

3.3.1 Aerial Photographs

Aerial photographs of the Site and neighbouring properties were obtained from the National Air Photo Library (Natural Resources Canada) for the years 1945 and 1982. In addition, the aerial photographs for 1958, 1965, 1976, 1991, 1999, 2002 2014 from the City Ottawa and (http://maps.ottawa.ca/geoOttawa/) were reviewed on-line. Golder selected aerial photographs based on availability and date intervals to help develop an understanding of the history of the development of the Phase One Property and Phase One Study Area. The information obtained from the aerial photographs was limited by the quality and scale of the available aerial photographs. The earliest aerial photograph available was from 1945. The aerial photographs from 1945 and 1982 are included in Appendix D.

Information obtained from the review of the aerial photographs is summarized in the following table:

Year	Site	Surrounding Area
	The Site appears to be occupied by vacant and treed land.	North: A railway running southwest to northeast is located approximately 10 m of the Site beyond which are several single residential buildings and the Ottawa River.
1945		East: Primarily vacant land with a few residential buildings. The Ottawa Electric Railway is also present approximately 150 m southeast of the Site and intersects the eastern portion of the Phase One Study Area.
		South: Mainly vacant land with some residential buildings. The Ottawa Electric Railway is located southeast of the Site between Richmond Road and Byron Avenue.
		West: A railway running southwest to northeast followed by multiple single residential buildings and the Ottawa River northwest of the Site.





Year	Site	Surrounding Area
1958 City of Ottawa geomap	The Site is occupied by a single residential house and an associated driveway.	North: Similar to 1945; however, many of the residential buildings have been removed. East: Similar to 1945 with the addition of a few roadways and residential houses southeast of the Site. South: Similar to 1945 with the addition of a few residential houses and a retail fuel outlet with two associated fuel pump islands which is located approximately 155 m south of the Site at 1075 Richmond Road (formerly 1051 Richmond Road). The adjacent property immediately south of the Site (108 New Orchard Avenue, formerly 106 New Orchard Avenue) appears to be occupied by a hydro substation as a commercial-type building and what appear to be transformers are located on this property. West: Similar to 1945; however, most of the residential buildings have been removed.
1965 City of Ottawa geomap	As per 1958.	North: The residential buildings have been removed and the banks along the Ottawa River (approximately 100 m northwest of the Site) are being filled in, likely for the construction of the Sir John A. MacDonald Parkway. East: Similar to 1958 with increasing commercial development. South: Similar to 1958; however, the Ottawa Electric Railway has been removed and a highrise residential apartment building has been constructed on the lands southwest of the Site. Another structure that is only partially roofed has been built on the hydro substation property south of the Site. Transformers may be present within this structure; however, this cannot be confirmed due to the quality of the aerial photographs. North and West: The residential buildings have been removed and the banks along the Ottawa River (approximately 100 m northwest of the Site) are being filled in, likely for the construction of the Sir John A. MacDonald Parkway.





Year	Site	Surrounding Area
1976 City of Ottawa geomap	As per 1965.	North: The railway has now been removed. The lands are now occupied by vacant and treed land with a paved pathway followed by the Sir John A. MacDonald Parkway and the Ottawa River. East: Similar to 1965 with increasing commercial and residential development. South: Similar to 1965 with the addition of another high-rise residential apartment building on the lands southwest of the Site. The original structure built on the hydro substation property immediately south of the Site has been removed; however, transformers may still be present within the other structure. In addition, the retail fuel outlet at 1075 Richmond Road has now been removed and this property is now occupied by another commercial building. West: The railway has now been removed. The lands are now occupied by vacant and treed land with a paved pathway followed by the Sir John A. MacDonald Parkway and the Ottawa River.
1982	Similar to 1976; however, an addition to the house has been made on the northern side of the building and another paved driveway is located on the northeast corner of the Site.	North, East, South and West: As per 1976.
1991 City of Ottawa geomap	As per 1986.	North, East, South and West: As per 1982.
1999 City of Ottawa geomap	As per 1986.	North: Similar to 1991; however the Trans Canada Trail has been constructed along the Ottawa River. East: As per 1991. South: Similar to 1991; however, the hydro substation is no longer present. This property is now occupied by a residential apartment building. West: Similar to 1991; however the Trans Canada Trail has been constructed along the Ottawa River.
2002 City of Ottawa geomap	Similar to 1991; however, a new roof has been put on the residential house.	North, East, South and West: As per 1999.
2014 City of Ottawa geomap	As per 2002.	North, East, South and West: As per 2002.





Based on the aerial photographs, the Phase One Property appears to have been developed with one residential building between 1945 and 1958. The current Site building has remained present on the Site since this time; however, an addition to the residential building was made on the north side of the building between 1975 and 1982. Prior to development the Phase One Property was a vacant and treed lot.

The surrounding properties north and west of the Site were developed prior to 1945 and included several residential buildings, a railway and the Ottawa River. The railway ran southwest to northeast and was located approximately 10 m northwest of the Site. It was present on these lands since prior to 1945 until sometime between 1965 and 1976. The residential buildings were removed from the lands north and west of the Site by 1965, at which time filling of the banks of Ottawa River was occurring, likely for the construction of the Site John A. MacDonald Parkway which occurred between 1965 and 1976. Since this time, the lands north and west of the Site have consisted of vacant and treed land, paved pathways, the Sir John A. MacDonald Parkway and the Ottawa River.

The adjacent lands south and east of the Site were developed with residential properties prior to 1945 but were primarily occupied by vacant land. Increasing residential and commercial development occurred on these lands between 1945 and 1976. By 1976, the adjacent lands south and east of the Site were fully developed and consisted of residential properties and well as a few commercial properties. The Ottawa Electric Railway was also present on the lands southeast of the Site since prior to 1945 until sometime between 1958 and 1965. In addition, a retail fuel outlet has been located south of the Site at 1075 Richmond Road since sometime between 1945 and 1976 and a hydro substation was located on the property immediately south of the Site (108 Richmond Road) since sometime between 1945 and 1999.

The aerial photograph review of the Site and surrounding area (within approximately 250 m) did not identify any on-Site PACs; however, it did indicate an off-Site PCA associated with the former railway, hydro substation and retail fuel outlet located within the Phase One Study Area.

3.3.2 Topography, Hydrology and Geology

The following records were reviewed to identify topographic, geologic and hydrogeological conditions at the Site. A topographic map (Ontario Base Map) showing the Site and the Phase One Study Area and the location of any water bodies is provided in Figure 3. Additional information on Site features, as observed at the time of the Site visit, is provided in Section 6.

Topic	Conditions	Comment / Source
Topography of Site and Surrounding Area	The topography of the Site and surrounding area is uneven with an overall slope to the northwest.	Site and surrounding area observations and Figure 3 – Topographic Map and Areas of Natural Significance
Overburden Soils	Till: plain with local relief (< 5 metres).	Bélanger, J. R. 2008 Urban Geology of the National Capital Area, Geological Survey of Canada, Open File 5311, 1 DVD.





Topic	Conditions	Comment / Source
Type of Bedrock	Rockcliffe Formation: sandstone, shale, limestone and dolomite.	Armstrong, D.K. and Dodge, J.E.P. 2007. Paleozoic Geology of Southern Ontario; Ontario Geological Survey, Miscellaneous Release – Data 219
Depth to Bedrock	The depth to bedrock is expected to be between 5 and 10 mbgs.	2010 Bélanger, J. R., Urban Geology of the National Capital Area, Geological Survey of Canada, Open File D3256, 2001
Inferred Near Surface Groundwater Flow	Local groundwater is anticipated to flow northwest towards the Ottawa River.	Site and surrounding area observations, Figure 1 – Key Plan and Figure 3 – Topographic Map and Areas of Natural Significance
Site Grade Relative to the Adjoining Properties	The Site appears to follow the topography of the area and is below the grade of the surrounding properties southeast of the Site, above the grade of the surrounding properties northwest of the Site and is generally at grade with the surrounding properties southwest and northeast of the Site.	Site and surrounding area observations and Figure 3 – Topographic Map and Areas of Natural Significance
Depth to Groundwater	Not identified.	N/A

It should be noted that local groundwater flow may be influenced by underground utilities (i.e., service trenches) and building structures. For example, the gravel pack used around utilities, such as a water line, can act as interceptors and redirect groundwater flow along the direction of the pipe. If a more accurate description of geology, groundwater flow and groundwater quality is required, a subsurface investigation would be necessary.

3.3.3 Fill Materials

Topic	Conditions	Comment / Source
Fill Materials	No fill materials were observed or reported. No piles of fill material were observed on the Site. Fill material may have been used for construction purposes (backfill around residential building and parking sub-grade material).	Site observations





3.3.4 Water Bodies and Areas of Natural Significance

Topic	Conditions	Comment / Source
Nearest Open Water Body	The nearest permanent watercourse is the Ottawa River which is located approximately 160 m northwest of the Site.	Site observations and Figure 1– Key Plan
Areas of Natural Significance	No areas of natural and scientific interest (ANSI) are known to be located on the Site or on the Phase One Study Area. Based on available information, the Site is not considered to be an environmentally sensitive area. However, a response from the MNRF has not been received to confirm this. As such, the Site is not considered an area of natural significance.	Figure 3 (Topographic Map and Areas of Natural Significance)

3.3.5 Well Records

Topic	Conditions	Comment / Source
Water Wells on Site (location, stratigraphy of the overburden, from ground surface to bedrock, depth to bedrock, depth to water table, drilling date, use)	Based on the EcoLog ERIS report no water wells are located on the Site.	EcoLog ERIS Report and Site observations
Water Wells on the Neighbouring Properties (location, stratigraphy of the overburden, from ground surface to bedrock, depth to bedrock, depth to water table, drilling rate, use)	Based on the EcoLog ERIS report, there are five water wells within the Phase One Study Area. They were constructed between September 1948 and May 2007. The depths of the wells ranged from 3.6 mbgs to 29.26 mbgs and the static water levels ranges from 1.83 mbgs and 9.14 mbgs.	EcoLog ERIS Report

3.4 Site Operating Records

At the time of the Site visit, the Phase One Property was developed with a residential building, two paved driveways and a vegetated front and back yard. No Site operating records were provided to Golder for review.

4.0 INTERVIEWS

At the time of the Site visit, Golder conducted an interview with Kevin Zhang of New Orchard (hereinafter referred to as the "Site Representative") to discuss information about the historical and current activities carried out on the Site. Pursuant to the requirements O.Reg. 153/04, the Site Representative was interviewed as the "current owner" with knowledge of current Site operations.

Relevant information obtained during the interview and Site visit is provided in Section 5.0.



5.0 SITE RECONNAISSANCE

5.1 General Requirements

Keith Holmes, P.Geo. of Golder visited the Site on May 31, 2016. The Site visit consisted of a walk-around the Site along with a cursory inspection of surrounding properties from the Site and publicly accessible areas. The Site was occupied by a multi-tenant residential building with a below grade parking garage beneath half the site building, two paved driveways and a grassed front and back yard.

Photographs of relevant features noted during the Site visit are provided in Appendix C.

5.2 Specific Observations at Phase One Property

The specific observations made during the Site visit are presented in the following sections.

		_
Topic	Observations	Source
Structures Number and Age of Buildings on the Site	There is one building on the Site. The southern half of the building was constructed between 1945 and 1956. The northern half of the building was constructed between 1976 and 1982.	Site observations and aerial photographs
General Descriptions of Each Building (including improvements)	The Site building is a multi-tenant, two storey residential building with one basement level. The residential house is divided into four apartment units and a below grade parking garage which is located on the northeast corner of the building. Two of the apartment units are located in the basement and the other two apartment units are located above ground. The second floor of the house is only a partial floor and is located on the northwest corner of the house. One of the main floor apartment units occupies the space on the second floor in addition to space on the main floor. Construction of the southern/older half of the building is brick on a poured concrete foundation and construction of the northern/newer half of the building is vinyl siding on a wood frame on a poured concrete foundation. The interior of the building is finished with a combination of drywall, plaster, carpet and vinyl flooring. Access was not provided to the interior of the garage at the time of the Site visit.	Site observations and Site Representative
Building Areas The footprint of the building is approximately 260 m ² .		Site observations
Number of Floors (include all levels, whether above or below ground) The residential building has three levels, two of which are aboveground and one of which is below ground. The second floor is a partial floor and is located on the northwest corner of the building.		Site observations





Topic	Observations	Source
Number, Age, and Depth of Levels Below Ground Level	The residential building has one level below ground. The below ground level located on the southern/older part of the building was constructed prior to 1945 and the below ground level on the northern/newer part of the building was constructed between 1976 and 1982.	Site observations, Site Representative and aerial photographs
Number and Details of all Aboveground Storage Tanks ("ASTs")	There were no ASTs observed on the Site at the time of Site visit. A pipe and a filled in hole for a former pipe were observed in the exterior portion of the basement foundation on the north side of the on-Site building. They are likely former fill and vent pipes for a heating oil AST that was located in the below grade parking garage. Given that the AST is no longer being used, it may have been removed from the Site; however, this could not be confirmed as access into the parking garage was not provided during the Site visit. The current and/or former presence of this AST on the Phase One Property and is an on-Site PCA. Also, based on the age of the adjacent buildings within the Phase One Study Area, there is a potential that they formerly had, or still have, fuel oil storage tanks that were most likely ASTs.	Site observations
Number and Details of all Underground Storage Tanks ("USTs")	No evidence (fill/vent pipes extending through slabs/ground surface, no staining or any obvious odours) was observed during the Site visit to indicate the current or former presence of fuel or chemical USTs on the Site. However, based on the age of the adjacent buildings within the Phase One Study Area, there is a potential that they formerly had, or may still have, fuel oil storage tanks. Although the storage tanks would have likely been ASTs, this could not be confirmed.	Site observations
Asbestos-Containing Materials (ACMs)	Based on the age of the building (1945 to 1956), potential ACMs such as floor tiles, dry wall compounds, mortar and window caulking may be present in the Site building.	Site observations





Topic	Observations	Source
Polychlorinated Biphenyls (PCB) Containing Materials and Equipment	No evidence was observed during the Site visit to indicate the current or former presence of PCB-containing material or equipment. Several pad-mounted and pole-mounted transformers were noted adjacent to the roads within the Phase One Study Area. No evidence of spills of leaks was noted in the area of the transformers at the time of the Site visit. No labels indicating whether the transformers are PCB-containing or not were noted on any of the transformers.	Site observations
Lead-Based Paints (LBPs)	Based on the age of the building (1945 to 1956), there is a potential for lead-based paints to be present on the walls within this building. Lead may also be present in the solder on copper water pipes.	Site observations
Underground Utilities Potable and Non-Potable Water Sources	The Site is connected to the municipal water supply. There were no non-potable water sources identified at the Site at the time of the Site visit.	Site observations and Site Representative
Utility Lines Present (i.e. Electrical, Natural Gas, other)	Overhead electrical lines were present along the eastern Site boundary. Overhead electrical lines also ran from the southeast corner of the house to an off-Site hydro pole located near the eastern corner of the Site.	Site observations
Sanitary/Process Wastewater Receptor Sanitary wastewater is generated on-Site and discharged to the municipal sanitary sewer. No process wastewater is generated on-Site.		Site observations
Sanitary Sewer Connection	anitary Sewer Sanitary wastewater is generated on-Site and discharged to the municipal sanitary sewer. No	
Septic Systems	None identified.	Site observations and Site Representative
Storm Water Flow	Storm water run-off is through natural soil infiltration.	Site observations
Storm Sewer Connection	rm Sewer Connection The Site is not connected to the municipal storm sewer.	
Interior of Structures Entry and Exit Points for Site Buildings	The residential building has six entry and exit points. Three of the entry and exit points, including the garage, are located on the east side of the building, one is located on the south side of the building and two are located on the west side of the building.	Site observations
Existing and Former Heating System(s) (include fuel type / source)	The Site building is heated via natural gas. Prior to natural gas it was heated with oil. The former heating oil was stored in an AST located in the basement which has likely been removed.	Site observations





Topic	Observations	Source
Existing and Former Cooling System(s) (include fuel type / source)	None identified.	Site observations
Drains, Pits, and Sumps (include current use, if any, and former use)	None identified.	Site observations
Unidentified Substances	None identified.	Site observations
Floor Stains or Corrosion Located near a Potential Discharge Location	None identified.	Site observations
Miscellaneous Exterior Location of any Current and Former Wells	None identified.	Site observations
Ground Cover (i.e., grass, gravel, soil, or pavement, etc.)	The majority of the Site exterior consists of grassed front and back yards with a few trees. Paved driveways were observed on the southeast and northeast corners of the Site.	Site observations
Current or Former Railway Lines or Spurs	None observed or reported.	Site observations.
Presence of Stained Soil, Vegetation, or Pavement	None observed.	Site observations
Presence of Stressed Vegetation	None observed.	Site observations
Areas Where Fill and/or Debris Materials Appear to Have Been Placed	No piles of fill material or debris were observed during the Site visit.	Site observations
Potentially Contaminating Activity	The current and/or former presence of a heating oil AST on the Phase One Property is an on-Site PCA.	Site observations and Site Representative
Unidentified Substances	None identified.	Site observations

5.2.1 Enhanced Investigation Property

The Site is occupied by a residential building, two paved driveways, a front yard and a backyard and has not been used as an automotive garage, a bulk liquid dispensing facility or a dry cleaning facility. As such, the Site is not considered to be an enhanced investigation property as defined by O. Reg. 153/04.

5.3 Surrounding Land Use

During the Site visit, a visual reconnaissance of the outdoor operations in the Phase One Study Area was carried out from the Site and publicly accessible areas.





The surrounding properties include residential and commercial land uses as well as greenspaces/vacant land, as illustrated on Figure 2.

North: Vacant land and a paved pathway followed by the Sir John A. MacDonald Parkway, the Trans Canada Trail and the Ottawa River.

East: New Orchard Avenue followed by a mix of residential (a nursing home, high-rise apartment building and single residential houses) and commercial development. A diesel generator with an associated diesel AST was located on the north side of the nursing home at 99 New Orchard Avenue, approximately 20 m northeast of the Site. It appeared to be in good condition and was located on a concrete pad. No evidence of spills or staining was observed in the vicinity of generator/AST. In addition, a car dealership (Metro Chrysler Dodge Jeep and Ram) with an associated automotive garage was located approximately 55 m east/southeast of the Site at the 1047 Richmond Road.

South: Residential apartment buildings and a car dealership (Ottawa Honda Pre-owned) with an associated automotive garage followed by Richmond Road, Byron Avenue and multiple single residential houses southeast of the Site. The car dealership with an automotive garage was located at approximately 155 m south of the Site at 1075 Richmond Road. A residential apartment building was located on the adjacent property south of the Site (99 New Orchard Avenue). During the Site visit, fill and vent pipes were observed in the northern exterior wall of the residential building and were likely the fill and vent pipes for a fuel AST located in the basement of the building and associated with a generator.

West: Vacant land, parking lot and paved pathway followed by the Sir John A. MacDonald Parkway, the Trans Canada Trail and the Ottawa River.

5.4 Written Description of Investigation

The Site is located at 100 New Orchard Avenue in Ottawa, Ontario and is bounded to the east by New Orchard Avenue. At the time of the Site visit, which was conducted on May 31, 2015, the Site consisted of an approximately 0.24 acre parcel of residential land occupied by a residential building, two paved driveways and a vegetated front and back yard. The residential building is two-storey building with one basement level. The building is divided into four apartment units over three levels and below grade parking garage that is located on the northern half of the basement level. The surrounding properties within the Phase One Study Area included residential and commercial land uses as well as vacant land.

During the Site visit, a pipe and a filled in hole of a former pipe were observed in the exterior portion of the basement foundation on the north side of the building. They are likely former fill and vent pipes for a heating oil AST that was located in the below grade parking garage. Given that the AST is no longer being used, it may have been removed from the Site; however, this could not be confirmed as access into the parking garage was not provided during the Site visit. The former and/or current presence of this heating oil AST is an on-Site PCA.

It was noted during the Site visit that two car dealerships, each with an associated automotive garage, were located within the Phase One Study Area. One was located approximately 55 m east/southeast of the Site at 1047 Richmond Road and the other was located approximately 155 m south of the Site at 1075 Richmond Road. A diesel generator with an associated diesel AST was observed on the nursing home property at 99 New Orchard Avenue, approximately 20 m northeast of the Site. It appeared to be in good condition and was located on a concrete pad. No evidence of spills or staining was observed in the vicinity of generator/AST. In addition, fill





and vent pipes were observed in the northern exterior wall of the residential building located immediately south of the Site (108 New Orchard Avenue). The fill and vent pipes were likely for a fuel AST located in the basement of the building and associated with a generator. The current presence of the car dealerships with associated automotive garages and fuel ASTs for generators are considered to be off-Site PCAs.

6.0 REVIEW AND EVALUATION OF INFORMATION

6.1 Current and Past Uses of the Site

The following summarizes the current and past uses of the Phase One Property:

Year(s)	Name of Owner(s)	Description of Property Use	Property Land Use according to Reg.153/04	Other Observations from Aerial Photographs, Fire Insurance Plans, Etc.
Prior to 1945	Unknown	Undeveloped	Agricultural or other use	The 1945 aerial photograph shows that the Site is undeveloped vacant land with vegetation. No aerial photograph coverage was available for prior to 1945.
1945 to 1956	Unknown	The current Site residential building was constructed on the Site between 1945 and 1956.	Residential	The 1956 FIP shows that the Site is developed with one residential building.
1956 to Present (2016)	Currently owned by New Orchard Investment Inc.; however, the name of prior owners is unknown.	Residential dwelling.	Residential	The 1956 FIP shows that the Site is developed with one residential building. The 1958 and subsequent aerial photographs show that the Site is occupied by a residential building. At the time of the Site visit, on May 31, 2016, the Site was occupied by a residential building.

6.2 Potentially Contaminating Activity

Potentially contaminating activities, which if currently or historically carried out at a Site, may contribute to an area of potential environmental concern ("APEC"). Based on the information obtained as part of this Phase One ESA, the following PCAs were identified within the Phase One Study Area:

Location	Potentially Contaminating Activity	Information Source	Rationale for Potential Contribution of the PCA to an APEC
Phase One Property	#28. Gasoline and Associated Products Storage in Fixed Tanks – Current and/or former presence of a fuel oil AST on the Site.	Site observations and Site Representative	The PCA is located on the Phase One Property. However, given that the AST was located on a concrete basement floor in the residential building and that there are no documented spills or leaks, it is not considered to represent an APEC on the Site.





Location	Potentially Contaminating Activity	Information Source	Rationale for Potential Contribution of the PCA to an APEC
Phase One Study Area	#18. Electricity Generation, Transformation and Power Stations – Former presence of a hydro substation located immediately south of the Site at 108 New Orchard Avenue (formerly 106 New Orchard Avenue).	FIPs and aerial photographs	Given that the hydro substation was located off-Site, that there have been no reported spills from the hydro substation and that future redevelopment of the Site is likely to include the removal of any soil impacts on the Site, this PCA is not considered to be a represent an APEC on the Site.
	#46. Rail Yards, Tracks and Spurs – Former presence of a railway located approximately 10 m north of the Site.	FIPs and aerial photographs	Given that there have been no reported spills along the railway, that the railway was located hydraulically down-gradient with respect to the Site and that future redevelopment of the Site is likely to include the removal of any soil impacts on the Site, this PCA is not considered to represent an APEC on the Site.
	#10. Commercial Autobody Shops – Current presence of car dealership with an automotive garage located at 1047 Richmond Road; approximately 55 m east/southeast of the Site.	Site observations, aerial photographs, City Directories and EcoLog ERIS Report	Given that this PCA is located greater than 50 m from the Site and is separated from the Site by New Orchard Avenue and its underlying services, this PCA is not considered to represent an APEC on the Site.
	#10. Commercial Autobody Shops – Current presence of car dealership with an automotive garage located at 1075 Richmond Road (formerly 1051 Richmond Road); approximately 155 m south of the Site.	Site observations, aerial photographs, City Directories and EcoLog ERIS Report	Given the distance and amount of infrastructure between the Site and this facility and that was it was located hydraulically cross-gradient with respect to the Site, it is not considered to be a PCA that will result in an APEC on the Site.
	#28. Gasoline and Associated Products Storage in Fixed Tanks – Former presence of a retail fuel outlet with two fuel USTs located approximately 155 m south of the Site at 1075 Richmond Road (formerly 1051 Richmond Road).	FIPs and aerial photographs	Given that this facility was located hydraulically down-gradient with respect to the Site and was separated from the Site by 155 m including Richmond Road and its underlying services, it is not considered to be a PCA that will result in an APEC on the Site.





Location	Potentially Contaminating Activity	Information Source	Rationale for Potential Contribution of the PCA to an APEC
	#28. Gasoline and Associated Products Storage in Fixed Tanks – Former and/or current presence of fuel oil storage tanks located at some of the residential buildings within the Phase One Study Area.	EcoLog ERIS report	The storage tanks were likely ASTs located on concrete floors in the basements of the residential buildings. The EcoLog ERIS report identified one furnace oil spill within the Study Area; however, it was located greater than 200 m from the Site and was separated from the Site by roadways and their underlying services. As such, these PCAs are not considered to represent an APEC on the Site.
	#30. Importation of Fill of Unknown Quality – Fill material has been placed along the banks of the Ottawa River; approximately 100 m northwest of the Site.	Aerial photographs	Given the distance between the Site and the location of the fill and that the fill was located down-gradient with respect to the Site, it is not considered to be a PCA that will result in an APEC on the Site.
	#28. Gasoline and Associated Products Storage in Fixed Tanks – Current presence of a diesel generator and associated diesel AST located approximately 20 m northeast of the Site on the property at 99 New Orchard Avenue.	Aerial photographs	Given that that there have been no reported spills from the AST and that the AST was located on a concrete pad and hydraulically cross-gradient with respect to the Site, it is not considered to be a PCA that will result in an APEC on the Site.
	#28. Gasoline and Associated Products Storage in Fixed Tanks – Current presence of a fuel AST associated with a generator on the adjacent property south of the Site at 108 New Orchard Avenue (formerly 106 New Orchard Avenue).	Aerial photographs	Given that the AST was likely located on a concrete basement floor in the residential building and that there have been no reported spills from the AST, it is not considered to be a PCA that will represent an APEC on the Site.

6.3 Areas of Potential Environmental Concern

Based on the information obtained as part of this Phase One ESA, none of the PCAs identified were considered to represent an APEC on the Phase One Property.

6.4 Conceptual Site Model

A Conceptual Site Model of the Phase One Study Area (as required by O.Reg. 153/04) is presented in a series of Figures 1 to 8 (Figure 1: Key Plan, Figure 2: Site Plan, Figure 3: Topographic Map and Areas of Natural Significance, Figure 4: Surficial Geology, Figure 5: Drift Thickness, Figure 6: Bedrock Geology, Figure 7: Soil Survey Complex (Ontario Soils), and Figure 8: Physiography Map).





The combined set of figures shows:

- Existing buildings and structures;
- Water bodies and Areas of Natural Significance (if present) located in the Phase One Study Area;
- Drinking water wells on the Phase One Property;
- Roads (including names) within the Phase One Study Area;
- Uses of properties adjacent to the Phase One Property; and,
- Location of identified PCAs in the Phase One Study Area (including any storage tanks).

The following describes the Phase One ESA Conception Site Model (CSM) for the Site based on the information obtained and reviewed as part of this Phase One ESA:

- At the time of the Site visit, which was conducted on May 31, 2016, the Site consisted of an approximately 952 m² (0.1 hectare) parcel of residential land occupied by a two-storey residential building with one basement level that is divided into four apartment units and a below grade parking garage. Paved driveways were located on the southeast and northeast corners of the Site. In addition, a vegetated front yard was located on the eastern portion of the Site and a vegetated backyard was located on the western portion of the Site. The residential building has been present on the Site since sometime between 1945 and 1956;
- The Site is bounded to the east by New Orchard Avenue;
- According to the EcoLog ERIS report, there are no water wells present on the Site. No water wells were observed on the Site at the time of the Site visit;
- No piles of fill were observed on the Site at the time of the Site visit;
- The nearest water body is the Ottawa River located approximately 160 m northwest of the Site;
- No areas of natural and scientific interest (ANSI) are known to be located on the Site or on the Phase One Study Area. Based on available information, the Site is not considered to be an environmentally sensitive area. However, a response from the MNRF has not been received to confirm this. As such, the Site is not considered an area of natural significance;
- At the time of the Phase One ESA, the surrounding properties within the Phase One Study Area were comprised of residential and commercial land uses or were vacant land;
- The following roads were located within the Phase One Study Area at the time of the Site visit:
 - New Orchard Avenue, Sir John A. MacDonald Parkway, Byron Avenue, Harcourt Avenue, Woodland Avenue, Richardson Avenue and Ambleside Drive;
- Soil at the Site consists of till, plain with local relief (< 5 m) and bedrock at the Site is of the Rockcliffe Formation (sandstone, shale, limestone and dolomite);
- Groundwater is anticipated to flow north towards the Ottawa River; and,





■ The following PCAs that may have resulted in APECs on the Site have been identified:

Location	Potentially Contaminating Activity	Information Source	Rationale for Potential Contribution of the PCA to an APEC
Phase One Property	#28. Gasoline and Associated Products Storage in Fixed Tanks – Current and/or former presence of a fuel oil AST on the Site.	Site observations and Site Representative	The PCA is located on the Phase One Property. However, given that the AST was located on a concrete basement floor in the residential building and that there are no documented spills or leaks, it is not considered to represent an APEC on the Site.
	#18. Electricity Generation, Transformation and Power Stations – Former presence of a hydro substation located immediately south of the Site at 108 New Orchard Avenue (formerly 106 New Orchard Avenue).	FIPs and aerial photographs	Given that the hydro substation was located off-Site, that there have been no reported spills from the hydro substation and that future redevelopment of the Site is likely to include the removal of any soil impacts on the Site, this PCA is not considered to be a represent an APEC on the Site.
	#46. Rail Yards, Tracks and Spurs – Former presence of a railway located approximately 10 m north of the Site.	FIPs and aerial photographs	Given that there have been no reported spills along the railway, that the railway was located hydraulically down-gradient with respect to the Site and that future redevelopment of the Site is likely to include the removal of any soil impacts on the Site, this PCA is not considered to represent an APEC on the Site.
Phase One Study Area	#10. Commercial Autobody Shops – Current presence of car dealership with an automotive garage located at 1047 Richmond Road; approximately 55 m east/southeast of the Site.	Site observations, aerial photographs, City Directories and EcoLog ERIS Report	Given that this PCA is located greater than 50 m from the Site and is separated from the Site by New Orchard Avenue and its underlying services, this PCA is not considered to represent an APEC on the Site.
	#10. Commercial Autobody Shops – Current presence of car dealership with an automotive garage located at 1075 Richmond Road (formerly 1051 Richmond Road); approximately 155 m south of the Site.	Site observations, aerial photographs, City Directories and EcoLog ERIS Report	Given the distance and amount of infrastructure between the Site and this facility and that was it was located hydraulically cross-gradient with respect to the Site, it is not considered to be a PCA that will result in an APEC on the Site.
	#28. Gasoline and Associated Products Storage in Fixed Tanks – Former presence of a retail fuel outlet with two fuel USTs located approximately 155 m south of the Site at 1075 Richmond Road (formerly 1051 Richmond Road).	FIPs and aerial photographs	Given that this facility was located hydraulically down-gradient with respect to the Site and was separated from the Site by 155 m including Richmond Road and its underlying services, it is not considered to be a PCA that will result in an APEC on the Site.





Location	Potentially Contaminating	Information	Rationale for Potential
	#28. Gasoline and Associated Products Storage in Fixed Tanks – Former and/or current presence of fuel oil storage tanks located at some of the residential buildings within the Phase One Study Area.	Source EcoLog ERIS report	Contribution of the PCA to an APEC The storage tanks were likely ASTs located on concrete floors in the basements of the residential buildings. The EcoLog ERIS report identified one furnace oil spill within the Study Area; however, it was located greater than 200 m from the Site and was separated from the Site by roadways and their underlying services. As such, these PCAs are not considered to represent an APEC on the Site.
	#30. Importation of Fill of Unknown Quality – Fill material has been placed along the banks of the Ottawa River; approximately 100 m northwest of the Site.	Aerial photographs	Given the distance between the Site and the location of the fill and that the fill was located down-gradient with respect to the Site, it is not considered to be a PCA that will result in an APEC on the Site.
	#28. Gasoline and Associated Products Storage in Fixed Tanks – Current presence of a diesel generator and associated diesel AST located approximately 20 m northeast of the Site on the property at 99 New Orchard Avenue.	Aerial photographs	Given that that there have been no reported spills from the AST and that the AST was located on a concrete pad and hydraulically cross-gradient with respect to the Site, it is not considered to be a PCA that will result in an APEC on the Site.
	#28. Gasoline and Associated Products Storage in Fixed Tanks – Current presence of a fuel AST associated with a generator on the adjacent property south of the Site at 108 New Orchard Avenue (formerly 106 New Orchard Avenue).	Aerial photographs	Given that the AST was likely located on a concrete basement floor in the residential building and that there have been no reported spills from the AST, it is not considered to be a PCA that will represent an APEC on the Site.

6.4.1 Uncertainty and Absence of Information

At the time of preparation of this report, a response to Golder's request for information had not been received from the City, the MNRF, and the MOECC. In addition, Golder was unable to access the below grade parking garage of the on-Site residential building during the Site visit. However, based on the body of information acquired, it is considered that the absence of this information should not likely affect the final conclusion of the Phase One ESA. Golder will review responses to these regulatory requests upon their receipt and, should the responses affect the findings of this Phase One ESA, they will be forwarded to New Orchard. There were no material deviations to the Phase One ESA requirements set out in O.Reg. 153/04 that would cause uncertainty or absence of information that would affect the validity of the Phase One Conceptual Site Model or the findings of this Phase One ESA.





7.0 CONCLUSIONS

Given that no APECs were identified on the Site during the Phase One ESA, a Phase Two ESA is not recommended to be carried out at the Site at this time.

7.1 Record of Site Condition Based on Phase One Environmental Site Assessment Alone

Given that the Phase One Property is currently used as a multi-tenant residential building and is to be redeveloped with a multi-storey residential building, there will be no change in the land use from less sensitive to more sensitive. As such, there is no mandatory requirement for a RSC to be filed for the Site.

8.0 REFERENCES

The following documents and/or data were cited in this report:

Source	Date
Ontario Regulation 153/04 as amended	October 31, 2011
Bélanger, J. R. 2008 Urban Geology of the National Capital Area, Geological Survey of Canada, Open File 5311, 1 DVD.	2008
Armstrong, D.K. and Dodge, J.E.P. 2007. Paleozoic Geology of Southern Ontario; Ontario Geological Survey, Miscellaneous Release—Data 219	2007
2010 Bélanger, J. R., Urban Geology of the National Capital Area, Geological Survey of Canada, Open File D3256, 2001	2010
Aerial Photographs – National Air Photo Library (Natural Resources Canada)	1945 and 1982
Aerial Photograph Images – geoOttawa (http://maps.ottawa.ca/geoOttawa/)	1958, 1965, 1976, 1991, 1999, 2002 and 2014
EcoLog ERIS report	June 2, 2016
Ontario Ministry of the Environment and Climate Change	Pending response
City of Ottawa	Pending response
Ministry of Natural Resources and Forestry	Pending response
Technical Standards and Safety Authority	September 26, 2016





9.0 LIMITATIONS AND USE OF REPORT

This report (the "Report") was prepared for the exclusive use of New Orchard Investment Inc. for the express purpose of providing advice with respect to the environmental condition of the Site. In evaluating the Site, Golder Associates Ltd. ("Golder") has relied in good faith on information provided by others as noted in the Report. We have assumed that the information provided is factual and accurate. We accept no responsibility for any deficiency, misstatement or inaccuracy contained in this Report as a result of omissions, misinterpretations or fraudulent acts of persons interviewed or contacted, or incomplete or inaccurate historical information from the various agencies. Any use which a third party makes of this Report, or any reliance on or decisions to be made based on it, is the sole responsibility of such third party. If a third party requires reliance on this Report, prior written authorization from Golder is required. Golder disclaims any responsibility of consequential financial effects on transactions or property values, or requirements for follow-up actions and costs.

The scope and the period of Golder's assessment are described in this Report, and are subject to restrictions, assumptions and limitations. Except as noted herein, the work was conducted in accordance with the scope of work and terms and conditions of Golder's proposal. Golder did not perform a complete assessment of all possible conditions or circumstances that may exist at the Site referenced in the Report. Conditions may therefore exist which were not detected given the limited nature of the assessment Golder was retained to undertake with respect to the Site and additional environmental studies and actions may be required. In addition, it is recognized that the passage of time affects the information provided in the Report. Golder's opinions are based upon information that existed at the time of the writing of the Report. It is understood that the services provided for in the scope of work allowed Golder to form no more than an opinion of the actual conditions at the Site at the time the Site was visited, and cannot be used to assess the effect of any subsequent changes in any laws, regulations, the environmental quality of the Site or its surroundings. Asbestos and mould surveys were not performed. If a service is not expressly indicated, do not assume it has been provided.

The results of an assessment of this nature should in no way be construed as a warranty that the Site is free from any and all contamination from past or current practices.





10.0 STATEMENT OF COMPLETION

The undersigned confirm that this Phase One Environmental Site Assessment was conducted in a manner consistent with the expected standard of care for the consulting industry in Ontario and meets the requirements for Phase One ESAs as set out in O.Reg. 153/04, however this report has not been completed with the intent of filing a Record of Site Condition.

11.0 CLOSURE

We trust that the information presented in this report meets your current requirements. Should you have any questions or concerns, please do not hesitate to contact the undersigned.

GOLDER ASSOCIATES LTD.

Alyssa Troke, B.Sc., E.I.T. Environmental Consultant

Ulyssa Iroke

Keith Holmes, M.Sc., P.Geo. Geoscientist/Associate

AT/KPH/hw

\\golder.gds\gal\ottawa\active\2016\3 proj\1658362_9102787 canada inc ph i esa ottawa\phase i esa new orchard\final report\1658362 - phase i esa 100 new orchard.docx

Golder, Golder Associates and the GA globe design are trademarks of Golder Associates Corporation.

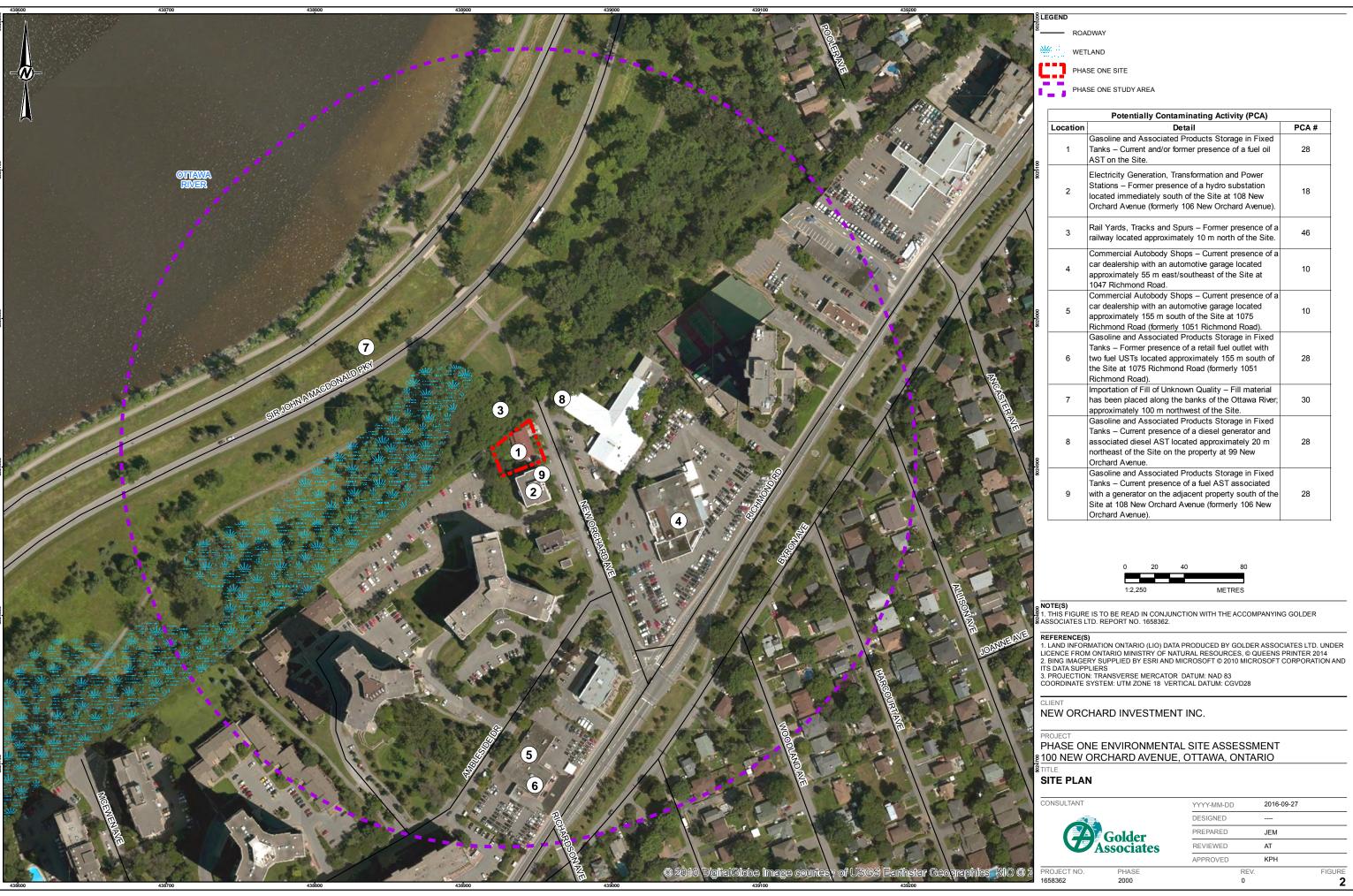




FIGURES







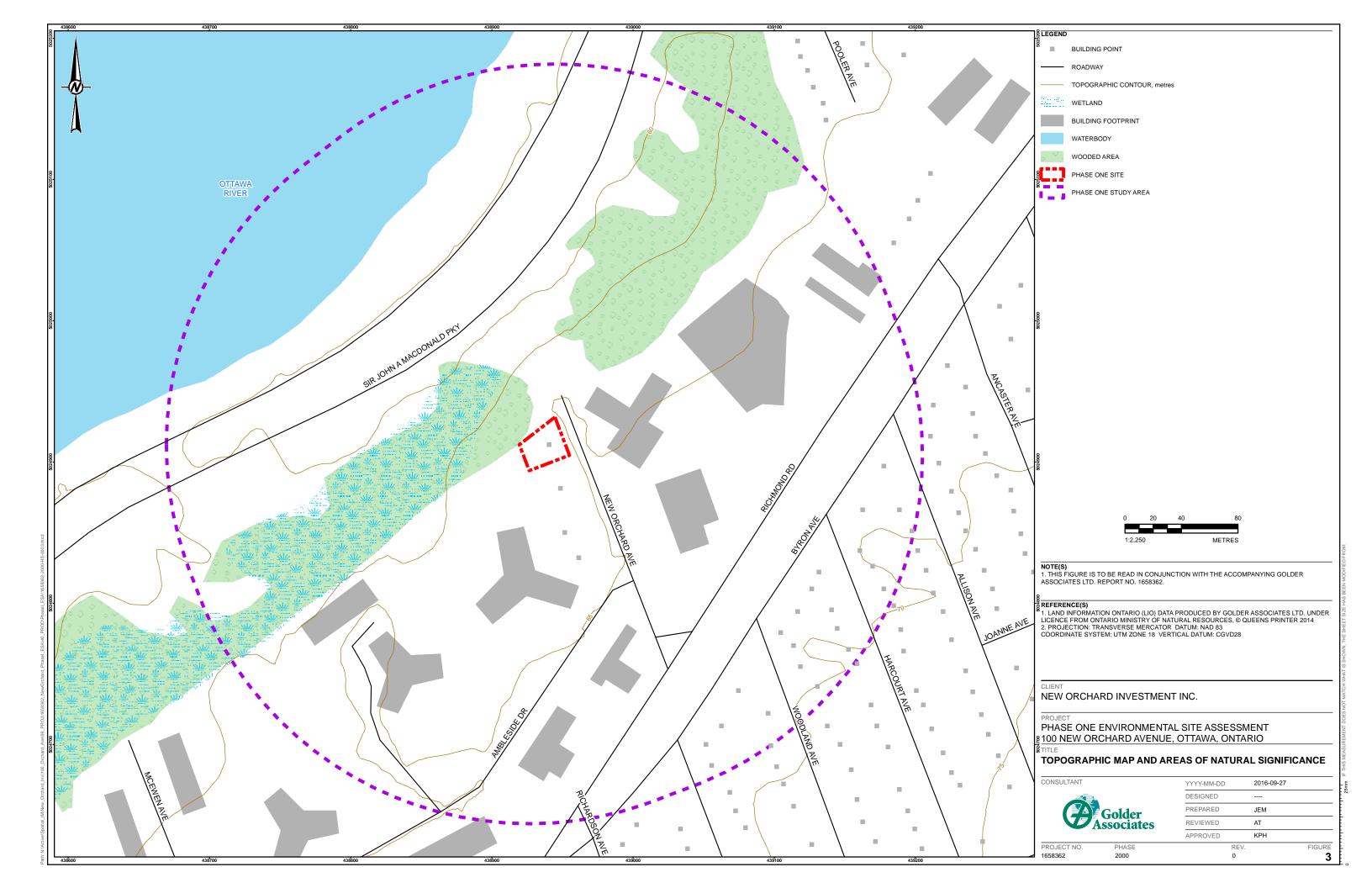
Potentially Contaminating Activity (PCA)			
Location	Detail	PCA#	
1	Gasoline and Associated Products Storage in Fixed Tanks – Current and/or former presence of a fuel oil AST on the Site.	28	
2	Electricity Generation, Transformation and Power Stations – Former presence of a hydro substation located immediately south of the Site at 108 New Orchard Avenue (formerly 106 New Orchard Avenue).	18	
3	Rail Yards, Tracks and Spurs – Former presence of a railway located approximately 10 m north of the Site.	46	
4	Commercial Autobody Shops – Current presence of a car dealership with an automotive garage located approximately 55 m east/southeast of the Site at 1047 Richmond Road.	10	
5	Commercial Autobody Shops – Current presence of a car dealership with an automotive garage located approximately 155 m south of the Site at 1075 Richmond Road (formerly 1051 Richmond Road).	10	
6	Gasoline and Associated Products Storage in Fixed Tanks – Former presence of a retail fuel outlet with two fuel USTs located approximately 155 m south of the Site at 1075 Richmond Road (formerly 1051 Richmond Road).	28	
7	Importation of Fill of Unknown Quality – Fill material has been placed along the banks of the Ottawa River; approximately 100 m northwest of the Site.	30	
8	Gasoline and Associated Products Storage in Fixed Tanks – Current presence of a diesel generator and associated diesel AST located approximately 20 m northeast of the Site on the property at 99 New Orchard Avenue.	28	
9	Gasoline and Associated Products Storage in Fixed Tanks – Current presence of a fuel AST associated with a generator on the adjacent property south of the Site at 108 New Orchard Avenue (formerly 106 New Orchard Avenue).	28	

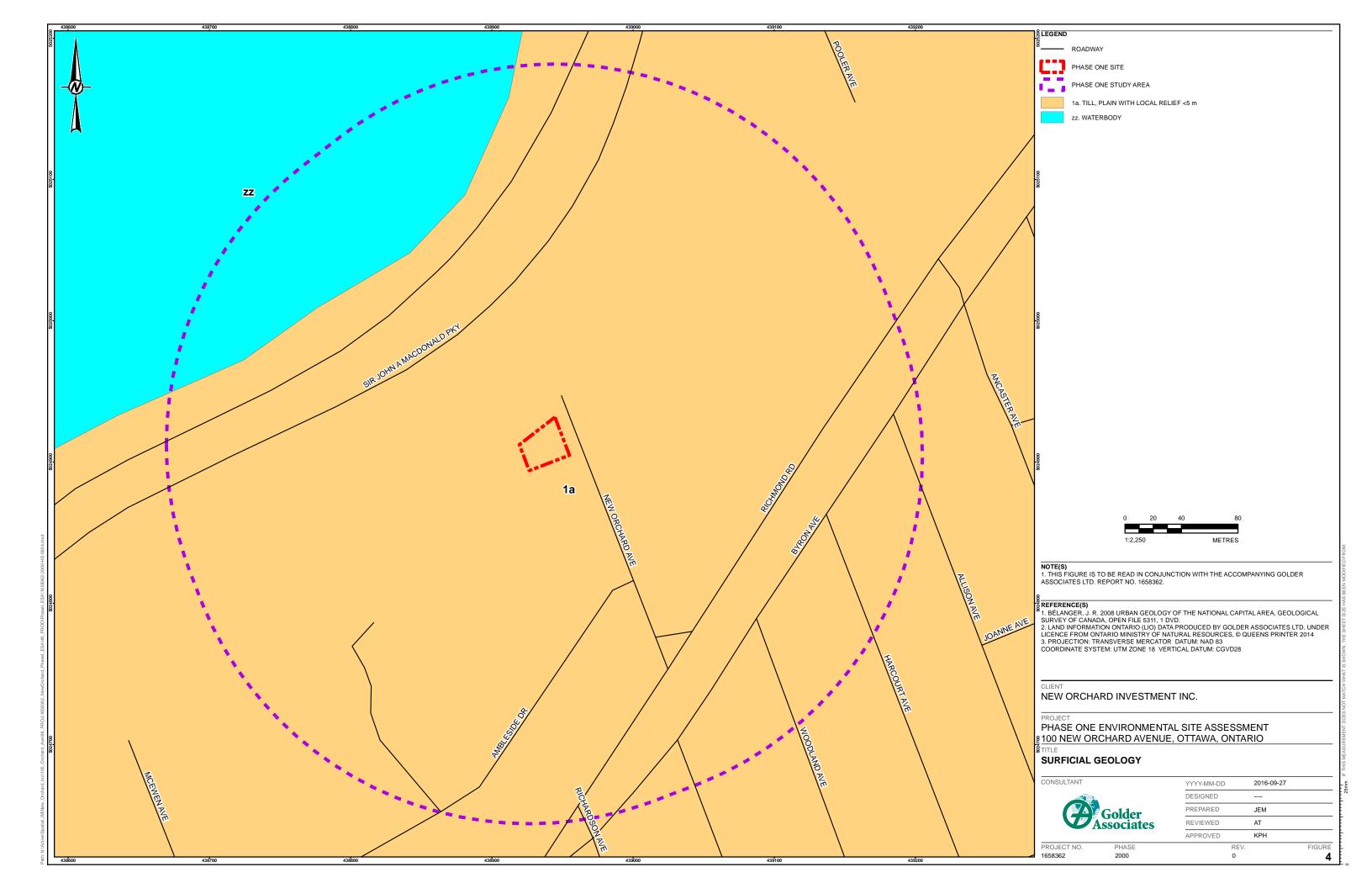


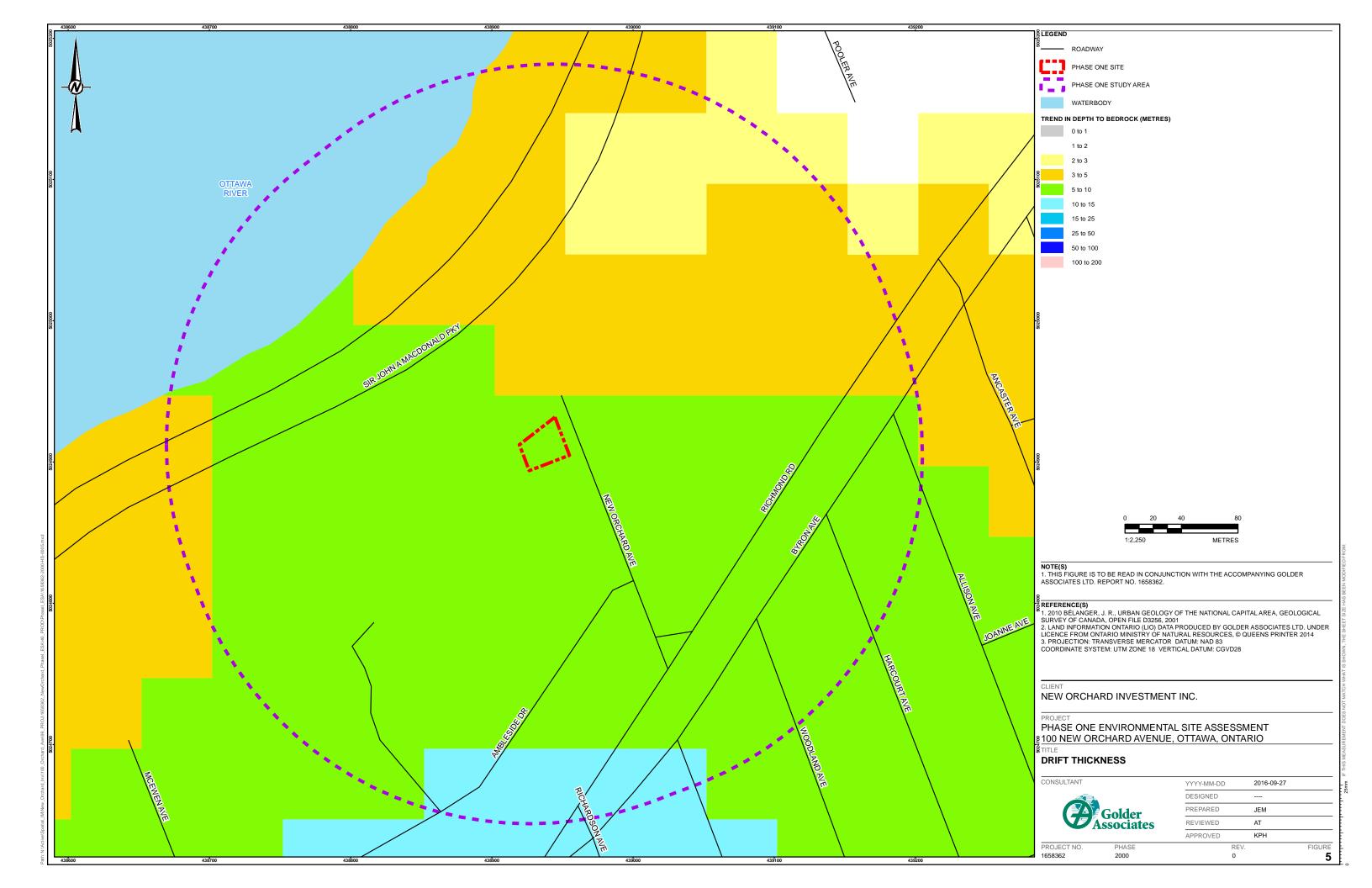
PHASE ONE ENVIRONMENTAL SITE ASSESSMENT § 100 NEW ORCHARD AVENUE, OTTAWA, ONTARIO

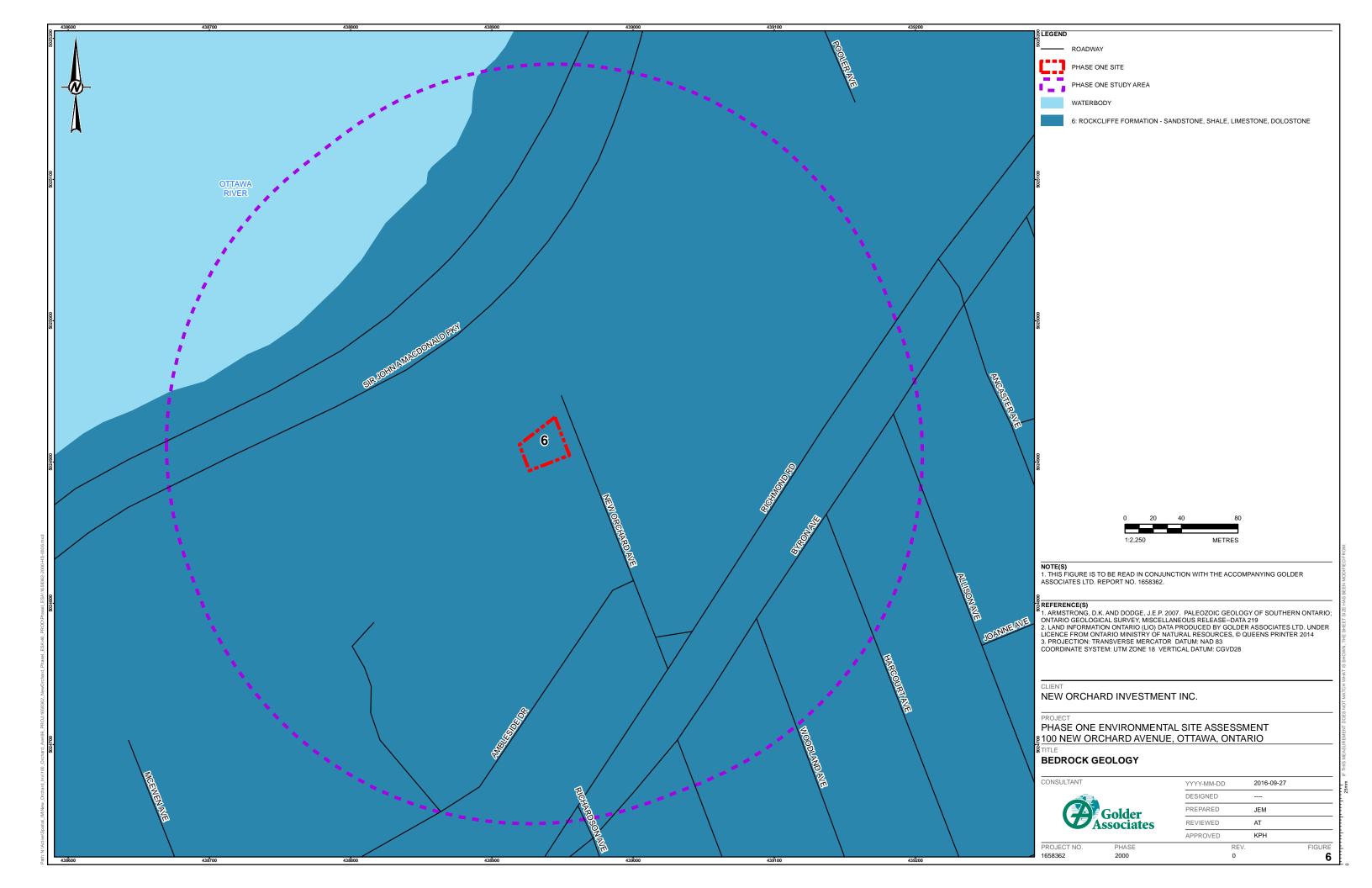
YY-MM-DD	2016-09-27
ESIGNED	
REPARED	JEM
EVIEWED	AT
PPROVED	KPH

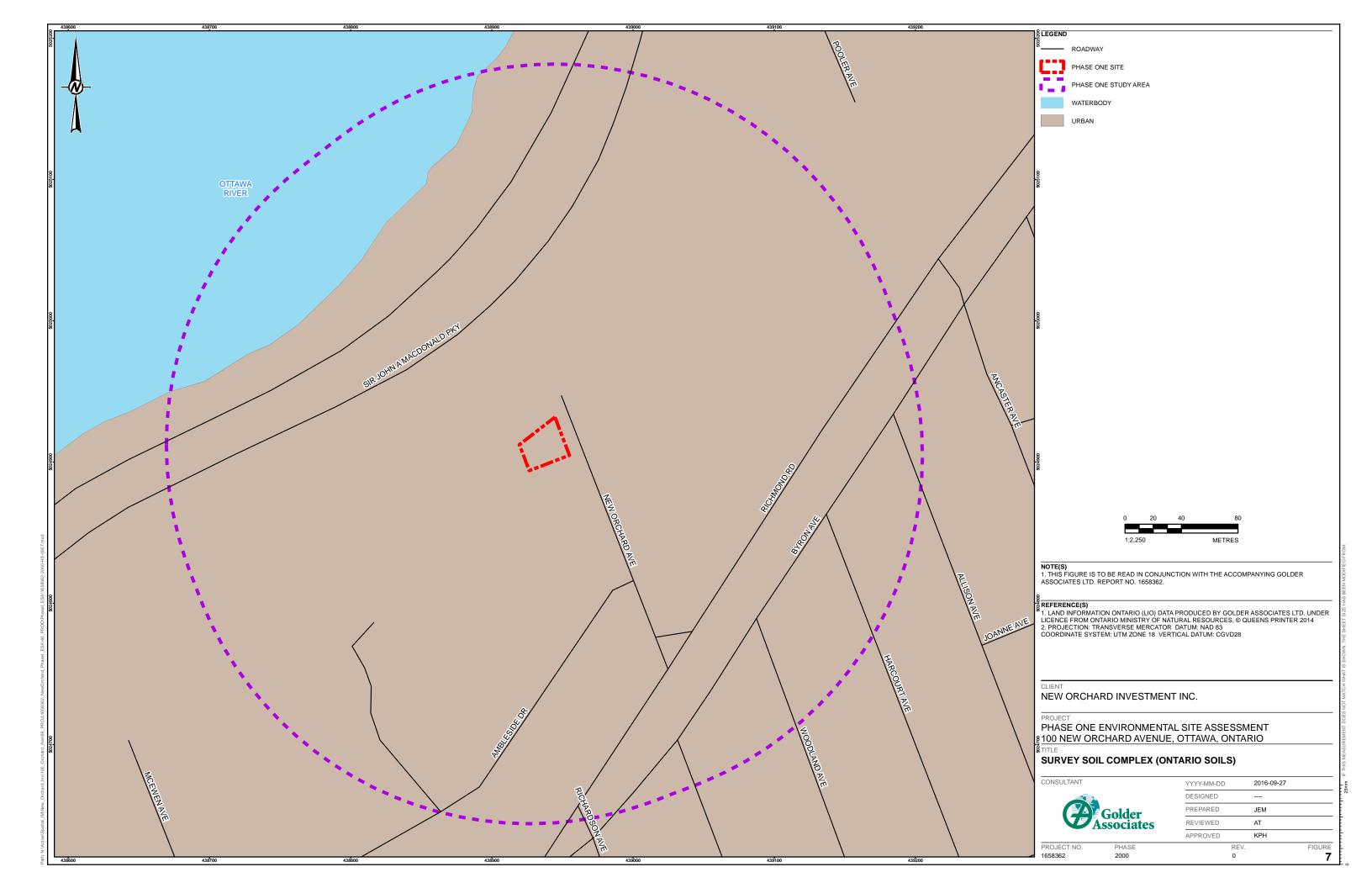
FIGURE 2

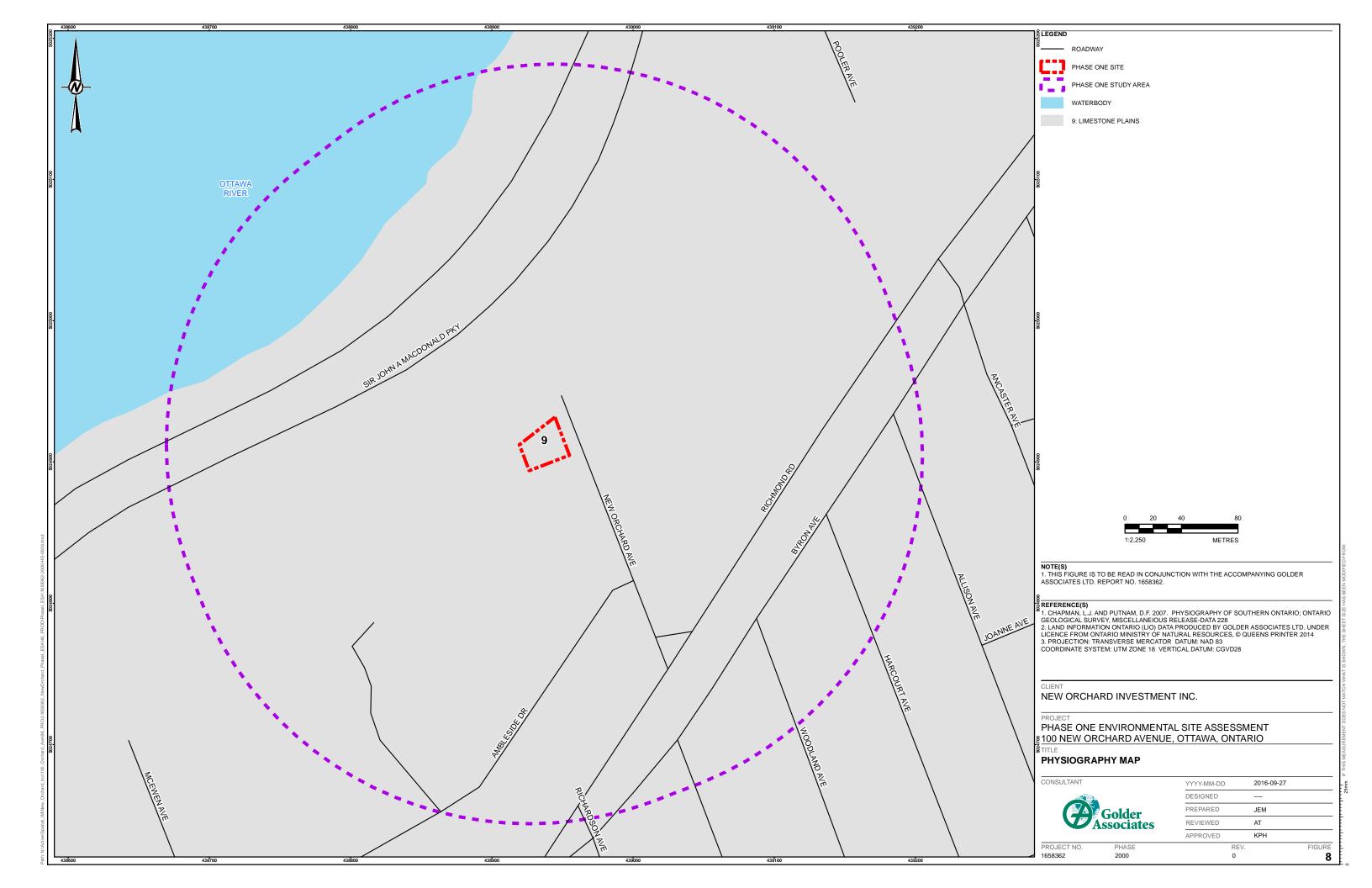














PHASE ONE ESA – 100 NEW ORCHARD AVENUE OTTAWA, ONTARIO

APPENDIX A

Regulatory Responses







DATE September 28, 2016

PROJECT No. 1658362-2000

TO City of Ottawa

Development Approvals Division

TOTAL PAGES 6 (Including cover sheet)

FROM Alyssa Troke

EMAIL alyssa_troke@golder.com

RE: INFORMATION REQUEST - PHASE I ENVIRONMENTAL SITE ASSESSMENT FOR 100 NEW ORCHARD AVENUE, OTTAWA, ONTARIO

To whom it may concern,

We are in the process of preparing a Phase I Environmental Site Assessment for the above noted property and are requesting that the City provide information from their files with respect to this property.

As per your requirements we have included the Request for Information – Phase I Environmental Site Assessment form, a disclaimer form, property owner authorization and key plan.

The information that we are requesting includes, but is not limited to, the following:

- Active Orders under the Environmental Protection Act (EPA), the Ontario Water Resources Act (OWRA), and the Pesticides Act (PA)
- Approvals
- Reports relating to environmental concerns
- Records of non-compliance or regulatory concerns
- Dumping infractions, spills or discharges to the environment
- Violations of sewer use or environmental by-laws
- Historic information related to landfill or dumpsites on or in proximity to the property
- Any other environmental information

Your usual prompt attention to this matter is appreciated. Should you have any questions please contact our office.

GOLDER ASSOCIATES LTD.

alyssa Iroke

Alyssa Troke

Environmental Consultant

AT

Hard copy to follow by mail:

☐ Yes
☐ No

Please advise immediately if any pages are not received. The document(s) included in this transmission are intended only for the recipient(s) names above and contain privileged and confidential information. Any unauthorized disclosure, dissemination or copying of this transmission is strictly prohibited. If you have received this transmission in error, please immediately notify our receptionist by telephone and destroy this transmission. Thank you.

n:\active\2015\3 proj\1540561 claridge kanata lands ottawa\08_reports\phase i esa report\city of ottawa request.docx



DISCLAIMERFor use with HLUI Database

CITY OF OTTAWA ("the City") is the owner of the HISTORICAL LAND USE INVENTORY ("HLUI"), a database of information on the type and location of land uses within the geographic area of Ottawa, which had or have the potential to cause contamination in soil, groundwater or surface water.

The City, in providing information from the HLUI, to Golder Associates Ltd. ("the Requester") does so only under the following conditions and understanding:

- 1. This is a free service offered by the City.
- 2. The information which is contained in the HLUI has been compiled from publicly available records and other sources of information. The HLUI may contain erroneous information given that such records and sources of information may be flawed. Changes in municipal addresses over time may have introduced error in such records and sources of information. The City is not responsible for any errors or omissions in the HLUI and reserves the right to change and update the HLUI without further notice. The City does not, however, make any commitment to update the HLUI. Accordingly, all information from the HLUI is provided "as is".
- 3. City staff will perform a search of the HLUI based on the information given by the Requester. City staff will make every effort to be accurate, however, the City does not provide an assurance, guarantee, warranty, representation (express or implied), as to the availability, accuracy, completeness or currency of information which will be provided to the Requester. The HLUI in no way confirms the presence or absence of contamination or pollution of any kind. The information to be provided by the City to the Requester is provided on the assumption that no person shall rely on it without undertaking independent verification of it for any purpose whatsoever and all liability to any such person is denied.
- 4. The City, its employees, servants, agents, boards, officials or contractors take no responsibility for any actions, claims, losses, liability, judgments, demands, expenses, costs, damages or harm suffered by any person whatsoever including negligence in compiling or disseminating information in the HLUI.
- 5. Copyright is reserved to the City.
- 6. Any use of the information provided from the HLUI which a third party makes, or any reliance on or decisions to be based on it, are the responsibilities of such third parties. The City, its employees, servants, agents, boards, officials or contractors accept no responsibility for any damages, if any, suffered by a third party as a result of decisions made as a result of an information search of the HLUI.
- 7. Any use of this service by the Requestor indicates an acknowledgement, acceptance and limits of this disclaimer.
- 8. All information collected under this request and all records provided in response to this request are subject to the provisions of the *Municipal Freedom of Information and Protection of Privacy Act*, R.S.O. 1990,c. M56, as amended.

Signed: alyssa Trake	Dated: September 28, 2016	
Per: Alyssa Troke		

(Please print name)
Title: Environmental Consultant
Company: Golder Associates Ltd.

CONFIDENTIAL

File No.: <u>1658362</u>
Deadline for Response: <u>ASAP</u>

Phase 1 – Environmental Site Assessment

Request for Information

(Informal Request)*

1. REQUESTER INFORMATION

a)	Name of Requester: Alyssa Troke								
b)	Address of Requester: 1931 Robertson Road, Ottawa, ON, K2H 5B7								
c)	Telephone Number: 613-592-9600 x 4299								
d)	Site Address: Lot Concession:								
	Street: 100 New Orchard Avenue City/Town: Ottawa								
	Postal Code:								
e)	Legal Plan Attached: Yes () No (X)								
f)	Site Owner: New Orchard Investment Inc.								
g) h)	Adjacent Property Owners:								
i)	Date of Ownership:								
	Previous Owner(s):								
j)	Type of Site: () vacant, (X) residential, () commercial, () other (specify)								
k)	Requestors relationship to Site: Consultant								
1)	Date of Previous Request:								
m)	Date of Previous ESA: -								
n)	Information Requested: As per cover sheet								
)	momand requested. The per cover sheet								
2. (CONFIDENTIALITY								
a)	Consent Required: (X) Owner () Tenant () Purchaser () Legal**								
b)	Consent Obtained: (X) Owner () Tenant () Purchaser () Legal**								
	*(If formal MFIPPA request, please forward to Corporate Access and Privacy Coordinator, Clerk's Department) **(Consent letters must contain the information required, give authorization to requestor, and be dated and signed)								

This form has been prepared by Golder Associates, for client use, with regard to submissions to the City of Ottawa ("City") for environmental related information on the property noted below. It will be used by Golder Associates, who have been retained to carry out a Phase I Environmental Site Assessment.

This form is to be completed by the <u>property owner/agent</u> and forwarded to Golder Associates Ltd. who will then append it with a request for information to the City. The intent of the form is to notify the City that Golder Associates Ltd. is authorised to access the requested environmental information.

Property Location Information:



Natural. Valued. Protected.



Natural Areas and Features Information Request Form

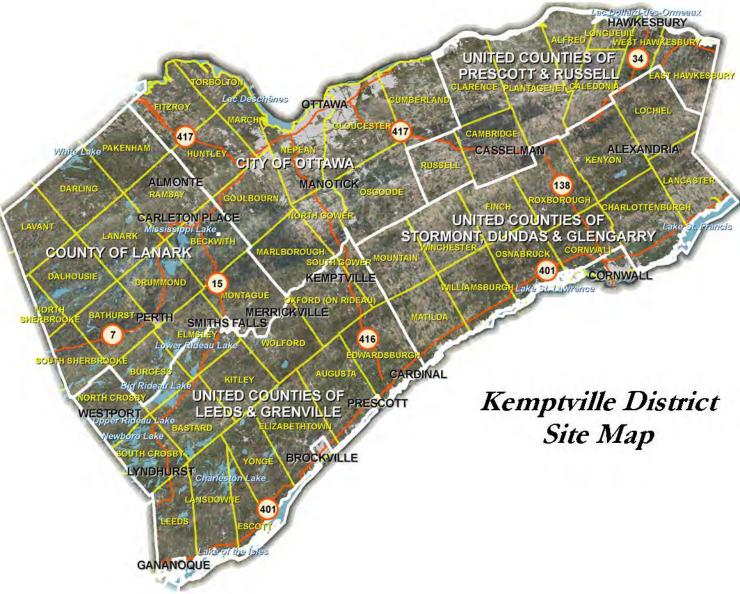
Contact Information			
Name:			
Address:			*All red fields are manditory
Phone Number:	Owner	Consultant	This includes X & Y Coordinates.
E-mail Address:			Please see for assistance
Site Information	Project Name:		
Township:	Lot:	Concessio	n:
X: Y:	: Address:		
	ore than 1 site, please provide all individua	l coordinates in an atta	ched spreadsheet
Type of Proposal	_		
Severance / Zoning	☐ Drains / Roads / Culverts		
☐ Hydroline clearing	☐ Small Scale Projects (less the state of the state	an 5 hectares)	
☐ RE Projects	☐ Large Scale Projects (5 hect	ares or greater)	
☐ Aggregate Project	Other:		
Attachments ***Please attach	a Site Map showing the area of interest		
☐ Picture ☐ Map(s)	☐ Engineered Drawings	Other:	
Request I would like to request the follo	owing information for the property ide	entified above:	
	uest please briefly outline the purpos lot severance, etc. or attach details):		ormation is required
Date of works proposed:			
other administration purposes. Wi protection rules under the Freedo safeguard personal information co Please Note: This request MUS Depending on the If the request doe	this form is collected in order to fulfill you. Ith regard to the personal information it co. Ith regard to the personal information it co. Ith of Information and Protection of Pro- Illected. Ith be made by the property owner or be nature of the request, it may take 6-8 Ith of the property information and conditions and conditions.	llects, the ministry is b ivacy Act and takes a by someone acting of weeks to respond to on, it may delay res	ound by privacy Il necessary steps to on their behalf. To your inquiry.

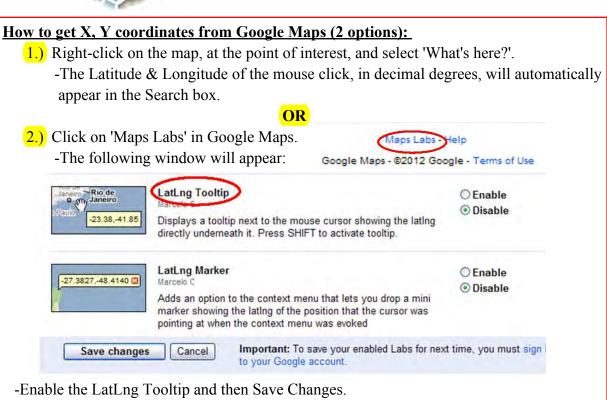
Please forward the completed form to:

OR Fax: 613-258-3920

Attention: Information Requests 10 Campus Drive, Postal Bag 2002 Kemptville, ON K0G 1J0

MNR File Number: ______ mage 1 of 2





-Now every time the **SHIFT** button is pressed in Google Maps, a Tool tip will appear

with the Latitude and Longitude of the mouse location in decimal degrees.

From: Troke, Alyssa

Sent: September-22-16 4:00 PM

To: 'Desaulniers-Veilleux, Johanne (MOECC)'

Subject: Property Information Request for 100 New Orchard Avenue, Ottawa, Ontario

Hi Johanne,

Could you please check for approvals and orders for the following property:

100 New Orchard Avenue, Ottawa, ON

Please let me know if you have any questions.

Kindest Regards,

Alyssa Troke

Alyssa Troke (B.Eng., E.I.T.) | Environmental Consultant | Golder Associates Ltd.

1931 Robertson Road, Ottawa, Ontario, Canada, K2H 5B7

T: +1 (613) 592 9600 | D: +1 (613) 592 4299 | F: +1 (613) 592 9601 | C: +1 (613) 290 8736 | E:

Alyssa_Troke@golder.com | www.golder.com

Work Safe, Home Safe

This email transmission is confidential and may contain proprietary information for the exclusive use of the intended recipient. Any use, distribution or copying of this transmission, other than by the intended recipient, is strictly prohibited. If you are not the intended recipient, please notify the sender and delete all copies. Electronic media is susceptible to unauthorized modification, deterioration, and incompatibility. Accordingly, the electronic media version of any work product may not be relied upon.

Golder, Golder Associates and the GA globe design are trademarks of Golder Associates Corporation.

Please consider the environment before printing this email.

From: Ruchi Chohan <rchohan@tssa.org> on behalf of Public Information Services

<publicinformationservices@tssa.org>

Sent: September-26-16 10:08 AM

To: Troke, Alyssa

Subject: RE: TSSA Search - 100 New Orchard Avenue, Ottawa, Ontario

Hello Alyssa,

Thank you for your inquiry.

We have no record in our database of any fuel storage tanks at the subject address (addresses).

For a further search in our archives please submit your request in writing to Public Information Services via e-mail (publicinformationservices@tssa.org) or through mail along with a fee of \$56.50 (including HST) per location. The fee is payable with credit card (Visa or MasterCard) or with a Cheque made payable to TSSA.

Although TSSA believes the information provided pursuant to your request is accurate, please note that TSSA does not warrant this information in any way whatsoever.

Thank you and have a great day!

Ruchi



Ruchi Chohan | Public Information Agent

Facilities and Business Services
345 Carlingview Drive
Toronto, Ontario M9W 6N9
Tel: +1-416-734-3417 | Fax: +1-416-231-4903 | E-Mail: rchohan@tssa.org

www.tssa.org



From: Troke, Alyssa [mailto:Alyssa_Troke@golder.com]

Sent: Friday, September 23, 2016 8:57 AM

To: Public Information Services <publicinformationservices@tssa.org> **Subject:** TSSA Search - 100 New Orchard Avenue, Ottawa, Ontario

Hello,

Could you please perform a TSSA database search for any underground storage tanks, registered fuel tanks, outstanding instructions, incident reports, fuel oil spills or contaminations records for the following properties:

- 100 New Orchard Avenue, Ottawa, ON
- 108 New Orchard Avenue, Ottawa, ON
- 99 New Orchard Avenue, Ottawa, ON

- 118 New Orchard Avenue, Ottawa, ON
- 1047 Richmond Road, Ottawa, ON
- 1075 Richmond Road, Ottawa, ON
- 1071 Ambleside Drive, Ottawa, ON
- 1081 Ambleside Drive, Ottawa, ON
- 1208 Byron Avenue, Ottawa, ON
- 54 Pooler Avenue, Ottawa, ON

Please let me know if you have any questions.

Kindest Regards,

Alyssa Troke

Alyssa Troke (B.Eng., E.I.T.) | Environmental Consultant | Golder Associates Ltd.
1931 Robertson Road, Ottawa, Ontario, Canada, K2H 5B7
T: +1 (613) 592 9600 | D: +1 (613) 592 4362 | F: +1 (613) 592 9601 | C: +1 (613) 290 8736 | E: Alyssa_Troke@golder.com | www.golder.com

Work Safe, Home Safe

This email transmission is confidential and may contain proprietary information for the exclusive use of the intended recipient. Any use, distribution or copying of this transmission, other than by the intended recipient, is strictly prohibited. If you are not the intended recipient, please notify the sender and delete all copies. Electronic media is susceptible to unauthorized modification, deterioration, and incompatibility. Accordingly, the electronic media version of any work product may not be relied upon.

Golder, Golder Associates and the GA globe design are trademarks of Golder Associates Corporation.

Please consider the environment before printing this email.

This electronic message and any attached documents are intended only for the named recipients. This communication from the Technical Standards and Safety Authority may contain information that is privileged, confidential or otherwise protected from disclosure and it must not be disclosed, copied, forwarded or distributed without authorization. If you have received this message in error, please notify the sender immediately and delete the original message.

PHASE ONE ESA – 100 NEW ORCHARD AVENUE OTTAWA, ONTARIO

APPENDIX B

EcoLog ERIS Report, City Directories





DATABASE REPORT



100 New Orchard Ave Ottawa ON K2B5E7

1658362

Project No:

Report Type: Standard Report

Order No: 20160526100

Golder Associates Ltd. Requested by:

Date Completed: June 2, 2016



Ecolog ERIS Ltd.

Environmental Risk Information

Service Ltd. (ERIS)

A division of Glacier Media Inc.

P: 1.866.517.5204 E: info@erisinfo.com

www.erisinfo.com

Table of Contents

Table of Contents	1
Executive Summary	
Executive Summary: Report Summary	
Executive Summary: Site Report Summary - Project Property	
Executive Summary: Site Report Summary - Surrounding Properties	7
Map	9
Aerial	10
Detail Report	11
Unplottable Summary	
Unplottable Report	
Appendix: Database Descriptions	
Definitions	

Notice: IMPORTANT LIMITATIONS and YOUR LIABILITY

Reliance on information in Report: This report DOES NOT replace a full Phase I Environmental Site Assessment but is solely intended to be used as a database review of environmental records.

License for use of information in Report: No page of this report can be used without this cover page, this notice and the project property identifier. The information in Report(s) may not be modified or re-sold.

Your Liability for misuse: Using this Service and/or its reports in a manner contrary to this Notice or your agreement will be in breach of copyright and contract and ERIS may obtain damages for such mis-use, including damages caused to third parties, and gives ERIS the right to terminate your account, rescind your license to any previous reports and to bar you from future use of the Service.

No warranty of Accuracy or Liability for ERIS: The information contained in this report has been produced by EcoLog Environmental Risk Information Services Ltd ("ERIS") using various sources of information, including information provided by Federal and Provincial government departments. The report applies only to the address and up to the date specified on the cover of this report, and any alterations or deviation from this description will require a new report. This report and the data contained herein does not purport to be and does not constitute a guarantee of the accuracy of the information contained herein and does not constitute a legal opinion nor medical advice. Although ERIS has endeavored to present you with information that is accurate, EcoLog ERIS disclaims, any and all liability for any errors, omissions, or inaccuracies in such information and data, whether attributable to inadvertence, negligence or otherwise, and for any consequences arising therefrom. Liability on the part of EcoLog ERIS is limited to the monetary value paid for this report.

Trademark and Copyright: You may not use the ERIS trademarks or attribute any work to ERIS other than as outlined above. This Service and Report(s) are protected by copyright owned by EcoLog ERIS Ltd. Copyright in data used in the Service or Report(s) (the "Data") is owned by EcoLog ERIS or its licensors. The Service, Report(s) and Data may not be copied or reproduced in whole or in any substantial part without prior written consent of EcoLog ERIS.

Order No: 20160526100

Executive Summary

Property Information:

Project Property: 100 New Orchard Lane

100 New Orchard Ave Ottawa ON K2B5E7

Project No: 1658362

Coordinates:

Latitude: 45.375057 Longitude: -75.779845 **UTM Northing:** 5,024,911.65 **UTM Easting:** 438,938.64

UTM Zone: UTM Zone 18T

208 FT Elevation:

63.54 M

Order Information:

20160526100 Order No: **Date Requested:** May 26, 2016

Golder Associates Ltd. Requested by: **Report Type:** Standard Report

Additional Products:

City Directory Search Subject Site plus 5 Adjacent Properties

Executive Summary: Report Summary

Database	Name	Searched	Project Property	Within 0.25 km	Total
AAGR	Abandoned Aggregate Inventory	Υ	0	0	0
AGR	Aggregate Inventory	Υ	0	0	0
AMIS	Abandoned Mine Information System	Υ	0	0	0
ANDR	Anderson's Waste Disposal Sites	Υ	0	0	0
AUWR	Automobile Wrecking & Supplies	Υ	0	0	0
BORE	Borehole	Υ	0	7	7
CA	Certificates of Approval	Υ	0	4	4
CFOT	Commercial Fuel Oil Tanks	Υ	0	0	0
CHEM	Chemical Register	Υ	0	0	0
COAL	Inventory of Coal Gasification Plants and Coal Tar Sites	Υ	0	0	0
CONV	Compliance and Convictions	Υ	0	0	0
CPU	Certificates of Property Use	Υ	0	0	0
DRL	Drill Hole Database	Υ	0	0	0
EASR	Environmental Activity and Sector Registry	Υ	0	3	3
EBR	Environmental Registry	Υ	0	2	2
ECA	Environmental Compliance Approval	Υ	0	0	0
EEM	Environmental Effects Monitoring	Υ	0	0	0
EHS	ERIS Historical Searches	Υ	0	5	5
EIIS	Environmental Issues Inventory System	Υ	0	0	0
ЕМНЕ	Emergency Management Historical Event	Υ	0	0	0
EXP	List of TSSA Expired Facilities	Υ	0	0	0
FCON	Federal Convictions	Υ	0	0	0
FCS	Waste Generators Summary	Υ	0	0	0
FOFT	Fisheries & Oceans Fuel Tanks	Υ	0	0	0
FST	Fuel Storage Tank	Υ	0	0	0
FSTH	Fuel Storage Tank - Historic	Υ	0	0	0
GEN	Ontario Regulation 347 Waste Generators Summary	Υ	0	2	2
GHG	Greehouse Gas Emissions from Large Facilities	Υ	0	0	0
HINC	TSSA Historic Incidents	Υ	0	0	0
IAFT	Indian & Northern Affairs Fuel Tanks	Υ	0	0	0
INC	TSSA Incidents	Υ	0	1	1
LIMO	Landfill Inventory Management Ontario	Υ	0	0	0
MINE	Canadian Mine Locations	Υ	0	0	0
MNR	Mineral Occurrences	Υ	0	0	0
NATE	National Analysis of Trends in Emergencies System (NATES)	Υ	0	0	0
NCPL	Non-Compliance Reports	Υ	0	0	0

Database	Name	Searched	Project Property	Within 0.25 km	Total
NDFT	National Defense & Canadian Forces Fuel Tanks	Υ	0	0	0
NDSP	National Defense & Canadian Forces Spills	Υ	0	0	0
NDWD	National Defence & Canadian Forces Waste Disposal Sites	Υ	0	0	0
NEBW	National Energy Board Wells	Υ	0	0	0
NEES	National Environmental Emergencies System (NEES)	Υ	0	0	0
NPCB	National PCB Inventory	Υ	0	0	0
NPRI	National Pollutant Release Inventory	Υ	0	0	0
OGW	Oil and Gas Wells	Υ	0	0	0
OOGW	Ontario Oil and Gas Wells	Υ	0	0	0
ОРСВ	Inventory of PCB Storage Sites	Υ	0	0	0
ORD	Orders	Υ	0	0	0
PAP	Canadian Pulp and Paper	Υ	0	0	0
PCFT	Parks Canada Fuel Storage Tanks	Υ	0	0	0
PES	Pesticide Register	Υ	0	0	0
PINC	TSSA Pipeline Incidents	Υ	0	0	0
PRT	Private and Retail Fuel Storage Tanks	Υ	0	0	0
PTTW	Permit to Take Water	Υ	0	0	0
REC	Ontario Regulation 347 Waste Receivers Summary	Υ	0	0	0
RSC	Record of Site Condition	Υ	0	0	0
RST	Retail Fuel Storage Tanks	Υ	0	0	0
SCT	Scott's Manufacturing Directory	Υ	0	6	6
SPL	Ontario Spills	Υ	0	1	1
SRDS	Wastewater Discharger Registration Database	Υ	0	0	0
TANK	Anderson's Storage Tanks	Υ	0	0	0
TCFT	Transport Canada Fuel Storage Tanks	Υ	0	0	0
VAR	TSSA Variances for Abandonment of Underground Storage Tanks	Y	0	0	0
WDS	Waste Disposal Sites - MOE CA Inventory	Υ	0	0	0
WDSH	Waste Disposal Sites - MOE 1991 Historical Approval	Υ	0	0	0
WWIS	Inventory Water Well Information System	Υ	0	13	13
		Total:	0	44	44

Order No: 20160526100

Executive Summary: Site Report Summary - Project Property

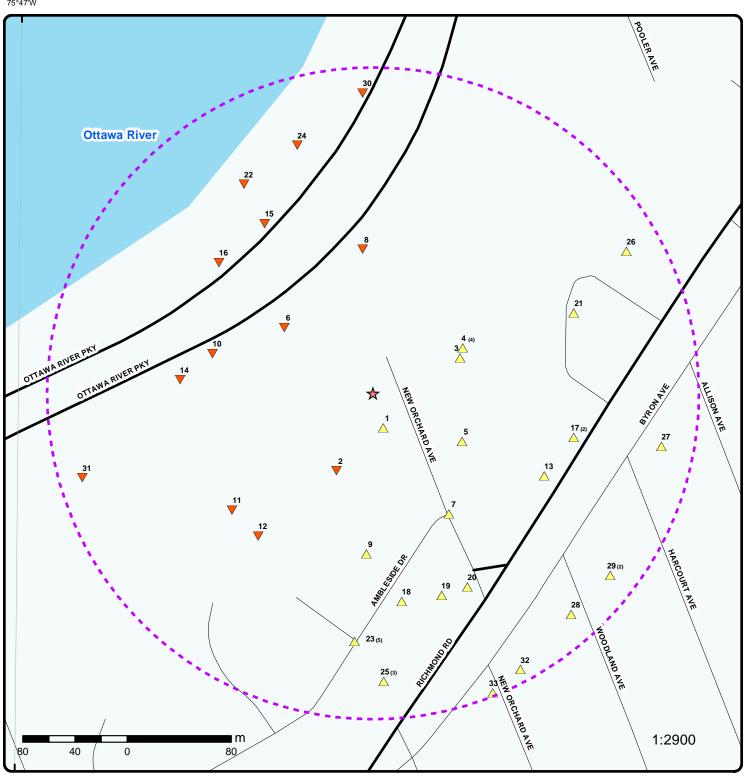
DB Company/Site Name Dir/Dist (m) Elev diff Page Мар **Address** Number Key (m)

No records found in the selected databases for the project property.

Executive Summary: Site Report Summary - Surrounding **Properties**

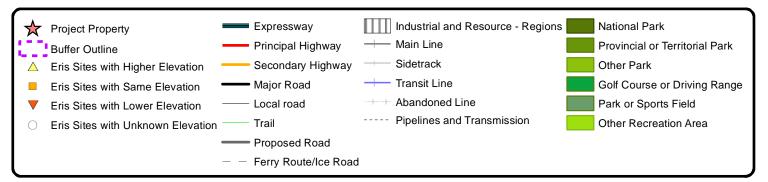
DB	Map Key	Company/Site Name	Address	Dir/Dist (m)	Elev Diff (m)	Page Number
BORE	<u>2</u>		ON	SSW/65.7	-0.54	<u>11</u>
BORE	<u>8</u>		ON	N/110.9	-3.54	<u>11</u>
BORE	<u>11</u>		ON	SW/140.2	-2.67	<u>12</u>
BORE	<u>12</u>		ON	SW/140.5	-1.62	<u>12</u>
BORE	<u>14</u>		ON	W/148.4	-3.54	<u>13</u>
BORE	<u>18</u>		ON	S/161.0	2.02	14
BORE	<u>29</u>		ON	SE/229.4	6.46	<u>14</u>
CA	<u>7</u>	R.M. OF OTTAWA- CARLETON	NEW ORCHARD AVE/AMBLESIDE DR. OTTAWA ON	SSE/109.1	2.45	<u>15</u>
CA	<u>17</u>	METRO PLYMOUTH- CHRYSLER LIMITED	1047 RICHMOND ROAD OTTAWA CITY ON K2B 6R1	ESE/157.7	4.44	<u>15</u>
CA	<u>25</u>	715137 Ontario Ltd.	1075 Richmond Road Ottawa ON K2B 6R2	S/220.8	2.46	<u>15</u>
CA	<u>26</u>	KAYSUSH DEVELOPMENTS LTD.	LOT 1, 993 RICHMOND RD. (SWM) OTTAWA CITY ON K2B 6R1	ENE/222.8	2.46	<u>16</u>
EASR	<u>3</u>	EXTENDICARE (CANADA) INC.	99 NEW ORCHARD OTTAWA ON	ENE/72.3	1.12	<u>16</u>
EASR	<u>17</u>	Metro Plymouth Chrysler Ltd.	1047 RICHMOND RD OTTAWA ON K2B 6R1	ESE/157.7	4.44	<u>16</u>
EASR	<u>25</u>	1866688 Ontario Ltd	1075 RICHMOND RD OTTAWA ON K2B 6R2	S/220.8	2.46	<u>17</u>
EBR	<u>13</u>	Metro Plymouth-chrysler Ltd.	City of Ottawa ON	ESE/145.7	4.46	<u>17</u>
EBR	<u>25</u>	715137 Ontario Ltd.	1075 Richmond Road Ottawa ON K2B 6R2	S/220.8	2.46	<u>17</u>
EHS	<u>1</u>		108 New Orchard Ave Ottawa ON K2B 5E7	SSE/27.6	1.46	<u>17</u>
EHS	<u>4</u>		99 New Orchard Avenue Ottawa ON K2B 5E6	ENE/77.4	0.72	<u>17</u>
EHS	<u>4</u> *		99 New Orchard Ave Ottawa ON K2B5E6	ENE/77.4	0.72	<u>18</u>
EHS	<u>9</u>		1071 Ambleside drive ottawa ON K2B 6V4	S/123.1	1.09	<u>18</u>
EHS	<u>19</u>		1071 Richmond Rd. Ottawa ON K2B 6R2	SSE/163.4	2.89	<u>18</u>


DB	Map Key	Company/Site Name	Address	Dir/Dist (m)	Elev Diff (m)	Page Number
GEN	<u>4</u>	Extenicare Canada Inc.	99 New Orchard Ave Ottawa ON K2B 5E6	ENE/77.4	0.72	<u>18</u>
GEN	<u>4</u>	Extendicare Canada Inc	99 New Orchard Av Ottawa ON K2B 5E6	ENE/77.4	0.72	<u>18</u>
INC	<u>32</u>		ON	SSE/240.3	5.46	<u>19</u>
SCT	<u>21</u>	Maxxeon Inc.	1025 Richmond Rd Suite 1108 Ottawa ON K2B 8G8	ENE/166.0	2.43	<u>19</u>
SCT	<u>23</u>	Institute of Professional Management Inc.	1081 Ambleside Dr Suite 2210 Ottawa ON K2B 8C8	S/190.7	1.51	<u>20</u>
SCT	<u>23</u>	Assocation of Professional Recruiters of Canada	1081 Ambleside Dr Suite 2210 Ottawa ON K2B 8C8	S/190.7	1.51	<u>20</u>
SCT	<u>23</u>	Association of Professional Recruiters of Canada	1081 Ambleside Dr Suite 2210 Ottawa ON K2B 8C8	S/190.7	1.51	<u>20</u>
SCT	<u>23</u>	Assocn-Pro Recruiters of Cnd	1081 Ambleside Dr Suite 2210 Ottawa ON K2B 8C8	S/190.7	1.51	<u>20</u>
SCT	<u>23</u>	Institute of Professional Mgmt	1081 Ambleside Dr Suite 2210 Ottawa ON K2B 8C8	S/190.7	1.51	<u>21</u>
SPL	<u>27</u>	PRIVATE RESIDENCE	MR. HERGET APT. BLDG 613-729- 9437 1162 BYRON AVE. FURNACE OIL TANK OTTAWA CITY ON K2B 6T4	E/224.9	5.60	<u>21</u>
WWIS	<u>5</u>		OTTAWA ON	ESE/77.6	2.46	<u>21</u>
WWIS	<u>6</u>		lot 25 con 1 ON	NW/84.7	-3.54	<u>22</u>
WWIS	<u>10</u>		ON	WNW/126.8	-3.54	<u>22</u>
WWIS	<u>15</u>		ON	NNW/154.5	-3.54	<u>23</u>
WWIS	<u>16</u>		ON	NW/154.9	-3.54	<u>23</u>
WWIS	<u>20</u>		OTTAWA ON	SSE/165.3	3.45	<u>24</u>
WWIS	<u>22</u>		ON	NNW/188.5	-3.54	<u>25</u>
WWIS	<u>24</u>		lot 25 con 1 ON	NNW/198.9	-3.54	<u>25</u>
WWIS	<u>28</u>		lot 25 con 1 ON	SE/227.7	6.25	<u>26</u>
WWIS	<u>29</u>		ON	SE/229.4	6.46	<u>26</u>
WWIS	<u>30</u>		ON	N/230.5	-3.54	<u>27</u>
WWIS	<u>31</u>		lot 25 con 1 ON	WSW/232.2	-3.54	<u>27</u>
WWIS	<u>33</u>		ON	SSE/247.4	4.87	<u>28</u>



Order No: 20160526100 Map

Address: 100 New Orchard Ave, Ottawa, ON, K2B5E7





Aerial Order No: 20160526100

Address: 100 New Orchard Ave, Ottawa, ON, K2B5E7

Detail Report

DB	Map Ke	y Number of Records	Direction/ Distance (m)	Elevation (m)	Site
BORE	<u>2</u>	1 of 1	SSW/65.7	63.0	ON
Borehole ID Use: Drill Method		611024		Type: Status: UTM Zone:	Borehole
Easting: Location Ac	ccuracy:	438911		Northing: Orig. Ground Elev m:	5024852 60
Elev. Reliab Note: Total Depth Township:	-	6.4		DEM Ground Elev m: Primary Name: Concession:	62
Lot: Completion Primary Wat		SEP-1972		Municipality: Static Water Level: Sec. Water Use:	-999.9
Details Stratum ID Bottom De	D:	218387265 1.9		Top Depth(m): Stratum Desc:	0.0 ARTIFICIAL,SAND,SILT,GRAVEL. BROWN,GREY,COMPACT.
+ Stratum IE Bottom De		218387266 4.3		Top Depth(m): Stratum Desc:	1.9 SAND,SAND-FINE, GRAVEL- MEDIUM TO COARSE. BROWN,LOOSE.
+ Stratum IE Bottom De		218387267 6.4		Top Depth(m): Stratum Desc:	4.3 SILT,SAND,TILL. GREY,DENSE TO VERY DENSE. 000000230006300900140070ND. BEDROCK,LIMESTONE, DOLO
BORE	<u>8</u>	1 of 1	N/110.9	60.0	ON
Borehole ID Use:		611028		Type: Status:	Borehole
Drill Method Easting: Location Ac		438931		UTM Zone: Northing: Orig. Ground Elev m:	18 5025022 57.9
Elev. Reliab Note: Total Depth Township:	-	-999		DEM Ground Elev m: Primary Name: Concession:	60.3
Lot: Completion Primary Wat		DEC-1964		Municipality: Static Water Level: Sec. Water Use:	-999.9

DB	Мар Ке	y Number of Records	Direction/ Distance (m)	Elevation (m)	Site
Details Stratum II Bottom De	D:	218387275 0.3		Top Depth(m): Stratum Desc:	0.0 SOIL.
+ Stratum II Bottom De		218387276 2.3		Top Depth(m): Stratum Desc:	0.3 SAND. LOOSE.
+ Stratum II Bottom De		218387277 4.1		Top Depth(m): Stratum Desc:	2.3 SAND,SILT. LOOSE.
Stratum II Bottom Do		218387278 4.9		Top Depth(m): Stratum Desc:	4.1 TILL,SAND. FIRM.
+ Stratum II Bottom De		218387279		Top Depth(m): Stratum Desc:	4.9 BEDROCK. MEDIUM TO COARSE. BROWN,LOOSE. SILT,SAND,TILL. GREY,DENSE TO VERY DENSE. 0000002300
BORE	<u>11</u>	1 of 1	SW/140.2	60.9	ON
Borehole ID Use:) <i>:</i>	611022		Type: Status:	Borehole
Drill Method Easting: Location Ad		438831		UTM Zone: Northing: Orig. Ground Elev m:	18 5024822 58.1
Elev. Reliab Note: Total Depth Township:	_	4.3		DEM Ground Elev m: Primary Name: Concession:	61.5
Lot: Completion Primary Wa		SEP-1972		Municipality: Static Water Level: Sec. Water Use:	-999.9
Details Stratum II Bottom De	D:	218387258 0.2		Top Depth(m): Stratum Desc:	0.0 UNSPECIFIED,SOIL. BROWN.
Stratum II Bottom Do		218387259 1.8		Top Depth(m): Stratum Desc:	0.2 SAND,SILT-FINE, GRAVEL. BROWN,LOOSE.
+ Stratum II Bottom De		218387260 3.0		Top Depth(m): Stratum Desc:	1.8 SAND,SILT-FINE, GRAVEL. GREY,LOOSE,VERY LOOSE.
+ Stratum II Bottom De		218387261 4.3		Top Depth(m): Stratum Desc:	3.0 SILT,GRAVEL,SAND. GREY,VERY DENSE. 000050050006000600100090ND. BEDROCK,LIMESTONE, DOLOMITE. G
BORE	12	1 of 1	SW/140.5	61.9	

DB	Мар Кез	y Number of Records	Direction/ Distance (m)	Elevation (m)	Site
					ON
Borehole ID: Use: Drill Method: Easting: Location Acci	uracw.	611021 438851		Type: Status: UTM Zone: Northing: Orig. Ground Elev	Borehole 18 5024802 59.5
Elev. Reliabili Note: Total Depth m	ty	9.4		m: DEM Ground Elev m: Primary Name:	62.1
Township: Lot: Completion D Primary Wate		SEP-1972		Concession: Municipality: Static Water Level: Sec. Water Use:	-999.9
Details Stratum ID: Bottom Dep +	th(m):	218387252 0.3		Top Depth(m): Stratum Desc:	0.0 UNSPECIFIED,SOIL. BROWN.
Stratum ID: Bottom Dep	th(m):	218387253 0.8		Top Depth(m): Stratum Desc:	0.3 SAND,SILT,GRAVEL. BROWN,LOOSE.
+ Stratum ID: Bottom Dep	th(m):	218387254 2.4		Top Depth(m): Stratum Desc:	0.8 SILT,GRAVEL,SAND. BROWN,COMPACT,VERY DENSE.
+ Stratum ID: Bottom Dep	th(m):	218387255 7.0		Top Depth(m): Stratum Desc:	2.4 SILT,SAND,TILL. GREY,VERY DENSE.
+ Stratum ID: Bottom Dep	th(m):	218387256 7.9		Top Depth(m): Stratum Desc:	7.0 BEDROCK,LIMESTONE, DOLOMITE. GREY,SOUND.
+ Stratum ID: Bottom Dep	th(m):	218387257 9.4		Top Depth(m): Stratum Desc:	7.9 BEDROCK,LIMESTONE, DOLOMITE. GREY,SOUND. 000100070002503100078100002301 0000185NSE. 00000 015
BORE	14	1 of 1	W/148.4	60.0	ON
Borehole ID: Use: Drill Method: Easting:		611025 438791		Type: Status: UTM Zone: Northing:	Borehole 18 5024922
Elev. Reliabili Note: Total Depth m Township:	ty	-999		Orig. Ground Elev m: DEM Ground Elev m: Primary Name: Concession:	56.9 60.1
Lot: Completion D Primary Water		DEC-1963		Municipality: Static Water Level: Sec. Water Use:	-999.9

DB	Мар Ке	ey Number of Records	Direction/ Distance (m)	Elevation (m)	Site
Details - Stratum I Bottom D	ID:	218387268 1.5		Top Depth(m): Stratum Desc:	0.0 FILL.
Stratum I Bottom D		218387269 5.1		Top Depth(m): Stratum Desc:	1.5 SAND,SILT. COMPACT.
Stratum I Bottom D		218387270		Top Depth(m): Stratum Desc:	5.1 TILL. COMPACT. SAND,SAND-FINE, GRAVEL-MEDIUM TO COARSE. BROWN,LOOSE. SILT,SAND,TILL. GREY,D
BORE	<u>18</u>	1 of 1	S/161.0	65.6	ON
Borehole II Use:	D:	611018		Type: Status:	Borehole
Drill Metho Easting: Location A		438961		UTM Zone: Northing: Orig. Ground Elev	18 5024752 65.5
Elev. Relial Note:	-	000		m: DEM Ground Elev m:	65.3
Total Deptl Township: Lot: Completion Primary Wa	n Date:	-999		Primary Name: Concession: Municipality: Static Water Level: Sec. Water Use:	-999.9
Details - Stratum I Bottom D	ID:	218387244 6.4		Top Depth(m): Stratum Desc:	0.0 CLAY.
+ Stratum I Bottom D		218387245		Top Depth(m): Stratum Desc:	6.4 BEDROCK,LIMESTONE. GREY. ED,TILL, SILT. DENSE. SILT,SAND,GRAVEL. DENSE. SILT,SAND,CLAY. DE
BORE	29	1 of 2	SE/229.4	70.0	ON
Borehole II Use:		611019		Type: Status:	Borehole
Drill Metho Easting: Location A		439121		UTM Zone: Northing: Orig. Ground Elev m:	18 5024772 73.2
Elev. Relial Note: Total Depti	-	29		DEM Ground Elev m: Primary Name:	69.2
Township: Lot: Completion Primary Wa	n Date:	MAY-1953		Concession: Municipality: Static Water Level: Sec. Water Use:	-999.9

DB	Мар Ке	y Number of Records	Direction/ Distance (m)	Elevation (m)	Site
Details Stratum ID: Bottom Dep	th(m):	218387246 3.0		Top Depth(m): Stratum Desc:	0.0 CLAY. GREY.
+ Stratum ID: Bottom Dep	th(m):	218387247 18.3		Top Depth(m): Stratum Desc:	3.0 LIMESTONE.
Stratum ID: Bottom Dep	th(m):	218387248 21.3		Top Depth(m): Stratum Desc:	18.3 LIMESTONE,SHALE.
Stratum ID: Bottom Dep	th(m):	218387249 29.0		Top Depth(m): Stratum Desc:	21.3 LIMESTONE. WHITE. 00075AVEL. DENSE. SILT,SAND,CLAY. DENSE. 00000 015 00025 010 0006
CA	7	1 of 1	SSE/109.1	66.0	R.M. OF OTTAWA-CARLETON NEW ORCHARD AVE/AMBLESIDE DR. OTTAWA ON
Certificate #: Application Yelssue Date: Approval Type Status: Application Ty Client Name: Client Addres: Client City: Client Postal O Project Descrit Contaminants Emission Con	e: /pe: s: Code: iption:	7-1035-98- 98 10/21/1998 Municipal water Approved			
CA	<u>17</u>	1 of 2	ESE/157.7	68.0	METRO PLYMOUTH-CHRYSLER LIMITED 1047 RICHMOND ROAD OTTAWA CITY ON K2B 6R1
Certificate #: Application Yelssue Date: Approval Type Status: Application Ty Client Name: Client Address Client City:	e: /pe:	8-4122-97- 97 9/9/1997 Industrial air Approved			
Client City: Client Postal (Project Descri Contaminants Emission Con	iption: :	WASTE OIL FUR	RNACE MODEL C	B-5000	
CA	<u>25</u>	1 of 3	S/220.8	66.0	715137 Ontario Ltd. 1075 Richmond Road

DΒ Map Key Number of Direction/ Elevation (m) Site Records Distance (m) Ottawa ON K2B 6R2 Certificate #: 6610-5JCM83 Application Year: 2003 Issue Date: 4/2/2003 Approval Type: Air Status: Approved Application Type: Client Name: Client Address: Client City: Client Postal Code: Project Description: Contaminants: **Emission Control:** 66.0 KAYSUSH DEVELOPMENTS LTD. 1 of 1 ENE/222.8 CA 26 LOT 1, 993 RICHMOND RD. (SWM) OTTAWA CITY ON K2B 6R1 Certificate #: 3-0601-97-Application Year: 97 7/2/1997 Issue Date: Approval Type: Municipal sewage Status: Approved Application Type: Client Name: Client Address: Client City: Client Postal Code: Project Description: Contaminants: **Emission Control:** 1 of 1 ENE/72.3 64.7 EXTENDICARE (CANADA) INC. **EASR** 3 99 NEW ORCHARD OTTAWA ON R-002-1469597070 CofA Number: 12/10/14 Date: Registered Status: Standby Power System Project Type: 68.0 Metro Plymouth Chrysler Ltd. **17** 2 of 2 ESE/157.7 **EASR** 1047 RICHMOND RD OTTAWA **ON K2B 6R1** CofA Number: R-001-6266482893 Date: 10/30/2012

Date: 10/30/2012
Status: Registered

Project Type: Automotive Refinishing

DΒ Map Key Number of Direction/ Elevation (m) Site Records Distance (m) 2 of 3 S/220.8 66.0 1866688 Ontario Ltd **EASR** 25 1075 RICHMOND RD OTTAWA **ON K2B 6R2** R-001-9236910112 CofA Number: Date: 10/25/2012 Status: Registered Project Type: Automotive Refinishing 68.0 **EBR** 13 1 of 1 ESE/145.7 Metro Plymouth-chrysler Ltd. City of Ottawa ON 1997 Year: EBR Registry No.: IA7E1127 Ministry Ref. No.: Type: Instrument EPA s. 9 - Approval for discharge into the natural environment other than water (i.e. Air) Instrument Type: Proposal Date: 7/31/97 Location: City of Ottawa **Proponent Address:** Metro Plymouth-chrysler Ltd.,1047 Richmond Road,Ottawa, Ontario,K2B 6R1 **EBR** 25 3 of 3 S/220.8 66.0 715137 Ontario Ltd. 1075 Richmond Road Ottawa ON K2B 6R2 2002 Year: EBR Registry No.: IA02E1181 Ministry Ref. No.: Instrument Type: Instrument Type: EPA s. 9 - Approval for discharge into the natural environment other than water (i.e. Air) Proposal Date: 9/30/02 Location: 1075 Richmond Road, Ottawa, Ontario Ottawa 715137 Ontario Ltd.1075 Richmond Road, Ottawa, Ontario, K2B 6R2 **Proponent Address:** 1 of 1 SSE/27.6 65.0 108 New Orchard Ave **EHS** 1 Ottawa ON K2B 5E7 Addit. Info Ordered: 20130124021 Order No.: Report Date: 04-FEB-13 Report Type: Standard Report Search Radius (km): .25 1 of 4 ENE/77.4 64.3 99 New Orchard Avenue **EHS** 4 Ottawa ON K2B 5E6 Addit. Info Ordered: Order No.: 20060329081 Report Date: 4/4/2006 Report Type: Complete Report Search Radius (km): 0.25

Order No: 20160526100

DB	Мар Кеу	Number of Records	Direction/ Distance (m)	Elevation (m)	Site
EHS	<u>4</u>	2 of 4	ENE/77.4	64.3	99 New Orchard Ave Ottawa ON K2B5E6
Addit. Info Ordered: Order No.: Report Date: Report Type: Search Radius (km):		20140505015 08-MAY-14 Custom Repo .25			
EHS	9	1 of 1	S/123.1	64.6	1071 Ambleside drive ottawa ON K2B 6V4
Addit. Info Order No.: Report Dat Report Typ Search Rad	te: pe:	Fire Insur. Ma 20080408028 4/17/2008 Custom Repo 0.25			
EHS	<u>19</u>	1 of 1	SSE/163.4	66.4	1071 Richmond Rd. Ottawa ON K2B 6R2
Addit. Info Ordered: Order No.: Report Date: Report Type: Search Radius (km):		20070509005 5/17/2007 CAN - Complete Report 0.25			
GEN	<u>4</u>	3 of 4	ENE/77.4	64.3	Extenicare Canada Inc. 99 New Orchard Ave Ottawa ON K2B 5E6
Generator #: Approval Yrs: SIC Code: SIC Description:		ON9366274 06 623999 All Other Res	idential Care Facilities	5	
Details Waste Code: Waste Description:		148 INORGANIC LABORATORY CHEMICALS			
+ Waste Co Waste De	ode: escription:	221 LIGHT FUEL	S		
GEN	<u>4</u>	4 of 4	ENE/77.4	64.3	Extendicare Canada Inc 99 New Orchard Av Ottawa ON K2B 5E6
Generator #: Approval Yrs: SIC Code: SIC Description:		ON3960850 2010 623310 Community C	care Facilities for the E	-ideriv	

DΒ Map Key Number of Direction/ Elevation (m) Site Records Distance (m) --- Details ---Waste Code: WASTE OILS & LUBRICANTS Waste Description: Waste Code: OIL SKIMMINGS & SLUDGES Waste Description: 1 of 1 69.0 SSE/240.3 **INC 32** ON Incident ID: 2679322 522924 Incident Number: FS-Perform L1 Incident Insp SR Type: Status Code: Causal Analysis Complete Summary: 1208 Byron Avenue, Ottawa - Leak Unknown Drainage System: Sub Surface Contam.: Yes, unknown Aff. Prop. Use Water: No Contam. Migrated: Unknown Contact Natural Env.: Yes Near Body of Water: No Approx. Quant. Rel.: Unknown **Equipment Model:** Serial No: Residential App. Type: Commercial App. Type: Industrial App. Type: Institutional App. Type: Venting Type: Vent Connector Mater.: Vent Chimney Mater.: Notes: Pipeline Type: Pipeline Involved: Pipe Material: **Depth Ground Cover:** Regulator Location: Regulator Type: Operation Pressure: Pipeline Notes: Liquid Prop Make: Liquid Prop Model: **Liquid Prop Serial No: Equipment Type:** Cylinder Capacity: Cylinder Capac. Units: Cylinder Material Type: Tank Capacity: Tank Material Type: Tank Storage Type: Tank Location Type: Pump Flow Rate Capac.: **Liquid Prop Notes:**

SCT 21 1 of 1 ENE/166.0 66.0 Maxxeon Inc.

1025 Richmond Rd Suite 1108

DB	Map Key	Number of Records	Direction/ Distance (m)	Elevation (m)	Site
					Ottawa ON K2B 8G8
Established: Plant Size (ft Employment					
Details Description SIC/NAICS		Lighting Fixture 335120	e Manufacturing		
SCT	23	1 of 5	S/190.7	65.1	Institute of Professional Management Inc. 1081 Ambleside Dr Suite 2210 Ottawa ON K2B 8C8
Established: Plant Size (ft Employment		1984 8			
Details Description SIC/NAICS		Periodical Pub 511120	lishers		
SCT	23	2 of 5	S/190.7	65.1	Assocation of Professional Recruiters of Canada 1081 Ambleside Dr Suite 2210 Ottawa ON K2B 8C8
Established: Plant Size (ft Employment	²):	1984 8			
Details					
Description SIC/NAICS		Periodical Pub 511120	lishers		
SCT	<u>23</u>	3 of 5	S/190.7	65.1	Association of Professional Recruiters of Canada 1081 Ambleside Dr Suite 2210 Ottawa ON K2B 8C8
Established:		1984			
Plant Size (ft Employment		8			
Details Description SIC/NAICS		Periodical Pub 511120	lishers		
SCT	23	4 of 5	S/190.7	65.1	Assocn-Pro Recruiters of Cnd 1081 Ambleside Dr Suite 2210 Ottawa ON K2B 8C8
Established: Plant Size (ft Employment	²) <i>:</i>	01-OCT-84 5000			

DΒ Map Key Number of Direction/ Elevation (m) Site Records Distance (m) --- Details ---Description: **Professional Organizations** SIC/NAICS Code: 813920 S/190.7 **SCT 23** 5 of 5 65.1 Institute of Professional Mamt 1081 Ambleside Dr Suite 2210 Ottawa ON K2B 8C8 01-OCT-84 Established: Plant Size (ft2): 5000 Employment: --- Details ---Description: **Professional Organizations** SIC/NAICS Code: 813920 1 of 1 E/224.9 69.1 PRIVATE RESIDENCE **SPL 27** MR. HERGET APT. BLDG 613-729-9437 1162 BYRON AVE. FURNACE OIL TANK OTTAWA CITY ON K2B 6T4 Ref NO: 579 Contaminant Code: Contaminant Name: Contaminant Quantity: Incident Cause: VALVE/FITTING LEAK OR FAILURE Incident Dt: 2/23/1988 Incident Reason: MATERIAL FAILURE RESIDENCE - 200 L.FURN. OIL TO FLOOR DRAIN. **Incident Summary: MOE** Reported Dt: 2/23/1988 Environmental Impact: **NOT ANTICIPATED** Nature of Impact: Receiving Medium: WATER

SAC Action Class:

Sector Source Type:

Site Municipality: 20101

 WWIS
 5
 1 of 1
 ESE/77.6
 66.0
 OTTAWA ON

 Well ID:
 7039988
 Lot:
 Concession: Concession Name:

County: OTTAWA-CARLETON Municipality: OTTAWA CITY
Easting Nad83: 439007 Northing Nad83: 5024875

Zone: 18 Utm Reliability: margin of error: 10 - 30 m
Primary Water Use: Construction Date: 07-DEC-06
Sec. Water Use: Well Depth: 4.15 m

Pump Rate: Static Water Level: Flow Rate: Clear/Cloudy:

Specific Capacity:Final Well Status:Test HoleConstructionDiamondFlowing (y/n):

Elevation (m): 65.64 Elevation Reliability:

Method:

DB Map Ke	y Number of Records	Direction/ Distance (m)	Elevation (m)	Site
Depth to Bedrock:			Overburden/Bedroc	Unknown type in the lower layers(s)
Water Type:			k: Casing Material:	Not stated
Details				
Thickness: Material Colour: +	.6 m BROWN		Original Depth: Material:	.6 m SAND, SILTY
Thickness: Material Colour:	.6 m BROWN		Original Depth: Material:	1.2 m SAND
+ Thickness: Material Colour:	.35 m		Original Depth: Material:	1.55 m
+ Thickness: Material Colour:	2.6 m		Original Depth: Material:	4.15 m
wwis 6	1 of 1	NW/84.7		ot 25 con 1 ON
W-111D-	4500004			
Well ID: Concession:	1503894 01		Lot: Concession Name:	025 OF
County:	OTTAWA-CARLETON		Municipality:	OTTAWA CITY (NEPEAN)
Easting Nad83: Zone:	438870.6 18		Northing Nad83: Utm Reliability:	5024962 unknown UTM
Primary Water Use:	Domestic		Construction Date:	26-OCT-48
Sec. Water Use:			Well Depth:	96 ft
Pump Rate:			Static Water Level:	19 ft
Flow Rate:			Clear/Cloudy:	CLEAR
Specific Capacity: Construction	Cable Tool		Final Well Status: Flowing (y/n):	Water Supply N
Method:	Cable 1001		r lowing (y/li).	14
Elevation (m):	59.89		Elevation Reliability:	
Depth to Bedrock:	15		Overburden/Bedroc k:	Bedrock
Water Type:	FRESH		Casing Material:	FRESH, MINERIAL
Details Thickness: Material Colour:	15 ft		Original Depth: Material:	15 ft CLAY, MEDIUM SAND, BOULDERS
+ Thickness: Material Colour:	81 ft		Original Depth: Material:	96 ft LIMESTONE
wwis 10	1 of 1	WNW/126.8	60.0	ON
Well ID:	1508934		Lot:	
Concession:			Concession Name:	
County:	OTTAWA-CARLETON		Municipality:	OTTAWA CITY
Easting Nad83:	438815.6		Northing Nad83:	5024942
Zone: Primary Water Use:	18 Domestic		Utm Reliability: Construction Date:	unknown UTM 30-JAN-54
Sec. Water Use:	Domodio		Well Depth:	75 ft
Pump Rate: Flow Rate:	5 GPM		Static Water Level: Clear/Cloudy:	11 ft CLEAR

DB Map	Key	Number of Records	Direction/ Distance (m)	Elevation (m)	Site
Specific Capacity: Construction Method:		Cable Tool		Final Well Status: Flowing (y/n):	Water Supply N
Elevation (m):		59.51		Elevation Reliability:	
Depth to Bedrock:	•	13		Overburden/Bedroc	Bedrock
Water Type:		FRESH		Casing Material:	FRESH, MINERIAL
Details Thickness: Material Colour: +		5 ft		Original Depth: Material:	5 ft MEDIUM SAND
Thickness: Material Colour: +	,	8 ft		Original Depth: Material:	13 ft CLAY, BOULDERS
Thickness: Material Colour:		62 ft		Original Depth: Material:	75 ft LIMESTONE
wwis	<u>15</u>	1 of 1	NNW/154.5	60.0	ON
Well ID:		1508933		Lot:	
Concession:				Concession Name:	
County:		OTTAWA-CARLETON		Municipality:	OTTAWA CITY
Easting Nad83: Zone:		438855.6 18		Northing Nad83: Utm Reliability:	5025042 unknown UTM
Primary Water Use Sec. Water Use:		Domestic		Construction Date: Well Depth:	07-JUN-51 75 ft
Pump Rate: Flow Rate:		7 GPM		Static Water Level: Clear/Cloudy:	8 ft CLEAR
Specific Capacity: Construction Method:		Cable Tool		Final Well Status: Flowing (y/n):	Water Supply N
Elevation (m):		57.85		Elevation Reliability:	
Depth to Bedrock:	•	14		Overburden/Bedrock:	Bedrock
Water Type:		FRESH		Casing Material:	FRESH, MINERIAL
Details Thickness: Material Colour:		14 ft		Original Depth: Material:	14 ft MEDIUM SAND
+ Thickness: Material Colour: +		10 ft		Original Depth: Material:	24 ft LIMESTONE, SHALE
Thickness: Material Colour:		51 ft GREY		Original Depth: Material:	75 ft LIMESTONE
wwis	<u>16</u>	1 of 1	NW/154.9	60.0	ON
Well ID:		1508935		Lot:	
Concession: County: Easting Nad83:		OTTAWA-CARLETON 438820.6		Concession Name: Municipality: Northing Nad83:	OTTAWA CITY 5025012

DB	Map Ke	y Number of Records	Direction/ Distance (m)	Elevation (m)	Site
Zone: Primary Wat Sec. Water U Pump Rate:	Use:	18 Domestic 10 GPM		Utm Reliability: Construction Date: Well Depth: Static Water Level:	unknown UTM 28-MAY-54 87 ft 10 ft
Flow Rate: Specific Cap		10 G1 III		Clear/Cloudy: Final Well Status:	CLOUDY Water Supply
Construction Method:	n	Cable Tool		Flowing (y/n):	N
Elevation (m		59.15		Elevation Reliability:	Dadradi
Depth to Be		9 FRESH		Overburden/Bedroc k: Casing Material:	Bedrock FRESH, MINERIAL
Details		T NEON		ousnig material.	TREOT, MINERONE
Thickness Material C		9 ft		Original Depth: Material:	9 ft MEDIUM SAND
Thickness Material C		46 ft GREY		Original Depth: Material:	55 ft LIMESTONE
Thickness Material C		10 ft BLACK		Original Depth: Material:	65 ft LIMESTONE
Thickness Material C		22 ft GREY		Original Depth: Material:	87 ft LIMESTONE
wwis	<u>20</u>	1 of 1	SSE/165.3	67.0	OTTAWA ON
Well ID:		7044334		Lot:	
Concession County: Easting Nad Zone:		OTTAWA-CARLETON 439011 18		Concession Name: Municipality: Northing Nad83: Utm Reliability:	OTTAWA CITY 5024763 margin of error : 10 - 30 m
Primary Wat Sec. Water I Pump Rate:	Use:	Not Used		Construction Date: Well Depth: Static Water Level:	22-MAY-07 3.6 m
Flow Rate: Specific Cap Construction		Boring		Clear/Cloudy: Final Well Status: Flowing (y/n):	OTHER Test Hole N
Method: Elevation (m		66.35		Elevation	
Depth to Be	drock:	7		Reliability: Overburden/Bedroc k:	Bedrock
Water Type:	;			Casing Material:	Not stated
Details Thickness Material C	:	.1 m		Original Depth: Material:	.1 m STONES
Thickness Material C		.2 m GREY		Original Depth: Material:	.3 m FILL, SILTY, SAND
Thickness Material C		.6 m YELLOW		Original Depth: Material:	.9 m FILL, SILTY, SAND

DB Map K	Key Number of Records	Direction/ Distance (m)	Elevation (m)	Site
Thickness: Material Colour:	.9 m BROWN		Original Depth: Material:	1.8 m SAND, SILTY, GRAVEL
+ Thickness: Material Colour:	.4 m RED		Original Depth: Material:	2.2 m TILL, SILTY, SAND
Thickness: Material Colour:	1.4 m GREY		Original Depth: Material:	3.6 m ROCK, SHALE
wwis 22	1 of 1	NNW/188.5	60.0	ON
Well ID: Concession: County: Easting Nad83: Zone: Primary Water Use: Sec. Water Use: Pump Rate: Flow Rate: Specific Capacity: Construction Method: Elevation (m): Depth to Bedrock: Water Type: Details Thickness: Material Colour: + Thickness: Material Colour: +	1508898 OTTAWA-CARLETON 438839.6 18 Domestic 30 GPM Cable Tool 55.79 6 FRESH 6 ft		Lot: Concession Name: Municipality: Northing Nad83: Utm Reliability: Construction Date: Well Depth: Static Water Level: Clear/Cloudy: Final Well Status: Flowing (y/n): Elevation Reliability: Overburden/Bedroc k: Casing Material: Original Depth: Material: Original Depth: Material:	OTTAWA CITY 5025072 margin of error: 100 m - 300 m 10-JUN-50 60 ft 6 ft CLEAR Water Supply N Bedrock FRESH, MINERIAL 6 ft TOPSOIL 9 ft SHALE
Thickness: Material Colour:	51 ft		Original Depth: Material:	60 ft LIMESTONE
wwis 24	1 of 1	NNW/198.9	60.0	lot 25 con 1 ON
Well ID: Concession: County: Easting Nad83: Zone: Primary Water Use: Sec. Water Use: Pump Rate: Flow Rate: Specific Capacity: Construction Method: Elevation (m):	1503899 01 OTTAWA-CARLETON 438880.6 18 Domestic Cable Tool 56.82		Lot: Concession Name: Municipality: Northing Nad83: Utm Reliability: Construction Date: Well Depth: Static Water Level: Clear/Cloudy: Final Well Status: Flowing (y/n): Elevation Reliability:	O25 OF OTTAWA CITY (NEPEAN) 5025102 unknown UTM 15-JUL-49 75 ft 8 ft Water Supply N

DB	Мар Ке	-	ımber of cords	Direction/ Distance (m)	Elevation (m)	Site
Depth to Bed	lrock:	8		, ,	Overburden/Bedroc	Bedrock
Water Type:		FRESH			k: Casing Material:	FRESH, MINERIAL
Details Thickness: Material Co +		3 ft			Original Depth: Material:	3 ft TOPSOIL
Thickness: Material Co		5 ft			Original Depth: Material:	8 ft MEDIUM SAND
Thickness: Material Co		67 ft			Original Depth: Material:	75 ft LIMESTONE
wwis	<u>28</u>	1 0	of 1	SE/227.7	69.8	lot 25 con 1 ON
Well ID: Concession: County: Easting Nad& Zone: Primary Wate Sec. Water U Pump Rate: Flow Rate: Specific Cape Construction Method: Elevation (m) Depth to Bed Water Type: Details Thickness: Material Co + Thickness: Material Co	acity: acity: lrock:	1503902 01 OTTAW 439090. 18 Domesti 7 GPM Cable To 68.26 9 FRESH 9 ft	A-CARLETON 6 c		Lot: Concession Name: Municipality: Northing Nad83: Utm Reliability: Construction Date: Well Depth: Static Water Level: Clear/Cloudy: Final Well Status: Flowing (y/n): Elevation Reliability: Overburden/Bedrock: Casing Material: Original Depth: Material: Original Depth: Material:	O25 OF OTTAWA CITY (NEPEAN) 5024742 unknown UTM 08-OCT-49 95 ft 30 ft CLEAR Water Supply N Bedrock FRESH, MINERIAL 9 ft TOPSOIL 95 ft LIMESTONE
wwis	29	2 0	of 2	SE/229.4	70.0	ON
Well ID: Concession: County: Easting Nad& Zone: Primary Wate Sec. Water U Pump Rate: Flow Rate: Specific Capa Construction Method:	33: er Use: lse: acity:	OTTAW 439120. 18 Domesti	A-CARLETON 7 c		Lot: Concession Name: Municipality: Northing Nad83: Utm Reliability: Construction Date: Well Depth: Static Water Level: Clear/Cloudy: Final Well Status: Flowing (y/n):	OTTAWA CITY 5024772 unknown UTM 24-MAY-53 95 ft 20 ft CLOUDY Water Supply N

DB	Мар Ке	y Number of Records	Direction/ Distance (m)	Elevation (m)	Site
Elevation (m) Depth to Bed		69.25 10	, ,	Elevation Reliability: Overburden/Bedroc	Bedrock
Water Type:		FRESH		k: Casing Material:	FRESH, MINERIAL
Details Thickness: Material Co	lour:	10 ft GREY		Original Depth: Material:	10 ft CLAY
+ Thickness: Material Co		50 ft		Original Depth: Material:	60 ft LIMESTONE
+ Thickness: Material Co	lour:	10 ft		Original Depth: Material:	70 ft LIMESTONE, SHALE
+ Thickness: Material Co	lour:	25 ft WHITE		Original Depth: Material:	95 ft LIMESTONE
wwis	<u>30</u>	1 of 1	N/230.5	60.0	ON
Well ID: Concession: County: Easting Nad8 Zone: Primary Water Sec. Water User Pump Rate: Flow Rate: Specific Capa Construction Method: Elevation (m) Depth to Bed Water Type: Details Thickness: Material Co + Thickness: Material Co	er Use: se: acity: rock:	1508936 OTTAWA-CARLETON 438930.6 18 Domestic 10 GPM Cable Tool 59.81 8 FRESH 8 ft 69 ft		Lot: Concession Name: Municipality: Northing Nad83: Utm Reliability: Construction Date: Well Depth: Static Water Level: Clear/Cloudy: Final Well Status: Flowing (y/n): Elevation Reliability: Overburden/Bedrock: Casing Material: Original Depth: Material: Original Depth: Material:	OTTAWA CITY 5025142 unknown UTM 28-MAY-54 77 ft 6 ft CLEAR Water Supply N Bedrock FRESH, MINERIAL 8 ft CLAY 77 ft LIMESTONE
WWIS Well ID: Concession: County: Easting Nad8 Zone: Primary Wate Sec. Water U	33: er Use:	1 of 1 1503892 01 OTTAWA-CARLETON 438715.6 18 Domestic	WSW/232.2	60.0 Lot: Concession Name: Municipality: Northing Nad83: Utm Reliability: Construction Date: Well Depth:	lot 25 con 1 ON 025 OF OTTAWA CITY (NEPEAN) 5024847 unknown UTM 21-SEP-48 70 ft

	Мар Ке	y Number of Records	Direction/ Distance (m)	Elevation (m)	Site
Pump Rate: Flow Rate: Specific Capa	city:	Oakla Taal		Static Water Level: Clear/Cloudy: Final Well Status:	13 ft Water Supply
Construction Method:		Cable Tool		Flowing (y/n):	N
Elevation (m):	•	59.8		Elevation Reliability:	
Depth to Bedr	ock:	13		Overburden/Bedroc k:	Bedrock
Water Type:		FRESH		Casing Material:	FRESH, MINERIAL
Details Thickness: Material Col	our:	13 ft		Original Depth: Material:	13 ft CLAY
+ Thickness: Material Col	our:	57 ft		Original Depth: Material:	70 ft LIMESTONE
wwis	<u>33</u>	1 of 1	SSE/247.4	68.4	ON
Well ID:		1507961		Lot:	
Concession:		1007001		Concession Name:	
County: Easting Nad8: Zone:	3:	OTTAWA-CARLETON 439030.6 18		Municipality: Northing Nad83: Utm Reliability:	OTTAWA CITY 5024682 margin of error : 30 m - 100 m
Primary Water Sec. Water Us		Domestic		Construction Date: Well Depth:	07-DEC-50 65 ft
Pump Rate: Flow Rate: Specific Capa	city:	5 GPM		Static Water Level: Clear/Cloudy: Final Well Status:	12 ft CLEAR Water Supply
Construction Method:	ony.	Cable Tool		Flowing (y/n):	N
Elevation (m):		67.72		Elevation Reliability:	Dadradi
Depth to Bedr	OCK:	2		Overburden/Bedroc k:	
Water Type:		FRESH		Casing Material:	FRESH, MINERIAL
Details Thickness: Material Col +	our:	2 ft		Original Depth: Material:	2 ft TOPSOIL, MEDIUM SAND
Thickness: Material Col +	our:	2 ft		Original Depth: Material:	4 ft SHALE
+ Thickness: Material Col	our:	61 ft		Original Depth: Material:	65 ft LIMESTONE

Unplottable Summary

Total: 25 Unplottable sites

DB	Company Name/Site Name	Address	City	Postal
CA	National Capital Commission	Ottawa River Parkway Detour Lane	Ottawa ON	
CA	NON-PROFIT HOUSING CORPORATION	RICHMOND RD.NON-PROFIT HOUSING	OTTAWA CITY ON	
CA	Bourke Family Development Inc.	Byron Ave Reginstered Plan No. 204	Ottawa ON	
CA	OTTAWA CITY	BYRON AVENUE	OTTAWA CITY ON	
CA	CITY	BYRON AVE.	OTTAWA ON	
CA		Lot 25 & 26, Concession 1	Ottawa ON	
CA		Lot 25 & 26, Concession 1	Ottawa ON	
CA	NON PROFIT HOUSING CORPORATION	PRIVATE (ON SITE) RICHMOND ST.	OTTAWA CITY ON	
CA	City of Ottawa	Richmond Road	Ottawa ON	
CA	City of Ottawa	Richmond Road	Ottawa ON	
CA	City of Ottawa	Richmond Road	Ottawa ON	
CA		Richmond Road	Ottawa ON	
CA	OTTAWA CITY	RICHMOND ROAD	OTTAWA CITY ON	
CA	OTTAWA CITY	RICHMOND ROAD	OTTAWA CITY ON	
GEN	KEN GORDON EXCAVATING LTD.	LOT 25, CONC. 1	NEPEAN ON	K0A 2N0
GEN	NATIONAL CAPITAL COMMISSION	LOT 25,26,27	OTTAWA ON	K1P 1C7
SPL	National Capital Commission	Ottawa River Pkwy at the Parkdale Off Ramp West Bound	Ottawa ON	

SPL	SHELL CANADA PRODUCTS LTD.	SILVER SPRINGS FARM RICHMOND ROAD AT BASELINE BULK PLANT (N.O.S.)	NEPEAN CITY ON
SPL	TEXACO	RICHMOND RD. SERVICE STATION	OTTAWA CITY ON
SPL	BUS	OTTAWA RIVER PKWY & LINCOLN FIELDS MOTOR VEHICLE (OPERATING FLUID)	OTTAWA CITY ON
wwis		lot 25	ON
wwis		lot 25	ON
wwis		lot 24	ON
wwis		lot 25	ON
WWIS			ON

Unplottable Report

Database: CA Site: National Capital Commission

Ottawa River Parkway Detour Lane Ottawa ON

 Certificate #:
 0973-5M4KXY

 Application Year:
 2003

 Issue Date:
 4/30/2003

Approval Type: Municipal and Private Sewage Works

Status: Approved

Application Type: Client Name: Client Address: Client City: Client Postal Code

Client Postal Code: Project Description: Contaminants: Emission Control:

Database: CA Site: NON-PROFIT HOUSING CORPORATION

RICHMOND RD.NON-PROFIT HOUSING OTTAWA CITY ON

Certificate #: 7-0925-87-Application Year: 87

Issue Date:7/7/1987Approval Type:Municipal waterStatus:Approved

Application Type: Client Name: Client Address: Client City: Client Postal Code

Client Postal Code: Project Description: Contaminants: Emission Control:

Database: CA Site: Bourke Family Development Inc.

Byron Ave Reginstered Plan No. 204 Ottawa ON

Certificate #: 3911-7BKMY9

Application Year:2008Issue Date:2/7/2008

Approval Type: Municipal and Private Sewage Works

Status: Approved

Application Type: Client Name: Client Address: Client City:

Client Postal Code:

Project Description: Contaminants: Emission Control:

Database: CA Site: OTTAWA CITY

Approved

Approved

BYRON AVENUE OTTAWA CITY ON

 Certificate #:
 3-1320-88

 Application Year:
 88

 Issue Date:
 8/5/1988

Approval Type: Municipal sewage

Status:

Application Type: Client Name: Client Address: Client City:

Client Postal Code: Project Description: Contaminants: Emission Control:

Database: CA Site: CITY

BYRON AVE. OTTAWA ON

Certificate #: 3-0302-85-006

Application Year: 85
Issue Date: 4/22/85

Approval Type: Municipal sewage

Status:

Application Type: Client Name: Client Address: Client City:

Client Postal Code: Project Description: Contaminants: Emission Control:

Database: CA Site:

Lot 25 & 26, Concession 1 Ottawa ON

Certificate #: 6524-4QHTM6

Application Year: 00
Issue Date: 10/30/00

Approval Type: Municipal & Private sewage

Status: Approved

Application Type:New Certificate of ApprovalClient Name:1270449 Ontario Inc.Client Address:1187 Bank Street

Client City: Ottawa
Client Postal Code: K1S 3X7

Project Description: storm sewers construction on Saundres Ave; sanitary sewers construction on Pooler Ave, Orvigale

Order No: 20160526100

Road, Porter St.

Contaminants:

Emission Control:

Database: CA Site:

Lot 25 & 26, Concession 1 Ottawa ON

Certificate #: 3510-4QHTRG

Application Year: 00
Issue Date: 10/30/00

Approval Type: Municipal & Private water

Status: Approved

Application Type: New Certificate of Approval 1270449 Ontario Inc.
Client Address: 1187 Bank Street

Client City: Ottawa
Client Postal Code: K1S 3X7

Project Description: Contaminants: Emission Control: watermain construction on pooler ave, orvigale road, porter st.

Database: CA Site: NON PROFIT HOUSING CORPORATION

PRIVATE (ON SITE) RICHMOND ST. OTTAWA CITY ON

 Certificate #:
 3-1118-87

 Application Year:
 87

 Issue Date:
 7/7/1987

Approval Type: Municipal sewage

Status: Approved

Application Type: Client Name: Client Address: Client City:

Client Postal Code: Project Description: Contaminants: Emission Control:

Database:

Site: City of Ottawa

Richmond Road Ottawa ON

Certificate #: 7893-5NLQJH

Application Year:2003Issue Date:6/18/2003

CA

Approval Type: Municipal and Private Sewage Works

Status: Approved

Application Type: Client Name: Client Address: Client City:

Client Postal Code: Project Description: Contaminants: Emission Control: Database: CA City of Ottawa Site:

Richmond Road Ottawa ON

Certificate #: 6859-5X8K46 Application Year: 2004 3/23/2004 Issue Date:

Municipal and Private Sewage Works Approval Type:

Status: Approved

Application Type: Client Name: Client Address: Client City:

Client Postal Code: Project Description: Contaminants: **Emission Control:**

CA Database: Site: City of Ottawa

Richmond Road Ottawa ON

1424-6CXJGA Certificate #: 2005 Application Year: 6/3/2005 Issue Date:

Municipal and Private Sewage Works Approval Type: Approved

Status:

Application Type: Client Name: Client Address: Client City:

Client Postal Code: Project Description: Contaminants: **Emission Control:**

Database: CA Site:

Richmond Road Ottawa ON

Certificate #: 7965-5ERRRZ

Application Year: 02 Issue Date: 10/11/02

Approval Type: Municipal & Private sewage

Approved Status:

Application Type: New Certificate of Approval

Client Name: City of Ottawa

Client Address: 110 Laurier Avenue West

Client City: Ottawa K1P 1J1 Client Postal Code:

Project Description: This application is for the construction of storm and sanitary sewers and appurtenances on

Richmond Road

Contaminants: **Emission Control:**

CA **OTTAWA CITY** Database: Site:

RICHMOND ROAD OTTAWA CITY ON

Certificate #: 3-1088-90-Application Year: 90 6/26/1990 Issue Date: Municipal sewage

Approval Type: Status: Approved

Application Type: Client Name: Client Address: Client City:

Client Postal Code: Project Description: Contaminants: **Emission Control:**

CA Database: Site: **OTTAWA CITY**

Approved

RICHMOND ROAD OTTAWA CITY ON

Certificate #: 3-0159-96-Application Year: 96 4/1/1996 Issue Date:

Municipal sewage Approval Type:

Status:

Application Type: Client Name: Client Address: Client City:

Client Postal Code: Project Description: Contaminants: **Emission Control:**

> KEN GORDON EXCAVATING LTD. Site:

> > LOT 25, CONC. 1 NEPEAN ON KOA 2NO

Generator #: ON0951200 Approval Yrs: 92,93,97,98 SIC Code: 4215

SIC Description: EQUIP. RENTAL W. OP.

--- Details ---

Database:

Waste Code:

GEN

Waste Description: WASTE OILS & LUBRICANTS

Waste Code: 213

Waste Description: PETROLEUM DISTILLATES

GEN Database: Site: NATIONAL CAPITAL COMMISSION

LOT 25,26,27 OTTAWA ON K1P 1C7

ON9920165 Generator #: 2010 Approval Yrs:

SIC Code: 712190

SIC Description: Other Heritage Institutions

--- Details ---

Waste Code: 221

Waste Description: LIGHT FUELS

Database: SPL Site: National Capital Commission

Ottawa River Pkwy at the Parkdale Off Ramp West Bound Ottawa ON

Ref NO: 3376-7TLV2S

Contaminant Code:

Contaminant Name: OIL (PETROLEUM BASED, NOT SPECIFIED)

Contaminant Quantity: 4 L

Incident Cause: Other Transport Accident

Incident Dt:

Incident Reason: Spill

Incident Summary: MVA: 4 L Oil to Rd and CB

MOE Reported Dt: 7/3/2009
Environmental Impact: Not Anticipated

Nature of Impact: Surface Water Pollution

Receiving Medium:

SAC Action Class: Land Spills
Sector Source Type: Motor Vehicle
Site Municipality: Ottawa

Database: SPL Site: SHELL CANADA PRODUCTS LTD.

SILVER SPRINGS FARM RICHMOND ROAD AT BASELINE BULK PLANT

(N.O.S.) NEPEAN CITY ON

Ref NO: 1486

Contaminant Code: Contaminant Name: Contaminant Quantity:

Incident Cause: ABOVE-GROUND TANK LEAK

Incident Dt: 3/21/1988

Incident Reason: EQUIPMENT FAILURE

Incident Summary: SHELL OIL-45 L FUEL OIL TO GROUND--TANK LEAK AT SILVER SPRINGS

MOE Reported Dt: 3/21/1988

Environmental Impact: NOT ANTICIPATED

Nature of Impact:

Receiving Medium: LAND

SAC Action Class: Sector Source Type:

Site Municipality: 20104

Database: SPL Site: TEXACO

RICHMOND RD. SERVICE STATION OTTAWA CITY ON

Order No: 20160526100

Ref NO: 14431

Contaminant Code: Contaminant Name: Contaminant Quantity:

Incident Cause: OTHER CAUSE (N.O.S.)

Incident Dt: 2/2/1989

ERROR Incident Reason:

Incident Summary:

MOE Reported Dt: 2/2/1989

Environmental Impact: NOT ANTICIPATED

Nature of Impact:

Receiving Medium: LAND

SAC Action Class: Sector Source Type:

Site Municipality: 20101

SPL Database: Site: **BUS**

OTTAWA RIVER PKWY & LINCOLN FIELDS MOTOR VEHICLE (OPERATING

FLUID) OTTAWA CITY ON

58039 Ref NO:

Contaminant Code: Contaminant Name: **Contaminant Quantity:**

Incident Cause: OTHER TRANSPORTATION ACCIDENT

Incident Dt: 10/1/1991 Incident Reason: **ERROR**

OC TRANSPO BUS - 20-30 L DIESEL FUEL TO GRND WHEN 2 BUSES COLLIDED. Incident Summary:

MOE Reported Dt: 10/1/1991 **Environmental Impact: POSSIBLE** Soil Contamination Nature of Impact:

LAND Receiving Medium:

SAC Action Class: Sector Source Type:

Site Municipality: 20101

WWIS Database: Site:

lot 25 ON

Well ID: 1525383 Lot: 025

Concession: Concession Name: RF **NEPEAN TOWNSHIP**

OTTAWA-CARLETON Municipality: County: Easting Nad83: Northing Nad83:

Utm Reliability: unknown UTM Zone: 18 Primary Water Use: Domestic Construction Date: 11-MAR-91

Sec. Water Use:

Well Depth: 175 ft 20 ft

Pump Rate: 6 GPM Static Water Level: Clear/Cloudy: **CLEAR** Flow Rate: Water Supply Specific Capacity: Final Well Status:

Air Precussion Construction Flowing (y/n): Method:

Elevation (m):

Overburden/Bedroc Depth to Bedrock: 52 **Bedrock**

FRESH, MINERIAL Water Type: Not stated Casing Material:

--- Details ---

37

Thickness: 8 ft Original Depth: 8 ft

Material Colour: **BROWN** Material: SAND, DRY

Thickness: 35 ft Original Depth: 43 ft

Material Colour: **GREY** Material: CLAY, STICKY

Elevation Reliability:

Thickness: 9 ft Original Depth:

Material Colour: **GREY** Material: SAND, WATER-BEARING

52 ft

Thickness: 68 ft Original Depth: 120 ft Material Colour: **GREY** Material: LIMESTONE

55 ft Original Depth: 175 ft Thickness:

SANDSTONE Material Colour: **GREY** Material:

WWIS Database: Site:

lot 25 ON

Well ID: 025 1528551 Lot:

Concession: Concession Name: OTTAWA-CARLETON Municipality: **NEPEAN TOWNSHIP** County:

Easting Nad83: Northing Nad83:

unknown UTM Utm Reliability: Zone: 18 **Domestic** 20-JUN-95 Primary Water Use: Construction Date: 83 ft Well Depth:

Sec. Water Use:

Static Water Level: **15 GPM** Pump Rate: 48 ft **CLOUDY** Flow Rate: Clear/Cloudy:

Specific Capacity:

Water Supply Final Well Status: Construction Air Precussion Flowing (y/n):

Method: Elevation (m):

Elevation Reliability:

Depth to Bedrock: 71 Overburden/Bedroc **Bedrock**

k:

Not stated Casing Material: FRESH, MINERIAL Water Type:

--- Details ---

71 ft Original Depth: 71 ft Thickness:

Material Colour: **GREY** Material: CLAY, TOPSOIL

Thickness: 12 ft Original Depth: 83 ft

Material Colour: GREY Material: LIMESTONE, FRACTURED

Database: **WWIS** Site:

lot 24 ON

Well ID: 1534384 024 I of:

Concession: **Concession Name:**

OTTAWA-CARLETON **NEPEAN TOWNSHIP** County: Municipality:

Northing Nad83: Easting Nad83:

unknown UTM Zone: 18 Utm Reliability: Not Used 22-NOV-03 Primary Water Use: Construction Date:

Sec. Water Use: Well Depth: Pump Rate: Static Water Level:

Flow Rate: Clear/Cloudy: Specific Capacity: Final Well Status:

Abandoned-Other

Construction Other Method Flowing (y/n): Method:

Elevation (m): Elevation Reliability:

Depth to Bedrock: Overburden/Bedroc No formation data

k:

Water Type: Casing Material:

WWIS Database: Site:

lot 25 ON

Well ID: 1523747

Concession:

OTTAWA-CARLETON County:

Air Precussion

Easting Nad83:

18 Zone: Industrial Primary Water Use:

Sec. Water Use:

14 GPM Pump Rate:

Flow Rate:

Specific Capacity:

Construction

Method:

Elevation (m):

Depth to Bedrock: 32

Water Type: **FRESH**

--- Details ---

Thickness: 32 ft Material Colour: **GREY**

Thickness: 218 ft

Material Colour: **GREY** Lot:

Concession Name:

OTTAWA CITY Municipality:

Northing Nad83:

unknown UTM Utm Reliability: 12-JUN-89

Construction Date: Well Depth: 250 ft Static Water Level: 19 ft

CLOUDY Clear/Cloudy: Final Well Status: Water Supply

Flowing (y/n): Ν

Elevation Reliability:

Overburden/Bedroc **Bedrock**

k:

Lot:

Casing Material: FRESH, MINERIAL

025

Original Depth: 32 ft Material: CLAY

Original Depth: 250 ft

Material: LIMESTONE, SHALY

WWIS Database: Site:

ON

Well ID: 7106417

Concession:

OTTAWA-CARLETON County:

436864 Easting Nad83:

Zone: 18

Primary Water Use: Sec. Water Use:

Pump Rate:

Flow Rate:

Specific Capacity:

Construction

Water Type:

Method:

Elevation (m): 68.7

Depth to Bedrock:

Concession Name:

OTTAWA CITY Municipality: Northing Nad83: 5021698

margin of error: 10 - 30 m Utm Reliability:

15-APR-08 Construction Date:

Well Depth:

Static Water Level:

Clear/Cloudy:

Final Well Status: Abandoned-Other

Flowing (y/n):

Elevation Reliability: Overburden/Bedroc

k:

Casing Material:

39

Appendix: Database Descriptions

Ecolog Environmental Risk Information Services Ltd (ERIS) can search the following databases. The extent of historical information varies with each database and current information is determined by what is publicly available to ERIS at the time of update. **Note:** Databases denoted with " * " indicates that the database will no longer be updated. See the individual database description for more information.

Abandoned Aggregate Inventory:

Provincial

AAGR

The MAAP Program maintains a database of all abandoned pits and quarries. Please note that the database is only referenced by lot and concession and city/town location. The database provides information regarding the location, type, size, land use, status and general comments.*

Government Publication Date: Sept 2002*

Aggregate Inventory:

Provincial

AGR

The Ontario Ministry of Natural Resources maintains a database of all active pits and quarries. The database provides information regarding the registered owner/operator, location name, operation type, approval type, and maximum annual tonnage.

Government Publication Date: Up to Mar 2015

Abandoned Mine Information System:

Provincial AMIS

The Abandoned Mines Information System contains data on known abandoned and inactive mines located on both Crown and privately held lands. The information was provided by the Ministry of Northern Development and Mines (MNDM), with the following disclaimer: "the database provided has been compiled from various sources, and the Ministry of Northern Development and Mines makes no representation and takes no responsibility that such information is accurate, current or complete". Reported information includes official mine name, status, background information, mine start/end date, primary commodity, mine features, hazards and remediation.

Government Publication Date: 1800-Oct 2014

Anderson's Waste Disposal Sites:

Private

ANDR

The information provided in this database was collected by examining various historical documents which aimed to characterize the likely position of former waste disposal sites from 1860 to present. The research initiative behind the creation of this database was to identify those sites that are missing from the Ontario MOE Waste Disposal Site Inventory, as well as to provide revisions and corrections to the positions and descriptions of sites currently listed in the MOE inventory. In addition to historic waste disposal facilities, the database also identifies certain auto wreckers and scrap yards that have been extrapolated from documentary sources. Please note that the data is not warranted to be complete, exhaustive or authoritative. The information was collected for research purposes only.

Government Publication Date: 1860s-Present

Automobile Wrecking & Supplies:

Private

AUWR

This database provides an inventory of known locations that are involved in the scrap metal, automobile wrecking/recycling, and automobile parts & supplies industry. Information is provided on the company name, location and business type.

Government Publication Date: 2001-Jul 2014

Borehole: Provincial **BORE**

A borehole is the generalized term for any narrow shaft drilled in the ground, either vertically or horizontally. The information here includes geotechnical investigations or environmental site assessments, mineral exploration, or as a pilot hole for installing piers or underground utilities. Information is from many sources such as the Ministry of Transportation (MTO) boreholes from engineering reports and projects from the 1950 to 1990's in Southern Ontario. Boreholes from the Ontario Geological Survey (OGS) including The Urban Geology Analysis Information System (UGAIS) and the York Peel Durham Toronto (YPDT) database of the Conservation Authority Moraine Coalition. This database will include fields such as location, stratigraphy, depth, elevation, year drilled, etc. For all water well data or oil and gas well data for Ontario please refer to WWIS and OOGW.

Government Publication Date: 1875-Jul 2014

Certificates of Approval:

Provincial

CA

This database contains the following types of approvals: Air & Noise, Industrial Sewage, Municipal & Private Sewage, Waste Management Systems and Renewable Energy Approvals. The MOE in Ontario states that any facility that releases emissions to the atmosphere, discharges contaminants to ground or surface water, provides potable water supplies, or stores, transports or disposes of waste, must have a Certificate of Approval before it can operate lawfully. Fields include approval number, business name, address, approval date, approval type and status. This database will no longer be updated, as CofA's have been replaced by either Environmental Activity and Sector Registry (EASR) or Environmental Compliance Approval (ECA). Please refer to those individual databases for any information after Oct.31, 2011. Government Publication Date: 1985-Oct 30, 2011*

Commercial Fuel Oil Tanks:

Provincial

CFOT

Since May 2002, Ontario developed a new act where it became mandatory for fuel oil tanks to be registered with Technical Standards & Safety Authority (TSSA). This data would include all commercial underground fuel oil tanks in Ontario with fields such as location, registration number, tank material, age of tank and tank size.

Government Publication Date: 1948-Dec 2015

Private CHEM Chemical Register:

This database includes information from both a one time study conducted in 1992 and private source and is a listing of facilities that manufacture or distribute chemicals. The production of these chemical substances may involve one or more chemical reactions and/or chemical separation processes (i.e. fractionation, solvent extraction, crystallization, etc.).

Government Publication Date: 1992, 1999-Jul 2014

Inventory of Coal Gasification Plants and Coal Tar Sites:

Provincial

COAL

This inventory includes both the "Inventory of Coal Gasification Plant Waste Sites in Ontario-April 1987" and the Inventory of Industrial Sites Producing or Using Coal Tar and Related Tars in Ontario-November 1988) collected by the MOE. It identifies industrial sites that produced and continue to produce or use coal tar and other related tars. Detailed information is available and includes: facility type, size, land use, information on adjoining properties, soil condition, site operators/occupants, site description, potential environmental impacts and historic maps available. This was a one-time inventory.*

Government Publication Date: Apr 1987 and Nov 1988*

Compliance and Convictions:

Provincial

CONV

This database summarizes the fines and convictions handed down by the Ontario courts beginning in 1989. Companies and individuals named here have been found guilty of environmental offenses in Ontario courts of law.

Government Publication Date: 1989-Feb 2014

Certificates of Property Use:

Provincial

CPU

This is a subset taken from Ontario's Environmental Registry (EBR) database. It will include all CPU's on the registry such as (EPA s. 168.6) - Certificate of Property Use.

Government Publication Date: 1994-Jan 2016

Drill Hole Database: Provincial DRL

The Ontario Drill Hole Database contains information on more than 113,000 percussion, overburden, sonic and diamond drill holes from assessment files on record with the department of Mines and Minerals. Please note that limited data is available for southern Ontario, as it was the last area to be completed. The database was created when surveys submitted to the Ministry were converted in the Assessment File Research Image Database (AFRI) project. However, the degree of accuracy (coordinates) as to the exact location of drill holes is dependent upon the source document submitted to the MNDM. Levels of accuracy used to locate holes are: centering on the mining claim; a sketch of the mining claim; a 1:50,000 map; a detailed company map; or from submitted a "Report of Work".

Government Publication Date: 1886-Jun 2014

Environmental Activity and Sector Registry:

Provincial EASR

On October 31, 2011, a smarter, faster environmental approvals system came into effect in Ontario. The EASR allows businesses to register certain activities with the ministry, rather than apply for an approval. The registry is available for common systems and processes, to which preset rules of operation can be applied. The EASR is currently available for: heating systems, standby power systems and automotive refinishing. Businesses whose activities aren't subject to the EASR may apply for an ECA (Environmental Compliance Approval), Please see our ECA database.

Government Publication Date: Oct 31 2011-Oct 2015

Environmental Registry:

Provincial EBR

The Environmental Registry lists proposals, decisions and exceptions regarding policies, Acts, instruments, or regulations that could significantly affect the environment. Through the Registry, thirteen provincial ministries notify the public of upcoming proposals and invite their comments. For example, if a local business is requesting a permit, license, or certificate of approval to release substances into the air or water; these are notified on the registry. Data includes: Approval for discharge into the natural environment other than water (i.e. Air) - EPA s. 9, Approval for sewage works - OWRA s. 53(1), and EPA s. 27 - Approval for a waste disposal site. For information regarding Permit to Take Water (PTTW), Certificate of Property Use (CPU) and (ORD) Orders please refer to those individual databases.

Government Publication Date: 1994-Jan 2016

Environmental Compliance Approval:

Provincial

ECA

On October 31, 2011, a smarter, faster environmental approvals system came into effect in Ontario. In the past, a business had to apply for multiple approvals (known as certificates of approval) for individual processes and pieces of equipment. Today, a business either registers itself, or applies for a single approval, depending on the types of activities it conducts. Businesses whose activities aren't subject to the EASR may apply for an ECA. A single ECA addresses all of a business's emissions, discharges and wastes. Separate approvals for air, noise and waste are no longer required. This database will also include Renewable Energy Approvals. For certificates of approval prior to Nov 1st, 2011, please refer to the CA database. For all Waste Disposal Sites please refer to the WDS database.

Government Publication Date: Oct 31, 2011-Jun 2015

Environmental Effects Monitoring:

Federal

EEM

The Environmental Effects Monitoring program assesses the effects of effluent from industrial or other sources on fish, fish habitat and human usage of fisheries resources. Since 1992, pulp and paper mills have been required to conduct EEM studies under the Pulp and Paper Effluent Regulations. This database provides information on the mill name, geographical location and sub-lethal toxicity data.

Government Publication Date: 1992-2007*

ERIS Historical Searches:

Private

EHS

ERIS has compiled a database of all environmental risk reports completed since March 1999. Available fields for this database include: site location, date of report, type of report, and search radius. As per all other databases, the ERIS database can be referenced on both the map and "Statistical Profile" page.

Government Publication Date: 1999-Aug 2014

Environmental Issues Inventory System:

The Environmental Issues Inventory System was developed through the implementation of the Environmental Issues and Remediation Plan. This plan was established to determine the location and severity of contaminated sites on inhabited First Nation reserves, and where necessary, to remediate those that posed a risk to health and safety; and to prevent future environmental problems. The EIIS provides information on the reserve under investigation, inventory number, name of site, environmental issue, site action (Remediation, Site Assessment), and date investigation completed. Government Publication Date: 1992-2001*

Federal

Provincial

Provincial

Federal

EMHE

FCS

Order No: 20160526100

Emergency Management Historical Event:

The Emergency Management Historical Event data class will store the locations of historical occurrences of emergency events. Events captured will include those assigned to the Ministry of Natural Resources by Order-In-Council (OIC) under the Emergency Management and Civil Protection Act as well as events where MNR provided requested emergency response assistance. Many of these events will have involved community evacuations, significant structural loss, and/or involvement of MNR emergency response staff. These events fall into one of ten (10) type categories: Dam Failure; Drought / Low Water; Erosion; Flood; Forest Fire; Soil and Bedrock Instability; Petroleum Resource Center Event, EMO Requested Assistance, Continuity of Operations Event, Other Requested Assistance.

Government Publication Date: May 31, 2014

List of TSSA Expired Facilities:

This is a list of all expired facilities that fall under the TSSA (TSSA Act & Safety Regulations), including the six regulations that exist under the Fuels Safety Division. It will include facilities such as private fuel outlets, bulk plants, fuel oil tanks, gasoline stations, marinas, propane filling stations, liquid fuel tanks, piping systems, etc. These tanks have been removed and automatically fall under the expired facilities inventory held by TSSA.

Government Publication Date: Current to Nov 2015

Federal Convictions: Federal **FCON**

Environment Canada maintains a database referred to as the "Environmental Registry" that details prosecutions under the Canadian Environmental Protection Act (CEPA) and the Fisheries Act (FA). Information is provided on the company name, location, charge date, offence and penalty.

Government Publication Date: 1988-Jun 2007*

Waste Generators Summary:

The Federal Contaminated Sites Inventory includes information on known federal contaminated sites under the custodianship of departments, agencies and consolidated Crown corporations as well as those that are being or have been investigated to determine whether they have contamination arising from past use that could pose a risk to human health or the environment. The inventory also includes non-federal contaminated sites for which the Government of Canada has accepted some or all financial responsibility. It does not include sites where contamination has been caused by, and which are under the control of, enterprise Crown corporations, private individuals, firms or other levels of government.

Government Publication Date: June 2000-Oct 2015

Fisheries & Oceans Fuel Tanks:

Federal

Fisheries & Oceans Canada maintains an inventory of aboveground & underground fuel storage tanks located on Fisheries & Oceans property or controlled by DFO. Our inventory provides information on the site name, location, tank owner, tank operator, facility type, storage tank location, tank contents & capacity, and date of tank installation. Government Publication Date: 1964-Sept 2003

Fuel Storage Tank: Provincial **FST**

The Technical Standards & Safety Authority (TSSA), under the Technical Standards & Safety Act of 2000 maintains a database of registered private and retail fuel storage tanks in Ontario with fields such as location, tank status, license date, tank type, tank capacity, fuel type, installation year and facility type.

Government Publication Date: 2010-Nov 2015

Fuel Storage Tank - Historic:

Provincial

The Technical Standards & Safety Authority (TSSA), under the Technical Standards & Safety Act of 2000 maintains a database of registered private and retail fuel storage tanks in Ontario with fields such as location, tank status, license date, tank type, tank capacity, fuel type, installation year and facility type.

Government Publication Date: Pre-Jan 2010*

Ontario Regulation 347 Waste Generators Summary:

Provincial

GEN

Regulation 347 of the Ontario EPA defines a waste generation site as any site, equipment and/or operation involved in the production, collection, handling and/or storage of regulated wastes. A generator of regulated waste is required to register the waste generation site and each waste produced, collected, handled, or stored at the site. This database contains the registration number, company name and address of registered generators including the types of hazardous wastes generated. It includes data on waste generating facilities such as: drycleaners, waste treatment and disposal facilities, machine shops, electric power distribution etc. This information is a summary of all years from 1986 including the most currently available data. Some records may contain, within the company name, the phrase "See & Use..." followed by a series of letters and numbers. This occurs when one company is amalgamated with or taken over by another registered company. The number listed as "See & Use", refers to the new ownership and the other identification number refers to the original ownership. This phrase serves as a link between the 2 companies until operations have been fully transferred.

Government Publication Date: 1986-May 2015

Greehouse Gas Emissions from Large Facilities:

Federal

GHG

List of greenhouse gas emissions from large facilities made available by Environment Canada. Greenhouse gas emissions in kilotonnes of carbon dioxide equivalents (kt CO2 eg).

Government Publication Date: Dec 31, 2013

TSSA Historic Incidents:

Provincial

HINC

This database will cover all incidences recorded by TSSA with their older system, before they moved to their new management system. TSSA's Fuels Safety Program administers the Technical Standards & Safety Act 2000, providing fuel-related safety services associated with the safe transportation, storage, handling and use of fuels such as gasoline, diesel, propane, natural gas and hydrogen. Under this Act, TSSA regulates fuel suppliers, storage facilities, transport trucks, pipelines, contractors and equipment or appliances that use fuels. The TSSA works to protect the public, the environment and property from fuel-related hazards such as spills, fires and explosions. This database will include spills and leaks from pipelines, diesel, fuel oil, gasoline, natural gas, propane and hydrogen recorded by the TSSA. Government Publication Date: 2006-June 2009*

Indian & Northern Affairs Fuel Tanks:

Federal

IAFT

Order No: 20160526100

The Department of Indian & Northern Affairs Canada (INAC) maintains an inventory of aboveground & underground fuel storage tanks located on both federal and crown land. Our inventory provides information on the reserve name, location, facility type, site/facility name, tank type, material & ID number, tank contents & capacity, and date of tank installation. Government Publication Date: 1950-Aug 2003*

Provincial INC TSSA Incidents:

TSSA's Fuels Safety Program administers the Technical Standards & Safety Act 2000, providing fuel-related safety services associated with the safe transportation, storage, handling and use of fuels such as gasoline, diesel, propane, natural gas and hydrogen. Under this Act, TSSA regulates fuel suppliers, storage facilities, transport trucks, pipelines, contractors and equipment or appliances that use fuels. Includes incidents from fuel-related hazards such as spills, fires and explosions. This database will include spills and leaks from diesel, fuel oil, gasoline, natural gas, propane and hydrogen recorded by the TSSA.

Government Publication Date: June 2009 - Nov 2015

Landfill Inventory Management Ontario:

Provincial The Landfill Inventory Management Ontario (LIMO) database is updated every year, as the ministry compiles new and updated information. The inventory will include small and large landfills. Additionally, each year the ministry will request operators of the larger landfills complete a landfill data collection form that will be used to update LIMO and will include

the following information from the previous operating year. This will include additional information such as estimated amount of total waste received, landfill capacity, estimated total remaining landfill capacity, fill rates, engineering designs, reporting and monitoring details, size of location, service area, approved waste types, leachate of site treatment, contaminant attenuation zone and more. The small landfills will include information such as site owner, site location and certificate of approval # and status.

Government Publication Date: 2012

Canadian Mine Locations:

Private

MINE

This information is collected from the Canadian & American Mines Handbook. The Mines database is a national database that provides over 290 listings on mines (listed as public companies) dealing primarily with precious metals and hard rocks. Listed are mines that are currently in operation, closed, suspended, or are still being developed (advanced projects). Their locations are provided as geographic coordinates (x, y and/or longitude, latitude). As of 2002, data pertaining to Canadian smelters and refineries has been appended to this database.

Government Publication Date: 1998-2009*

Mineral Occurrences:

Provincial

MNR

In the early 70's, the Ministry of Northern Development and Mines created an inventory of approximately 19,000 mineral occurrences in Ontario, in regard to metallic and industrial minerals, as well as some information on building stones and aggregate deposits. Please note that the "Horizontal Positional Accuracy" is approximately +/- 200 m. Many reference elements for each record were derived from field sketches using pace or chain/tape measurements against claim posts or topographic features in the area. The primary limiting factor for the level of positional accuracy is the scale of the source material. The testing of horizontal accuracy of the source materials was accomplished by comparing the plan metric (X and Y) coordinates of that point with the coordinates of the same point as defined from a source of higher accuracy.

Government Publication Date: 1846-Apr 2013

National Analysis of Trends in Emergencies System (NATES):

Federal

NATE

In 1974 Environment Canada established the National Analysis of Trends in Emergencies System (NATES) database, for the voluntary reporting of significant spill incidents. The data was to be used to assist in directing the work of the emergencies program. NATES ran from 1974 to 1994. Extensive information is available within this database including company names, place where the spill occurred, date of spill, cause, reason and source of spill, damage incurred, and amount, concentration, and volume of materials released.

Government Publication Date: 1974-1994*

Non-Compliance Reports:

Provincial

NCPL

The Ministry of the Environment provides information about non-compliant discharges of contaminants to air and water that exceed legal allowable limits, from regulated industrial and municipal facilities. A reported non-compliance failure may be in regard to a Control Order, Certificate of Approval, Sectoral Regulation or specific regulation/act.

Government Publication Date: 1994-2013

National Defense & Canadian Forces Fuel Tanks:

Federal

The Department of National Defense and the Canadian Forces maintains an inventory of all aboveground & underground fuel storage tanks located on DND lands. Our inventory provides information on the base name, location, tank type & capacity, tank contents, tank class, date of tank installation, date tank last used, and status of tank as of May 2001. This database will no longer be updated due to the new National Security protocols which have prohibited any release of this database.

Government Publication Date: Up to May 2001*

National Defense & Canadian Forces Spills:

The Department of National Defense and the Canadian Forces maintains an inventory of spills to land and water. All spill sites have been classified under the "Transportation of Dangerous Goods Act - 1992". Our inventory provides information on the facility name, location, spill ID #, spill date, type of spill, as well as the quantity of substance spilled & recovered.

Government Publication Date: Mar 1999-Aug 2010

National Defence & Canadian Forces Waste Disposal Sites:

Federal

Federal

NDWD

The Department of National Defence and the Canadian Forces maintains an inventory of waste disposal sites located on DND lands. Where available, our inventory provides information on the base name, location, type of waste received, area of site, depth of site, year site opened/closed and status.

Government Publication Date: 2001-Apr 2007*

National Energy Board Wells:

Federal

NEBW

The NEBW database contains information on onshore & offshore oil and gas wells that are outside provincial jurisdiction(s) and are thereby regulated by the National Energy Board. Data is provided regarding the operator, well name, well ID No./UWI, status, classification, well depth, spud and release date.

Government Publication Date: 1920-Feb 2003*

National Environmental Emergencies System (NEES):

Federal

NEES

In 2000, the Emergencies program implemented NEES, a reporting system for spills of hazardous substances. For the most part, this system only captured data from the Atlantic Provinces, some from Quebec and Ontario and a portion from British Columbia. Data for Alberta, Saskatchewan, Manitoba and the Territories was not captured. However, NEES is also a repository for previous Environment Canada spill datasets. NEES is composed of the historic datasets ' or Trends ' which dates from approximately 1974 to present. NEES Trends is a compilation of historic databases, which were merged and includes data from NATES (National Analysis of Trends in Emergencies System), ARTS (Atlantic Regional Trends System), and NEES. In 2001, the Emergencies Program determined that variations in reporting regimes and requirements between federal and provincial agencies made national spill reporting and trend analysis difficult to achieve. As a consequence, the department has focused efforts on capturing data on spills of substances which fall under its legislative authority only (CEPA and FA). As such, the NEES database will be decommissioned in December 2004.

National PCB Inventory:

Federal

NPCB

Environment Canada's National PCB inventory includes information on in-use PCB containing equipment in Canada including federal, provincial and private facilities. Federal out-of-service PCB containing equipment and PCB waste owned by the federal government or by federally regulated industries such as airlines, railway companies, broadcasting companies, telephone and telecommunications companies, pipeline companies, etc. are also listed. Although it is not Environment Canada's mandate to collect data on non-federal PCB waste, the National PCB inventory includes some information on provincial and private PCB waste and storage sites. Some addresses provided may be Head Office addresses and are not necessarily the location of where the waste is being used or stored.

Government Publication Date: 1988-2008*

National Pollutant Release Inventory:

Federal

NPRI

Environment Canada has defined the National Pollutant Release Inventory ("NPRI") as a federal government initiative designed to collect comprehensive national data regarding releases to air, water, or land, and waste transfers for recycling for more than 300 listed substances.

Government Publication Date: 1993-2013

Oil and Gas Wells:

Private

OGW

The Nickle's Energy Group (publisher of the Daily Oil Bulletin) collects information on drilling activity including operator and well statistics. The well information database includes name, location, class, status and depth. The main Nickle's database is updated on a daily basis, however, this database is updated on a monthly basis. More information is available at www.nickles.com.

Government Publication Date: 1988-2015

Ontario Oil and Gas Wells:

Provincial

OGW

In 1998, the MNR handed over to the Ontario Oil, Gas and Salt Resources Corporation, the responsibility of maintaining a database of oil and gas wells drilled in Ontario. The OGSR Library has over 20,000+ wells in their database. Information available for all wells in the ERIS database include well owner/operator, location, permit issue date, and well cap date, license No., status, depth and the primary target (rock unit) of the well being drilled. All geology/stratigraphy table information, plus all water table information is also provide for each well record.

Government Publication Date: 1800-Aug 2015

Inventory of PCB Storage Sites:

Provincial

OPCB

The Ontario Ministry of Environment, Waste Management Branch, maintains an inventory of PCB storage sites within the province. Ontario Regulation 11/82 (Waste Management - PCB) and Regulation 347 (Generator Waste Management) under the Ontario EPA requires the registration of inactive PCB storage equipment and/or disposal sites of PCB waste with the Ontario Ministry of Environment. This database contains information on: 1) waste quantities; 2) major and minor sites storing liquid or solid waste; and 3) a waste storage inventory.

Government Publication Date: 1987-Oct 2004; 2012-Dec 2013

<u>Orders:</u> Provincial ORD

This is a subset taken from Ontario's Environmental Registry (EBR) database. It will include all Orders on the registry such as (EPA s. 17) - Order for remedial work, (EPA s. 18) - Order for preventative measures, (EPA s. 43) - Order for removal of waste and restoration of site, (EPA s. 44) - Order for conformity with Act for waste disposal sites, (EPA s. 136) - Order for performance of environmental measures.

Government Publication Date: 1994-Jan 2016

Canadian Pulp and Paper:

Private

PAP

This information is part of the Pulp and Paper Canada Directory. The Directory provides a comprehensive listing of the locations of pulp and paper mills and the products that they produce.

Government Publication Date: 1999, 2002, 2004, 2005, 2009

Parks Canada Fuel Storage Tanks:

Federal PCFT

Canadian Heritage maintains an inventory of known fuel storage tanks operated by Parks Canada, in both National Parks and at National Historic Sites. The database details information on site name, location, tank install/removal date, capacity, fuel type, facility type, tank design and owner/operator.

Government Publication Date: 1920-Jan 2005*

Pesticide Register:

Provincial

PES

The Ontario Ministry of Environment maintains a database of all manufacturers and vendors of registered pesticides.

Government Publication Date: 1988-Jun 2013

TSSA Pipeline Incidents:

Provincial

PINC

TSSA's Fuels Safety Program administers the Technical Standards & Safety Act 2000, providing fuel-related safety services associated with the safe transportation, storage, handling and use of fuels such as gasoline, diesel, propane, natural gas and hydrogen. Under this Act, TSSA regulates fuel suppliers, storage facilities, transport trucks, pipelines, contractors and equipment or appliances that use fuels. This database will include spills, strike and leaks from recorded by the TSSA.

Government Publication Date: June 2009-2014

Private and Retail Fuel Storage Tanks:

Provincial

PRT

The Fuels Safety Branch of the Ontario Ministry of Consumer and Commercial Relations maintained a database of all registered private fuel storage tanks and licensed retail fuel outlets. This database includes an inventory of locations that have gasoline, oil, waste oil, natural gas and/or propane storage tanks on their property. The MCCR no longer collects this information. This information is now collected by the Technical Standards and Safety Authority (TSSA).

Government Publication Date: 1989-1996*

Permit to Take Water: Provincial PTTW

This is a subset taken from Ontario's Environmental Registry (EBR) database. It will include all PTTW's on the registry such as OWRA s. 34 - Permit to take water.

Government Publication Date: 1994-Jan 2016

Ontario Regulation 347 Waste Receivers Summary:

Provincial

RFC

Part V of the Ontario Environmental Protection Act ("EPA") regulates the disposal of regulated waste through an operating waste management system or a waste disposal site operated or used pursuant to the terms and conditions of a Certificate of Approval or a Provisional Certificate of Approval. Regulation 347 of the Ontario EPA defines a waste receiving site as any site or facility to which waste is transferred by a waste carrier. A receiver of regulated waste is required to register the waste receiving facility. This database represents registered receivers of regulated wastes, identified by registration number, company name and address, and includes receivers of waste such as: landfills, incinerators, transfer stations, PCB storage sites, sludge farms and water pollution control plants. This information is a summary of all years from 1986 including the most currently available data.

Government Publication Date: 1986-2013

Record of Site Condition:

Provincial

RSC

The Record of Site Condition (RSC) is part of the Ministry of the Environment's Brownfields Environmental Site Registry. Protection from environmental cleanup orders for property owners is contingent upon documentation known as a record of site condition (RSC) being filed in the Environmental Site Registry. In order to file an RSC, the property must have been properly assessed and shown to meet the soil, sediment and groundwater standards appropriate for the use (such as residential) proposed to take place on the property. The Record of Site Condition Regulation (O. Reg. 153/04) details requirements related to site assessment and clean up.

RSCs filed after July 1, 2011 will also be included as part of the new (O.Reg. 511/09).

Government Publication Date: 1997-Sept 2001, Oct 2004-Jan 2016

Retail Fuel Storage Tanks:

Private

RST

This database includes an inventory of retail fuel outlet locations (including marinas) that have on their property gasoline, oil, waste oil, natural gas and / or propane storage tanks.

Government Publication Date: 1999-Jul 2014

Scott's Manufacturing Directory:

Private

SCT

Scott's Directories is a data bank containing information on over 200,000 manufacturers across Canada. Even though Scott's listings are voluntary, it is the most comprehensive database of Canadian manufacturers available. Information concerning a company's address, plant size, and main products are included in this database.

Government Publication Date: 1992-Mar 2011*

Ontario Spills: Provincial SPL

This database identifies information such as location (approximate), type and quantity of contaminant, date of spill, environmental impact, cause, nature of impact, etc. Information from 1988-2002 was part of the ORIS (Occurrence Reporting Information System). The SAC (Spills Action Centre) handles all spills reported in Ontario. Regulations for spills in Ontario are part of the MOE's Environmental Protection Act, Part X.

Government Publication Date: 1988-Jun 2015

Wastewater Discharger Registration Database:

Provincial

SRDS

Information under this heading is combination of the following 2 programs. The Municipal/Industrial Strategy for Abatement (MISA) division of the Ontario Ministry of Environment maintained a database of all direct dischargers of toxic pollutants within nine sectors including: Electric Power Generation; Mining; Petroleum Refining; Organic Chemicals; Inorganic Chemicals; Pulp & Paper; Metal Casting; Iron & Steel; and Quarries. All sampling information is now collected and stored within the Sample Result Data Store (SRDS).

Government Publication Date: 1990-2013

Anderson's Storage Tanks:

Private

TANK

The information provided in this database was collected by examining various historical documents, which identified the location of former storage tanks, containing substances such as fuel, water, gas, oil, and other various types of miscellaneous products. Information is available in regard to business operating at tank site, tank location, permit year, permit & installation type, no. of tanks installed & configuration and tank capacity. Data contained within this database pertains only to the city of Toronto and is not warranted to be complete, exhaustive or authoritative. The information was collected for research purposes only.

Government Publication Date: 1915-1953*

Transport Canada Fuel Storage Tanks:

Federal

TCFT

List of fuel storage tanks currently or previously owned or operated by Transport Canada. This inventory also includes tanks on The Pickering Lands, which refers to 7,530 hectares (18,600 acres) of land in Pickering, Markham, and Uxbridge owned by the Government of Canada since 1972; properties on this land has been leased by the government since 1975, and falls under the Site Management Policy of Transport Canada, but is administered by Public Works and Government Services Canada. This inventory provides information on the site name, location, tank age, capacity and fuel type.

Government Publication Date: 1970-Mar 2007

TSSA Variances for Abandonment of Underground Storage Tanks:

Provincial

VAR

The TSSA, under the Liquid Fuels Handling Code and the Fuel Oil Code, all underground storage tanks must be removed within two years of disuse. If removal of a tank is not feasible, you may apply to seek a variance from this code requirement. This is a list of all variances granted for abandoned tanks.

Government Publication Date: Current to Nov 2015

Waste Disposal Sites - MOE CA Inventory:

Provincial

WDS

The Ontario Ministry of Environment, Waste Management Branch, maintains an inventory of known open (active or inactive) and closed disposal sites in the Province of Ontario. Active sites maintain a Certificate of Approval, are approved to receive and are receiving waste. Inactive sites maintain Certificate(s) of Approval but are not receiving waste. Closed sites are not receiving waste. The data contained within this database was compiled from the MOE's Certificate of Approval database. Locations of these sites may be cross-referenced to the Anderson database described under ERIS's Private Source Database section, by the CA number. All new Environmental Compliance Approvals handed out after Oct 31, 2011 for Waste Disposal Sites will still be found in this database.

Government Publication Date: 1970-Jun 2015

Waste Disposal Sites - MOE 1991 Historical Approval Inventory:

Provincial

WDSH

In June 1991, the Ontario Ministry of Environment, Waste Management Branch, published the "June 1991 Waste Disposal Site Inventory", of all known active and closed waste disposal sites as of October 30st, 1990. For each "active" site as of October 31st 1990, information is provided on site location, site/CA number, waste type, site status and site classification. For each "closed" site as of October 31st 1990, information is provided on site location, site/CA number, closure date and site classification. Locations of these sites may be cross-referenced to the Anderson database described under ERIS's Private Source Database section, by the CA number.

Government Publication Date: Up to Oct 1990*

Water Well Information System:

Provincial

WWIS

This database describes locations and characteristics of water wells found within Ontario in accordance with Regulation 903. It includes such information as coordinates, construction date, well depth, primary and secondary use, pump rate, static water level, well status, etc. Also included are detailed stratigraphy information, approximate depth to bedrock and the approximate depth to the water table.

Government Publication Date: 1955-Mar 2014

Order No: 20160526100

Definitions

<u>Database Descriptions:</u> This section provides a detailed explanation for each database including: source, information available, time coverage, and acronyms used. They are listed in alphabetic order.

<u>Detail Report</u>: This is the section of the report which provides the most detail for each individual record. Records are summarized by location, starting with the project property followed by records in closest proximity.

<u>Distance:</u> The distance value is the distance between plotted points, not necessarily the distance between the sites' boundaries". All values are an approximation.

<u>Direction:</u> The direction value is the compass direction of the site in respect to the project property and/or center point of the report.

<u>Elevation:</u> The elevation value is taken from the location at which the records for the site address have been plotted. All values are an approximation. Source: Google Elevation API.

Executive Summary: This portion of the report is divided into 3 sections:

'Report Summary'- Displays a chart indicating how many records fall on the project property and, within the report search radii.

'Site Report Summary'-Project Property'- This section lists all the records which fall on the project property. For more details, see the 'Detail Report' section.

'Site Report Summary-Surrounding Properties'- This section summarizes all records on adjacent properties, listing them in order of proximity from the project property. For more details, see the 'Detail Report' section.

<u>Map Key:</u> The map key number is assigned according to closest proximity from the project property. Map Key numbers always start at #1. The project property will always have a map key of '1' if records are available. If there is a number in brackets beside the main number, this will indicate the number of records on that specific property. If there is no number in brackets, there is only one record for that property.

The symbol and colour used indicates 'elevation': the red inverted triangle will dictate 'ERIS Sites with Lower Elevation', the yellow triangle will dictate 'ERIS Sites with Higher Elevation' and the orange square will dictate 'ERIS Sites with Same Elevation.'

<u>Unplottables:</u> These are records that could not be mapped due to various reasons, including limited geographic information. These records may or may not be in your study area, and were included as reference.



Head Office: 80 Valleybrook Dr, Toronto, ON M3B 2S9
Physical Address: 38 Lesmill Rd, Toronto, ON M3B 2T5
Phone: 416-510-5204 • Fax: 416-510-5133
info@erisinfo.com • www.erisinfo.com

City Directory Information Source	
Vernon's Ottawa & Area City Directory	

PROJECT NUMBER: 20160526100	
Site Address:	100 New Orchard Avenue, Ottawa, Ontario
Year: 2011	
Site Listing:	-Res (2 Tenants)
	-Gill AS
Adjacent Properties:	
99 New Orchard Avenue	-Multi Tenant Residential
	-Extendicare New Orchard Lodge
108 New Orchard Avenue	-Multi Tenant Residential
118 New Orchard Avenue	-Res (3 Tenants)
1047 Richmond Road	-Metro Chrysler Dodge Jeep

1071 Ambleside Drive	-Multi Tenant Residential
	-Parkway Tuck Shop

PROJECT NUMBER: 20160526100	
Site Address:	100 New Orchard Avenue, Ottawa, Ontario
Year: 2005/2006	
Site Listing:	-Res (1 Tenant)
	-Gill AS
Adjacent Properties:	
99 New Orchard Avenue	-Multi Tenant Residential
	Extendigare New Orchard Lodge
	-Extendicare New Orchard Lodge
108 New Orchard Avenue	-Multi Tenant Residential
118 New Orchard Avenue	-Res (4 Tenants)
116 New Orchard Avenue	-nes (4 Terrants)
1047 Richmond Road	-Metro Chrysler Dodge Jeep
	-Metro Leasing
1071 Ambleside Drive	-Multi Tenant Residential
	-Parkway Tuck Shop

-Hair Duo

PROJECT NUMBER: 20160526100	
Site Address:	100 New Orchard Avenue, Ottawa, Ontario
Year: 2000/2001	
Site Listing:	-Res (2 Tenants)
Adjacent Properties:	
99 New Orchard Avenue	-Multi Tenant Residential
	-Extendicare New Orchard Lodge
108 New Orchard Avenue	-Multi Tenant Residential
118 New Orchard Avenue	-Multi Tenant Residential
1047 Richmond Road	-Address Not Listed
1071 Ambleside Drive	-Multi Tenant Residential
	-Parkway Tuck Shop
	-Hair Duo

PROJECT NUMBER: 20160526100	

Site Address:	100 New Orchard Avenue, Ottawa, Ontario
Year: 199 5/ 1996	
Site Listing:	-Res (1 Tenant)
Adjacent Properties:	
99 New Orchard Avenue	-Multi Tenant Residential
	-Extendicare New Orchard Lodge
108 New Orchard Avenue	-Multi Tenant Residential
118 New Orchard Avenue	-Multi Tenant Residential
1047 Richmond Road	-Metro Plymouth Chrysler -Metro Rental & Leasing
1071 Ambleside Drive	-Multi Tenant Residential
	-Towers Tuck Shop -Hair Duo
	-McLean Insurance Brokers

PROJECT NUMBER: 20160526100	
Site Address:	100 New Orchard Avenue, Ottawa, Ontario

Year: 1990	
Site Listing:	-Res (1 Tenant)
Adjacent Properties:	
	M. IV. To and Devidential
99 New Orchard Avenue	-Multi Tenant Residential -New Orchard Lodge Nursing Home
108 New Orchard Avenue	-Multi Tenant Residential
118 New Orchard Avenue	-Address Not Listed
1047 Richmond Road	-Metro Plymouth Chrysler
1071 Ambleside Drive	-Multi Tenant Residential
	-Parkway Towers Tuck Shop -Joan's Beauty Salon
	-Cameron Insurance Brokers
L	1

PROJECT NUMBER : 20160526100	
Site Address:	100 New Orchard Avenue, Ottawa, Ontario
Year: 1984	
Site Listing:	-Res (1 Tenant)

Adjacent Properties:	
99 New Orchard Avenue	-New Orchard Lodge Nursing Home
	The state of the s
108 New Orchard Avenue	-Address Not Listed
118 New Orchard Avenue	-Address Not Listed
1047 Richmond Road	-Metro Plymouth Chrysler
1047 Nicilliona Rodu	-ivietro riymoutii Ciii ysiei
1071 Ambleside Drive	-Multi Tenant Residential
	-Parkway Towers Tuck Shop

PROJECT NUMBER : 20160526100	
Site Address:	100 New Orchard Avenue, Ottawa, Ontario
Year: 1979	
Site Listing:	-Res (1 Tenant)
Adjacent Properties:	
99 New Orchard Avenue	-New Orchard Lodge Nursing Home
108 New Orchard Avenue	-Address Not Listed

Res (2 Tenants)
Parkway Plymouth Chrysler
Multi Tenant Residential
Parkway Towers Tuck Shop
Salon Margaret

PROJECT NUMBER: 20160526100	
Site Address:	100 New Orchard Avenue, Ottawa, Ontario
Year: 1974	
Site Listing:	-Res (1 Tenant)
Adjacent Properties:	
99 New Orchard Avenue	-New Orchard Lodge Nursing Home
108 New Orchard Avenue	-Address Not Listed
118 New Orchard Avenue	-Res (2 Tenants)
1047 Richmond Road	-Parkway Plymouth Chrysler

071 Ambleside Drive	-Multi Tenant Residential
	-Parkway Towers Tuck Shop
	-Parkway Towers Beauty Salon

PROJECT NUMBER: 20160526100	
Site Address:	100 New Orchard Avenue, Ottawa, Ontario
Year: 1969	
Site Listing:	-Res (1 Tenant)
Adjacent Properties:	
99 New Orchard Avenue	-New Orchard Lodge Nursing Home
108 New Orchard Avenue	-Address Not Listed
118 New Orchard Avenue	-Res (2 Tenants)
1047 Richmond Road	-Parkway Plymouth Chrysler
1071 Ambleside Drive	-Multi Tenant Residential
	-Parkway Towers Tuck Shop -Parkway Towers Beauty Salon

100 New Orchard Avenue, Ottawa, Ontario
-Res (1 Tenant)
-Address Not Listed
-Address Not Listed
-Address Not Listed
-Parkway Plymouth Chrysler
-Multi Tenant Residential

PROJECT NUMBER: 20160526100	
Site Address:	100 New Orchard Avenue, Ottawa, Ontario
Year: 1959	
Site Listing:	-Res (1 Tenant)

-Address Not Listed
-Address Not Listed

PROJECT NUMBER: 20160526100	
Site Address:	100 New Orchard Avenue, Ottawa, Ontario
Year: 1954	
Site Listing:	-Address Not Listed
Adjacent Properties:	
99 New Orchard Avenue	-Address Not Listed
108 New Orchard Avenue	-Address Not Listed
118 New Orchard Avenue	-Address Not Listed

1047 Richmond Road	-Address Not Listed
1071 Ambleside Drive	-Address Not Listed

PROJECT NUMBER: 20160526100	
Site Address:	100 New Orchard Avenue, Ottawa, Ontario
Year: 1949	
Site Listing:	-Address Not Listed
Adjacent Properties:	
99 New Orchard Avenue	-Address Not Listed
108 New Orchard Avenue	-Address Not Listed
118 New Orchard Avenue	-Address Not Listed
1047 Richmond Road	-Address Not Listed
1071 Ambleside Drive	-Address Not Listed

- -All listings for businesses were listed as they are in the city directory.
- -Listings that are residential are listed as "residential" with the number of tenants. The name of the residential tenant is not listed in the above city directory



PHASE ONE ESA – 100 NEW ORCHARD AVENUE OTTAWA, ONTARIO

APPENDIX C

Site Photographs







Photo 1: Looking southwest at the residential house located on the Site.



Photo 2: Photo of the pipe and filled in hole of a former pipe located in the basement foundation on the on-Site residential building. They are likely former fill and vent pipes for a former heating oil AST.








Photo 3: Looking west at the southeast corner of the on-Site residential building and the driveway located on the southeast corner of the Site.



Photo 4: Looking east at the nursing home located on the adjacent property east of the Site (99 New Orchard Avenue).







Photo 5: Diesel generator with an associated AST located on the north side of the nursing home at 99 New Orchard Avenue.



Photo 6: Looking north at the vacant land, gravel pathways, the Sir John A. Macdonald Parkway and the Ottawa River located on the adjacent lands north of the Site.







Photo 7: View of the residential apartment building located on the adjacent property immediately south of the Site (108 New Orchard Avenue).




Photo 8: Fill and vent pipes for a fuel AST associated with a generator that were observed in the northern exterior wall of the residential building located immediately south of the Site (108 New Orchard Avenue).







Photo 9: Looking north at New Orchard Avenue located east of the Site.



Photo 10: Photo of the west side of the Site taken from the parking lot on the adjacent property immediately west of the Site.





APPENDIX C - Site Photographs Phase One ESA, 100 New Orchard Avenue, Ottawa ON



Photo 11: Looking southwest at the high-rise residential apartment buildings located on the surrounding properties southwest of the Site.

\\golder.gds\gal\Ottawa\Active\2016\3 Proj\1658362_9102787 Canada Inc Ph I ESA Ottawa\Phase I ESA New Orchard\Draft Report\Appendix C - Site Photographs\App C Site Photos.docx





PHASE ONE ESA – 100 NEW ORCHARD AVENUE OTTAWA, ONTARIO

APPENDIX D

Aerial Photographs







PHASE ONE SITE

PHASE ONE STUDY AREA

METRES

NOTE(S)

1. THIS FIGURE IS TO BE READ IN CONJUNCTION WITH THE ACCOMPANYING GOLDER ASSOCIATES LTD. REPORT NO. 1658362.

REFERENCE(S)
1. PROJECTION: TRANSVERSE MERCATOR DATUM: NAD 83
COORDINATE SYSTEM: UTM ZONE 18 VERTICAL DATUM: CGVD28

NEW ORCHARD INVESTMENT INC.


PHASE ONE ENVIRONMENTAL SITE ASSESSMENT 100 NEW ORCHARD AVENUE, OTTAWA, ONTARIO

CONSULTANT

1945 AIR PHOTO

YYYY-MM-DD	2016-09-27	
DESIGNED		
PREPARED	JEM	
REVIEWED	AT	
APPROVED	KPH	

PROJECT NO. PHASE REV. FIGURE 1658362 2000 D1





PHASE ONE SITE

PHASE ONE STUDY AREA

METRES

NOTE(S)

1. THIS FIGURE IS TO BE READ IN CONJUNCTION WITH THE ACCOMPANYING GOLDER ASSOCIATES LTD. REPORT NO. 1658362.

REFERENCE(S)
1. PROJECTION: TRANSVERSE MERCATOR DATUM: NAD 83
COORDINATE SYSTEM: UTM ZONE 18 VERTICAL DATUM: CGVD28

NEW ORCHARD INVESTMENT INC.

PHASE ONE ENVIRONMENTAL SITE ASSESSMENT 100 NEW ORCHARD AVENUE, OTTAWA, ONTARIO

CONSULTANT

1982 AIR PHOTO

YYYY-MM-DD	2016-09-27
DESIGNED	
PREPARED	JEM
REVIEWED	AT
APPROVED	KPH

PROJECT NO. REV. FIGURE 1658362 2000 D2 As a global, employee-owned organisation with over 50 years of experience, Golder Associates is driven by our purpose to engineer earth's development while preserving earth's integrity. We deliver solutions that help our clients achieve their sustainable development goals by providing a wide range of independent consulting, design and construction services in our specialist areas of earth, environment and energy.

For more information, visit golder.com

Africa + 27 11 254 4800
Asia + 86 21 6258 5522
Australasia + 61 3 8862 3500
Europe + 44 1628 851851
North America + 1 800 275 3281
South America + 56 2 2616 2000

solutions@golder.com www.golder.com

Golder Associates Ltd. 1931 Robertson Road Ottawa, Ontario, K2H 5B7 Canada

T: +1 (613) 592 9600

