

23 February 2022 Project No. 22513792

Mr. Colin Haskins

Caivan (Orleans Village) Ltd. 2934 Baseline Road, Suite 302 Nepean ON K2H 1B2

ONTARIO REGULATION 153/04 PHASE I ENVIRONMENTAL SITE ASSESSMENT UPDATE 245/275 LAMARCHE AVENUE, OTTAWA, ONTARIO

Mr. Haskins

Further to the request from Caivan (Orleans Village) Ltd. ("Caivan" and the "Client"), Golder Associates Ltd. (Golder) is pleased to provide this Phase One Environmental Site Assessment (ESA) Update of the property at 245/275 Lamarche Avenue (previously 3490 Innes Road), described as Block 148 and 147 on Plan 4M-1629 in Ottawa, Ontario (the "Site" or "Phase One Property"). A Record of Site Condition (RSC), RSC #226598 was filed and acknowledged by the Ministry of Environment, Conservation and Parks (MECP) for the Site on April 20, 2020. Based on the 2022 Phase One ESA, no on-Site Potentially Contaminating Activities or Area of Potential Environmental Concern were identified for the Site. No material changes from RSC #226598 filed on April 20, 2020, were documented and a Phase Two ESA is not required.

At the time of the Site reconnaissance, the majority of the Site had heavy snow cover on the ground. The Site primarily consisted of uneven terrain with two to three small temporary berms and stockpiles of fill materials (sourced from the overall land parcel related to the ongoing development (i.e., the 2016 Phase One ESA property). The Site Representative previously indicated that this fill material was associated with the ongoing construction activities and sourced from the Site itself and not imported. Therefore, it is not considered to be a PCA.

A Phase One ESA is a preliminary qualitative assessment of the environmental condition of a property, based on a review of current activities and historical information for the Site and a review of relevant and readily available environmental information for the surrounding properties located within a 250 metre (m) radius of the boundary of the Site (collectively referred to as the "Phase One Study Area"). The boundary of the Phase One Study Area along with details of the Site are provided in Figure 2.

Activities carried out in association with this Phase One ESA Update consisted of the following:

- A review of the previous reports (listed below) associated with the Site and provided by the Client:
 - "Phase One Environmental Site Assessment 3490 Innes Road, Ottawa, Ontario" prepared by Golder for Innes Road Development Corporation, dated December 2016 ("2016 Phase I ESA");

- "Technical Memorandum Phase II Environmental Site Assessment 3490 Innes Road, Ottawa, Ontario" prepared by Golder for Innes Road Development Corporation, dated December 2016 ("2016 Phase II ESA");
- "Phase One Environmental Site Assessment, Part of 3490 Innes Road, Ottawa, Ontario" prepared by Golder for Caivan Development Corporation, dated November 2018 ("2018 Phase I ESA");
- "Phase I Environmental Site Assessment Update 3490 Innes Road, Ottawa, Ontario" prepared by Golder for Caivan Development Corporation, dated March 2019 ("2019 Phase I ESA Update")
- "Phase One Environmental Site Assessment Conceptual Site Model, 245 and 275 Lamarche Avenue, Ottawa, Ontario" prepared by Golder for Caivan Development Corporation, dated February 2020 ("2020 Phase I CSM")
- A Site visit in order to review issues of potential environmental concern identified in the previous environmental reports and update changes compared to previous the Site investigations;
- Completion of this Phase One ESA Update letter report.

The objective of the Phase One ESA Update was to identify and document any material environmental changes to the Site since the prior ESAs were conducted. It is understood that this Phase One ESA Update is required for in support of a potential land purchase.

OVERVIEW OF 2016 PHASE ONE ESA

A Phase One ESA in accordance with O. Reg. 153/04 as amended was conducted on July 5, 2016.. This Phase One ESA was completed for a larger property which incorporated the current Site in the northeast corner. Based on the review of the 2016 Phase I ESA, nine Potential Contaminating Activities (PCAs) were identified for the Site; however, none of the PCAs were inferred to result in Area of Potential Environmental Concern (APECs) for the Site. Summary of the noteworthy findings are discussed below:

- The 2016 Phase One ESA Site was located on of a 76.29 m² (30.87 hectare) parcel of land and consisted of a driving range and miniature golf course, an abandoned strawberry farm, a school bus parking area and hay fields. Proposed redevelopment of the 2016 Phase One Site consisted of the northern portion to be redeveloped with commercial buildings and the southern portion to be redeveloped as a residential subdivision with a small park on along the eastern Site boundary.
- One water well was observed in the former strawberry farm area (southern portion of the 2016 Phase One ESA Site) and was reportedly used as a potable water source for the former strawberry farm; however, was not in use at that time. Two water wells were indicated constructed on the northernmost of the 2016 Phase One ESA Site; however, these wells were reportedly not present at that time.
- Groundwater is anticipated to flow the south towards a storm water management pond located approximately 100 m south of the Site.
- A total of four PCAs were identified on the 2016 Phase One ESA Site, none of which are located on the current Site, including three above ground storage tanks (ASTs) for gasoline, fuel and/or diesel storage, and, a 450 L AST for pesticide storage associated with former strawberry farm. It was considered likely that impacts to the Site from the ASTs, if any, are limited to the shallow soils at the Site given that the Site is underlain by low permeability clay and, given that the there was no evidence of spills or leaks from the ASTs

23 February 2022

and that redevelopment of the Site would likely include the removal of any soil impacts at the Site, these PCAs were not considered to represent an APEC on the 2016 Phase One Property..

- A berm was constructed on the northeast corner of the larger 2016 Phase One ESA Site. This berm is located on the current Site however at the time of this report the Site Representative indicated that the berm as in the process of being removed. The Site Representative indicated that this berm was topsoil, placed for temporary staging during construction. Further that characterization of the berm conducted (see the 2016 Phase II ESA details below) indicated that the soil met the applicable Ministry of the Environment, Conservations and Parks (MECP) Table 3 residential Standards for metals and was contained non-detect concentrations for polycyclic aromatic hydrocarbons (PAHs) and volatile organic compounds (VOCs). As such, the presence of this topsoil berm is not considered to be PCA #30 Importation of Fill Material of Unknown Quality.
- Five PCAs were identified within the 2016 Phase One ESA Study Area which included former presence of a retail fuel outlet with associated fuel USTs, fuel oil storage tanks associated with residential buildings, a former Bell Canada facility with two fuel oil USTs, an automotive garage, and an automobile wrecker. None of these PCAs were considered to represent an APEC on the current Phase One Property based on their distance, that they are located hydraulically down or cross-gradient of the Site, separated by roadways and associated underlying infra-structure, and/or presence of low-permeability clay in the subsurface of adjacent lands.
- No subsurface investigation was recommended given that the identified on-Site PCAs were inferred to be minor and likely addressed as part of proposed redevelopment activities.

OVERVIEW OF 2016 PHASE II ESA

A Phase II ESA, in general accordance with Canadian Standards Association ("CSA") Standard Z769-00 (R2013), was conducted for 3490 Innes Road in November 2016 to address the PCAs identified as part of the 2016 Phase I ESA. This Phase II was completed for a larger property which incorporated the current Site in the northeast corner. Noteworthy information from review of this technical memorandum is discussed below.

- A soil sampling program was completed with four soil samples (one fill and three native) analyzed for potential impact to the Site from former presence of ASTs (associated with storage of fuel, gasoline, diesel and pesticide) presence of auto service garage, and, characterization of fill materials used to construct the temporary topsoil berm in northeast portion of the Site.
- The stratigraphy of the Site consisted of fill and glacial till consisting of sand to silty clay overlying shallow limestone bedrock on the northern portion, and deposit silty clay to clay on the southern portion. No evidence of hydrocarbon impacts based on visual and olfactory evidences were indicated during field program.
- The soil samples, primarily consisting of silty clay, were collected and analyzed for petroleum hydrocarbons fraction 1 to fraction 4 ("PHCs F1-F4"), volatile organic compounds ("VOCs"), organochlorine pesticides ("OCPs"), and/or polycyclic aromatic hydrocarbons ("PAHs").
- No exceedances of any parameters tested were observed in any of the samples analyzed, except for cobalt and vanadium in one of the native clay sample. These elevated concentrations of cobalt and vanadium were attributed to naturally occurring background metals concentrations found in local clays, and hence not considered as contaminants. As such, the fuel ASTs, the pesticide AST and the fill material located on the Site as well as the automotive garage located immediately adjacent to the Site are not considered to have

impacted the soil at the Site. Furthermore, due to absence of impacts to soil from the identified PCAs as well as geology of the Site consisting of low-permeability clay, it was inferred that groundwater was unlikely to have been impacted from the identified PCAs.

OVERVIEW OF 2018 PHASE ONE ESA

A Phase One ESA in accordance with O. Reg. 153/04 as amended, was conducted on September 12, 2018. The work was for a larger property, in which the current Site consists of the west portion of the larger 2018 Phase ESA Site. This assessment was conducted to support the filing a RSC for the northern portion of the Site. Summary of the noteworthy findings are discussed below:

- The northern portion of the Site, included as part of the 2018 Phase One ESA Site, consisted of 26.07 acre (10.55 hectare) parcel of land occupied by a former driving range and mini ature golf course, a school bus parking area and agricultural fields.
- No records of historical use for the current Site as dry-cleaning facility, auto service garage, bulk-liquid dispensing facility or any other industrial operations were identified.
- No PCAs were identified in association with the current Site. However, the PCAs identified as part of the 2016 Phase One ESA, located outside the northern portion of the Site, were considered potential environmental issues but not inferred to result in any APEC.
- It was noted that there is a potential for road salt to have been applied to the school bus parking area for deicing purposes in the winter. However, the Site Representative reported that road salt has never been used in this area (or any portion of the current Site) and therefore, the presence of the bus parking area was not considered to be a PCA.
- Based on findings of the 2016 Phase II ESA, the quality of the fill materials used to construct the berm on the northeast portion of the Site was known and thus presence and use of this fill material was not considered a PCA (see additional details in the 2016 Phase One and 2016 Phase II ESA report review sections).

OVERVIEW OF 2019 PHASE ONE ESA UPDATE

A 2019 Phase One ESA Update was conducted on March 19, 2019. This work was completed for a larger property which incorporated the current Site in the northeast corner. This assessment was conducted to identify and document any material environmental changes to the Site since the 2016 Phase One ESA. Summary of the noteworthy findings are discussed below:

- The 2019 Phase One ESA site occupied an area of approximately 76.29 acres of irregular shaped parcel of land which primarily consisted of vacant land on the northern portion except for a Caivan sales centre building and a school bus parking area; and, residential subdivision under development with residential homes on the southern portion.
- Heavy construction equipment was observed in the southern portion for ongoing residential subdivision work and associated trailer office, waste bins, propane cylinder tanks were also observed; however, no evidence of any spills, stains or odours were observed based on limited visibility due to snow cover.
- Several stockpiles of temporary fill materials were observed on the central and southern portion of the Site. The Site Representative indicated that this fill material was associated with the ongoing construction activities and sourced from the Site itself. Therefore, it was not considered to be a PCA.

23 February 2022

Surrounding areas to the 2019 Phase One ESA site primarily consisted of residential homes with some commercial development located north of the Site (across Innes Road) including a retail fuel outlet and dropoff dry cleaner depot at 3469 Innes Road. Lands to the east and south consisted of vacant undeveloped lands with some residential homes and a stormwater management pond to the southwest of the Site. Adjacent lands to the west primarily consisted of residential homes (single-family and multi-tenant) and an automotive garage located immediately west of Site at 2405 Pagé Road, located near the central portion of the western boundary.

Although not observed at the time of the site visit, it was reported that the snow plowed from the roadwayis piled on the Site as needed. The Site Representative indicated that road salt has never been used on the Site and therefore, the current and/or former presence of snow piles is not considered to be a PCA.

REGULATORY RECORDS REVIEW

Ministry of the Environment, Conservations and Parks (MECP):

As a part of the previous reports, a response from the MECP in 2016 and 2018 indicated there were no issues of environmental concern.

Access Environment, the Ontario Ministry of Environment, Conversation and Parks (MECP) tool used to search for registrations on the Environmental Activity and Sector Registry, Renewable Energy Approvals and Environmental Compliance Approvals was used to search for information for the Site as well as surrounding properties within a 250 metre radius of the boundary of the Site. The information found is shown below.

- Registration for dewater a construction site, under Section 20.21(1)(a) of the Environmental Protection Act (EPA); and
- Certificate of Approval under section 9 of the EPA.

The review of the MECP environmental database did not identify any issues of potential environmental concern for the Site.

Ministry of Natural Resources and Forestry (MNRF): A review of the MNRF response in previous reports indicated that the only Natural Heritage Features (e.g., Provincially Significant Wetlands, Areas of Natural and Scientific Interest, etc.) identified on or in proximity to the Site was River, Mud Creek. Municipal Official Plans contain additional information related to natural heritage features. In addition, the following fish species were identified: bluntnose minnow, brook stickleback, central mudminnow, common shiner, creek chub, fathead minnow, finescale dace, and white sucker.

MNRF woodland data shows that the site contains woodlands. The lands should be assessed for the risk of wildland fire. Further discussion with the local municipality should be carried out to address how the risks associated with wild and fire will be covered for such a development proposal.

The MNRF also indicated that there is a potential for significant woodlands to be present on the Site and that there is a potential for the following Threatened (THR) and/or Endangered (END) species to be present on the Site or in proximity to it:

Mr. Colin Haskins
Project No. 22513792
Caivan (Orleans Village) Ltd.
23 February 2022

- American Eel (END);
 Eastern Whip-poor-will (THR);
 - American Ginseng (END); Henslow's Sparrow (END)
 - Bank Swallow (THR);

 Hickorynut (END);
 - Barn Swallow (THR); Lake Sturgeon (THR);
 - Blanding's Turtle (THR); Least Bittern (THR);
 - Bobolink (THR); Little Brown Myotis (END);
 - Butternut (END); Loggerhead Shrike (END);
 - Channel Darter (THR); Northern Myotis (END);
 - Chimney Swift (THR); Spotted Turtle (END);
- Eastern Meadowlark (THR);

 Transverse Lady Beetle (END); and
- Eastern Small-footed Myotis (END); Tri-Colored Bat (END)

These species, as well as their habitats, are protected by the Endangered Species Act and it is recommended that field surveys be conducted if the proposed development work involves removal or disturbance of natural areas (including overgrown grass areas) or disturbance to structures where nests may be present. If the proposed development is expected to have an impact on these species, a permit under the Endangered Species Act may be required. The MNRF recommends that the MNRF Kemptville office be contacted prior to any activities being carried out.

The MNRF also indicated that there is a potential for Special Concern (SC) species to be present on the Site or in proximity to it. Species listed as Special Concern are not protected under the Endangered Species Act; however, some may be protected under the Fish and Wildlife Conservation Act and/or the Migratory Birds Convention Act

<u>City of Ottawa Historical Land Use Inventory (HLUI)</u>: Based on the review of the City of Ottawa HLUI (compiled during previous Phase I ESAs) for the Site and surrounding properties, two off-Site PCAs were identified; however, were not considered to be APECs for the Site.

<u>Technical Standards and Safety Authority (TSSA)</u>: Based on review of previous TSSA responses conducted during 2016 and 2018 Phase I ESAs, a record of one active fuel oil UST at 3605 Innes Road, and a record of two active fuel USTs and three former fuel USTs at 3469 Innes Road. These records correlate to the identified USTs at the Bell Canada facility and the retail fuel outlet located within the Phase One Study Area

<u>Ecolog ERIS Report:</u> The noteworthy findings from the review of the ERIS Ecolog report, as well as the summary of ERIS Ecolog reports complied during previous Phase I ESAs, are as follow:

- One commercial fuel oil tank and one formed fuel tank was listed at 3605 Innes Road;
- 3 delisted fuel tanks and one hydraulic oil spill with possible soil contamination were listed at 3469 Innes Road; and
- One pipeline incident at 2305 Page Road.

23 February 2022

Based on the previous investigations, these PCAs are not considered to be APECs for the Site.

JANUARY 2022 SITE RECONNAISSANCE

Ms. Claire Woodfield completed the Site visit on January 20, 2022, which consisted of a visual assessment and walk-through of the exterior portions of the Site. In addition, adjacent properties to the Site were observed from publicly accessible areas (refer to photographs in Attachment A).

The Site representative also sent relevant information as a part of the Site visit.

Noteworthy findings from the Site visit are discussed below:

- At the time of the Site reconnaissance, the majority of the Site had heavy snow cover on the ground. The Site primarily consisted of uneven terrain with two to three small temporary berms and stockpiles of fill materials (sourced from the overall land parcel related to the ongoing site development (i.e., the 2016 Phase One ESA property). The Site Representative previously indicated that this fill material was associated with the ongoing construction activities and sourced from the Site itself and not imported. Therefore, it is not considered to be a PCA.
- The Site occupied an area of approximately 11.61 acres of irregular rectangular shaped parcel of land which primarily consisted of vacant land with the except for a school bus parking area in the norther section of the Site; and, residential subdivision under development with residential homes borders on the southern portion of the Site.
- Two storage drums with from a former drilling program (likely purge water and/or soil cuttings) were observed. No obvious staining or odours were observed, however these drums should be appropriately removed and disposed of.
- Surrounding areas to the Site within the Phase One Study Area primarily consist of residential units with some commercial development. More specifically:
 - To the south heavy construction equipment and supporting material was observed in ongoing residential subdivision work including waste bins, portable diesel generators, and a hydraulic lift. No evidence of any spills, stains or odours were observed based on limited visibility due to snow cover.
 - To the east commercial storage building and a new drive through car wash were observed.
 - To the north residential homes with some commercial development located north of the Site (across Innes Road) including a retail fuel outlet and drop-off dry cleaner depot at 3469 Innes Road
 - To the west an underdeveloped lot with proposed plans to build new residential single-family and multitenant unit

Based on the observations made during site visit, no on-Site PCAs or APECs were identified.

PHASE ONE ESA CONCEPTUAL SITE MODEL

A Conceptual Site Model of the Phase One Study Area (as required by O.Reg. 153/04) is presented in a series of Figures 1 to 8 (Figure 1: Key Plan, Figure 2: Site Plan, Figure 3: Topographic Map and Areas of Natural Significance, Figure 4: Surficial Geology, Figure 5: Drift Thickness, Figure 6: Bedrock Geology, Figure 7: Soil Survey Complex (Ontario Soils), and Figure 8: Physiography Map).

23 February 2022

The combined set of figures shows:

- Existing buildings and structures
- Water bodies and Areas of Natural Significance (if present) located in the Phase One Study Area
- Drinking water wells on the Phase One Property
- Roads (including names) within the Phase One Study Area
- Uses of properties adjacent to the Phase One Property

The following describes the Phase One ESA Conception Site Model (CSM) for the Site based on the information obtained and reviewed as part of this Phase One ESA:

- At the time of the Site visit, which was conducted on January 20, 2022, the Site occupied an area of approximately 11.61 acres of irregular rectangular shaped parcel of land which primarily consisted of vacant snow covered land with the except for a school bus parking area in the norther section of the Site; and, residential subdivision under development with residential homes borders on the southern portion of the Site;
- Historically, the Site consisted of agricultural land, and the northern section of the land became a school bus parking lot sometime between 1981 and 1991;
- The future use of the Phase One Property is proposed to be residential;
- The nearest water body is the Mer Bleu Bog located approximately 3 kilometres south of the Phase One Property however, it is noted that there is a drainage ditch located approximately 75 m south of Site;
- At the time of the Site reconnaissance, the majority of the Site had heavy snow cover on the ground. The Site primarily consisted of uneven terrain with two to three small temporary berms and stockpiles of fill materials (sourced from the overall land parcel related to the ongoing site development (i.e., the 2016 Phase One ESA property). The Site Representative previously indicated that this fill material was associated with the ongoing construction activities and sourced from the Site itself and not imported. Therefore, it is not considered to be a PCA.
- No areas of natural and scientific interest (ANSI) are known to be located on the Site or on the Phase One Study Area. However, Natural Heritage features, Species at Risk and Species of Special Concern have been identified by the MNRF to be potentially present on the Site or on the nearby lands;
- At the time of the Phase One ESA, the surrounding properties within the Phase One Study Area were mainly comprised of residential and commercial (mixed use);
- The following roads were located within the Phase One Study Area at the time of the Site visit:
- Innes Road, Pagé Road, Thornecrest Street, Robinwood Place, Boyer Road, Simard Drive, Mary Jane Crescent, Sablewood Place, Avenue de Lamarche, Argonaut Circle, Darvoy Mews, Jargeau Road Loury Row, Crevier Walk, Cravant Grove, Des Aubrais Crescent, Voie de Lesage Way, and De Vennecy Terrace;
- Soil beneath the Phase One Property consists of Offshore Marine Deposits (clay, silly clay and silt) and bedrock.

Mr. Colin Haskins Project No. 22513792 23 February 2022

Bedrock at the Phase One Property is of the Lindsay Formation (limestone, nodular to black laminated) and the Bobcaygeon Formation (limestone, with minor shales in upper part);

Groundwater is anticipated to flow south towards the Mer Bleu Bog located approximately 3 kilometres south of the Phase One Property;

There are no on-Site PCAs for the Phase One Property. Several off-Site PCAs were identified but are not considered to have resulted in an APEC on the Phase One Property due to the low permeability of the native clay, silty clay and silt soils at the Phase One Property, the distances between the off-site PCAs and the Phase One Property, the inferred direction of groundwater flow and past environmental investigations for some of the off-site PCAs.

CONCLUSIONS

Based on the 2022 Phase One ESA, no on-Site PCAs or APECs were identified for the Site. No material changes from RSC #226598 filed on April 20, 2020, were documented and a Phase Two ESA is not required.

STUDY LIMITATIONS

This report was prepared for the exclusive use of Caivan (Orleans Village) Ltd. and is intended to provide an assessment of the current environmental conditions for 3490 Innes Road in Ottawa, Ontario. Any use which another party makes of this report, or any reliance on or decisions to be made based on it, are the responsibility of the other parties. Should additional parties require reliance on this report, written authorization from Golder Associates Ltd. will be required. No assurance is made regarding the accuracy and completeness of the data obtained from other parties. Golder Associates Ltd. disclaims responsibility for consequential financial effects on transactions or property values, or requirements for follow-up actions and costs.

The report is based on data and information collected during the Phase I ESA Update visit of the Site conducted by Golder Associates Ltd. It is based solely on conditions of the Site encountered at the time of the Site visit on March 6, 2019, supplemented by a review of historical information and data obtained by Golder Associates Ltd. as described in this report. No soil, water, liquid, gas, mould, product or chemical sampling and analytical testing at or in the vicinity of the Site were conducted as part of this assessment.

In evaluating the Site, Golder Associates Ltd. has relied in good faith on information provided by others noted in this report. We have assumed that the information provided is factual and accurate. We accept no responsibility for any deficiency, misstatement or inaccuracy contained in this report as a result of omissions, misinterpretations or fraudulent acts of persons contacted.

If new information is discovered during future work, including but not limited to, site assessment, excavations, borings or other studies, Golder Associates Ltd. should be requested to re-evaluate the conclusions presented in this report and to provide amendments as required.

Mr. Colin Haskins Project No. 22513792

23 February 2022

CLOSURE

We trust the above meets with your current requirements. Should you have any comments, questions, or require additional information, please do not hesitate to contact this office.

Yours truly

Golder Associates Ltd.

alafill

Claire Woodfield

Junior Environmental Consultant



Paul Hurst, PEng Associate Partner

CW/PH/ha

https://golderassociates.sharepoint.com/sites/158302/project files/6 deliverables/22513792 rev 0 phase one update letter 23feb2022.docx

Attachments: Figures 1-8

Attachment A – Site Photographs Attachment B – ERIS Ecolog report





WATERCOURSE

| Potentially Contaminating Activity (PCA) | | | |
|--|---|------|--|
| Location | Detail | PCA# | |
| 1 | Gasoline and Associated Products Storage in Fixed Tanks – Former diesel AST located approximately 80 m southwest of the Site. | 28 | |
| 2 | Gasoline and Associated Products Storage in Fixed Tanks – Former gasoline AST located approximately 80 m southwest of the Site. | 28 | |
| 3 | Gasoline and Associated Products Storage in Fixed Tanks – Former fuel oil AST located approximately 65 m south of the Site. | 28 | |
| 4 | Pesticides (including Herbicides, Fungicides and Anti-Fouling Agents) Manufacturing, Processing, Bulk Storage and Large-Scale Applications – Former presence of a pesticide sprayer with a 450 L steel pesticide tank located approximately 65 m south of the Site. | 40 | |
| 5 | Gasoline and Associated Products Storage in Fixed Tanks – Former presence of a retail fuel outlet with associated fuel USTs located approximately 145 m northwest of the Site at 3469 Innes Road. | 28 | |
| 6 | Gasoline and Associated Products Storage in Fixed Tanks – Current Bell Canada facility with two fuel oil USTs located approximately 60 m northeast of the Site at 3605 Innes Road. | 28 | |
| 7 | Commercial Autobody Shops – Current automotive garage located approximately 200 m west of the Site at 2405 Pagé Road. | 10 | |
| 8 | Gasoline and Associated Products Storage in Fixed Tanks – Former and/or current presence of fuel oil storage tanks, likely ASTs (not shown on figure as this PCA is located at various locations within the Phase One Study Area). | 28 | |

REFERENCE(S)

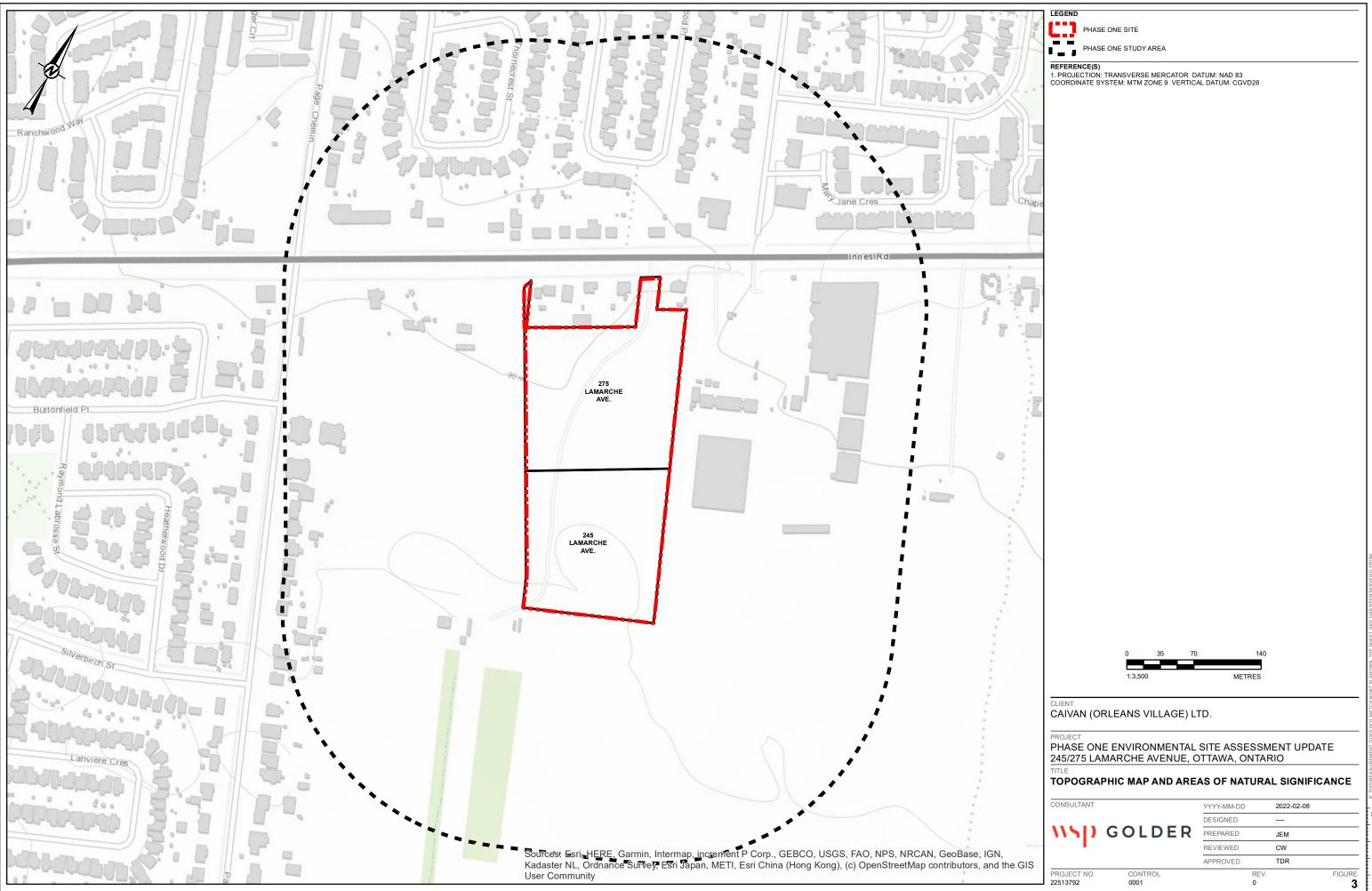
1. PROJECTION: TRANSVERSE MERCATOR DATUM: NAD 83
COORDINATE SYSTEM: MTM ZONE 9 VERTICAL DATUM: CGVD28

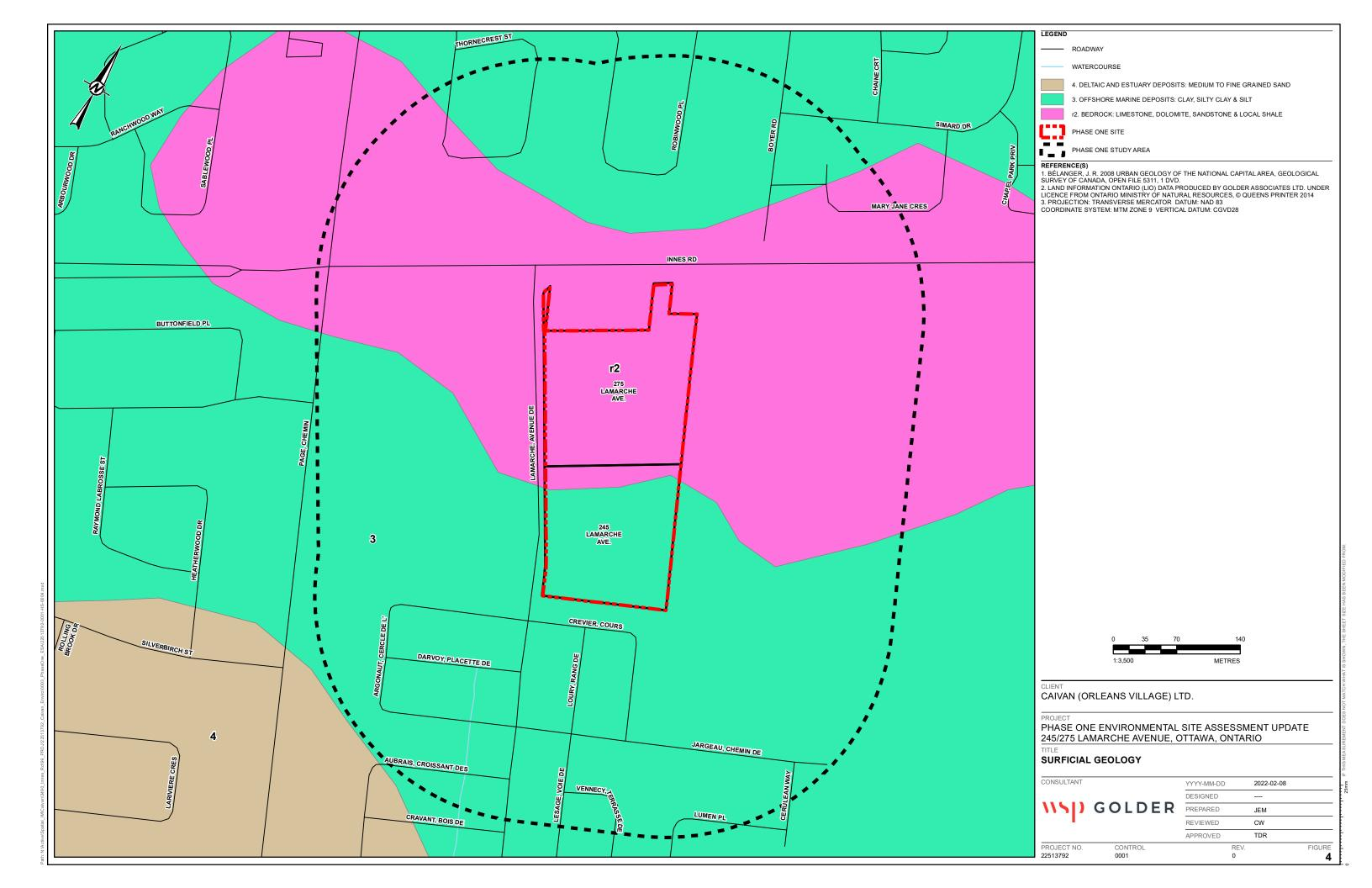
CAIVAN (ORLEANS VILLAGE) LTD.

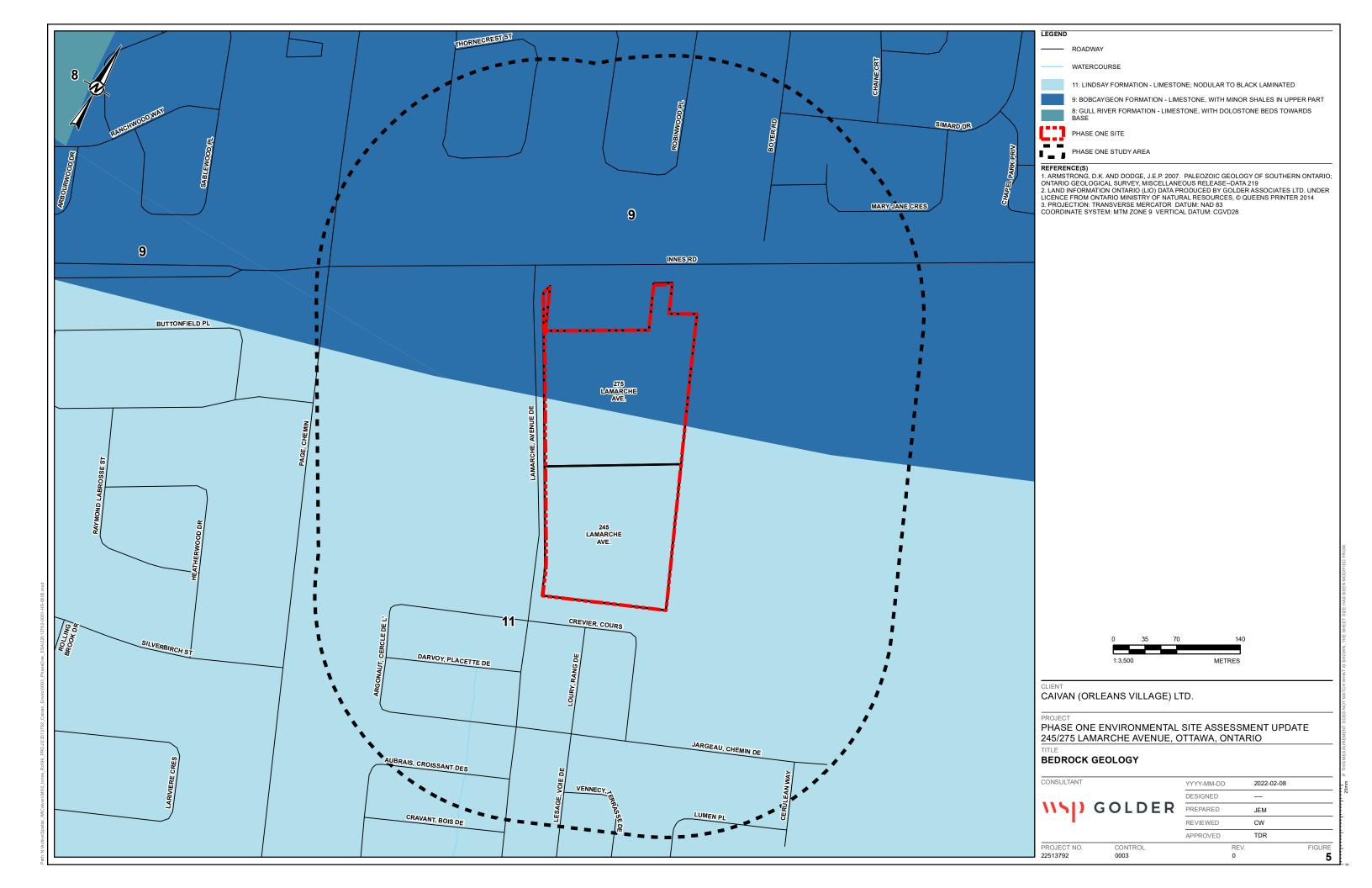
PROJECT
PHASE ONE ENVIRONMENTAL SITE ASSESSMENT UPDATE
245/275 LAMARCHE AVENUE, OTTAWA, ONTARIO

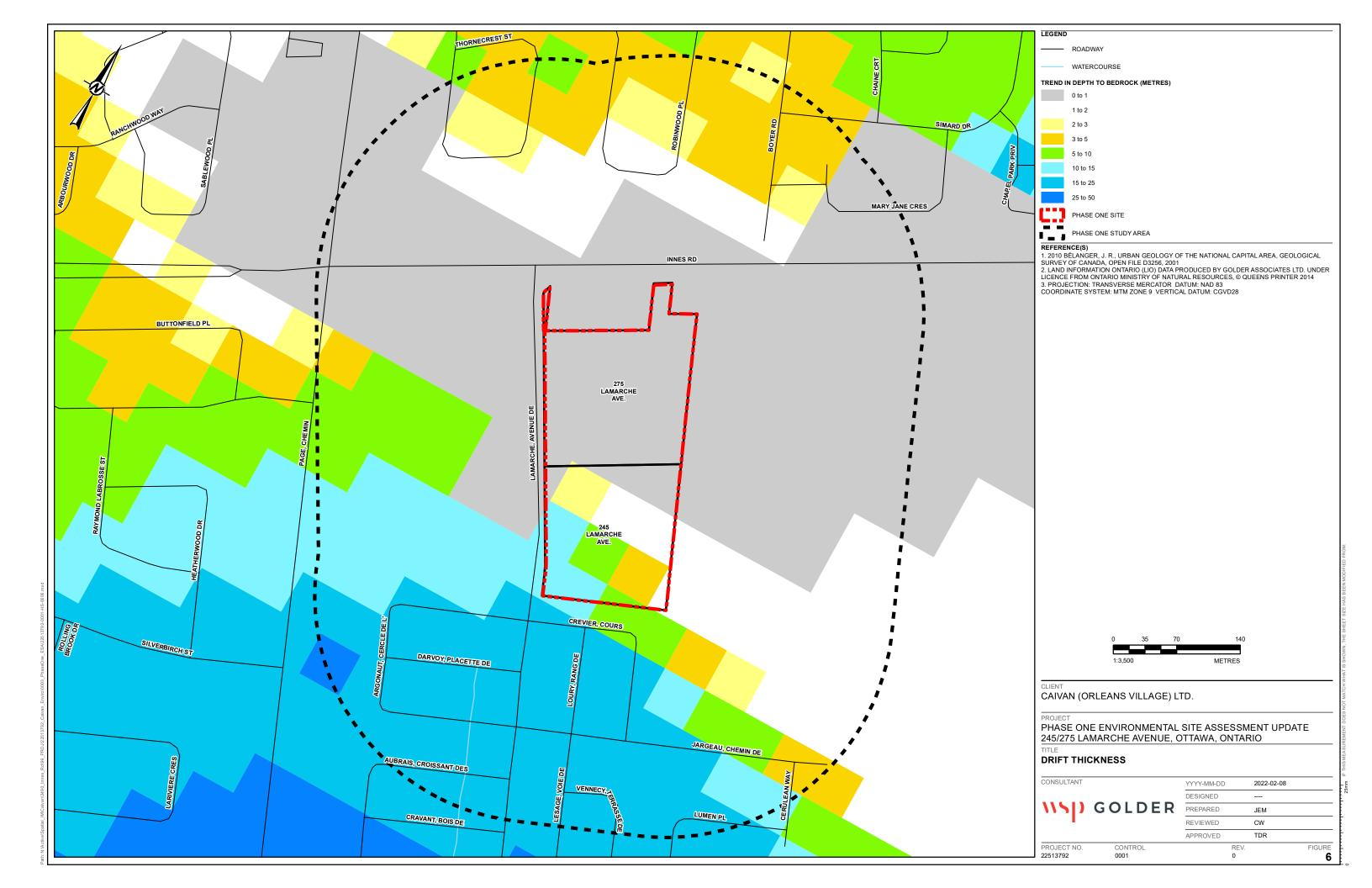
1151) GOLDER PREPARED

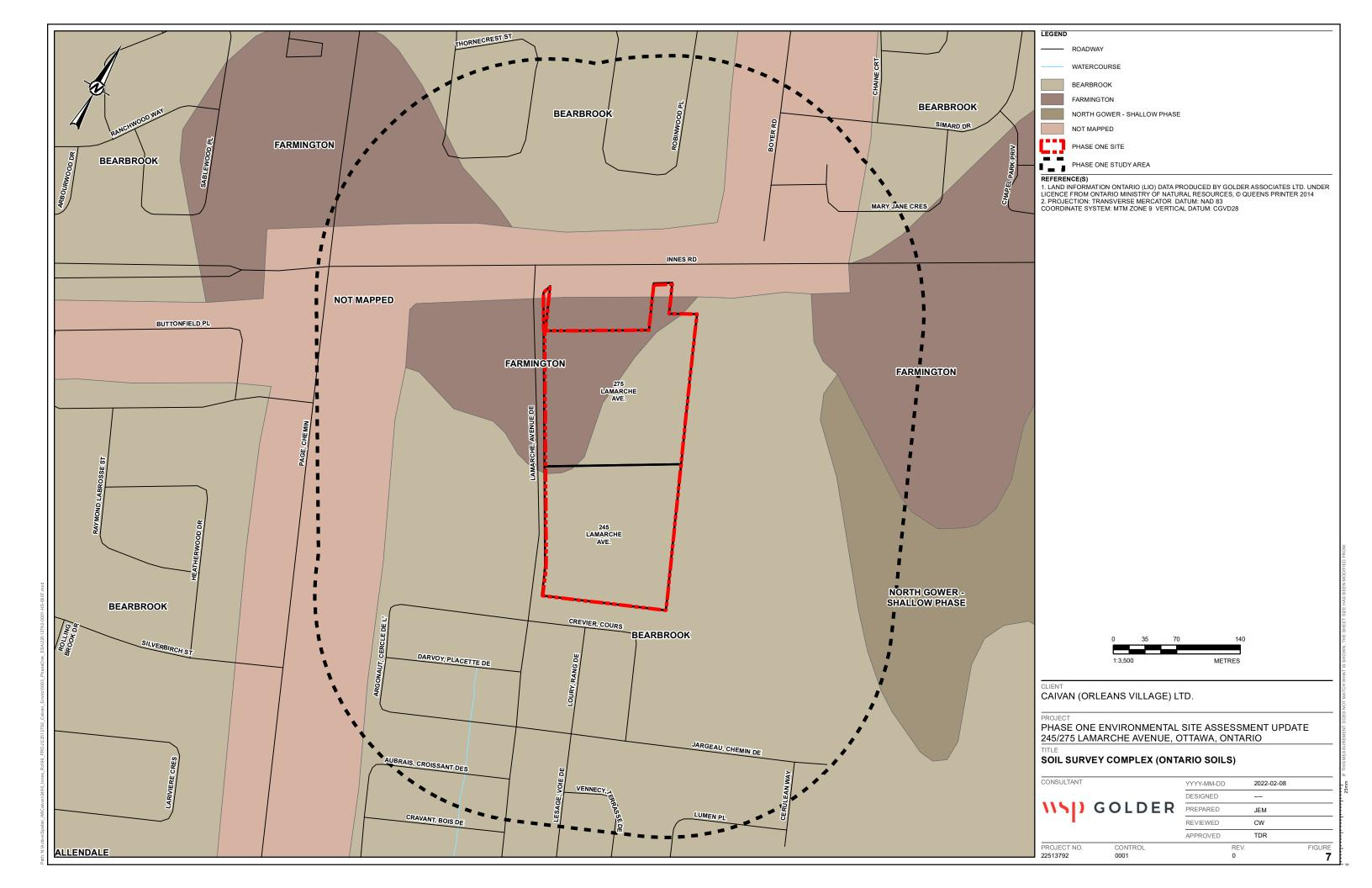
2022-02-08 YYYY-MM-DD DESIGNED REVIEWED CW APPROVED TDR

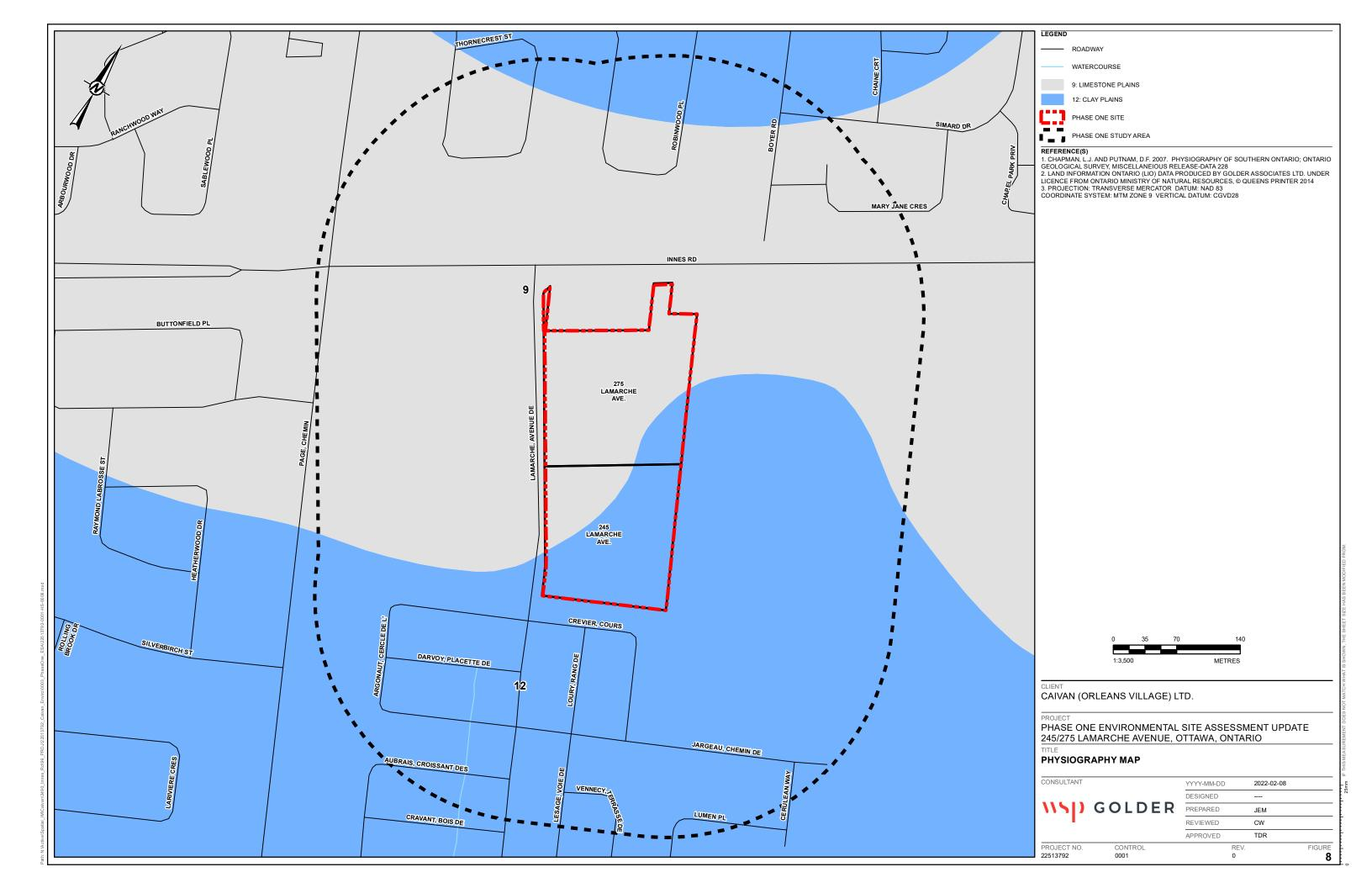












Mr. Colin Haskins
Project No. 22513792
Caivan (Orleans Village) Ltd.
23 February 2022

ATTACHMENT A

Site Photographs



Photo 1 - Active construction off of Lamarche Avenue



Photo 2 - Active construction site (including temporary hydraulic lift)

Caivan

CONSULTANT



| DATE | January 25 2022 |
|----------|-----------------|
| PREPARED | CW |
| REVIEWED | PH |

PROJECT

245/275 Lamarche Avenue

TITLE

Photographic Record



Photo 3 - Bell Building on Innes Road



Photo 4 - Vehicle storage lot looking south on the Site

Caivan

CONSULTANT



| DATE | January 25 2022 |
|----------|-----------------|
| PREPARED | CW |
| REVIEWED | PH |

245/275 Lamarche Avenue

Photographic Record



Photo 5 - Utility lines located on Innes, including a transformer



Photo 6 - Bus parking lot in the northern section of the Site

Caivan

CONSULTANT



| DATE | January 25 2022 |
|----------|-----------------|
| PREPARED | CW |
| REVIEWED | PH |

PROJEC^{*}

245/275 Lamarche Avenue

TITLE

Photographic Record



Photo 7 - Car wash to the east of the Site



Photo 8 - City of Ottawa plan for the empty lot to the immediate west of the Site

Caivan

CONSULTANT



| DATE | January 25 2022 |
|----------|-----------------|
| PREPARED | CW |
| REVIEWED | PH |

PROJEC*

245/275 Lamarche Avenue

TITLE

Photographic Record



Photo 9 - Commercial buildings located with the Study Area




Photo 10 - Commercial storage to the east of the Site

Caivan

CONSULTANT



| DATE | January 25 2022 |
|----------|-----------------|
| PREPARED | CW |
| REVIEWED | PH |

PROJEC*

245/275 Lamarche Avenue

TITLE

Photographic Record



Photo 11 - Croissant des Aubrais facing east



Photo 12 - Fire hydrant and light posts on Lamarche Avenue

Caivan

CONSULTANT



| DATE | January 25 2022 |
|----------|-----------------|
| PREPARED | CW |
| REVIEWED | PH |

PROJEC*

245/275 Lamarche Avenue

TITLE

Photographic Record



Photo 13 - Fire hydrant immediately to the west of the site along Lamarche Ave



Photo 14 - Fire Hydrant on Lamarche Avenue

Caivan

CONSULTANT



| DATE | January 25 2022 |
|----------|-----------------|
| PREPARED | CW |
| REVIEWED | PH |

PROJECT

245/275 Lamarche Avenue

TITLE

Photographic Record



Photo 15 - Generator in the construction site south of the Site



Photo 16 - Generator in the construction site south of the Site

Caivan

CONSULTANT



| DATE | January 25 2022 |
|----------|-----------------|
| PREPARED | CW |
| REVIEWED | PH |

PROJEC^{*}

245/275 Lamarche Avenue

TITLE

Photographic Record



Photo 17 - Innes Road east of the Site looking west



Photo 18 - Lamarche Ave looking North

Caivan

CONSULTANT



| DATE | January 25 2022 |
|----------|-----------------|
| PREPARED | CW |
| REVIEWED | PH |

PROJECT

245/275 Lamarche Avenue

TITLE

Photographic Record



Photo 19 - Lamarche Avenue looking South



Photo 20 - Manholes on Innes Road

Caivan

CONSULTANT



| DATE | January 25 2022 |
|----------|-----------------|
| PREPARED | CW |
| REVIEWED | PH |

PROJECT

245/275 Lamarche Avenue

TITLE

Photographic Record



Photo 21 - Open lot immediately west of the Site



Photo 22 - Retail gas station located west of the Site on Innes

Caivan

CONSULTANT



| DATE | January 25 2022 |
|----------|-----------------|
| PREPARED | CW |
| REVIEWED | PH |

PROJECT

245/275 Lamarche Avenue

TITLE

Photographic Record



Photo 23 - Southern portion of the northern section of the site currently used as a vehicle storage lot



Photo 24 - Southern portion of the Site looking east from Lamarche Ave

Caivan

CONSULTANT



| DATE | January 25 2022 |
|----------|-----------------|
| PREPARED | CW |
| REVIEWED | PH |

PROJEC^{*}

245/275 Lamarche Avenue

TITLE

Photographic Record



Photo 25 - Southern portion of the Site looking east from Lamarche Ave



Photo 26 - Southern portion of the Site looking east from Lamarche Ave

Caivan

CONSULTANT



| DATE | January 25 2022 |
|----------|-----------------|
| PREPARED | CW |
| REVIEWED | PH |

PROJEC^{*}

245/275 Lamarche Avenue

TITLE

Photographic Record



Photo 27 - Stockpiled building material on the Site



Photo 28 - Stockpiled material in the southern portion of the Site

Caivan

CONSULTANT



| DATE | January 25 2022 |
|----------|-----------------|
| PREPARED | CW |
| REVIEWED | PH |

PROJEC^{*}

245/275 Lamarche Avenue

TITLE

Photographic Record



Photo 29 - Stockpiled material including vehicles



Photo 30 - Storage drums on the Site

Caivan

CONSULTANT



| DATE | January 25 2022 |
|----------|-----------------|
| PREPARED | CW |
| REVIEWED | PH |

PROJECT 245/275 Lamarche Avenue

Photographic Record



Photo 31 - Opening of the storage drum with unknown liquid contents



Photo 32 - Utility Box located on Lamarche Avenue

Caivan

CONSULTANT



| DATE | January 25 2022 |
|----------|-----------------|
| PREPARED | CW |
| REVIEWED | PH |

PROJEC*

245/275 Lamarche Avenue

TITLE

Photographic Record

Mr. Colin Haskins
Project No. 22513792
Caivan (Orleans Village) Ltd.
23 February 2022

ATTACHMENT B

ERIS Ecolog Report



Project Property: Caivan Ph I ESA Lamarche Ave Ottawa

245/275 ave de lamarche

Ottawa ON K1W 1H2

Project No: 22513792

Report Type: Quote - Custom-Build Your Own Report

Order No: 22011900082

Requested by: Golder Associates Ltd.

Date Completed: January 24, 2022

Table of Contents

| Table of Contents | 2 |
|---|-----|
| Executive Summary | |
| Executive Summary: Report Summary | 4 |
| Executive Summary: Site Report Summary - Project Property | 6 |
| Executive Summary: Site Report Summary - Surrounding Properties | 8 |
| Executive Summary: Summary By Data Source | |
| Map | 32 |
| Aerial | |
| Topographic Map | 34 |
| Detail Report | 35 |
| Unplottable Summary | 150 |
| Unplottable Report | 153 |
| Appendix: Database Descriptions | 165 |
| Definitions | 174 |

Notice: IMPORTANT LIMITATIONS and YOUR LIABILITY

Reliance on information in Report: This report DOES NOT replace a full Phase I Environmental Site Assessment but is solely intended to be used as a database review of environmental records.

License for use of information in Report: No page of this report can be used without this cover page, this notice and the project property identifier. The information in Report(s) may not be modified or re-sold.

Your Liability for misuse: Using this Service and/or its reports in a manner contrary to this Notice or your agreement will be in breach of copyright and contract and ERIS may obtain damages for such mis-use, including damages caused to third parties, and gives ERIS the right to terminate your account, rescind your license to any previous reports and to bar you from future use of the Service.

No warranty of Accuracy or Liability for ERIS: The information contained in this report has been produced by ERIS Information Limited Partnership ("ERIS") using various sources of information, including information provided by Federal and Provincial government departments. The report applies only to the address and up to the date specified on the cover of this report, and any alterations or deviation from this description will require a new report. This report and the data contained herein does not purport to be and does not constitute a guarantee of the accuracy of the information contained herein and does not constitute a legal opinion nor medical advice. Although ERIS has endeavored to present you with information that is accurate, ERIS disclaims, any and all liability for any errors, omissions, or inaccuracies in such information and data, whether attributable to inadvertence, negligence or otherwise, and for any consequences arising therefrom. Liability on the part of ERIS is limited to the monetary value paid for this report.

Trademark and Copyright: You may not use the ERIS trademarks or attribute any work to ERIS other than as outlined above. This Service and Report (s) are protected by copyright owned by ERIS Information Limited Partnership. Copyright in data used in the Service or Report(s) (the "Data") is owned by ERIS or its licensors. The Service, Report(s) and Data may not be copied or reproduced in whole or in any substantial part without prior written consent of ERIS.

Executive Summary

| _ | | | |
|------------|-------|--------|---------|
| ν_{ro} | nartu | Int∩rn | าation: |
| | DEILV | ,,,, | iauvii. |

Project Property: Caivan Ph I ESA Lamarche Ave Ottawa

245/275 ave de lamarche Ottawa ON K1W 1H2

Order No: 22011900082

Project No: 22513792

Order Information:

Order No:22011900082Date Requested:January 19, 2022Requested by:Golder Associates Ltd.

Report Type: Quote - Custom-Build Your Own Report

Historical/Products:

Executive Summary: Report Summary

| Database | Name | Searched | Project Property | Boundary to 0.25km | Total |
|----------|--|----------|---------------------|-----------------------|-------|
| AAGR | Abandoned Aggregate Inventory | Y | 0 | 0 | 0 |
| AGR | Aggregate Inventory | Υ | 0 | 0 | 0 |
| AMIS | Abandoned Mine Information System | Υ | 0 | 0 | 0 |
| ANDR | Anderson's Waste Disposal Sites | Y | 0 | 0 | 0 |
| AST | Aboveground Storage Tanks | Υ | 0 | 0 | 0 |
| AUWR | Automobile Wrecking & Supplies | Y | 0 | 0 | 0 |
| BORE | Borehole | Υ | 1 | 6 | 7 |
| CA | Certificates of Approval | Υ | 0 | 6 | 6 |
| CDRY | Dry Cleaning Facilities | Υ | 0 | 0 | 0 |
| CFOT | Commercial Fuel Oil Tanks | Υ | 0 | 1 | 1 |
| CHEM | Chemical Manufacturers and Distributors | Υ | 0 | 0 | 0 |
| СНМ | Chemical Register | Υ | 0 | 0 | 0 |
| CNG | Compressed Natural Gas Stations | Υ | 0 | 0 | 0 |
| COAL | Inventory of Coal Gasification Plants and Coal Tar Sites | Υ | 0 | 0 | 0 |
| CONV | Compliance and Convictions | Y | 0 | 0 | 0 |
| CPU | Certificates of Property Use | Y | 0 | 0 | 0 |
| DRL | Drill Hole Database | Y | 0 | 0 | 0 |
| DTNK | Delisted Fuel Tanks | Y | 0 | 4 | 4 |
| EASR | Environmental Activity and Sector Registry | Y | 0 | 1 | 1 |
| EBR | Environmental Registry | Y | 0 | 0 | 0 |
| ECA | Environmental Compliance Approval | Y | 0 | 4 | 4 |
| EEM | Environmental Effects Monitoring | Y | 0 | 0 | 0 |
| EHS | ERIS Historical Searches | Y | 6 | 15 | 21 |
| EIIS | Environmental Issues Inventory System | Y | 0 | 0 | 0 |
| EMHE | Emergency Management Historical Event | Y | 0 | 0 | 0 |
| EPAR | Environmental Penalty Annual Report | Y | 0 | 0 | 0 |
| EXP | List of Expired Fuels Safety Facilities | Y | 0 | 0 | 0 |
| FCON | Federal Convictions | Y | 0 | 0 | 0 |
| FCS | Contaminated Sites on Federal Land | Y | 0 | 0 | 0 |
| FOFT | Fisheries & Oceans Fuel Tanks | Y | 0 | 0 | 0 |
| FRST | Federal Identification Registry for Storage Tank Systems (FIRSTS) | Y | 0 | 0 | 0 |
| FST | Fuel Storage Tank | Y | 0 | 7 | 7 |
| FSTH | Fuel Storage Tank - Historic | Y | 0 | 2 | 2 |
| GEN | Ontario Regulation 347 Waste Generators Summary | Y | 0 | 26 | 26 |
| GHG | Greenhouse Gas Emissions from Large Facilities | Y | 0 | 0 | 0 |
| HINC | TSSA Historic Incidents | Y | 0 | 0 | 0 |

| Database | Name | Searched | Project Property | Boundary to 0.25km | Total |
|----------|--|----------|---------------------|-----------------------|-------|
| IAFT | Indian & Northern Affairs Fuel Tanks | Y | 0 | 0 | 0 |
| INC | Fuel Oil Spills and Leaks | Y | 0 | 0 | 0 |
| LIMO | Landfill Inventory Management Ontario | Υ | 0 | 0 | 0 |
| MINE | Canadian Mine Locations | Y | 0 | 0 | 0 |
| MNR | Mineral Occurrences | Y | 0 | 0 | 0 |
| NATE | National Analysis of Trends in Emergencies System | Y | 0 | 0 | 0 |
| NCPL | (NATES) Non-Compliance Reports | Y | 0 | 0 | 0 |
| NDFT | National Defense & Canadian Forces Fuel Tanks | Y | 0 | 0 | 0 |
| NDSP | National Defense & Canadian Forces Spills | Y | 0 | 0 | 0 |
| NDWD | National Defence & Canadian Forces Waste Disposal | Y | 0 | 0 | 0 |
| NEBI | Sites National Energy Board Pipeline Incidents | Y | 0 | 0 | 0 |
| NEBP | National Energy Board Wells | Y | 0 | 0 | 0 |
| NEES | National Environmental Emergencies System (NEES) | Y | 0 | 0 | 0 |
| NPCB | National PCB Inventory | Υ | 0 | 0 | 0 |
| NPRI | National Pollutant Release Inventory | Υ | 0 | 0 | 0 |
| OGWE | Oil and Gas Wells | Υ | 0 | 0 | 0 |
| OOGW | Ontario Oil and Gas Wells | Y | 0 | 0 | 0 |
| OPCB | Inventory of PCB Storage Sites | Y | 0 | 0 | 0 |
| ORD | Orders | Y | 0 | 0 | 0 |
| PAP | Canadian Pulp and Paper | Y | 0 | 0 | 0 |
| PCFT | Parks Canada Fuel Storage Tanks | Y | 0 | 0 | 0 |
| PES | Pesticide Register | Y | 0 | 6 | 6 |
| PINC | Pipeline Incidents | Υ | 0 | 2 | 2 |
| PRT | Private and Retail Fuel Storage Tanks | Υ | 0 | 2 | 2 |
| PTTW | Permit to Take Water | Y | 0 | 0 | 0 |
| REC | Ontario Regulation 347 Waste Receivers Summary | Y | 0 | 0 | 0 |
| RSC | Record of Site Condition | Y | 1 | 1 | 2 |
| RST | Retail Fuel Storage Tanks | Y | 0 | 0 | 0 |
| SCT | Scott's Manufacturing Directory | Y | 0 | 1 | 1 |
| SPL | Ontario Spills | Y | 0 | 2 | 2 |
| SRDS | Wastewater Discharger Registration Database | Y | 0 | 0 | 0 |
| TANK | Anderson's Storage Tanks | Y | 0 | 0 | 0 |
| TCFT | Transport Canada Fuel Storage Tanks | Υ | 0 | 0 | 0 |
| VAR | Variances for Abandonment of Underground Storage Tanks | Y | 0 | 0 | 0 |
| WDS | Waste Disposal Sites - MOE CA Inventory | Y | 0 | 0 | 0 |
| WDSH | Waste Disposal Sites - MOE 1991 Historical Approval Inventory | Y | 0 | 0 | 0 |
| WWIS | Water Well Information System | Y | 1 | 30 | 31 |
| | - - | Total: | 9 | 116 | 125 |

Executive Summary: Site Report Summary - Project Property

| Map Key | DB | Company/Site Name | Address | Dir/Dist (m) | Elev diff (m) | Page Number |
|------------|------|-------------------|---|--------------|------------------|----------------|
| 1 | RSC | GIBSON PATTERSON | 275 LAMARCHE AVENUE, OTTAWA, ON K1C 1T1 Ottawa ON | N/0.0 | 0.00 | <u>35</u> |
| <u>4</u> · | wwis | | lot 5 con 3 ON <i>Well ID:</i> 1501410 | NNW/0.0 | 0.00 | <u>36</u> |
| <u>5</u> * | BORE | | ON | NNW/0.0 | 0.00 | <u>38</u> |
| <u>6</u> | EHS | | 3554 Innes Road Orléans ON K1C 1T1 | NNW/0.0 | 0.00 | <u>39</u> |
| <u>6</u> | EHS | | 3554 Innes Road Orléans ON K1C 1T1 | NNW/0.0 | 0.00 | <u>39</u> |
| <u>6</u> | EHS | | 3554 Innes Road Orléans ON K1C 1T1 | NNW/0.0 | 0.00 | <u>40</u> |
| <u>6</u> | EHS | | 3554 Innes Road Orléans ON K1C 1T1 | NNW/0.0 | 0.00 | <u>40</u> |
| <u>6</u> | EHS | | 3554 Innes Road Orléans ON K1C 1T1 | NNW/0.0 | 0.00 | <u>40</u> |

| Map Key | DB | Company/Site Name | Address | Dir/Dist (m) | Elev diff (m) | Page Number |
|------------|-----|-------------------|---------------------------------------|--------------|------------------|----------------|
| <u>6</u> | EHS | | 3554 Innes Road Orléans ON K1C 1T1 | NNW/0.0 | 0.00 | <u>40</u> |

Executive Summary: Site Report Summary - Surrounding Properties

| Map Key | DB | Company/Site Name | Address | Dir/Dist (m) | Elev Diff (m) | Page Number |
|-------------|------|----------------------------------|--|--------------|------------------|----------------|
| <u>2</u> | EHS | | 3574 Innes Road Orléans ON K1C 1T1 | N/14.2 | 0.00 | <u>41</u> |
| <u>3</u> | RSC | GIBSON PATTERSON | 270 LAMARCHE AVENUE, OTTAWA, ON K1C 1T1 Ottawa ON | W/74.8 | 0.00 | <u>41</u> |
| <u>7</u> | wwis | | lot 5 con 3 ON <i>Well ID</i> : 1510729 | W/105.7 | 0.00 | <u>42</u> |
| <u>8</u> . | wwis | | lot 5 con 3 ON <i>Well ID</i> : 1501413 | N/34.0 | 0.00 | <u>45</u> |
| <u>9</u> | ECA | Halo Car Wash Inc. | 3604 Innes Road Ottawa ON K0C 1T0 | NNE/102.9 | 0.00 | <u>47</u> |
| <u>10</u> | wwis | | 3490 INNIS RD lot 5 con 3 ON Well ID: 7317817 | S/43.9 | -1.00 | <u>47</u> |
| <u>11</u> . | EHS | | 3604 Innes Road Orléans ON K1C 1T1 | NE/111.5 | 0.20 | <u>49</u> |
| <u>12</u> · | wwis | | 3604 innes road lot 4 con 3 Ottawa ON Well ID: 7347161 | NNE/109.5 | 0.00 | <u>50</u> |
| <u>13</u> | wwis | | lot 5 con 3 ON <i>Well ID:</i> 1501406 | N/64.9 | 0.00 | <u>51</u> |
| <u>14</u> | wwis | | lot 5 con 2 ON <i>Well ID:</i> 1501215 | NNW/30.1 | 0.00 | <u>54</u> |
| <u>15</u> | ECA | Caivan (Orleans Village) Limited | 3490 Innes Rd Ottawa ON K2H 1B2 | WNW/91.1 | 0.00 | <u>56</u> |
| <u>15</u> | EASR | TAGGART CONSTRUCTION LIMITED | 3490 Innes RD Orleans ON K1C 1T1 | WNW/91.1 | 0.00 | <u>56</u> |

| Map Key | DB | Company/Site Name | Address | Dir/Dist (m) | Elev Diff (m) | Page Number |
|------------|------|----------------------------------|---|--------------|------------------|----------------|
| <u>15</u> | ECA | Caivan (Orleans Village) Limited | 3490 Innes Rd Ottawa ON K2H 1B2 | WNW/91.1 | 0.00 | <u>56</u> |
| <u>16</u> | wwis | | lot 5 con 2 ON Well ID: 1501216 | NNW/29.7 | 0.00 | <u>57</u> |
| <u>17</u> | wwis | | lot 5 con 2 ON <i>Well ID</i> : 1501224 | NW/45.9 | 0.00 | <u>59</u> |
| <u>18</u> | wwis | | lot 5 con 2 ON Well ID: 1501200 | NNW/37.5 | 0.00 | <u>61</u> |
| <u>19</u> | BORE | | ON | NNW/37.7 | 0.00 | <u>64</u> |
| <u>20</u> | wwis | | lot 5 con 2 ON | N/52.6 | 0.00 | <u>65</u> |
| <u>21</u> | wwis | | Well ID: 1501201 lot 5 con 3 ON | NNE/109.6 | 0.00 | <u>68</u> |
| <u>22</u> | wwis | | Well ID: 1501414 3636 INNES ROAD OTTAWA ON | ESE/138.2 | -0.20 | <u>70</u> |
| <u>23</u> | BORE | | Well ID: 7265309 ON | WSW/194.3 | -1.00 | <u>73</u> |
| <u>24</u> | wwis | | lot 5 con 2 ON | WNW/85.3 | 0.00 | <u>74</u> |
| <u>25</u> | EHS | | Well ID: 1501219 PE4288 - 3484 Innes Road Orléans ON K1C 1T1 | W/153.5 | 0.00 | <u>77</u> |
| <u>26</u> | BORE | | ON | NW/71.0 | 0.00 | <u>77</u> |
| <u>27</u> | EHS | | 2305 Page Rd Ottawa ON K1W 1H3 | WSW/199.3 | 0.00 | <u>78</u> |

| Map Key | DB | Company/Site Name | Address | Dir/Dist (m) | Elev Diff (m) | Page Number |
|------------|------|-----------------------|--|--------------|------------------|----------------|
| <u>28</u> | wwis | | lot 4 con 3 ON Well ID: 1501408 | NNE/137.0 | 1.03 | <u>79</u> |
| <u>29</u> | wwis | | lot 4 con 3 ON Well ID: 1518180 | N/95.0 | 0.00 | <u>81</u> |
| <u>30</u> | PINC | JEANNINE T KNIGHTON | 2305 PAGE RD,,OTTAWA,ON,K1W 1H3, CA ON | W/188.2 | 0.00 | <u>84</u> |
| <u>30</u> | EHS | | 2305 Pagé Road Orléans ON K1W 1H3 | W/188.2 | 0.00 | <u>84</u> |
| <u>30</u> | PINC | PIPELINE HIT - 1 1/4" | 2305 PAGE RD,,ORLÉANS,ON,K1W 1H3, CA ON | W/188.2 | 0.00 | <u>84</u> |
| <u>30</u> | EHS | | 2305 Pagé Road Orléans ON K1W 1H3 | W/188.2 | 0.00 | <u>85</u> |
| <u>31</u> | wwis | | lot 5 con 2 ON <i>Well ID</i> : 1501218 | WNW/106.1 | 0.00 | <u>85</u> |
| <u>32</u> | EHS | | 3636 Innes Rd Ottawa ON K1C1T1 | ENE/217.3 | 1.00 | <u>88</u> |
| <u>33</u> | WWIS | | lot 5 con 2 ON <i>Well ID:</i> 1501227 | NNE/124.7 | 0.00 | <u>88</u> |
| <u>34</u> | EHS | | 3493 and 3497 Innes road Orléans ON K1C 1T1 | WNW/124.4 | 0.00 | <u>90</u> |
| <u>34</u> | EHS | | 3493 and 3497 Innes road Orléans ON K1C 1T1 | WNW/124.4 | 0.00 | <u>91</u> |
| <u>34</u> | EHS | | 3493 and 3497 Innes road Orléans ON K1C 1T1 | WNW/124.4 | 0.00 | <u>91</u> |

| Map Key | DB | Company/Site Name | Address | Dir/Dist (m) | Elev Diff (m) | Page Number |
|------------|------|------------------------|--|--------------|------------------|----------------|
| <u>34</u> | EHS | | 3493 and 3497 Innes road Orléans ON K1C 1T1 | WNW/124.4 | 0.00 | <u>91</u> |
| <u>34</u> | EHS | | 3493 and 3497 Innes road Orléans ON K1C 1T1 | WNW/124.4 | 0.00 | <u>91</u> |
| <u>34</u> | EHS | | 3493 and 3497 Innes road Orléans ON K1C 1T1 | WNW/124.4 | 0.00 | <u>92</u> |
| <u>35</u> | wwis | | lot 5 con 2 ON <i>Well ID:</i> 1501220 | W/168.8 | 0.00 | 92 |
| <u>36</u> | BORE | | ON | W/168.7 | 0.00 | <u>94</u> |
| <u>37</u> | GEN | BELL CANADA | 3605 INNIS ROAD CUMBERLAND TWP. ON K1C 1T1 | N/135.3 | 0.00 | <u>95</u> |
| <u>37</u> | GEN | BELL (OUT OF BUSINESS) | 3605 INNIS ROAD CUMBERLAND TWP. ON K1C 1T1 | N/135.3 | 0.00 | <u>95</u> |
| <u>37</u> | GEN | BELL CANADA | 3605 INNIS ORLEANS ON K1C 1T1 | N/135.3 | 0.00 | <u>96</u> |
| <u>37</u> | DTNK | Bell Canada | Innis Rd 3605, Orleans ON ORLEANS ON | N/135.3 | 0.00 | <u>96</u> |
| <u>37</u> | CA | Bell Canada | 3605 Innes Road Ottawa ON K1C 1T1 | N/135.3 | 0.00 | <u>96</u> |
| <u>37</u> | CFOT | BELL CANADA | 3605 INNES RD OTTAWA K1C 1T1 ON CA ON | N/135.3 | 0.00 | <u>97</u> |
| <u>37</u> | ECA | Bell Canada | 3605 Innes Road Ottawa ON K1C 1T1 | N/135.3 | 0.00 | <u>97</u> |
| <u>37</u> | FST | BELL CANADA | 3605 INNES RD OTTAWA K1C 1T1 ON CA ON | N/135.3 | 0.00 | <u>97</u> |

| Map Key | DB | Company/Site Name | Address | Dir/Dist (m) | Elev Diff (m) | Page Number |
|------------|------|--|--|--------------|------------------|----------------|
| <u>37</u> | GEN | Bell | 3605 Innes Rd Orleans ON K1C 1T1 | N/135.3 | 0.00 | <u>98</u> |
| <u>38</u> | wwis | | lot 4 con 3 ON Well ID: 1501405 | NE/199.1 | 1.00 | 98 |
| <u>39</u> | wwis | | lot 5 con 3 ON <i>Well ID:</i> 1513947 | SW/229.9 | -1.00 | <u>100</u> |
| <u>40</u> | wwis | | lot 5 con 3 ON <i>Well ID:</i> 1501416 | SW/232.2 | -1.00 | <u>103</u> |
| <u>41</u> | wwis | | 3636 INNES ROAD OTTAWA ON Well ID: 7265308 | E/213.3 | -1.08 | <u>106</u> |
| <u>42</u> | GEN | BUILDERS WAREHOUSE LECHANTIER | 3636 INNES RD., ORLEANS GLOUCESTER ON K1C 1T1 | NE/240.8 | 1.00 | 109 |
| <u>42</u> | GEN | BUILDERS WAREHOUSE INC., THE 06-237 | 3636 INNES RD., ORLEANS GLOUCESTER ON K1C 1T1 | NE/240.8 | 1.00 | 109 |
| 42 | GEN | BUILDERS WAREHOUSE INC., THE | 3636 INNES ROAD GLOUCESTER ON K1C 1T1 | NE/240.8 | 1.00 | 109 |
| 42 | PES | THE BUILDERS WAREHOUSE INC | 3636 INNES ROAD ORLEANS ON K1C 1T1 | NE/240.8 | 1.00 | <u>110</u> |
| <u>42</u> | SCT | BMR/Builder's Warehouse | 3636 Innes Rd Orléans ON K1C 1T1 | NE/240.8 | 1.00 | <u>110</u> |
| <u>42</u> | PES | THE BUILDERS WAREHOUSE INC | 3636 INNES ROAD ORLEANS ON K1C 1T1 | NE/240.8 | 1.00 | <u>111</u> |
| <u>42</u> | PES | THE BUILDERS WAREHOUSE INC | 3636 INNES ROAD ORLEANS ON K1C 1T1 | NE/240.8 | 1.00 | <u>111</u> |
| 42 | GEN | The Builder's Warehouse inc | 3636 Innes Rd. Orleans ON | NE/240.8 | 1.00 | <u>111</u> |

| Map Key | DB | Company/Site Name | Address | Dir/Dist (m) | Elev Diff (m) | Page Number |
|------------|------|---|--|--------------|------------------|----------------|
| <u>42</u> | PES | THE BUILDERS WAREHOUSE INC | 3636 INNES ROAD ORLEANS ON K1C1T1 | NE/240.8 | 1.00 | 112 |
| <u>42</u> | GEN | 7577010 Can Inc | 3636 Innes Rd Orleans ON K1C 1T1 | NE/240.8 | 1.00 | 112 |
| <u>42</u> | GEN | 7577010 Can Inc | 3636 Innes Rd Orleans ON K1C 1T1 | NE/240.8 | 1.00 | 112 |
| <u>42</u> | GEN | 7577010 Can Inc | 3636 Innes Rd Orleans ON K1C 1T1 | NE/240.8 | 1.00 | <u>113</u> |
| <u>42</u> | GEN | The Builder's Warehouse inc | 3636 Innes Rd. Orleans ON K1C-1T1 | NE/240.8 | 1.00 | <u>113</u> |
| <u>42</u> | PES | GESTION BMR INC. O/A BUILDER'S WAREHOUSE/7577010 CANADA INC. | 3636 INNES RD ORLEANS ON K1C1T1 | NE/240.8 | 1.00 | 113 |
| <u>42</u> | PES | BUILDER'S WAREHOUSE | 3636 INNES ROAD, . R. #2 ORLEANS ON K1C1T1 | NE/240.8 | 1.00 | 114 |
| <u>43</u> | WWIS | | 3636 Innes Rd Orleans ON Well ID: 7343048 | ESE/173.8 | -1.00 | 114 |
| <u>44</u> | WWIS | | 3604 INNEG RD lot 4 con 3 ON Well ID: 7341999 | E/227.9 | 0.00 | 117 |
| <u>45</u> | PRT | 977998 ONTARIO LTD | 3469 INNES RD GLOUCESTER ON K1C1T1 | W/202.6 | 1.00 | 118 |
| <u>45</u> | PRT | 977998 ONTARIO LTD | 3469 INNES RD GLOUCESTER ON K1C1T1 | W/202.6 | 1.00 | 118 |
| <u>45</u> | SPL | CANADIAN WASTE SERVICES | BEHIND 3469 INNES ROAD. MOTOR VEHICLE (OPERATING FLUID) OTTAWA CITY ON K1C 1T1 | W/202.6 | 1.00 | <u>118</u> |

| Map Key | DB | Company/Site Name | Address | Dir/Dist (m) | Elev Diff (m) | Page Number |
|------------|------|--|---|--------------|------------------|----------------|
| <u>45</u> | GEN | INNES VETERNIARY CLINIC 21-555 | 3469 INNES ROAD, BAY NO. 7 GLOUCESTER ON K1C 1T1 | W/202.6 | 1.00 | <u>119</u> |
| <u>45</u> | GEN | INNES VETERNIARY CLINIC | 3469 INNES ROAD BAY NO. 7 GLOUCESTER ON K1C 1T1 | W/202.6 | 1.00 | <u>119</u> |
| <u>45</u> | GEN | INNES VETERNIARY CLINIC | 3469 INNES ROAD OTTAWA ON K1C 1T1 | W/202.6 | 1.00 | <u>119</u> |
| <u>45</u> | FSTH | 977998 ONTARIO LTD C/0 PRONTO FOOD MART | 3469 INNES RD RR 2 ORLEANS ON K1C 1T1 | W/202.6 | 1.00 | <u>119</u> |
| <u>45</u> | FSTH | 977998 ONTARIO LTD C/0 PRONTO FOOD MART | 3469 INNES RD RR 2 ORLEANS ON K1C 1T1 | W/202.6 | 1.00 | <u>120</u> |
| <u>45</u> | SPL | | 3469 Innes Road Ottawa ON K1C 1T1 | W/202.6 | 1.00 | 120 |
| <u>45</u> | GEN | INNES ROAD ANIMAL HOSPITAL | 3469 INNES ROAD OTTAWA ON K1C 1T1 | W/202.6 | 1.00 | 121 |
| <u>45</u> | GEN | INNES ROAD ANIMAL HOSPITAL | 3469 INNES ROAD OTTAWA ON K1C 1T1 | W/202.6 | 1.00 | 121 |
| <u>45</u> | GEN | INNES ROAD ANIMAL HOSPITAL | 3469 INNES ROAD OTTAWA ON K1C 1T1 | W/202.6 | 1.00 | <u>121</u> |
| <u>45</u> | FST | 2339401 ONTARIO INC | 3469 INNES RD RR 2 ORLÉANS K1C 1T1 ON CA ON | W/202.6 | 1.00 | 122 |
| <u>45</u> | FST | 2339401 ONTARIO INC | 3469 INNES RD RR 2 ORLÉANS K1C 1T1 ON CA ON | W/202.6 | 1.00 | 122 |
| <u>45</u> | FST | 2339401 ONTARIO INC | 3469 INNES RD RR 2 ORLÉANS K1C 1T1 ON CA ON | W/202.6 | 1.00 | 123 |
| <u>45</u> | GEN | INNES ROAD ANIMAL HOSPITAL | 3469 INNES ROAD OTTAWA ON K1C 1T1 | W/202.6 | 1.00 | 123 |

| Map Key | DB | Company/Site Name | Address | Dir/Dist (m) | Elev Diff (m) | Page Number |
|------------|------|-------------------------------|---|--------------|------------------|----------------|
| <u>45</u> | GEN | INNES ROAD ANIMAL HOSPITAL | 3469 INNES ROAD OTTAWA ON | W/202.6 | 1.00 | 124 |
| <u>45</u> | FST | 2339401 ONTARIO INC | 3469 INNES RD RR 2 ORLÉANS K1C 1T1 ON CA ON | W/202.6 | 1.00 | 124 |
| <u>45</u> | FST | 2339401 ONTARIO INC | 3469 INNES RD RR 2 ORLÉANS K1C 1T1 ON CA ON | W/202.6 | 1.00 | <u>125</u> |
| <u>45</u> | GEN | INNES ROAD ANIMAL HOSPITAL | 3469 INNES ROAD OTTAWA ON K1C 1T1 | W/202.6 | 1.00 | 125 |
| <u>45</u> | GEN | INNES ROAD ANIMAL HOSPITAL | 3469 INNES ROAD OTTAWA ON K1C 1T1 | W/202.6 | 1.00 | <u>125</u> |
| <u>45</u> | GEN | INNES ROAD ANIMAL HOSPITAL | 3469 INNES ROAD OTTAWA ON K1C 1T1 | W/202.6 | 1.00 | <u>126</u> |
| <u>45</u> | GEN | INNES ROAD ANIMAL HOSPITAL | 3469 INNES ROAD OTTAWA ON K1C 1T1 | W/202.6 | 1.00 | <u>126</u> |
| <u>45</u> | GEN | INNES ROAD ANIMAL HOSPITAL | 3469 INNES ROAD OTTAWA ON K1C 1T1 | W/202.6 | 1.00 | 126 |
| <u>45</u> | DTNK | 2339401 ONTARIO INC | 3469 INNES RD RR 2 ORLEANS K1C 1T1 ON CA ON | W/202.6 | 1.00 | <u>126</u> |
| <u>45</u> | DTNK | 2339401 ONTARIO INC | 3469 INNES RD RR 2 ORLEANS K1C 1T1 ON CA ON | W/202.6 | 1.00 | 127 |
| <u>45</u> | DTNK | 2339401 ONTARIO INC | 3469 INNES RD RR 2 ORLEANS K1C 1T1 ON CA ON | W/202.6 | 1.00 | 127 |
| <u>45</u> | FST | | 3469 INNES RD GLOUCESTER ON K1C 1T1 | W/202.6 | 1.00 | 127 |

| Map Key | DB | Company/Site Name | Address | Dir/Dist (m) | Elev Diff (m) | Page Number |
|------------|------|---|--|--------------|------------------|----------------|
| <u>45</u> | GEN | INNES ROAD ANIMAL HOSPITAL | 3469 INNES ROAD OTTAWA ON K1C 1T1 | W/202.6 | 1.00 | <u>127</u> |
| <u>46</u> | CA | TOM PYNN/JACQUELINE LOCKE-PT. LOT 5,CON3 | PAGE RD./INNES RD. GLOUCESTER CITY ON | W/234.2 | 1.00 | <u>127</u> |
| <u>46</u> | CA | R.M. OF OTTAWA-CARLETON | INNES RD. PAGE RD. GLOUCESTER CITY ON | W/234.2 | 1.00 | <u>128</u> |
| <u>46</u> | CA | GLOUCESTER CITY | PAGE RD./INNES RD. GLOUCESTER CITY ON | W/234.2 | 1.00 | <u>128</u> |
| <u>47</u> | CA | GLOUCESTER CITY - SILVERBIRCH RD. | PAGE RD./INNES RD./BUTTONFIELD GLOUCESTER CITY ON | W/234.2 | 1.00 | <u>128</u> |
| <u>47</u> | CA | GLOUCESTER CITY | PAGE RD./INNES RD./MEADOWGLEN GLOUCESTER CITY ON | W/234.2 | 1.00 | 129 |
| 48 | EHS | | 3490 Innes Road Ottawa ON | SSE/136.7 | -2.00 | 129 |
| <u>49</u> | wwis | | lot 5 con 2 ON Well ID: 1501229 | WNW/196.6 | 1.00 | 129 |
| <u>50</u> | wwis | | lot 5 con 2 ON Well ID: 1510714 | WNW/206.5 | 1.00 | <u>132</u> |
| <u>51</u> | wwis | | lot 5 con 2 ON Well ID: 1510715 | WNW/215.3 | 1.00 | <u>135</u> |
| <u>52</u> | wwis | | lot 5 con 2 ON Well ID: 1501209 | N/187.0 | 0.00 | <u>138</u> |
| <u>53</u> | BORE | | Well ID: 1501209 | N/187.2 | 0.00 | 141 |
| <u>54</u> | EHS | | 2248 Boyer Road Ottawa ON K1C 1R4 | N/183.7 | 0.00 | <u>142</u> |

| Map Key | DB | Company/Site Name | Address | Dir/Dist (m) | Elev Diff (m) | Page Number |
|------------|------|-------------------|------------------------------|--------------|------------------|----------------|
| <u>55</u> | WWIS | | 3636 INNES ROAD OTTAWA ON | E/242.9 | -0.28 | <u>142</u> |
| | | | Well ID: 7265307 | | | |
| <u>56</u> | WWIS | | lot 5 con 3 ON | SSW/238.2 | -2.00 | <u>145</u> |
| | | | Well ID: 1510697 | | | |
| <u>57</u> | BORE | | ON | SSW/238.7 | -2.00 | <u>148</u> |

Executive Summary: Summary By Data Source

BORE - Borehole

A search of the BORE database, dated 1875-Jul 2018 has found that there are 7 BORE site(s) within approximately 0.25 kilometers of the project property.

| Site | Address | Distance (m) | Map Key |
|------|---------|--------------|-----------|
| | ON | 0.0 | <u>5</u> |
| | ON | 37.7 | <u>19</u> |
| | ON | 194.3 | <u>23</u> |
| | ON | 71.0 | <u>26</u> |
| | ON | 168.7 | <u>36</u> |
| | ON | 187.2 | <u>53</u> |
| | ON | 238.7 | <u>57</u> |

CA - Certificates of Approval

A search of the CA database, dated 1985-Oct 30, 2011* has found that there are 6 CA site(s) within approximately 0.25 kilometers of the project property.

| <u>Site</u> | <u>Address</u> | Distance (m) | <u>Map Key</u> |
|-------------|--------------------------------------|--------------|----------------|
| Bell Canada | 3605 Innes Road Ottawa ON K1C 1T1 | 135.3 | <u>37</u> |

| Site | <u>Address</u> | Distance (m) | <u>Map Key</u> |
|---|--|--------------|----------------|
| R.M. OF OTTAWA-CARLETON | INNES RD. PAGE RD. GLOUCESTER CITY ON | 234.2 | <u>46</u> |
| TOM PYNN/JACQUELINE LOCKE-PT. LOT 5,CON3 | PAGE RD./INNES RD. GLOUCESTER CITY ON | 234.2 | <u>46</u> |
| GLOUCESTER CITY | PAGE RD./INNES RD. GLOUCESTER CITY ON | 234.2 | <u>46</u> |
| GLOUCESTER CITY | PAGE RD./INNES RD./MEADOWGLEN GLOUCESTER CITY ON | 234.2 | <u>47</u> |
| GLOUCESTER CITY - SILVERBIRCH RD. | PAGE RD./INNES RD./BUTTONFIELD GLOUCESTER CITY ON | 234.2 | <u>47</u> |

<u>CFOT</u> - Commercial Fuel Oil Tanks

A search of the CFOT database, dated May 31, 2021 has found that there are 1 CFOT site(s) within approximately 0.25 kilometers of the project property.

| <u>Site</u> | <u>Address</u> | Distance (m) | <u>Map Key</u> |
|-------------|--|--------------|----------------|
| BELL CANADA | 3605 INNES RD OTTAWA K1C 1T1 ON CA ON | 135.3 | <u>37</u> |

DTNK - Delisted Fuel Tanks

A search of the DTNK database, dated May 31, 2021 has found that there are 4 DTNK site(s) within approximately 0.25 kilometers of the project property.

| <u>Site</u> | <u>Address</u> | Distance (m) | Map Key |
|---------------------|---|--------------|-----------|
| Bell Canada | Innis Rd 3605, Orleans ON ORLEANS ON | 135.3 | <u>37</u> |
| 2339401 ONTARIO INC | 3469 INNES RD RR 2 ORLEANS K1C 1T1 ON CA ON | 202.6 | <u>45</u> |

| <u>Site</u> | <u>Address</u> | Distance (m) | <u>Map Key</u> |
|---------------------|---|--------------|----------------|
| 2339401 ONTARIO INC | 3469 INNES RD RR 2 ORLEANS K1C 1T1 ON CA ON | 202.6 | <u>45</u> |
| 2339401 ONTARIO INC | 3469 INNES RD RR 2 ORLEANS K1C 1T1 ON CA ON | 202.6 | <u>45</u> |

EASR - Environmental Activity and Sector Registry

A search of the EASR database, dated Oct 2011- Nov 30, 2021 has found that there are 1 EASR site(s) within approximately 0.25 kilometers of the project property.

| <u>Site</u> | <u>Address</u> | <u>Distance (m)</u> | <u>Map Key</u> |
|------------------------------|-------------------------------------|---------------------|----------------|
| TAGGART CONSTRUCTION LIMITED | 3490 Innes RD Orleans ON K1C 1T1 | 91.1 | <u>15</u> |

ECA - Environmental Compliance Approval

A search of the ECA database, dated Oct 2011- Nov 30, 2021 has found that there are 4 ECA site(s) within approximately 0.25 kilometers of the project property.

| Site Halo Car Wash Inc. | Address 3604 Innes Road Ottawa ON K0C 1T0 | Distance (m) 102.9 | Map Key 9 |
|----------------------------------|---|------------------------------|--------------|
| Caivan (Orleans Village) Limited | 3490 Innes Rd Ottawa ON K2H 1B2 | 91.1 | <u>15</u> |
| Caivan (Orleans Village) Limited | 3490 Innes Rd Ottawa ON K2H 1B2 | 91.1 | <u>15</u> |
| Bell Canada | 3605 Innes Road Ottawa ON K1C 1T1 | 135.3 | <u>37</u> |

EHS - ERIS Historical Searches

A search of the EHS database, dated 1999-Nov 30, 2021 has found that there are 21 EHS site(s) within approximately 0.25 kilometers of the project property.

| <u>Site</u> | Address 3574 Innes Road Orléans ON K1C 1T1 | <u>Distance (m)</u> 14.2 | Map Key 2 |
|-------------|--|-----------------------------|--------------|
| | 3554 Innes Road Orléans ON K1C 1T1 | 0.0 | <u>6</u> |
| | 3554 Innes Road Orléans ON K1C 1T1 | 0.0 | <u>6</u> |
| | 3554 Innes Road Orléans ON K1C 1T1 | 0.0 | <u>6</u> |
| | 3554 Innes Road Orléans ON K1C 1T1 | 0.0 | <u>6</u> |
| | 3554 Innes Road Orléans ON K1C 1T1 | 0.0 | <u>6</u> |
| | 3554 Innes Road Orléans ON K1C 1T1 | 0.0 | <u>6</u> |
| | 3604 Innes Road Orléans ON K1C 1T1 | 111.5 | <u>11</u> |
| | PE4288 - 3484 Innes Road Orléans ON K1C 1T1 | 153.5 | <u>25</u> |
| | 2305 Page Rd Ottawa ON K1W 1H3 | 199.3 | <u>27</u> |
| | 2305 Pagé Road Orléans ON K1W 1H3 | 188.2 | <u>30</u> |

| Site | <u>Address</u> | Distance (m) | Map Key |
|------|--|--------------|-----------|
| | 2305 Pagé Road Orléans ON K1W 1H3 | 188.2 | <u>30</u> |
| | 3636 Innes Rd Ottawa ON K1C1T1 | 217.3 | <u>32</u> |
| | 3493 and 3497 Innes road Orléans ON K1C 1T1 | 124.4 | <u>34</u> |
| | 3493 and 3497 Innes road Orléans ON K1C 1T1 | 124.4 | <u>34</u> |
| | 3493 and 3497 Innes road Orléans ON K1C 1T1 | 124.4 | <u>34</u> |
| | 3493 and 3497 Innes road Orléans ON K1C 1T1 | 124.4 | <u>34</u> |
| | 3493 and 3497 Innes road Orléans ON K1C 1T1 | 124.4 | <u>34</u> |
| | 3493 and 3497 Innes road Orléans ON K1C 1T1 | 124.4 | <u>34</u> |
| | 3490 Innes Road Ottawa ON | 136.7 | <u>48</u> |
| | 2248 Boyer Road Ottawa ON K1C 1R4 | 183.7 | <u>54</u> |

FST - Fuel Storage Tank

A search of the FST database, dated May 31, 2021 has found that there are 7 FST site(s) within approximately 0.25 kilometers of the project property.

| Site BELL CANADA | Address 3605 INNES RD OTTAWA K1C 1T1 ON CA ON | <u>Distance (m)</u> 135.3 | <u>Map Key</u> <u>37</u> |
|---------------------|---|------------------------------|-----------------------------|
| 2339401 ONTARIO INC | 3469 INNES RD RR 2 ORLÉANS K1C 1T1 ON CA ON | 202.6 | <u>45</u> |
| 2339401 ONTARIO INC | 3469 INNES RD RR 2 ORLÉANS K1C 1T1 ON CA ON | 202.6 | <u>45</u> |
| 2339401 ONTARIO INC | 3469 INNES RD RR 2 ORLÉANS K1C 1T1 ON CA ON | 202.6 | <u>45</u> |
| | 3469 INNES RD GLOUCESTER ON K1C 1T1 | 202.6 | <u>45</u> |
| 2339401 ONTARIO INC | 3469 INNES RD RR 2 ORLÉANS K1C 1T1 ON CA ON | 202.6 | <u>45</u> |
| 2339401 ONTARIO INC | 3469 INNES RD RR 2 ORLÉANS K1C 1T1 ON CA ON | 202.6 | <u>45</u> |

FSTH - Fuel Storage Tank - Historic

A search of the FSTH database, dated Pre-Jan 2010* has found that there are 2 FSTH site(s) within approximately 0.25 kilometers of the project property.

| <u>Site</u> | <u>Address</u> | Distance (m) | Map Key |
|--|--|--------------|-----------|
| 977998 ONTARIO LTD C/0 PRONTO FOOD MART | 3469 INNES RD RR 2 ORLEANS ON K1C 1T1 | 202.6 | <u>45</u> |
| 977998 ONTARIO LTD C/0 PRONTO FOOD MART | 3469 INNES RD RR 2 ORLEANS ON K1C 1T1 | 202.6 | <u>45</u> |

GEN - Ontario Regulation 347 Waste Generators Summary

A search of the GEN database, dated 1986-Nov 30, 2021 has found that there are 26 GEN site(s) within approximately 0.25 kilometers of the project property.

| Site BELL CANADA | Address 3605 INNIS ROAD CUMBERLAND TWP. ON K1C 1T1 | Distance (m) 135.3 | <u>Map Key</u> <u>37</u> |
|-------------------------------------|--|------------------------------|-----------------------------|
| BELL CANADA | 3605 INNIS ORLEANS ON K1C 1T1 | 135.3 | <u>37</u> |
| Bell | 3605 Innes Rd Orleans ON K1C 1T1 | 135.3 | <u>37</u> |
| BELL (OUT OF BUSINESS) | 3605 INNIS ROAD CUMBERLAND TWP. ON K1C 1T1 | 135.3 | <u>37</u> |
| BUILDERS WAREHOUSE LECHANTIER | 3636 INNES RD., ORLEANS GLOUCESTER ON K1C 1T1 | 240.8 | <u>42</u> |
| BUILDERS WAREHOUSE INC., THE 06-237 | 3636 INNES RD., ORLEANS GLOUCESTER ON K1C 1T1 | 240.8 | <u>42</u> |
| BUILDERS WAREHOUSE INC., THE | 3636 INNES ROAD GLOUCESTER ON K1C 1T1 | 240.8 | <u>42</u> |
| The Builder's Warehouse inc | 3636 Innes Rd. Orleans ON | 240.8 | <u>42</u> |
| 7577010 Can Inc | 3636 Innes Rd Orleans ON K1C 1T1 | 240.8 | <u>42</u> |
| 7577010 Can Inc | 3636 Innes Rd Orleans ON K1C 1T1 | 240.8 | <u>42</u> |
| 7577010 Can Inc | 3636 Innes Rd Orleans ON K1C 1T1 | 240.8 | <u>42</u> |

| Site | <u>Address</u> | Distance (m) | Map Key |
|--------------------------------|---|--------------|-----------|
| The Builder's Warehouse inc | 3636 Innes Rd. Orleans ON K1C-1T1 | 240.8 | <u>42</u> |
| INNES ROAD ANIMAL HOSPITAL | 3469 INNES ROAD OTTAWA ON K1C 1T1 | 202.6 | <u>45</u> |
| INNES VETERNIARY CLINIC 21-555 | 3469 INNES ROAD, BAY NO. 7 GLOUCESTER ON K1C 1T1 | 202.6 | <u>45</u> |
| INNES VETERNIARY CLINIC | 3469 INNES ROAD BAY NO. 7 GLOUCESTER ON K1C 1T1 | 202.6 | <u>45</u> |
| INNES VETERNIARY CLINIC | 3469 INNES ROAD OTTAWA ON K1C 1T1 | 202.6 | <u>45</u> |
| INNES ROAD ANIMAL HOSPITAL | 3469 INNES ROAD OTTAWA ON K1C 1T1 | 202.6 | <u>45</u> |
| INNES ROAD ANIMAL HOSPITAL | 3469 INNES ROAD OTTAWA ON K1C 1T1 | 202.6 | <u>45</u> |
| INNES ROAD ANIMAL HOSPITAL | 3469 INNES ROAD OTTAWA ON K1C 1T1 | 202.6 | <u>45</u> |
| INNES ROAD ANIMAL HOSPITAL | 3469 INNES ROAD OTTAWA ON K1C 1T1 | 202.6 | <u>45</u> |
| INNES ROAD ANIMAL HOSPITAL | 3469 INNES ROAD OTTAWA ON | 202.6 | <u>45</u> |
| INNES ROAD ANIMAL HOSPITAL | 3469 INNES ROAD OTTAWA ON K1C 1T1 | 202.6 | <u>45</u> |

| <u>Site</u> | | <u>Address</u> | Distance (m) | <u>Map Key</u> |
|-------------|-------------------|--------------------------------------|--------------|----------------|
| INNES ROAI | O ANIMAL HOSPITAL | 3469 INNES ROAD OTTAWA ON K1C 1T1 | 202.6 | <u>45</u> |
| INNES ROAI | O ANIMAL HOSPITAL | 3469 INNES ROAD OTTAWA ON K1C 1T1 | 202.6 | <u>45</u> |
| INNES ROAI | O ANIMAL HOSPITAL | 3469 INNES ROAD OTTAWA ON K1C 1T1 | 202.6 | <u>45</u> |
| INNES ROAI | O ANIMAL HOSPITAL | 3469 INNES ROAD OTTAWA ON K1C 1T1 | 202.6 | <u>45</u> |

PES - Pesticide Register

A search of the PES database, dated Oct 2011- Nov 30, 2021 has found that there are 6 PES site(s) within approximately 0.25 kilometers of the project property.

| Site THE BUILDERS WAREHOUSE INC | Address 3636 INNES ROAD ORLEANS ON K1C 1T1 | Distance (m) 240.8 | <u>Map Key</u> <u>42</u> |
|---|---|-----------------------|-----------------------------|
| BUILDER'S WAREHOUSE | 3636 INNES ROAD, . R. #2 ORLEANS ON K1C1T1 | 240.8 | <u>42</u> |
| GESTION BMR INC. O/A BUILDER'S WAREHOUSE/7577010 CANADA INC. | 3636 INNES RD ORLEANS ON K1C1T1 | 240.8 | <u>42</u> |
| THE BUILDERS WAREHOUSE INC | 3636 INNES ROAD ORLEANS ON K1C1T1 | 240.8 | <u>42</u> |
| THE BUILDERS WAREHOUSE INC | 3636 INNES ROAD ORLEANS ON K1C 1T1 | 240.8 | <u>42</u> |
| THE BUILDERS WAREHOUSE INC | 3636 INNES ROAD ORLEANS ON K1C 1T1 | 240.8 | <u>42</u> |

Site Address Distance (m) Map Key

PINC - Pipeline Incidents

A search of the PINC database, dated May 31, 2021 has found that there are 2 PINC site(s) within approximately 0.25 kilometers of the project property.

| <u>Site</u> | <u>Address</u> | Distance (m) | <u>Map Key</u> |
|-----------------------|---|--------------|----------------|
| PIPELINE HIT - 1 1/4" | 2305 PAGE RD,,ORLÉANS,ON,K1W 1H3,CA ON | 188.2 | <u>30</u> |
| JEANNINE T KNIGHTON | 2305 PAGE RD,,OTTAWA,ON,K1W 1H3,CA ON | 188.2 | <u>30</u> |

PRT - Private and Retail Fuel Storage Tanks

A search of the PRT database, dated 1989-1996* has found that there are 2 PRT site(s) within approximately 0.25 kilometers of the project property.

| <u>Site</u> | <u>Address</u> | Distance (m) | Map Key |
|--------------------|---------------------------------------|--------------|-----------|
| 977998 ONTARIO LTD | 3469 INNES RD GLOUCESTER ON K1C1T1 | 202.6 | <u>45</u> |
| 977998 ONTARIO LTD | 3469 INNES RD GLOUCESTER ON K1C1T1 | 202.6 | <u>45</u> |

RSC - Record of Site Condition

A search of the RSC database, dated 1997-Sept 2001, Oct 2004-Dec 2021 has found that there are 2 RSC site(s) within approximately 0.25 kilometers of the project property.

| <u>Site</u> | <u>Address</u> | Distance (m) | <u>Map Key</u> |
|------------------|---|--------------|----------------|
| GIBSON PATTERSON | 275 LAMARCHE AVENUE, OTTAWA, ON K1C 1T1 Ottawa ON | 0.0 | 1 |
| GIBSON PATTERSON | 270 LAMARCHE AVENUE, OTTAWA, ON K1C 1T1 Ottawa ON | 74.8 | <u>3</u> |

Site Address Distance (m) Map Key

SCT - Scott's Manufacturing Directory

A search of the SCT database, dated 1992-Mar 2011* has found that there are 1 SCT site(s) within approximately 0.25 kilometers of the project property.

| <u>Site</u> | <u>Address</u> | Distance (m) | Map Key |
|-------------------------|-------------------------------------|--------------|-----------|
| BMR/Builder's Warehouse | 3636 Innes Rd Orléans ON K1C 1T1 | 240.8 | <u>42</u> |

SPL - Ontario Spills

A search of the SPL database, dated 1988-Sep 2020 has found that there are 2 SPL site(s) within approximately 0.25 kilometers of the project property.

| Site | <u>Address</u> | Distance (m) | <u>Map Key</u> |
|-------------------------|--|--------------|----------------|
| CANADIAN WASTE SERVICES | BEHIND 3469 INNES ROAD. MOTOR 202.6 VEHICLE (OPERATING FLUID) OTTAWA CITY ON K1C 1T1 | | <u>45</u> |
| | 3469 Innes Road Ottawa ON K1C 1T1 | 202.6 | <u>45</u> |

WWIS - Water Well Information System

A search of the WWIS database, dated Apr 30, 2021 has found that there are 31 WWIS site(s) within approximately 0.25 kilometers of the project property.

| <u>Site</u> | <u>Address</u> | Distance (m) | Map Key |
|-------------|-------------------------|--------------|----------|
| | lot 5 con 3 ON | 0.0 | <u>4</u> |
| | Well ID: 1501410 | | |
| | lot 5 con 3 ON | 105.7 | 7_ |
| | Well ID: 1510729 | | |
| | lot 5 con 3 ON | 34.0 | <u>8</u> |

| Site | Address Well ID: 1501413 | Distance (m) | Map Key |
|------|--|--------------|-----------|
| | 3490 INNIS RD lot 5 con 3 ON | 43.9 | <u>10</u> |
| | Well ID: 7317817 | | |
| | 3604 innes road lot 4 con 3 Ottawa ON | 109.5 | <u>12</u> |
| | Well ID: 7347161 | | |
| | lot 5 con 3 ON | 64.9 | <u>13</u> |
| | Well ID: 1501406 | | |
| | lot 5 con 2 ON | 30.1 | <u>14</u> |
| | Well ID: 1501215 | | |
| | lot 5 con 2 ON | 29.7 | <u>16</u> |
| | Well ID: 1501216 | | |
| | lot 5 con 2 ON | 45.9 | <u>17</u> |
| | Well ID: 1501224 | | |
| | lot 5 con 2 ON | 37.5 | <u>18</u> |
| | Well ID: 1501200 | | |
| | lot 5 con 2 ON | 52.6 | <u>20</u> |
| | Well ID: 1501201 | | |
| | lot 5 con 3 ON | 109.6 | <u>21</u> |
| | Well ID: 1501414 | | |
| | 3636 INNES ROAD OTTAWA ON | 138.2 | <u>22</u> |

Well ID: 7265309

Well ID: 1501219

85.3

<u>24</u>

Order No: 22011900082

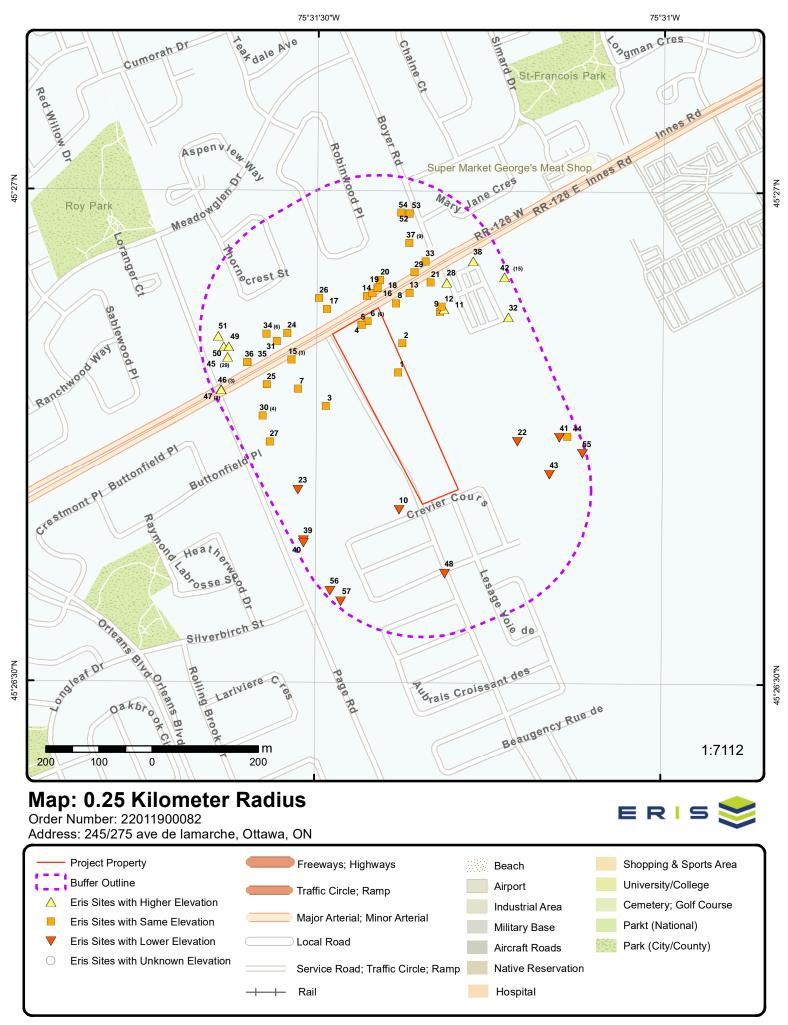
lot 5 con 2 ON


| _ | _ | | |
|---|---|----|--|
| c | - | ۱. | |
| | | | |

| <u>Address</u> | Distance (m) | Map Key |
|---------------------------------|--------------|-----------|
| lot 4 con 3 ON | 137.0 | <u>28</u> |
| Well ID: 1501408 | | |
| lot 4 con 3 ON | 95.0 | <u>29</u> |
| Well ID: 1518180 | | |
| lot 5 con 2 ON | 106.1 | <u>31</u> |
| Well ID: 1501218 | | |
| lot 5 con 2 ON | 124.7 | <u>33</u> |
| Well ID: 1501227 | | |
| lot 5 con 2 ON | 168.8 | <u>35</u> |
| Well ID: 1501220 | | |
| lot 4 con 3 ON | 199.1 | <u>38</u> |
| Well ID: 1501405 | | |
| lot 5 con 3 ON | 229.9 | <u>39</u> |
| Well ID: 1513947 | | |
| lot 5 con 3 ON | 232.2 | <u>40</u> |
| Well ID: 1501416 | | |
| 3636 INNES ROAD OTTAWA ON | 213.3 | <u>41</u> |
| Well ID: 7265308 | | |
| 3636 Innes Rd Orleans ON | 173.8 | <u>43</u> |
| Well ID: 7343048 | | |
| 3604 INNEG RD lot 4 con 3 ON | 227.9 | <u>44</u> |
| Well ID: 7341999 | | |
| lot 5 con 2 ON | 196.6 | <u>49</u> |

| Site | Address Well ID: 1501229 | Distance (m) | Map Key |
|------|---|--------------|-----------|
| | lot 5 con 2 ON | 206.5 | <u>50</u> |
| | Well ID: 1510714 | | |
| | lot 5 con 2 ON <i>Well ID</i> : 1510715 | 215.3 | <u>51</u> |
| | | | |
| | lot 5 con 2 ON | 187.0 | <u>52</u> |
| | Well ID: 1501209 | | |
| | 3636 INNES ROAD OTTAWA ON | 242.9 | <u>55</u> |
| | Well ID: 7265307 | | |
| | lot 5 con 3 ON | 238.2 | <u>56</u> |

Well ID: 1510697





Aerial Year: 2020

Source: ESRI World Imagery

Address: 245/275 ave de lamarche, Ottawa, ON

Order Number: 22011900082



Topographic Map

Address: 245/275 ave de lamarche, ON

Source: ESRI World Topographic Map

Order Number: 22011900082



Detail Report

| Мар Кеу | Numbe Record | | Direction/ Distance (m) | Elev/Diff (m) | Site | | DB |
|--|------------------------|--|-------------------------------|---|--|------------------------------|----|
| <u>1</u> 1 of | | N/0.0 | 88.9 / 0.00 | GIBSON PATTERSON 275 LAMARCHE AVENUE, OTTAWA, ON K1C 1T1 Ottawa ON | | RSC | |
| RSC ID: RA No: RSC Type: Curr Proper Ministry Dis Filing Date: Date Ack: Date Return Restoration Soil Type: Criteria: CPU Issued 1686: | trict: ed: Type: | 226598 Phase 1 I Commerc Ottawa D 2020/04/2 | cial District Office 20 | | Cert Date: Cert Prop Use No: Intended Prop Use: Qual Person Name: Stratified (Y/N): Audit (Y/N): Entire Leg Prop. (Y/N): Accuracy Estimate: Telephone: Fax: Email: | Residential TIM ROBERSTON | |
| Asmt Roll No | o <i>:</i> | | 0614600205029010 | 000 | | | |

Property Municipal Address:

275 LAMARCHE AVENUE, OTTAWA, ON K1C 1T1, 245 LAMARCHE AVENUE, OTTAWA, ON K1C 1T1

Mailing Address: Latitude & Latitude: UTM Coordinates: Consultant: Legal Desc:

Prop ID No (PIN):

Measurement Method: Applicable Standards:

RSC PDF: https://www.lrcsde.lrc.gov.on.ca/BFISWebPublic/pub/viewDocument.action?

attachmentId=125250&fileName=BROWNFIELDS-E.pdf

Document(s) Detail

Document Heading: Supporting Documents

Document Name: 04404-1854 and 04404-1855.pdf

Document Type: Copy of any deed(s), transfer(s) or other document(s)

04404-1855 (LT), 04404-1854 (LT)

Document Link: https://www.lrcsde.lrc.gov.on.ca/BFISWebPublic/pub/viewDocument.action?

attachmentId=125253&fileName=04404-1854+and+04404-1855.pdf

Document Heading: Supporting Documents

Document Name: PhaseOne.pdf

Document Type: Phase 1 Conceptual Site Model

Document Link: https://www.lrcsde.lrc.gov.on.ca/BFISWebPublic/pub/viewDocument.action?

attachmentId=127266&fileName=PhaseOne.pdf

Document Heading: Supporting Documents

Document Name:Current and Past Use Table - 245 and 275.pdfDocument Type:Table of Current and Past Property Use

Document Link: https://www.lrcsde.lrc.gov.on.ca/BFISWebPublic/pub/viewDocument.action?

attachmentId=125252&fileName=Current+and+Past+Use+Table+-+245+and+275.pdf

Order No: 22011900082

Document Heading: Supporting Documents

Document Name: Survey.pdf

Document Type: A Current plan of Survey

Map Key Number of Direction/ Elev/Diff Site DB
Records Distance (m) (m)

Document Link: https://www.lrcsde.lrc.gov.on.ca/BFISWebPublic/pub/viewDocument.action?

attachmentId=127265&fileName=Survey.pdf

Document Heading: Supporting Documents

Document Name: RSC Letter Blks 147-148 - 7 Feb 2020 - signed.pdf

Document Type: Lawyer's letter consisting of a legal description of the property

Document Link: https://www.lrcsde.lrc.gov.on.ca/BFISWebPublic/pub/viewDocument.action?

attachmentId=125247&fileName=RSC+Letter+Blks+147-148+-+7+Feb+2020+-+signed.pdf

4 1 of 1 NNW/0.0 88.9 / 0.00 lot 5 con 3 WWIS

Well ID: 1501410 Data Entry Status:

Construction Date: Data Src.

 Primary Water Use:
 Domestic
 Date Received:
 1/13/1954

 Sec. Water Use:
 0
 Selected Flag:
 True

 Final Well Status:
 Water Supply
 Abandonment Rec:

 Water Type:
 Contractor:
 1802

Water Type:Contractor:180Casing Material:Form Version:1Audit No:Owner:Tag:Street Name:

Tag: Street Name:
Construction County: OTTAWA
Method:

Elevation (m): Municipality: GLOUCESTER TOWNSHIP

Elevation Reliability: Site Info:

 Depth to Bedrock:
 Lot:
 005

 Well Depth:
 Concession:
 03

 Overburden/Bedrock:
 Concession Name:
 OF

Pump Rate:Easting NAD83:Static Water Level:Northing NAD83:Flowing (Y/N):Zone:Flow Rate:UTM Reliability:Clear/Cloudy:

PDF URL (Map): https://d2khazk8e83rdv.cloudfront.net/moe_mapping/downloads/2Water/Wells_pdfs/150\150\1410.pdf

Additional Detail(s) (Map)

 Well Completed Date:
 1953/11/27

 Year Completed:
 1953

 Depth (m):
 13.1064

 Latitude:
 45.4477212956805

 Longitude:
 -75.5239091518308

 Path:
 150\1501410.pdf

Bore Hole Information

Bore Hole ID: 10023453 **Elevation:** 92.130447

 DP2BR:
 6.00
 Elevrc:

 Spatial Status:
 Zone:
 18

 Spatial Status:
 Zone:
 18

 Code OB:
 r
 East83:
 459030.80

 Code OB Desc:
 Bedrock
 North83:
 5032822.00

Open Hole: Org CS:

 Cluster Kind:
 UTMRC:
 9

 Date Completed:
 27-Nov-1953 00:00:00
 UTMRC Desc:
 unknown UTM

Remarks: Location Method: p9

Elevrc Desc:

Location Source Date:
Improvement Location Source:
Improvement Location Method:

Source Revision Comment: Supplier Comment:

Overburden and Bedrock

Materials Interval

Formation ID: 930991766

Layer: 2

Color: General Color:

Mat1: 15

Most Common Material: LIMESTONE

Mat2: Mat2 Desc: Mat3: Mat3 Desc:

Formation Top Depth: 6.0
Formation End Depth: 43.0
Formation End Depth UOM: ft

Overburden and Bedrock

Materials Interval

Formation ID: 930991765

Layer:

Color:

General Color:

Mat1: 05
Most Common Material: CLAY

Mat2: 02 Mat2 Desc: TOPSOIL

Mat3: Mat3 Desc:

Formation Top Depth: 0.0 Formation End Depth: 6.0 Formation End Depth UOM: ft

Method of Construction & Well

<u>Use</u>

Method Construction ID: 961501410

Method Construction Code:

Method Construction: Diamond

Other Method Construction:

Pipe Information

Pipe ID: 10572023

Casing No:

Comment: Alt Name:

Construction Record - Casing

Casing ID: 930039790

Layer: 1
Material: 1

Open Hole or Material: STEEL

Depth From:
Depth To: 7
Casing Diameter: 2
Casing Diameter UOM: inch
Casing Depth UOM: ft

Construction Record - Casing

930039791 Casing ID:

Layer: 2 Material:

OPEN HOLE Open Hole or Material:

Depth From:

43 Depth To: Casing Diameter: 2 Casing Diameter UOM: inch ft Casing Depth UOM:

Results of Well Yield Testing

Pump Test ID: 991501410

Pump Set At:

Static Level: 7.0 17.0 Final Level After Pumping: Recommended Pump Depth:

Pumping Rate: 8.0 Flowing Rate:

Recommended Pump Rate:

Levels UOM: ft Rate UOM: **GPM** Water State After Test Code: Water State After Test: **CLEAR** Pumping Test Method:

Pumping Duration HR: Pumping Duration MIN:

Water Found Depth UOM:

Flowing: No

Water Details

933454117 Water ID:

Layer: 1 Kind Code: **FRESH** Kind: Water Found Depth: 40.0

5 1 of 1 NNW/0.0 88.9 / 0.00

ft

615227 Borehole ID:

OGF ID: 215516169

Status:

Borehole Type: Use: NOV-1953 Completion Date:

Static Water Level: 11.2 Primary Water Use:

Sec. Water Use:

Total Depth m: 13.1

Depth Ref: **Ground Surface**

Depth Elev: Drill Method:

92.4 Orig Ground Elev m:

Elev Reliabil Note:

DEM Ground Elev m: 92.1

Concession: Location D: Survey D: Comments:

Inclin FLG: No

SP Status: Initial Entry Surv Elev: No

Piezometer: No Primary Name:

Municipality: Lot:

ON

Township:

45.447723 Latitude DD: Longitude DD: -75.52391 UTM Zone: 18 Easting: 459031 Northing: 5032822

Location Accuracy:

Accuracy: Not Applicable **BORE**

Direction/ Elev/Diff Site DΒ Map Key Number of

Records Distance (m) (m)

Borehole Geology Stratum

Geology Stratum ID: 218400870 Mat Consistency: Top Depth: Material Moisture: **Bottom Depth:** 1.8 Material Texture: Material Color: Non Geo Mat Type: Clay Material 1: Geologic Formation: Material 2:

Geologic Group: Soil Material 3: Geologic Period: Material 4: Depositional Gen:

Gsc Material Description:

CLAY. Stratum Description:

Geology Stratum ID: 218400871 Mat Consistency: Top Depth: 1.8 Material Moisture: Bottom Depth: 13.1 Material Texture: White Material Color: Non Geo Mat Type: Limestone Material 1: Geologic Formation: Material 2: Geologic Group: Material 3: Geologic Period: Material 4: Depositional Gen:

Gsc Material Description:

LIMESTONE. 00040ROCK. WHITE. 00060 BEDROCK. 10DROCK. BEDROCK. BEDROCK. WAT **Note: Many Stratum Description:

records provided by the department have a truncated [Stratum Description] field.

Source

Source Type: Data Survey Source Appl: Spatial/Tabular

Source Orig: Geological Survey of Canada Source Iden: Source Date: 1956-1972 Scale or Res: Varies Confidence: NAD27 Horizontal:

Observatio: Verticalda: Mean Average Sea Level

Source Name: Urban Geology Automated Information System (UGAIS) Source Details: File: OTTAWA2.txt RecordID: 07735 NTS_Sheet:

Confiden 1:

Source List

Source Identifier: Horizontal Datum: NAD27

Source Type: Data Survey Mean Average Sea Level Vertical Datum: Source Date: 1956-1972 Projection Name: Universal Transverse Mercator

Scale or Resolution: Varies

Urban Geology Automated Information System (UGAIS) Source Name:

Geological Survey of Canada Source Originators:

1 of 6 NNW/0.0 88.9 / 0.00 3554 Innes Road 6 **EHS** Orléans ON K1C 1T1

20200103017 Order No: Nearest Intersection: Status: С Municipality:

Standard Report Client Prov/State: ON Report Type: Report Date: 08-JAN-20 .25 Search Radius (km):

Date Received: 03-JAN-20 X: -75.523763 Previous Site Name: Y: 45.4477849 Lot/Building Size:

Additional Info Ordered: Fire Insur. Maps and/or Site Plans; Topographic Maps; City Directory; Aerial Photos

NNW/0.0 88.9 / 0.00 3554 Innes Road 6 2 of 6 **EHS** Orléans ON K1C 1T1

Records Distance (m) (m)

 Order No:
 20200103017
 Nearest Intersection:

 Status:
 C
 Municipality:

Report Type:Standard ReportClient Prov/State:ONReport Date:08-JAN-20Search Radius (km):.25

 Date Received:
 03-JAN-20
 X:
 -75.523763

 Previous Site Name:
 Y:
 45.4477849

Lot/Building Size:

Additional Info Ordered: Fire Insur. Maps and/or Site Plans; Topographic Maps; City Directory; Aerial Photos

6 3 of 6 NNW/0.0 88.9 / 0.00 3554 Innes Road Orléans ON K1C 1T1

 Order No:
 20200103017
 Nearest Intersection:

 Status:
 C
 Municipality:

 Report Type:
 Standard Report
 Client Prov/State:
 ON

 Report Date:
 08-JAN-20
 Search Radius (km):
 .25

 Date Received:
 03-JAN-20
 X:
 -75.523763

 Previous Site Name:
 Y:
 45.4477849

Lot/Building Size:

Additional Info Ordered: Fire Insur. Maps and/or Site Plans; Topographic Maps; City Directory; Aerial Photos

6 4 of 6 NNW/0.0 88.9 / 0.00 3554 Innes Road Orléans ON K1C 1T1

 Order No:
 20200103017
 Nearest Intersection:

 Status:
 C
 Municipality:

 Report Type:
 Standard Report
 Client Prov/State:
 ON

 Report Date:
 08-JAN-20
 Search Radius (km):
 .25

 Date Received:
 03-JAN-20
 X:
 -75.523763

 Date Received:
 03-JAIN-20
 X:
 -73.523763

 Previous Site Name:
 Y:
 45.4477849

Lot/Building Size:

Additional Info Ordered: Fire Insur. Maps and/or Site Plans; Topographic Maps; City Directory; Aerial Photos

6 5 of 6 NNW/0.0 88.9 / 0.00 3554 Innes Road Orléans ON K1C 1T1

Order No:20200103017Nearest Intersection:Status:CMunicipality:

 Report Type:
 Standard Report
 Client Prov/State:
 ON

 Report Date:
 08-JAN-20
 Search Radius (km):
 .25

 Date Received:
 03-JAN-20
 X:
 -75.523763

 Date Received:
 03-JAN-20
 X:
 -75.523763

 Previous Site Name:
 Y:
 45.4477849

 Lot/Building Size:
 45.4477849

Additional Info Ordered: Fire Insur. Maps and/or Site Plans; Topographic Maps; City Directory; Aerial Photos

6 6 of 6 NNW/0.0 88.9 / 0.00 3554 Innes Road

EHS

Order No: 22011900082

Orléans ON K1C 1T1

Order No:20200103017Nearest Intersection:Status:CMunicipality:

 Report Type:
 Standard Report
 Client Prov/State:
 ON

 Report Date:
 08-JAN-20
 Search Radius (km):
 .25

 Date Received:
 03-JAN-20
 X:
 -75.523763

Previous Site Name: Y: 45.4477849
Lot/Building Size:

Additional Info Ordered: Fire Insur. Maps and/or Site Plans; Topographic Maps; City Directory; Aerial Photos

Records Distance (m) (m)

2 1 of 1 N/14.2 88.9 / 0.00 3574 Innes Road Orléans ON K1C 1T1

Order No:20190621312Nearest Intersection:Status:CMunicipality:

 Report Type:
 Standard Report
 Client Prov/State:
 TN

 Report Date:
 28-JUN-19
 Search Radius (km):
 .25

 Date Received:
 21-JUN-19
 X:
 -75.522932

 Previous Site Name:
 Y:
 45.447415

Lot/Building Size:

Additional Info Ordered: Fire Insur. Maps and/or Site Plans; Title Searches; City Directory; Aerial Photos

3 1 of 1 W/74.8 88.9 / 0.00 GIBSON PATTERSON RSC

270 LAMARCHE AVENUE, OTTAWA, ON K1C

1T1

Ottawa ON

RSC ID: 226597 Cert Date:

RA No: Cert Prop Use No:

RSC Type:Phase 1 RSCIntended Prop Use:ResidentialCurr Property Use:CommercialQual Person Name:TIM ROBERTSONMinistry District:Ottawa District OfficeStratified (Y/N):

Ministry District:Ottawa District OfficeStratified (Y/N):Filing Date:2020/04/20Audit (Y/N):

Date Ack:

Date Returned:

Restoration Type:

Entire Leg Prop. (Y/N):

Accuracy Estimate:

Telephone:

Soil Type: Fax: Criteria: Email:

CPU Issued Sect

1686:

 Asmt Roll No:
 0614600205029010000

 Prop ID No (PIN):
 04404-1857 (LT),

 04404-1856 (LT)
 04404-1856 (LT)

Property Municipal Address: 270 LAMARCHE AVENUE, OTTAWA, ON K1C 1T1, 240 LAMARCHE AVENUE, OTTAWA, ON K1C 1T1

Mailing Address: Latitude & Latitude: UTM Coordinates: Consultant: Legal Desc:

Measurement Method: Applicable Standards:

RSC PDF: https://www.lrcsde.lrc.gov.on.ca/BFISWebPublic/pub/viewDocument.action?

attachmentId=125242&fileName=BROWNFIELDS-E.pdf

Document(s) Detail

Document Heading: Supporting Documents

Document Name: Survey.pdf

Document Type: A Current plan of Survey

Document Link: https://www.lrcsde.lrc.gov.on.ca/BFISWebPublic/pub/viewDocument.action?

attachmentId=127241&fileName=Survey.pdf

Document Heading: Supporting Documents

Document Name: Phase One ESA CSM 240 and 270 Lamarche.pdf

Document Type: Phase 1 Conceptual Site Model

Document Link: https://www.lrcsde.lrc.gov.on.ca/BFISWebPublic/pub/viewDocument.action?

attachmentId=125238&fileName=Phase+One+ESA+CSM+240+and+270+Lamarche.pdf

Order No: 22011900082

Document Heading: Supporting Documents

Document Name: RSC Letter Blks 149-150 - 7 Feb 2020 - signed.pdf

Document Type: Lawyer's letter consisting of a legal description of the property

Document Link: https://www.lrcsde.lrc.gov.on.ca/BFISWebPublic/pub/viewDocument.action?

Records Distance (m) (m)

attachmentId=125237&fileName=RSC+Letter+Blks+149-150+-+7+Feb+2020+-+signed.pdf

Document Heading: Document Name:Supporting Documents
04404-combined.pdf

Document Type: Copy of any deed(s), transfer(s) or other document(s)

Document Link: https://www.lrcsde.lrc.gov.on.ca/BFISWebPublic/pub/viewDocument.action?

attachmentId=125241&fileName=04404-combined.pdf

Document Heading: Supporting Documents

Document Name:Current and Past Use Table - 240 and 270.pdf **Document Type:**Table of Current and Past Property Use

Document Link: https://www.lrcsde.lrc.gov.on.ca/BFISWebPublic/pub/viewDocument.action?

attachmentId=125239&fileName=Current+and+Past+Use+Table+-+240+and+270.pdf

7 1 of 1 W/105.7 88.9 / 0.00 lot 5 con 3 WWIS

Well ID: Data Entry Status:

Construction Date: Data Src:

Primary Water Use:DomesticDate Received:7/30/1970Sec. Water Use:0Selected Flag:True

Final Well Status: Water Supply Abandonment Rec:

Water Type: Contractor: 15

Water Type:Contractor:1504Casing Material:Form Version:1Audit No:Owner:

Audit No: Owner:
Tag: Street Name:

 Construction Method:
 County:
 OTTAWA

 Elevation (m):
 Municipality:
 GLOUCESTER TOWNSHIP

Elevation Reliability:Site Info:Depth to Bedrock:Lot:005Well Depth:Concession:03

Well Depth: Concession: 03
Overburden/Bedrock: Concession Name: OF
Pump Rate: Easting NAD83:

Static Water Level: Northing NAD83: Flowing (Y/N): Zone:

Flow Rate: Clear/Cloudy:

PDF URL (Map): https://d2khazk8e83rdv.cloudfront.net/moe_mapping/downloads/2Water/Wells_pdfs/151\1510729.pdf

UTM Reliability:

Order No: 22011900082

Additional Detail(s) (Map)

 Well Completed Date:
 1969/07/30

 Year Completed:
 1969

 Depth (m):
 21.9456

 Latitude:
 45.4466341463445

 Longitude:
 -75.5254336043491

 Path:
 151\1510729.pdf

Bore Hole Information

Bore Hole ID: 10032746 **Elevation:** 90.601303

DP2BR: Elevrc:

Spatial Status: Zone: 18

 Code OB:
 0
 East83:
 458910.80

 Code OB Desc:
 Overburden
 North83:
 5032702.00

Open Hole: Org CS:

Cluster Kind: UTMRC:

Date Completed: 30-Jul-1969 00:00:00 UTMRC Desc: margin of error : 30 m - 100 m

Remarks: Location Method: p

Location Source Date:

Improvement Location Source:

Improvement Location Method: Source Revision Comment:

Supplier Comment:

Overburden and Bedrock

Materials Interval

Formation ID: 931015675

 Layer:
 1

 Color:
 3

 General Color:
 BLUE

 Mat1:
 05

 Most Common Material:
 CLAY

Mat2: Mat2 Desc: Mat3: Mat3 Desc:

Formation Top Depth: 0.0 Formation End Depth: 70.0 Formation End Depth UOM: ft

Overburden and Bedrock

Materials Interval

Formation ID: 931015676

 Layer:
 2

 Color:
 2

 General Color:
 GREY

 Mat1:
 11

 Most Common Material:
 GRAVEL

Mat2: Mat2 Desc: Mat3: Mat3 Desc:

Formation Top Depth: 70.0 Formation End Depth: 72.0 Formation End Depth UOM: ft

Method of Construction & Well

<u>Use</u>

Method Construction ID: 961510729

Method Construction Code: 7

Method Construction: Diamond

Other Method Construction:

Pipe Information

Pipe ID: 10581316

Casing No:

Comment: Alt Name:

Construction Record - Casing

Casing ID: 930058058

Layer: 1
Material: 2

Open Hole or Material: GALVANIZED

Depth From:

Depth To: 72
Casing Diameter: 2

Casing Diameter UOM: inch Casing Depth UOM: ft

Results of Well Yield Testing

Recommended Pump Depth:

Pump Test ID: 991510729

Pump Set At: Static Level: Final Level After Pumping:

5.0 20.0 25.0 10.0

ft

Pumping Rate: Flowing Rate:

Recommended Pump Rate: 6.0
Levels UOM: ft
Rate UOM: GPM
Water State After Test Code: 1

Water State After Test: CLEAR
Pumping Test Method: 1
Pumping Duration HR: 2
Pumping Duration MIN: 0
Flowing: No

Draw Down & Recovery

 Pump Test Detail ID:
 934380055

 Test Type:
 Draw Down

 Test Duration:
 30

 Test Level:
 20.0

Test Level UOM:

Draw Down & Recovery

 Pump Test Detail ID:
 934897999

 Test Type:
 Draw Down

 Test Duration:
 60

 Test Level:
 20.0

 Test Level UOM:
 ft

Draw Down & Recovery

 Pump Test Detail ID:
 934097320

 Test Type:
 Draw Down

 Test Duration:
 15

 Test Level:
 20.0

 Test Level UOM:
 ft

Draw Down & Recovery

 Pump Test Detail ID:
 934641631

 Test Type:
 Draw Down

 Test Duration:
 45

 Test Level:
 20.0

 Test Level UOM:
 ft

Water Details

 Water ID:
 933465764

 Layer:
 1

 Kind Code:
 1

Kind Code: 1
Kind: FRESH
Water Found Depth: 72.0

Water Found Depth UOM:

1 of 1 N/34.0 88.9 / 0.00 lot 5 con 3 8 **WWIS**

ON

Well ID: 1501413 Data Entry Status:

ft

Construction Date: Data Src:

9/5/1962 Primary Water Use: Domestic Date Received: Sec. Water Use: Selected Flag: True

Final Well Status: Water Supply Abandonment Rec:

Water Type: Contractor: 1632 Casing Material: Form Version: 1 Audit No: Owner:

Street Name: Tag:

Construction Method: **OTTAWA** County:

Elevation (m): Municipality: **GLOUCESTER TOWNSHIP** Elevation Reliability: Site Info:

005 Depth to Bedrock: Lot: Well Depth: Concession: 03

Overburden/Bedrock: Concession Name: OF Pump Rate: Easting NAD83: Static Water Level: Northing NAD83:

Zone: Flowing (Y/N):

Flow Rate: UTM Reliability: Clear/Cloudy:

PDF URL (Map): https://d2khazk8e83rdv.cloudfront.net/moe_mapping/downloads/2Water/Wells_pdfs/150\1501413.pdf

Additional Detail(s) (Map)

Well Completed Date: 1962/06/15 Year Completed: 1962 Depth (m): 12.192

45.4480851387163 Latitude: Longitude: -75.5230813023785 150\1501413.pdf Path:

Bore Hole Information

Bore Hole ID: 10023456 Elevation: 90.923416

DP2BR: 1.00 Elevrc:

Spatial Status: Zone: 18 Code OB: East83: 459095.80

Code OB Desc: Bedrock North83: 5032862.00 Open Hole: Org CS:

Cluster Kind: UTMRC:

15-Jun-1962 00:00:00 UTMRC Desc: margin of error: 100 m - 300 m Date Completed: Remarks: Location Method:

Order No: 22011900082

Elevrc Desc:

Improvement Location Source: Improvement Location Method: Source Revision Comment:

Supplier Comment:

Location Source Date:

Overburden and Bedrock **Materials Interval**

Formation ID: 930991773

Layer:

Color: General Color:

Mat1: 15

Most Common Material: LIMESTONE

Mat2: Mat2 Desc: Mat3: Mat3 Desc:

Formation Top Depth: 1.0
Formation End Depth: 40.0
Formation End Depth UOM: ft

Overburden and Bedrock

Materials Interval

Formation ID: 930991772

Layer:

Color:

General Color:

Mat1: 02

Most Common Material: TOPSOIL

Mat2: Mat2 Desc: Mat3: Mat3 Desc:

Formation Top Depth: 0.0 Formation End Depth: 1.0 Formation End Depth UOM: ft

Method of Construction & Well

<u>Use</u>

Method Construction ID: 961501413

Method Construction Code: 1

Method Construction: Cable Tool

Other Method Construction:

Pipe Information

Pipe ID: 10572026

Casing No: Comment:

Construction Record - Casing

Casing ID: 930039796

Layer: 1
Material: 1
Open Hole or Material: STEEL

Depth From:

Alt Name:

Depth To: 13
Casing Diameter: 2
Casing Diameter UOM: inch

Casing Diameter UOM: included in Casing Depth UOM:

Construction Record - Casing

Casing ID: 930039797

Layer: 2 Material: 4

Open Hole or Material: OPEN HOLE

Depth From:

Depth To: 40

Casing Diameter:2Casing Diameter UOM:inchCasing Depth UOM:ft

Results of Well Yield Testing

Pump Test ID: 991501413

Pump Set At:
Static Level: 5.0
Final Level After Pumping: 30.0
Recommended Pump Depth: 35.0
Pumping Rate: 3.0
Flowing Rate:

Recommended Pump Rate: 3.0

Levels UOM: ft
Rate UOM: GPM

Water State After Test Code: 1

Water State After Test: CLEAR

Water State After Test: CLE
Pumping Test Method: 1
Pumping Duration HR: 1
Pumping Duration MIN: 0
Flowing: No

Water Details

 Water ID:
 933454120

 Layer:
 1

 Kind Code:
 1

 Kind:
 FRESH

 Water Found Depth:
 40.0

Water Found Depth UOM:

9 1 of 1 NNE/102.9 88.9 / 0.00 Halo Car Wash Inc. ECA

Ottawa ON K0C 1T0

Order No: 22011900082

 Approval No:
 2354-BLCQK8
 MOE District:

 Approval Date:
 2020-02-04
 City:

 Status:
 Approved
 Longitude:

 Record Type:
 ECA
 Latitude:

 Link Source:
 IDS
 Geometry X:

SWP Area Name: Geometry Y:
Approval Type: ECA-INDUSTRIAL SEWAGE WORKS

ft

Project Type: INDUSTRIAL SEWAGE WORKS
Business Name: Halo Car Wash Inc.
Address: 3604 Innes Road

Address: 3604 Innes Road Full Address:

Full PDF Link: https://www.accessenvironment.ene.gov.on.ca/instruments/5474-BB4P6A-14.pdf

PDF Site Location:

10 1 of 1 S/43.9 87.9/-1.00 3490 INNIS RD lot 5 con 3

Well ID: 7317817 Data Entry Status:

Construction Date: Data Src:

Primary Water Use:Date Received:8/27/2018Sec. Water Use:Selected Flag:TrueFinal Well Status:Abandoned-OtherAbandonment Rec:Yes

 Water Type:
 Contractor:
 1558

 Casing Material:
 Form Version:
 7

 Audit No:
 Z256806
 Owner:

Tag: Street Name: 3490 INNIS RD

DB Number of Direction/ Elev/Diff Site Map Key Records Distance (m) (m)

Construction Method: **OTTAWA** County:

Elevation (m): Municipality: **GLOUCESTER TOWNSHIP** Elevation Reliability: Site Info:

005 Depth to Bedrock: Lot: Well Depth: Concession: 03 OF

Overburden/Bedrock: Concession Name: Pump Rate: Easting NAD83: Static Water Level: Northing NAD83:

Flowing (Y/N): Zone: Flow Rate: UTM Reliability:

Clear/Cloudy:

https://d2khazk8e83rdv.cloudfront.net/moe_mapping/downloads/2Water/Wells_pdfs/731\7317817.pdf PDF URL (Map):

Additional Detail(s) (Map)

Well Completed Date: 2018/05/18 Year Completed: 2018

Depth (m): Latitude: 45.4445931153441 Longitude: -75.5229825352073 Path: 731\7317817.pdf

Bore Hole Information

Bore Hole ID: Elevation: 1007274162 DP2BR: Elevrc:

Spatial Status: Zone: 18 Code OB: East83: 459101.00 Code OB Desc: North83: 5032474.00

Org CS: UTM83 Open Hole: Cluster Kind: UTMRC:

Date Completed: 18-May-2018 00:00:00 UTMRC Desc: margin of error: 30 m - 100 m

Order No: 22011900082

Remarks: Location Method: wwr Elevrc Desc:

Location Source Date: Improvement Location Source: Improvement Location Method:

Source Revision Comment:

Supplier Comment:

Overburden and Bedrock Materials Interval

1007452440 Formation ID: Layer: Color:

Mat1:

Most Common Material: Mat2: Mat2 Desc:

Mat3: Mat3 Desc:

General Color:

Formation Top Depth: Formation End Depth:

Formation End Depth UOM: m

Annular Space/Abandonment

Sealing Record

Plug ID: 1007452446

Layer: 1 Plug From: 0

Plug To: 27.1200008392334

Plug Depth UOM: m

Method of Construction & Well

<u>Use</u>

Method Construction ID: 1007452445

Method Construction Code: Method Construction: Other Method Construction:

Pipe Information

Pipe ID: 1007452439

Casing No:
Comment:

Alt Name:

Construction Record - Screen

Screen ID: 1007452444

m

cm

Layer: Slot:

Screen Top Depth: Screen End Depth: Screen Material: Screen Depth UOM:

Screen Diameter UOM:

Screen Diameter:

Water Details

Water ID: 1007452442

Layer: Kind Code: Kind:

Water Found Depth:
Water Found Depth UOM:

Hole Diameter

Hole ID: 1007452441

Diameter: Depth From: Depth To:

11

Hole Depth UOM: m Hole Diameter UOM: cm

1 of 1

Order No: 20181203178 N

NE/111.5

20181203178 Nearest Intersection: C Municipality:

89.1 / 0.20

3604 Innes Road

Orléans ON K1C 1T1

EHS

Order No: 22011900082

 Status:
 C
 Municipality:

 Report Type:
 RSC Report (Urban)
 Client Prov/State:
 ON

 Report Date:
 10-DEC-18
 Search Radius (km):
 .3

 Date Received:
 03-DEC-18
 X:
 -75.521937

 Previous Site Name:
 Y:
 45.447993

Previous Site Name: Lot/Building Size:

Additional Info Ordered: Fire Insur. Maps and/or Site Plans; City Directory; Aerial Photos

Records Distance (m) (m)

12 1 of 1 NNE/109.5 88.9 / 0.00 3604 innes road lot 4 con 3

Ottawa ON

WWIS

Order No: 22011900082

Well ID: 7347161 Data Entry Status:
Construction Date: Data Src:

Primary Water Use: Not Used Date Received: 11/15/2019

Sec. Water Use:Selected Flag:TrueFinal Well Status:Abandoned-OtherAbandonment Rec:Yes

Water Type: Contractor: 7417
Casing Material: Form Version: 7

 Audit No:
 Z321107
 Owner:

 Tag:
 Street Name:
 3604 innes road

Construction Method: County: OTTAWA

 Elevation (m):
 Municipality:
 GLOUCESTER TOWNSHIP

 Elevation Reliability:
 Site Info:

 Depth to Bedrock:
 Lot:
 004

 Well Depth:
 Concession:
 03

 Overburden/Bedrock:
 Concession Name:
 OF

Pump Rate: Easting NAD83:
Static Water Level: Northing NAD83:

Flowing (Y/N): Zone:

Flow Rate: UTM Reliability: Clear/Cloudy:

PDF URL (Map): https://d2khazk8e83rdv.cloudfront.net/moe_mapping/downloads/2Water/Wells_pdfs/734\7347161.pdf

Additional Detail(s) (Map)

Well Completed Date: 2019/10/28
Year Completed: 2019

Depth (m):

 Latitude:
 45.4480361177218

 Longitude:
 -75.5219913155454

 Path:
 734\7347161.pdf

Bore Hole Information

 Bore Hole ID:
 1007713292
 Elevation:

 DP2BR:
 Elevrc:

 Spatial Status:
 Zone:
 18

 Code OB:
 East83:
 459181.00

 Code OB Desc:
 North83:
 5032856.00

 Open Hole:
 Org CS:
 UTM83

 Cluster Kind:
 UTMRC:
 4

 Date Completed:
 28-Oct-2019 00:00:00
 UTMRC Desc:
 margin of error : 30 m - 100 m

Remarks: Location Method: wwr

Elevrc Desc:

Location Source Date:

Improvement Location Source: Improvement Location Method: Source Revision Comment:

Supplier Comment:

Annular Space/Abandonment

Sealing Record

Plug ID: 1008258863

Layer: 1
Plug From: 0

Plug To: 24.3400001525879

Plug Depth UOM:

Pipe Information

Pipe ID: 1008257973

ft

0

Casing No: Comment:

Alt Name:

Results of Well Yield Testing

Pump Test ID: 1008259881

Pump Set At: Static Level:

Final Level After Pumping: Recommended Pump Depth:

Pumping Rate: Flowing Rate:

Recommended Pump Rate:

Levels UOM: ft Rate UOM: GPM

Water State After Test Code: Water State After Test: Pumping Test Method: Pumping Duration HR: Pumping Duration MIN:

Flowing:

Hole Diameter

13

Hole ID: 1008259307

Diameter: 15.319999694824219

Depth From: 0.0

Depth To: 24.34000015258789

Hole Depth UOM: ft
Hole Diameter UOM: Inch

ON

88.9 / 0.00

N/64.9

Well ID: 1501406

1 of 1

Construction Date:
Primary Water Use:
Domestic

Sec. Water Use: 0
Final Well Status: Water Supply

Water Type:

Casing Material: Audit No: Tag:

Construction Method:

Elevation (m): Elevation Reliability: Depth to Bedrock: Well Depth:

Overburden/Bedrock: Pump Rate:

Static Water Level: Flowing (Y/N): Flow Rate: Clear/Cloudy:

PDF URL (Map):

Street Name:
County: OTTAWA

Municipality: GLOUCESTER TOWNSHIP

6/1/1962

True

1504

WWIS

Order No: 22011900082

Site Info:

lot 5 con 3

Date Received:

Selected Flag:

Form Version:

Contractor:

Owner:

Data Src:

Data Entry Status:

Abandonment Rec:

Lot: 005 Concession: 03 Concession Name: OF

Easting NAD83: Northing NAD83: Zone: UTM Reliability:

https://d2khazk8e83rdv.cloudfront.net/moe_mapping/downloads/2Water/Wells_pdfs/150\1501406.pdf

DB Map Key Number of Direction/ Elev/Diff Site

Zone:

East83:

North83:

Org CS:

UTMRC:

UTMRC Desc:

Location Method:

18 459120.80

р5

5032882.00

margin of error: 100 m - 300 m

Order No: 22011900082

Records

Distance (m) (m)

Additional Detail(s) (Map)

Well Completed Date: 1962/05/10 Year Completed: 1962 9.7536 Depth (m):

Latitude: 45.4482666191034 -75.5227632796448 Longitude: Path: 150\1501406.pdf

Bore Hole Information

Elevation: Bore Hole ID: 10023449 90.772552 DP2BR: 1.00 Elevrc:

Spatial Status:

Code OB:

Code OB Desc: Bedrock

Open Hole:

Cluster Kind:

Date Completed: 10-May-1962 00:00:00

Remarks: Elevrc Desc:

Location Source Date:

Improvement Location Source: Improvement Location Method: Source Revision Comment:

Supplier Comment:

Overburden and Bedrock

Materials Interval

Formation ID: 930991758

Layer: Color:

General Color:

Mat1: 02

TOPSOIL Most Common Material:

Mat2: Mat2 Desc: Mat3: Mat3 Desc:

Formation Top Depth: 0.0 Formation End Depth: 1.0 Formation End Depth UOM: ft

Overburden and Bedrock

Materials Interval

Formation ID: 930991759 Layer: 2

Color: 2 General Color: **GREY** Mat1: 15

LIMESTONE Most Common Material:

Mat2: Mat2 Desc: Mat3: Mat3 Desc:

Formation Top Depth: 1.0 Formation End Depth: 32.0 Formation End Depth UOM:

Method of Construction & Well

<u>Use</u>

Method Construction ID: 961501406

Method Construction Code: 7

Method Construction: Diamond

Other Method Construction:

Pipe Information

Pipe ID: 10572019

Casing No:

Comment: Alt Name:

Construction Record - Casing

Casing ID: 930039783

Layer: 2 Material: 4

Open Hole or Material: OPEN HOLE

Depth From:

Depth To:32Casing Diameter:2Casing Diameter UOM:inchCasing Depth UOM:ft

Construction Record - Casing

Casing ID: 930039782

Layer: 1
Material: 1

Open Hole or Material: STEEL

Depth From:

Depth To: 8
Casing Diameter: 2
Casing Diameter UOM: inch
Casing Depth UOM: ft

Results of Well Yield Testing

Pump Test ID: 991501406

Pump Set At:

Static Level:4.0Final Level After Pumping:20.0Recommended Pump Depth:20.0Pumping Rate:9.0

Flowing Rate:

Recommended Pump Rate: 9.0

Levels UOM: ft
Rate UOM: GPM

Water State After Test Code: 1

Water State After Test: CLEAR

Pumping Test Method: 1
Pumping Duration HR: 2
Pumping Duration MIN: 0
Flowing: No

Water Details

Water ID: 933454113

Layer: 1

(m)

Records Distance (m)

Kind Code: **FRESH** Kind: 32.0 Water Found Depth: Water Found Depth UOM: ft

NNW/30.1 14 1 of 1 88.9 / 0.00 lot 5 con 2 **WWIS** ON

Well ID: 1501215

Construction Date: Primary Water Use: Domestic

Sec. Water Use:

Final Well Status: Water Supply

Water Type: Casing Material: Audit No: Tag:

Construction Method:

Elevation (m): Elevation Reliability: Depth to Bedrock: Well Depth:

Overburden/Bedrock: Pump Rate: Static Water Level:

Flowing (Y/N):

Flow Rate: Clear/Cloudy: Data Entry Status:

Data Src:

Date Received: 2/1/1960 Selected Flag: True

Abandonment Rec:

Contractor: 2311 Form Version:

Owner: Street Name:

OTTAWA County:

Municipality: **GLOUCESTER TOWNSHIP**

Site Info: I of

005 Concession: 02 OF Concession Name:

Easting NAD83: Northing NAD83:

Zone: UTM Reliability:

https://d2khazk8e83rdv.cloudfront.net/moe_mapping/downloads/2Water/Wells_pdfs/150\1501215.pdf PDF URL (Map):

Additional Detail(s) (Map)

1960/01/26 Well Completed Date: Year Completed: 1960 21.6408 Depth (m):

Latitude: 45.4482169283977 Longitude: -75.5237858602683 Path: 150\1501215.pdf

Bore Hole Information

Bore Hole ID: 10023258 Elevation:

DP2BR: 0.00

Spatial Status:

Code OB:

Code OB Desc: Bedrock Open Hole:

Cluster Kind:

Date Completed: 26-Jan-1960 00:00:00

Remarks: Elevrc Desc:

Location Source Date:

Improvement Location Source: Improvement Location Method: Source Revision Comment:

Supplier Comment:

Overburden and Bedrock

Materials Interval

Formation ID: 930991262 92.071067

Elevrc:

Zone: 18

East83: 459040.80 North83: 5032877.00

Org CS:

UTMRC:

UTMRC Desc: margin of error: 100 m - 300 m

Order No: 22011900082

Location Method: р5

Layer:

Color:

General Color:

Mat1: 15

Most Common Material: LIMESTONE

Mat2: Mat2 Desc: Mat3: Mat3 Desc:

Formation Top Depth: 0.0 Formation End Depth: 71.0 Formation End Depth UOM: ft

Method of Construction & Well

<u>Use</u>

Method Construction ID:961501215Method Construction Code:1Method Construction:Cable Tool

Other Method Construction:

Pipe Information

 Pipe ID:
 10571828

 Casing No:
 1

 Comment:
 1

Construction Record - Casing

Casing ID: 930039410

Layer: 2 Material: 4

Open Hole or Material: OPEN HOLE

Depth From:

Alt Name:

Depth To: 71
Casing Diameter: 4
Casing Diameter UOM: inch
Casing Depth UOM: ft

Construction Record - Casing

 Casing ID:
 930039409

 Layer:
 1

 Material:
 1

 Open Hole or Material:
 STEEL

 Depth From:
 10

Casing Diameter: 4
Casing Diameter UOM: inch
Casing Depth UOM: ft

Results of Well Yield Testing

Pump Test ID: 991501215

Pump Set At:
Static Level: 11.0
Final Level After Pumping: 15.0
Recommended Pump Depth: 15.0
Pumping Rate: 6.0
Flowing Rate:

Recommended Pump Rate: 5.0

| Map Key | Number Records | | | Site | | DB |
|---|--|---|--|--|---|-------------|
| Levels UOM: Rate UOM: Water State After Test Code: Water State After Test: Pumping Test Method: Pumping Duration HR: Pumping Duration MIN: Flowing: | | ft GPM 1 CLEAR 1 1 0 No | | | | |
| Water Details | <u>s</u> | | | | | |
| Water ID: Layer: Kind Code: Kind: Water Found Water Found | | 933453908 1 1 FRESH 64.0 ft | | | | |
| <u>15</u> | 1 of 3 | WNW/91.1 | 88.9 / 0.00 | Caivan (Orleans Vi 3490 Innes Rd Ottawa ON K2H 1B | | ECA |
| Approval No. Approval Day Status: Record Type Link Source: SWP Area Na Approval Typ Project Type Business Na Address: Full Address Full PDF Link PDF Site Loc | te: :: :ame: :: :: :: :: :: :: :: :: :: :: :: :: : | MUNICIPAL AI Caivan (Orlean 3490 Innes Rd | AL AND PRIVATE S ND PRIVATE SEWAG IS Village) Limited Cessenvironment.ene | | 99-AZYKDA-14.pdf | |
| <u>15</u> | 2 of 3 | WNW/91.1 | 88.9 / 0.00 | TAGGART CONSTI 3490 Innes RD Orleans ON K1C 11 | | EASR |
| Approval No. Status: Date: Record Type Link Source: Project Type Full Address Approval Typ Full PDF Linl PDF URL: PDF Site Loo | o: : :: :: pe: k: | | aking - Construction | | Rideau Valley Ottawa Orleans 45.44666667 -75.52694444 Document.action?documentRe | fID=2074067 |
| <u>15</u> | 3 of 3 | WNW/91.1 | 88.9 / 0.00 | Caivan (Orleans Vi 3490 Innes Rd Ottawa ON K2H 1B | | ECA |
| Approval No. Approval Dat Status: Record Type Link Source: | te: e: | 4606-B8WKUV 2019-02-08 Approved ECA IDS | | MOE District: City: Longitude: Latitude: Geometry X: | | |

Number of Direction/ Elev/Diff Site DΒ Map Key

Records Distance (m) (m)

SWP Area Name: Geometry Y: ECA-MUNICIPAL AND PRIVATE SEWAGE WORKS Approval Type: MUNICIPAL AND PRIVATE SEWAGE WORKS Project Type:

Caivan (Orleans Village) Limited Business Name:

Address:

3490 Innes Rd Full Address:

Full PDF Link: https://www.accessenvironment.ene.gov.on.ca/instruments/4997-B8QTDT-14.pdf

PDF Site Location:

16 1 of 1 NNW/29.7 88.9 / 0.00 lot 5 con 2 **WWIS** ON

Data Src:

Well ID: 1501216 Data Entry Status:

Construction Date:

3/3/1960 Primary Water Use: **Domestic** Date Received: Sec. Water Use: Selected Flag: True Final Well Status: Water Supply Abandonment Rec:

2311 Water Type: Contractor: Casing Material: Form Version: 1 Audit No: Owner:

Tag: Street Name:

County: **OTTAWA Construction Method:** Elevation (m): Municipality: **GLOUCESTER TOWNSHIP**

Elevation Reliability: Site Info: Depth to Bedrock: 005 Lot:

Well Depth: Concession: 02 OF Overburden/Bedrock: Concession Name: Pump Rate: Easting NAD83:

Static Water Level: Northing NAD83: Flowing (Y/N): Zone: Flow Rate: UTM Reliability: Clear/Cloudy:

PDF URL (Map): https://d2khazk8e83rdv.cloudfront.net/moe_mapping/downloads/2Water/Wells_pdfs/150\1501216.pdf

Additional Detail(s) (Map)

Well Completed Date: 1960/02/05 Year Completed: 1960 Depth (m): 19.812

Latitude: 45.4482625189157 -75.5236584021742 Longitude: Path: 150\1501216.pdf

Bore Hole Information

10023259 91.943031 Bore Hole ID: Elevation: DP2BR: 0.00

Elevrc: Spatial Status: Zone:

18 Code OB: East83: 459050.80 Code OB Desc: Bedrock 5032882.00 North83:

Open Hole: Org CS:

Cluster Kind: **UTMRC:** Date Completed: 05-Feb-1960 00:00:00 **UTMRC Desc:**

margin of error: 100 m - 300 m Remarks: Location Method:

Elevrc Desc:

Location Source Date:

Improvement Location Source: Improvement Location Method: Source Revision Comment:

Supplier Comment:

Overburden and Bedrock

Materials Interval

Formation ID: 930991263

Layer:

Color: General Color:

15 Mat1:

Most Common Material: LIMESTONE

Mat2: Mat2 Desc: Mat3: Mat3 Desc:

Formation Top Depth: 0.0 Formation End Depth: 65.0 Formation End Depth UOM: ft

Method of Construction & Well

<u>Use</u>

Method Construction ID: 961501216

Method Construction Code:

Method Construction: Cable Tool

Other Method Construction:

Pipe Information

Pipe ID: 10571829

Casing No:

Comment: Alt Name:

Construction Record - Casing

Casing ID: 930039411

Layer: Material: STEEL

Open Hole or Material:

Depth From:

Depth To: 13 Casing Diameter: 4 Casing Diameter UOM: inch Casing Depth UOM:

Construction Record - Casing

930039412 Casing ID:

Layer: 2 Material:

Open Hole or Material: **OPEN HOLE**

Depth From:

Depth To: 65 Casing Diameter: 4 Casing Diameter UOM: inch Casing Depth UOM:

Results of Well Yield Testing

Pump Test ID: 991501216

Pump Set At:

Static Level: 6.0

Map Key Number of Records Direction/ Elev/Diff Site DB

Final Level After Pumping: 20.0

Recommended Pump Depth: 15.0

Pumping Rate: 5.0 Flowing Rate: Recommended Pump Rate: 3.0 Levels UOM: ft Rate UOM: **GPM** Water State After Test Code: Water State After Test: **CLEAR** Pumping Test Method: **Pumping Duration HR:** 1 **Pumping Duration MIN:** 0 Flowing: No

Water Details

 Water ID:
 933453909

 Layer:
 1

 Kind Code:
 1

 Kind:
 FRESH

 Water Found Depth:
 52.0

Water Found Depth UOM: ft

17 1 of 1 NW/45.9 88.9 / 0.00 lot 5 con 2 WWIS

005

Order No: 22011900082

Well ID: 1501224 Data Entry Status:

Construction Date: Data Src:

Primary Water Use:DomesticDate Received:12/3/1963Sec. Water Use:0Selected Flag:True

Final Well Status: Water Supply Abandonment Rec:

Water Type: Contractor: 3701
Casing Material: Form Version: 1
Audit No: Owner:
Tag: Street Name:

Construction Method: County: OTTAWA

 Elevation (m):
 Municipality:
 GLOUCESTER TOWNSHIP

 Elevation Reliability:
 Site Info:

Depth to Bedrock:

Well Depth:

Concession:

Well Depth:Concession:02Overburden/Bedrock:Concession Name:OFPump Rate:Easting NAD83:

Static Water Level:

Flowing (Y/N):

Northing NAD83:
Zone:

Flow Rate: UTM Reliability: Clear/Cloudy:

PDF URL (Map): https://d2khazk8e83rdv.cloudfront.net/moe_mapping/downloads/2Water/Wells_pdfs/150\1501224.pdf

Additional Detail(s) (Map)

 Well Completed Date:
 1963/09/03

 Year Completed:
 1963

 Depth (m):
 13.716

 Latitude:
 45.4479875054964

 Longitude:
 -75.5247428326306

 Path:
 150\1501224.pdf

Bore Hole Information

Bore Hole ID: 10023267 **Elevation:** 92.262077

DP2BR: 7.00 Elevrc:

Zone:

East83:

North83:

Org CS:

UTMRC:

UTMRC Desc:

Location Method:

18

458965.80

5032852.00

margin of error: 100 m - 300 m

Order No: 22011900082

Spatial Status:

Code OB:

Code OB Desc: Bedrock

Open Hole: Cluster Kind:

Date Completed: 03-Sep-1963 00:00:00

Remarks: Elevrc Desc:

Location Source Date:

Improvement Location Source: Improvement Location Method: Source Revision Comment:

Supplier Comment:

Overburden and Bedrock

Materials Interval

Formation ID: 930991280

Layer: 1

Color:

General Color:

Mat1: 06
Most Common Material: SILT

Mat2: Mat2 Desc: Mat3: Mat3 Desc:

Formation Top Depth: 0.0 Formation End Depth: 7.0 Formation End Depth UOM: ft

Overburden and Bedrock

Materials Interval

Formation ID: 930991281

Layer: 2

Color:

General Color:

Mat1: 15

Most Common Material: LIMESTONE

Mat2: Mat2 Desc: Mat3: Mat3 Desc:

Formation Top Depth: 7.0
Formation End Depth: 45.0
Formation End Depth UOM: ft

Method of Construction & Well

<u>Use</u>

Method Construction ID: 961501224

Method Construction Code: 1

Method Construction: Cable Tool

Other Method Construction:

Pipe Information

Pipe ID: 10571837

Casing No:

Comment: Alt Name:

Construction Record - Casing

Casing ID: 930039428 Layer: Material: Open Hole or Material: **STEEL** Depth From: Depth To: 20 Casing Diameter: Casing Diameter UOM: inch Casing Depth UOM:

Construction Record - Casing

930039429 Casing ID: 2 Layer:

Material:

OPEN HOLE Open Hole or Material:

Depth From:

Depth To: 45 Casing Diameter: 6 Casing Diameter UOM: inch Casing Depth UOM: ft

Results of Well Yield Testing

Pump Test ID: 991501224

Pump Set At:

Static Level: 15.0 30.0 Final Level After Pumping: Recommended Pump Depth: 30.0 Pumping Rate: 5.0

Flowing Rate:

Recommended Pump Rate: 5.0 Levels UOM: ft **GPM** Rate UOM: Water State After Test Code: **CLEAR** Water State After Test: Pumping Test Method: Pumping Duration HR: Pumping Duration MIN: 0 Flowing: No

Water Details

Water ID: 933453917 Layer: Kind Code: **FRESH** Kind: Water Found Depth: 40.0 Water Found Depth UOM: ft

18 1 of 1 NNW/37.5 88.9 / 0.00 lot 5 con 2 **WWIS** ON

Order No: 22011900082

Well ID: 1501200 Data Entry Status:

Construction Date: Data Src:

Date Received: 8/16/1958 Primary Water Use: Domestic Sec. Water Use: Selected Flag: True

Final Well Status: Water Supply Abandonment Rec: Water Type: Contractor: 2311

Number of Direction/ Elev/Diff Site DΒ Map Key Records Distance (m) (m)

Casing Material: Form Version: 1

Audit No: Owner: Tag: Street Name: **Construction Method:** County:

OTTAWA Elevation (m): Municipality: **GLOUCESTER TOWNSHIP**

Elevation Reliability: Site Info: Depth to Bedrock: Lot:

005 02 Well Depth: Concession: . Overburden/Bedrock: Concession Name: OF

Pump Rate: Easting NAD83: Static Water Level: Northing NAD83:

Flowing (Y/N): Zone: UTM Reliability: Flow Rate: Clear/Cloudy:

PDF URL (Map): https://d2khazk8e83rdv.cloudfront.net/moe_mapping/downloads/2Water/Wells_pdfs/150\1501200.pdf

Additional Detail(s) (Map)

Well Completed Date: 1958/07/05 1958 Year Completed: Depth (m): 24.384

Latitude: 45.4483531134975 -75.5235313602097 Longitude: Path: 150\1501200.pdf

Bore Hole Information

Bore Hole ID: 10023243 Elevation: 91.734870

DP2BR: 9.00 Elevrc: Spatial Status: Zone:

18 Code OB: East83: 459060.80 Code OB Desc: **Bedrock** North83: 5032892.00

Open Hole: Org CS: Cluster Kind: UTMRC:

05-Jul-1958 00:00:00 Date Completed: UTMRC Desc: unknown UTM

Location Method: Remarks: p9 Elevrc Desc:

Location Source Date: Improvement Location Source:

Improvement Location Method: Source Revision Comment:

Overburden and Bedrock

Materials Interval

Supplier Comment:

Formation ID: 930991224

Layer: Color:

General Color:

05 Mat1:

Most Common Material: CLAY

Mat2: Mat2 Desc: Mat3: Mat3 Desc:

Formation Top Depth: 0.0 Formation End Depth: 6.0 Formation End Depth UOM: ft

Overburden and Bedrock

Materials Interval

Formation ID: 930991226

Layer: 3

Color: General Color:

Mat1: 15

Most Common Material: LIMESTONE

Mat2: Mat2 Desc: Mat3: Mat3 Desc:

Formation Top Depth: 9.0
Formation End Depth: 80.0
Formation End Depth UOM: ft

Overburden and Bedrock

Materials Interval

Formation ID: 930991225

Layer: 2

Color:

General Color:

Mat1: 11
Most Common Material: GRAVEL

Mat2: Mat2 Desc: Mat3:

Mat3 Desc:

Formation Top Depth: 6.0
Formation End Depth: 9.0
Formation End Depth UOM: ft

Method of Construction & Well

<u>Use</u>

Method Construction ID: 961501200
Method Construction Code: 1
Method Construction: Coble Teel

Method Construction: Cable Tool

Other Method Construction:

Pipe Information

 Pipe ID:
 10571813

 Casing No:
 1

Comment: Alt Name:

Construction Record - Casing

Casing ID: 930039379

Layer: 2 Material: 4

Open Hole or Material: OPEN HOLE

Depth From:

Depth To:80Casing Diameter:4Casing Diameter UOM:inchCasing Depth UOM:ft

Construction Record - Casing

| Мар Кеу | Number Records | | Direction/ Distance (m) | Elev/Diff (m) | Site | | DB |
|----------------------------------|-------------------|------------------|----------------------------|------------------|---------------------------------|----------------|------|
| Casing ID: | | | 930039378 | | | | |
| Layer: | | | 1 | | | | |
| Material: | | | 1 | | | | |
| Open Hole or | Material: | | STEEL | | | | |
| Depth From: | | | 40 | | | | |
| Depth To: Casing Diame | tor. | | 10 4 | | | | |
| Casing Diame | | | inch | | | | |
| Casing Depth | | | ft | | | | |
| Results of We | ell Yield Tes | ting | | | | | |
| Pump Test ID | | | 991501200 | | | | |
| Pump Set At: | | | 7.0 | | | | |
| Static Level: Final Level At | ftor Dumnin | α· | 7.0 15.0 | | | | |
| Recommende | | | 15.0 | | | | |
| Pumping Rate | | pai. | 4.0 | | | | |
| Flowing Rate: | | | - | | | | |
| Recommende | ed Pump Ra | te: | | | | | |
| Levels UOM: | | | ft | | | | |
| Rate UOM: | fan Taat O | | GPM | | | | |
| Water State A Water State A | | oae: | 1 CLEAR | | | | |
| Pumping Test | | | 1 | | | | |
| Pumping Dura | | | 1 | | | | |
| Pumping Dura | | | 0 | | | | |
| Flowing: | | | No | | | | |
| Water Details | | | | | | | |
| Water Details | | | | | | | |
| Water ID: | | | 933453894 | | | | |
| Layer: Kind Code: | | | 1 1 | | | | |
| Kind: | | | r FRESH | | | | |
| Water Found | Depth: | | 70.0 | | | | |
| Water Found | • | l: | ft | | | | |
| | | | | | | | |
| <u>19</u> | 1 of 1 | | NNW/37.7 | 88.9 / 0.00 | | | BORE |
| | | | | | ON | | 202 |
| Borehole ID: | | 615241 | | | Inclin FLG: | No | |
| OGF ID: | | 2155161 | 83 | | SP Status: | Initial Entry | |
| Status: | | D 1 - 1 - | | | Surv Elev: | No | |
| Type: Use: | | Borehole |) | | Piezometer: | No | |
| Completion D | ato. | JUL-195 | 8 | | Primary Name: Municipality: | | |
| Static Water L | | 10.2 | ~ | | Lot: | | |
| Primary Wate | | | | | Township: | | |
| Sec. Water Us | se: | | | | Latitude DD: | 45.448355 | |
| Total Depth m | 1: | 24.4 | | | Longitude DD: | -75.523532 | |
| Depth Ref: | | Ground S | Surface | | UTM Zone: | 18 | |
| Depth Elev: | | | | | Easting: | 459061 | |
| Drill Method: | Flov m: | 91.4 | | | Northing: | 5032892 | |
| Orig Ground I Elev Reliabil I | | J1. 4 | | | Location Accuracy: Accuracy: | Not Applicable | |
| DEM Ground | | 91.7 | | | noodiday. | τοι προιοασίο | |
| Concession: | | | | | | | |
| Location D. | | | | | | | |

Order No: 22011900082

Location D: Survey D: Comments:

Borehole Geology Stratum

Geology Stratum ID:218400904Mat Consistency:Top Depth:2.7Material Moisture:Bottom Depth:24.4Material Texture:Material Color:Non Geo Mat Type:

Material 1:LimestoneGeologic Formation:Material 2:Geologic Group:Material 3:Geologic Period:Material 4:Depositional Gen:

Gsc Material Description:

Stratum Description: LIMESTONE. 00070TE. 00100EY,SOUND,STRATIFIED. 00000037ROCK. BEDROCK. WATER STABLE **Note:

Many records provided by the department have a truncated [Stratum Description] field.

Depositional Gen:

218400902 Geology Stratum ID: Mat Consistency: Top Depth: Material Moisture: 0 **Bottom Depth:** 1.8 Material Texture: Material Color: Non Geo Mat Type: Material 1: Clay Geologic Formation: Material 2: Geologic Group: Material 3: Geologic Period:

Material 4: Gsc Material Description:

Stratum Description: CLAY.

Geology Stratum ID: 218400903 Mat Consistency:
Top Depth: 1.8 Material Moisture:
Bottom Depth: 2.7 Material Texture:
Material Color: Non Geo Mat Type:
Material 1: Gravel Geologic Formation:
Material 2: Geologic Group:

Material 2:Geologic Group:Material 3:Geologic Period:Material 4:Depositional Gen:

Gsc Material Description:

Stratum Description: GRAVEL.

Source

Source Type: Data Survey Source Appl: Spatial/Tabular

Source Orig:Geological Survey of CanadaSource Iden:1Source Date:1956-1972Scale or Res:VariesConfidence:Horizontal:NAD27

Observatio: Verticalda: Mean Average Sea Level

Source Name: Urban Geology Automated Information System (UGAIS)

Source Details: File: OTTAWA2.txt RecordID: 07749 NTS_Sheet: Confiden 1:

Source List

Source Identifier: 1 Horizontal Datum: NAD27

Source Type:Data SurveyVertical Datum:Mean Average Sea LevelSource Date:1956-1972Projection Name:Universal Transverse Mercator

Scale or Resolution: Varies

Source Name: Urban Geology Automated Information System (UGAIS)

Source Originators: Geological Survey of Canada

20 1 of 1 N/52.6 88.9 / 0.00 lot 5 con 2 WWIS

Order No: 22011900082

Well ID: 1501201 Data Entry Status:

Construction Date: Data Src: 1

Primary Water Use:DomesticDate Received:8/16/1958Sec. Water Use:0Selected Flag:True

DΒ Number of Direction/ Elev/Diff Site Map Key Records Distance (m) (m)

Final Well Status: Water Supply

Abandonment Rec: Water Type: Contractor: 2311 Casing Material: Form Version: 1 Audit No: Owner:

Tag: Street Name: **Construction Method:**

OTTAWA County: Elevation (m): Municipality: **GLOUCESTER TOWNSHIP**

Elevation Reliability: Site Info: Depth to Bedrock: Lot: 005

Well Depth: Concession: 02 Overburden/Bedrock: OF Concession Name: Pump Rate: Easting NAD83:

Static Water Level: Northing NAD83: Flowing (Y/N): Zone:

Flow Rate: UTM Reliability: Clear/Cloudy:

PDF URL (Map): https://d2khazk8e83rdv.cloudfront.net/moe_mapping/downloads/2Water/Wells_pdfs/150\1501201.pdf

Additional Detail(s) (Map)

Well Completed Date: 1958/08/02 Year Completed: 1958 21.336 Depth (m):

Latitude: 45.4484884191456 -75.5234686716499 Longitude: Path: 150\1501201.pdf

Bore Hole Information

Bore Hole ID: 10023244 Elevation: 91.474189

Elevrc: DP2BR: 6.00 Spatial Status: Zone:

18 459065.80 Code OB: East83: Code OB Desc: Bedrock North83: 5032907.00

Open Hole: Org CS: Cluster Kind: UTMRC:

Date Completed: 02-Aug-1958 00:00:00 **UTMRC Desc:** unknown UTM

9

Order No: 22011900082

Remarks: Location Method: p9

Elevrc Desc: Location Source Date:

Improvement Location Method: Source Revision Comment:

Supplier Comment:

Overburden and Bedrock Materials Interval

Improvement Location Source:

930991227 Formation ID:

Layer: Color:

General Color:

Mat1:

GRAVEL Most Common Material:

Mat2: Mat2 Desc:

Mat3 Desc: Formation Top Depth: 0.0

Formation End Depth: 6.0 Formation End Depth UOM: ft

Mat3:

Overburden and Bedrock

Materials Interval

Formation ID: 930991228

Layer:

Color: General Color:

General Color:

Mat1: 15

Most Common Material: LIMESTONE

Mat2: Mat2 Desc: Mat3: Mat3 Desc:

Formation Top Depth: 6.0
Formation End Depth: 70.0
Formation End Depth UOM: ft

Method of Construction & Well

<u>Use</u>

Method Construction ID: 961501201

Method Construction Code:

Method Construction: Cable Tool

Other Method Construction:

Pipe Information

Pipe ID: 10571814

Casing No:

Comment: Alt Name:

Construction Record - Casing

Casing ID: 930039380

Layer: 1
Material: 1

Open Hole or Material: STEEL

Depth From:

Depth To: 12
Casing Diameter: 4
Casing Diameter UOM: inch
Casing Depth UOM: ft

Construction Record - Casing

Casing ID: 930039381

Layer: 2 Material: 4

Open Hole or Material: OPEN HOLE

Depth From:

Depth To: 70
Casing Diameter: 4
Casing Diameter UOM: inch
Casing Depth UOM: ft

Results of Well Yield Testing

Pump Test ID: 991501201

Pump Set At:

Static Level: 13.0

 Map Key
 Number of Records
 Direction/
 Elev/Diff
 Site
 DB

 Distance (m)
 (m)

Final Level After Pumping: 20.0

Recommended Pump Depth:

Pumping Rate: 4.0 Flowing Rate:

Recommended Pump Rate:

Levels UOM: ft
Rate UOM: GPM
Water State After Test Code: 1

Water State After Test: CLEAR
Pumping Test Method: 1
Pumping Duration HR: 1
Pumping Duration MIN: 0
Flowing: No

Water Details

Water ID: 933453895

Layer: 1
Kind Code: 1

Kind: FRESH
Water Found Depth: 66.0
Water Found Depth UOM: ft

21 1 of 1 NNE/109.6 88.9 / 0.00 lot 5 con 3 WWIS

OTTAWA

Order No: 22011900082

Well ID: Data Entry Status:

Construction Date:Data Src:1Primary Water Use:DomesticDate Received:9/5/1962

Sec. Water Use: 0 Selected Flag: True

Final Well Status: Water Supply

Water Type:
Casing Material:

Water Supply

Abandonment Rec:
Contractor: 1504
Form Version: 1

Casing Material:Form Version:Audit No:Owner:Tag:Street Name:Construction Method:County:

Elevation (m): Municipality: GLOUCESTER TOWNSHIP

 Elevation Reliability:
 Site Info:

 Depth to Bedrock:
 Lot:
 005

 Well Depth:
 Concession:
 03

Well Depth: Concession: 03
Overburden/Bedrock: Concession Name: OF
Pump Rate: Easting NAD83:
Static Water Level: Northing NAD83:

Flowing (Y/N): Zone:

Flow Rate: UTM Reliability: Clear/Cloudy:

PDF URL (Map): https://d2khazk8e83rdv.cloudfront.net/moe_mapping/downloads/2Water/Wells_pdfs/150\1501414.pdf

Additional Detail(s) (Map)

 Well Completed Date:
 1962/07/24

 Year Completed:
 1962

 Depth (m):
 10.0584

 Latitude:
 45.4484489757761

 Longitude:
 -75.5222534422482

 Path:
 150\1501414.pdf

Bore Hole Information

Bore Hole ID: 10023457 **Elevation:** 90.541061

DP2BR: 0.00 Elevro:

Zone:

East83:

North83:

Org CS:

UTMRC:

UTMRC Desc:

Location Method:

18

459160.80

5032902.00

margin of error: 100 m - 300 m

Order No: 22011900082

Spatial Status:

Code OB:

Code OB Desc: Bedrock

Open Hole:

Cluster Kind: Date Completed:

24-Jul-1962 00:00:00

Remarks: Elevrc Desc:

Location Source Date:

Improvement Location Source: Improvement Location Method: Source Revision Comment:

Supplier Comment:

Overburden and Bedrock

Materials Interval

930991774 Formation ID:

Layer: 1 Color: **GREY** General Color: Mat1: 15

LIMESTONE Most Common Material:

Mat2: Mat2 Desc: Mat3: Mat3 Desc:

0.0 Formation Top Depth: Formation End Depth: 33.0 Formation End Depth UOM:

Method of Construction & Well

<u>Use</u>

Method Construction ID: 961501414

Method Construction Code:

Method Construction: Diamond

Other Method Construction:

Pipe Information

10572027 Pipe ID:

Casing No: Comment:

Alt Name:

Construction Record - Casing

Casing ID: 930039799

2 Layer: Material:

OPEN HOLE Open Hole or Material:

Depth From:

Depth To: 33 2 Casing Diameter: Casing Diameter UOM: inch ft Casing Depth UOM:

Construction Record - Casing

Casing ID: 930039798

Layer:

DB Map Key Number of Direction/ Elev/Diff Site Records Distance (m) (m) Material: Open Hole or Material: **STEEL** Depth From: Depth To: 8 Casing Diameter: 2 inch Casing Diameter UOM: Casing Depth UOM: ft Results of Well Yield Testing 991501414 Pump Test ID: Pump Set At: 4.0 Static Level: Final Level After Pumping: 20.0 Recommended Pump Depth: 20.0 Pumping Rate: 9.0 Flowing Rate: Recommended Pump Rate: 9.0 Levels UOM: ft Rate UOM: **GPM** Water State After Test Code: Water State After Test: **CLEAR** Pumping Test Method: 2 **Pumping Duration HR: Pumping Duration MIN:** 0 No Flowing: Water Details Water ID: 933454121 Layer: Kind Code: **FRESH** Kind: Water Found Depth: 33.0 Water Found Depth UOM: ft **22** 1 of 1 ESE/138.2 88.7 / -0.20 3636 INNES ROAD **WWIS** OTTAWA ON Well ID: 7265309 Data Entry Status: **Construction Date:** Data Src: Primary Water Use: Monitoring and Test Hole Date Received: 6/17/2016 Sec. Water Use: Selected Flag: True Final Well Status: Monitoring and Test Hole Abandonment Rec: Water Type: Contractor: 7241 Casing Material: Form Version: Audit No: Z229831 Owner: 3636 INNES ROAD A169779 Tag: Street Name: **Construction Method:** County: **OTTAWA** Elevation (m): Municipality: **GLOUCESTER TOWNSHIP** Elevation Reliability: Site Info: Depth to Bedrock: Lot: Well Depth: Concession: Overburden/Bedrock: Concession Name: Pump Rate: Easting NAD83:

Northing NAD83:

UTM Reliability:

Order No: 22011900082

Zone:

Static Water Level:

Flowing (Y/N):

Clear/Cloudy:

PDF URL (Map):

Flow Rate:

DB Number of Direction/ Elev/Diff Site Map Key Records Distance (m) (m)

Additional Detail(s) (Map)

2016/05/02 Well Completed Date: 2016 Year Completed: Depth (m): 4.57

45.4457582441872 Latitude: Longitude: -75.5201417024031

Path:

Bore Hole Information

1006064843 Bore Hole ID:

DP2BR:

Spatial Status: Code OB: Code OB Desc: Open Hole: Cluster Kind:

Date Completed: 02-May-2016 00:00:00

Remarks: Elevrc Desc:

Location Source Date:

Improvement Location Source: Improvement Location Method: Source Revision Comment:

Supplier Comment:

Overburden and Bedrock

Materials Interval

Formation ID: 1006125427

Layer: Color: 2 **GREY** General Color: Mat1: **GRAVEL** Most Common Material:

Mat2:

Mat2 Desc:

Mat3: 77 Mat3 Desc: LOOSE

Formation Top Depth: 0.0 Formation End Depth: 0.3100000023841858

Formation End Depth UOM:

Overburden and Bedrock

Materials Interval

Formation ID: 1006125429

3 Layer: Color: 2 General Color: **GREY** Mat1: 05 Most Common Material: CLAY

Mat2: Mat2 Desc:

Mat3: 85 Mat3 Desc: SOFT

Formation Top Depth: 1.5199999809265137 Formation End Depth: 3.0999999046325684

Formation End Depth UOM: m

Overburden and Bedrock

89.298377 Elevation:

Elevrc:

Zone: 18

East83: 459324.00 North83: 5032602.00 Org CS: UTM83

UTMRC:

UTMRC Desc: margin of error: 30 m - 100 m

Order No: 22011900082

Location Method:

Materials Interval

Formation ID: 1006125428

 Layer:
 2

 Color:
 6

 General Color:
 BROWN

 Mat1:
 05

 Most Common Material:
 CLAY

 Mat2:
 11

 Mat2 Desc:
 GRAVEL

 Formation Top Depth:
 0.3100000023841858

 Formation End Depth:
 1.5199999809265137

85

SOFT

Formation End Depth UOM: m

Overburden and Bedrock

Materials Interval

Mat3:

Mat3 Desc:

Formation ID: 1006125430

 Layer:
 4

 Color:
 2

 General Color:
 GREY

 Mat1:
 17

 Most Common Material:
 SHALE

Mat2: Mat2 Desc:

Mat3: 92

 Mat3 Desc:
 WEATHERED

 Formation Top Depth:
 3.0999999046325684

 Formation End Depth:
 4.570000171661377

Formation End Depth UOM: m

Annular Space/Abandonment

Sealing Record

Plug ID: 1006125439

Layer:

Plug From: 0

Plug To: 0.310000002384186

Plug Depth UOM: m

Annular Space/Abandonment

Sealing Record

Plug ID: 1006125440

Layer:

 Plug From:
 0.310000002384186

 Plug To:
 1.22000002861023

Plug Depth UOM:

Annular Space/Abandonment

Sealing Record

Plug ID: 1006125441

Layer:

 Plug From:
 1.22000002861023

 Plug To:
 4.57000017166138

Plug Depth UOM:

Method of Construction & Well

<u>Use</u>

Method Construction ID: 1006125438

Method Construction Code: 5

Method Construction: Air Percussion

Other Method Construction:

Pipe Information

Pipe ID: 1006125426

Casing No:

Comment: Alt Name:

Construction Record - Screen

Screen ID: 1006125435

Layer: 1 **Slot:** 10

Screen Top Depth: 1.51999998092651 **Screen End Depth:** 4.57000017166138

Screen Material: 5
Screen Depth UOM: m
Screen Diameter UOM: cm

Screen Diameter: 4.82000017166138

Water Details

Water ID: 1006125433

Layer: Kind Code: Kind:

Water Found Depth:
Water Found Depth UOM:

Hole Diameter

 Hole ID:
 1006125432

 Diameter:
 7.619999885559082

 Depth From:
 3.0999999046325684

 Depth To:
 4.570000171661377

Hole Depth UOM: m
Hole Diameter UOM: cm

Hole Diameter

Hole ID: 1006125431

Diameter: 11.430000305175781

Depth From: 0.0

Depth To: 3.0999999046325684

Hole Depth UOM: m
Hole Diameter UOM: cm

23 1 of 1 WSW/194.3 87.9 / -1.00 ON

Borehole ID: 615193 Inclin FLG: No

OGF ID: 215516135 SP Status: Initial Entry

Status:Surv Elev:NoType:BoreholePiezometer:No

Use: Primary Name: Completion Date: Municipality:

BORE

Number of Direction/ Elev/Diff Site DΒ Map Key Records Distance (m) (m)

Lot:

Static Water Level: 1.2

Primary Water Use: Township:

Sec. Water Use: Latitude DD:

45.444926 Total Depth m: -999 Lonaitude DD: -75.525418 Depth Ref: **Ground Surface** UTM Zone: 18

Depth Elev:

458911 Easting: Drill Method: Northing: 5032512 Orig Ground Elev m: 89.9 Location Accuracy:

Elev Reliabil Note: DEM Ground Elev m: 88.9

Concession: Location D: Survey D: Comments:

Not Applicable Accuracy:

Borehole Geology Stratum

218400790 Geology Stratum ID: Mat Consistency: Material Moisture: Top Depth: 0 **Bottom Depth:** 16.5 Material Texture: Material Color: Non Geo Mat Type: Material 1: Clay Geologic Formation: Material 2: Geologic Group: Material 3: Geologic Period: Material 4: Depositional Gen:

Gsc Material Description:

Stratum Description: CLAY.

Geology Stratum ID: 218400791 Mat Consistency: Top Depth: 16.5 Material Moisture: **Bottom Depth:** Material Texture: Material Color: Black Non Geo Mat Type: Material 1: **Bedrock** Geologic Formation: Geologic Group: Material 2: Limestone Material 3: Geologic Period: Material 4: Depositional Gen:

Gsc Material Description:

BEDROCK. WATER STABLE AT 291.0 FEET.ROCK. BLACK. 00110DROCK. BEDROCK. BEDROCK. WAT Stratum Description:

**Note: Many records provided by the department have a truncated [Stratum Description] field.

<u>Source</u>

Source Type: **Data Survey** Source Appl: Spatial/Tabular

Source Orig: Geological Survey of Canada Source Iden: Source Date: 1956-1972 Scale or Res: Varies NAD27 Confidence: M Horizontal:

Mean Average Sea Level Observatio: Verticalda:

Source Name: Urban Geology Automated Information System (UGAIS) File: OTTAWA2.txt RecordID: 077010 NTS_Sheet: 31G05H Source Details:

Confiden 1: Reliable information but incomplete.

Source List

NAD27 Source Identifier: Horizontal Datum:

Source Type: Data Survey Vertical Datum: Mean Average Sea Level Source Date: 1956-1972 Universal Transverse Mercator Projection Name:

Scale or Resolution: Varies

Source Name: Urban Geology Automated Information System (UGAIS)

Geological Survey of Canada Source Originators:

WNW/85.3 24 1 of 1 88.9 / 0.00 lot 5 con 2 **WWIS** ON

Number of Direction/ Elev/Diff Site DΒ Map Key Records Distance (m) (m)

Data Entry Status:

1501219 Well ID:

Construction Date:

Data Src: Primary Water Use: Domestic Date Received: 5/7/1962 Selected Flag: Sec. Water Use: True

Final Well Status: Water Supply Abandonment Rec: 2311 Water Type: Contractor: Casing Material: Form Version:

Audit No: Owner: Street Name: Tag:

Construction Method: County: **OTTAWA**

GLOUCESTER TOWNSHIP Municipality: Elevation (m): Elevation Reliability: Site Info:

Depth to Bedrock: Lot: 005 Well Depth: Concession: 02 Overburden/Bedrock: Concession Name: OF

Pump Rate: Easting NAD83: Static Water Level: Northing NAD83:

Flowing (Y/N): Zone: UTM Reliability: Flow Rate: Clear/Cloudy:

PDF URL (Map): https://d2khazk8e83rdv.cloudfront.net/moe_mapping/downloads/2Water/Wells_pdfs/150\1501219.pdf

Additional Detail(s) (Map)

Well Completed Date: 1962/05/02 Year Completed: 1962 Depth (m): 16.1544

45.4475780578227 Latitude: -75.5256981249693 Longitude: 150\1501219.pdf Path:

Bore Hole Information

10023262 91.265480 Bore Hole ID: Elevation:

DP2BR: 3.00 Elevrc:

Spatial Status: Zone: 18

Code OB: East83: 458890.80 Bedrock 5032807.00 Code OB Desc: North83:

Open Hole: Org CS: Cluster Kind: **UTMRC:**

Date Completed: 02-May-1962 00:00:00 UTMRC Desc: margin of error: 100 m - 300 m

Order No: 22011900082

Remarks: Location Method: Elevrc Desc:

Location Source Date: Improvement Location Source:

Supplier Comment:

Overburden and Bedrock

Improvement Location Method: Source Revision Comment:

Formation ID: 930991268

Layer:

Color: General Color:

Materials Interval

Mat1: 05

Most Common Material: CLAY 12 Mat2 Mat2 Desc: **STONES**

Mat3:

Mat3 Desc:

Formation Top Depth: 0.0 Formation End Depth: 3.0 Formation End Depth UOM: ft

Overburden and Bedrock

Materials Interval

Formation ID: 930991269

Layer: 2

Color:

General Color:

Mat1: 15

Most Common Material: LIMESTONE

Mat2: Mat2 Desc: Mat3: Mat3 Desc:

Formation Top Depth: 3.0 Formation End Depth: 53.0

Formation End Depth UOM: ft

Method of Construction & Well

<u>Use</u>

Method Construction ID:961501219Method Construction Code:1Method Construction:Cable Tool

Other Method Construction:

Pipe Information

 Pipe ID:
 10571832

 Casing No:
 1

Comment: Alt Name:

Construction Record - Casing

Casing ID: 930039418

Layer: 2 Material: 4

Open Hole or Material: OPEN HOLE

Depth From:

Depth To:53Casing Diameter:4Casing Diameter UOM:inchCasing Depth UOM:ft

Construction Record - Casing

Casing ID: 930039417

Layer: 1
Material: 1

Open Hole or Material:
Depth From:
Depth To:
Casing Diameter:
Casing Diameter UOM:
Casing Depth UOM:

STEEL
10
4
Casing Diameter to the time the ti

Number of Direction/ Elev/Diff Site DΒ Map Key Records Distance (m) (m) Results of Well Yield Testing 991501219 Pump Test ID: Pump Set At: Static Level: 6.0 10.0 Final Level After Pumping:

Pumping Rate: 5.0 Flowing Rate: Recommended Pump Rate: 5.0 Levels UOM: Rate UOM: **GPM** Water State After Test Code: Water State After Test: **CLEAR** Pumping Test Method: **Pumping Duration HR:** 1 **Pumping Duration MIN:** 0

20.0

No

Flowing:

Recommended Pump Depth:

Water Details

933453912 Water ID: Layer:

Kind Code: Kind: **FRESH** Water Found Depth: 20.0 Water Found Depth UOM: ft

25 1 of 1 W/153.5 88.9 / 0.00 PE4288 - 3484 Innes Road **EHS** Orléans ON K1C 1T1

Order No: 21082300225

Status:

Report Type: Standard Report Report Date: 26-AUG-21 23-AUG-21 Date Received:

Previous Site Name: Lot/Building Size: Additional Info Ordered: Nearest Intersection: Municipality:

Client Prov/State: ON Search Radius (km): .25

-75.526183 X: Y: 45.4467084

26 1 of 1 NW/71.0 88.9 / 0.00 **BORE** ON

Borehole ID: 615236 Inclin FLG: No OGF ID: 215516178 SP Status: Status: Surv Elev: No Borehole Type:

Use:

Completion Date: Static Water Level:

10.2 Primary Water Use:

Sec. Water Use:

Total Depth m: -999

Depth Ref: **Ground Surface**

Depth Elev: Drill Method:

Orig Ground Elev m: 91.4 Elev Reliabil Note: DEM Ground Elev m: 91.3

Concession: Location D: Survey D:

Initial Entry Piezometer: No Primary Name: Municipality: Lot:

Township: Latitude DD.

45.448169 Longitude DD: -75.524937 UTM Zone: 18

Easting: 458951 Northing: 5032872 Location Accuracy:

Accuracy: Not Applicable

Number of Direction/ Elev/Diff Site DΒ Map Key Distance (m) (m)

Records

Comments:

Borehole Geology Stratum

Geology Stratum ID: 218400891 Mat Consistency: Soft

Material Moisture: Top Depth: .9 Bottom Depth: Material Texture: Material Color: Grey Non Geo Mat Type: Material 1: Bedrock Geologic Formation:

Material 2: Limestone Geologic Group: Material 3: Geologic Period: Material 4: Depositional Gen:

Gsc Material Description:

Stratum Description: BEDROCK. GREY, SOFT, STIFF, FISSURED. 00000 025 00065 075 00000037ROCK. BEDROCK. WAT **Note:

Many records provided by the department have a truncated [Stratum Description] field.

Depositional Gen:

Geology Stratum ID: 218400890 Mat Consistency: Top Depth: Material Moisture: 0 Bottom Depth: .9 Material Texture: Material Color: Non Geo Mat Type: Material 1: Clay Geologic Formation: Material 2: Stones Geologic Group: Material 3: Geologic Period:

Material 4: Gsc Material Description:

CLAY. Stratum Description:

Source

Source Type: Data Survey Source Appl: Spatial/Tabular

Source Orig: Geological Survey of Canada Source Iden: Source Date: 1956-1972 Scale or Res: Varies NAD27 Confidence: M Horizontal:

Observatio: Verticalda: Mean Average Sea Level

Source Name: Urban Geology Automated Information System (UGAIS) File: OTTAWA2.txt RecordID: 077440 NTS_Sheet: 31G05H Source Details:

Reliable information but incomplete. Confiden 1:

Source List

Source Identifier: NAD27 Horizontal Datum:

Source Type: Data Survey Vertical Datum: Mean Average Sea Level Source Date: 1956-1972 Projection Name: Universal Transverse Mercator Scale or Resolution: Varies

Source Name: Urban Geology Automated Information System (UGAIS)

Geological Survey of Canada Source Originators:

27 1 of 1 WSW/199.3 88.9 / 0.00 2305 Page Rd

Ottawa ON K1W 1H3

EHS

Order No: 22011900082

20121221030 Order No: Nearest Intersection:

Ottawa Gloucester Ward Status: Municipality:

Report Type: Standard Report Client Prov/State: ON 07-JAN-13 Report Date: Search Radius (km): .25 Date Received: 21-DEC-12 X: -75.526105 single family dwelling Previous Site Name: Y: 45.445734

possible garden centre

Lot/Building Size: 0.89 hectare

Additional Info Ordered:

28 1 of 1 NNE/137.0 89.9 / 1.03 lot 4 con 3 ON WWIS

Well ID: 1501408 Data Entry Status:

Construction Date:Data Src:1Primary Water Use:DomesticDate Received:12/3/1963

Sec. Water Use: 0 Selected Flag: True Final Well Status: Water Supply Abandonment Rec:

Water Type: Contractor: 1504
Casing Material: Form Version: 1
Audit No: Owner:

Tag: Street Name: Construction Method: County:

 Construction Method:
 County:
 OTTAWA

 Elevation (m):
 Municipality:
 GLOUCESTER TOWNSHIP

 Elevation Reliability:
 Site Info:

 Depth to Bedrock:
 Lot:
 004

 Well Depth:
 Concession:
 03

Overburden/Bedrock: Concession. OF
Pump Rate: Easting NAD83:
Static Water Level: Northing NAD83:

Flowing (Y/N):
Flow Rate:
UTM Reliability:
Clear/Cloudy:

PDF URL (Map): https://d2khazk8e83rdv.cloudfront.net/moe_mapping/downloads/2Water/Wells_pdfs/150\150\1408.pdf

Additional Detail(s) (Map)

 Well Completed Date:
 1963/11/11

 Year Completed:
 1963

 Depth (m):
 12.8016

 Latitude:
 45.4484507291454

 Longitude:
 -75.5218698169808

 Path:
 150\1501408.pdf

Bore Hole Information

Bore Hole ID: 10023451 **Elevation:** 91.218261

 DP2BR:
 2.00
 Elevrc:

 Spatial Status:
 Zone:
 18

 Code OB:
 r
 East83:
 459190.80

 Code OB Date:
 Podrock
 Month 93:
 5032003.00

 Code OB Desc:
 Bedrock
 North83:
 5032902.00

 Open Hole:
 Org CS:

Cluster Kind: UTMRC: 5

Date Completed: 11-Nov-1963 00:00:00 **UTMRC Desc:** margin of error : 100 m - 300 m

Order No: 22011900082

Remarks: Location Method: p

Elevrc Desc:
Location Source Date:

Overburden and Bedrock

Materials Interval

Improvement Location Source: Improvement Location Method: Source Revision Comment: Supplier Comment:

Formation ID: 930991763

Layer: 2
Color: 2
General Color: GREY
Mat1: 15

Most Common Material: LIMESTONE

Mat2:

Mat2 Desc: Mat3: Mat3 Desc:

Formation Top Depth: 2.0
Formation End Depth: 42.0
Formation End Depth UOM: ft

Overburden and Bedrock

Materials Interval

Formation ID: 930991762

Layer:

Color:

General Color:

Mat1: 02

Most Common Material: TOPSOIL

Mat2: Mat2 Desc: Mat3: Mat3 Desc:

Formation Top Depth: 0.0 Formation End Depth: 2.0 Formation End Depth UOM: ft

Method of Construction & Well

<u>Use</u>

Method Construction ID:961501408Method Construction Code:7

Method Construction: Diamond

Other Method Construction:

Pipe Information

 Pipe ID:
 10572021

 Casing No:
 1

Comment: Alt Name:

Construction Record - Casing

Casing ID: 930039787

Layer: 2 Material: 4

Open Hole or Material: OPEN HOLE

Depth From:

Depth To: 42
Casing Diameter: 2
Casing Diameter UOM: inch
Casing Depth UOM: ft

Construction Record - Casing

Casing ID: 930039786

Layer: 1
Material: 1
Open Hole or Material: STEEL

Depth From:

Depth To: 12
Casing Diameter: 2
Casing Diameter UOM: inch
Casing Depth UOM: ft

Results of Well Yield Testing

Pump Test ID: 991501408

Pump Set At:

Static Level: 20.0
Final Level After Pumping: 48.0
Recommended Pump Depth: 20.0
Pumping Rate: 6.0
Flowing Rate:
Recommended Pump Rate: 5.0
Levels UOM: ft
Rate UOM: GPM

Rate UOM:

Water State After Test Code:

Water State After Test:

Pumping Test Method:

Pumping Duration HR:

Pumping Duration MIN:

O

Flowing:

CPM

CLEAR

2

CLEAR

0

No

Water Details

 Water ID:
 933454115

 Layer:
 1

 Kind Code:
 1

 Kind:
 FRESH

 Water Found Depth:
 42.0

 Water Found Depth UOM:
 ft

29 1 of 1 N/95.0 88.9 / 0.00 lot 4 con 3 ON WWIS

Well ID: 1518180 Data Entry Status:
Construction Date: Data Src:

4/5/1983 Primary Water Use: Domestic Date Received: Sec. Water Use: 0 Selected Flag: True Final Well Status: Water Supply Abandonment Rec: Water Type: Contractor: 1504 Casing Material: Form Version:

Casing Material: Form Version Audit No: Owner: Tag: Street Name:

Construction Method: County: OTTAWA

Elevation (m):Municipality:GLOUCESTER TOWNSHIPElevation Reliability:Site Info:

Depth to Bedrock:Lot:004Well Depth:Concession:03Overburden/Bedrock:Concession Name:OF

Overburden/Bedrock: Concession Name: OF Pump Rate: Easting NAD83:

Static Water Level:Northing NAD83:Flowing (Y/N):Zone:

Flow Rate: UTM Reliability: Clear/Cloudy:

PDF URL (Map): https://d2khazk8e83rdv.cloudfront.net/moe_mapping/downloads/2Water/Wells_pdfs/151\1518180.pdf

Order No: 22011900082

Additional Detail(s) (Map)

 Well Completed Date:
 1982/06/17

 Year Completed:
 1982

 Depth (m):
 25.2984

 Latitude:
 45.4486181786064

 Longitude:
 -75.5226514344141

151\1518180.pdf Path:

Bore Hole Information

Bore Hole ID: 10040050 Elevation: DP2BR: 4.00 Elevrc:

Spatial Status:

Code OB:

Code OB Desc: Bedrock

Open Hole:

Cluster Kind:

Date Completed: 17-Jun-1982 00:00:00

Remarks: Elevrc Desc:

Location Source Date:

Improvement Location Source: Improvement Location Method: Source Revision Comment: Supplier Comment:

Overburden and Bedrock

Materials Interval

931037615 Formation ID: Layer: 2 Color: General Color: **GREY** Mat1: 15

LIMESTONE Most Common Material:

Mat2: Mat2 Desc: Mat3: Mat3 Desc:

Formation Top Depth: 4.0 Formation End Depth: 83.0 Formation End Depth UOM: ft

Overburden and Bedrock

Materials Interval

Formation ID: 931037614

Layer: Color: **BROWN** General Color: Mat1: 14 **HARDPAN**

Most Common Material:

Mat2: Mat2 Desc: Mat3: Mat3 Desc:

Formation Top Depth: 0.0 Formation End Depth: 4.0 Formation End Depth UOM:

Method of Construction & Well

Use

Method Construction ID: 961518180

Method Construction Code:

Method Construction: Rotary (Air)

Other Method Construction:

90.906738

18 Zone:

459129.80 East83: North83: 5032921.00

Org CS:

UTMRC:

UTMRC Desc: margin of error: 30 m - 100 m

Order No: 22011900082

Location Method:

Pipe Information

Pipe ID: 10588620

Casing No: Comment: Alt Name:

Construction Record - Casing

Casing ID: 930069941

Layer: 1
Material: 1
Open Hole or Material: STEEL

Depth From:

Depth To:21Casing Diameter:6Casing Diameter UOM:inchCasing Depth UOM:ft

Results of Well Yield Testing

Pump Test ID: 991518180

Pump Set At:

Static Level: 13.0 Final Level After Pumping: 0.08 Recommended Pump Depth: 70.0 Pumping Rate: 5.0 Flowing Rate: Recommended Pump Rate: 5.0 Levels UOM: **GPM** Rate UOM: Water State After Test Code: **CLEAR** Water State After Test: Pumping Test Method: **Pumping Duration HR:** 1 0 **Pumping Duration MIN:** No Flowing:

Draw Down & Recovery

 Pump Test Detail ID:
 934103499

 Test Type:
 Recovery

 Test Duration:
 15

 Test Level:
 20.0

 Test Level UOM:
 ft

Draw Down & Recovery

 Pump Test Detail ID:
 934639310

 Test Type:
 Recovery

 Test Duration:
 45

 Test Level:
 13.0

 Test Level UOM:
 ft

Draw Down & Recovery

 Pump Test Detail ID:
 934378252

 Test Type:
 Recovery

 Test Duration:
 30

 Test Level:
 13.0

 Test Level UOM:
 ft

Number of Direction/ Elev/Diff Site DΒ Map Key Distance (m) (m)

Records

Draw Down & Recovery

Pump Test Detail ID: 934897354 Test Type: Recovery Test Duration: 60 13.0 Test Level: Test Level UOM: ft

Water Details

Pipeline Type:

Water ID: 933474839 Layer: Kind Code: **FRESH** Kind: Water Found Depth: 83.0 Water Found Depth UOM: ft

W/188.2 **30** 1 of 4 88.9 / 0.00 JEANNINE T KNIGHTON **PINC**

2305 PAGE RD,,OTTAWA,ON,K1W 1H3,CA

E-mail

ON

Incident ID: Pipe Material:

Incident No: 1449252 Natural Gas Fuel Category: Incident Reported Dt: 7/30/2014 Health Impact:

Type: FS-Pipeline Incident Environment Impact:

Status Code: Property Damage: Yes

Tank Status: Pipeline Damage Reason Est Service Interrupt: Task No: 5122923 Enforce Policy: Yes

Spills Action Centre: Public Relation: Fuel Type: Pipeline System:

PSIG: Fuel Occurrence Tp:

Date of Occurrence: FS-Perform P-line Inc Invest Attribute Category:

2014/07/30 Occurrence Start Dt: Regulator Location: Depth: Method Details:

JEANNINE T KNIGHTON **Customer Acct Name:**

2305 PAGE RD,,OTTAWA,ON,K1W 1H3,CA Incident Address: Operation Type:

Regulator Type: 2305 PAGÉ RD, ORLÉANS - PIPELINE HIT - 2" Summary:

Reported By: Peter O'Gorman - Enbridge

Affiliation: Occurrence Desc:

Damage Reason: Excavation practices not sufficient

Notes:

W/188.2 **30** 2 of 4 88.9 / 0.00 2305 Pagé Road **EHS**

Orléans ON K1W 1H3

20190219164 Order No: Nearest Intersection: Status: Municipality:

Report Type: Standard Report Client Prov/State: ON Report Date: 21-FEB-19 Search Radius (km): .25

-75.526365 Date Received: 19-FEB-19 X: Previous Site Name: Y: 45.446049

Lot/Building Size: Additional Info Ordered: City Directory; Aerial Photos

30 3 of 4 W/188.2 88.9 / 0.00 PIPELINE HIT - 1 1/4" **PINC** 2305 PAGE RD,,ORLÉANS,ON,K1W 1H3,CA

Number of Direction/ Elev/Diff Site DΒ Map Key

Records Distance (m) (m)

Incident ID:

1455758 Incident No: Incident Reported Dt: 8/11/2014

Type: Status Code: Tank Status:

Task No:

Non Mandated

FS-Pipeline Incident

Spills Action Centre: Fuel Type:

Fuel Occurrence Tp: Date of Occurrence:

Occurrence Start Dt: Depth:

Customer Acct Name:

Incident Address: Operation Type: Pipeline Type: Regulator Type: Summary: Reported By:

Affiliation: Occurrence Desc: Damage Reason:

PIPELINE HIT - 1 1/4"

2305 PAGE RD,,ORLÉANS,ON,K1W 1H3,CA

88.9 / 0.00

Notes:

Order No:

31

30 4 of 4 W/188.2

21101900023

Status: **Custom Report** Report Type: Report Date: 22-OCT-21

Date Received: 19-OCT-21

Previous Site Name: Lot/Building Size:

Additional Info Ordered:

Fire Insur. Maps and/or Site Plans

WNW/106.1 88.9 / 0.00

Well ID: 1501218

1 of 1

Construction Date:

Primary Water Use: Domestic

Sec. Water Use:

Final Well Status: Water Supply

Water Type: Casing Material: Audit No:

Tag:

Construction Method:

Elevation (m): Elevation Reliability: Depth to Bedrock:

Well Depth: Overburden/Bedrock: Pump Rate:

Static Water Level: Flowing (Y/N): Flow Rate:

Clear/Cloudy:

Fuel Category: Health Impact: Environment Impact:

Pipe Material:

ON

Property Damage: Service Interrupt: Enforce Policy: Public Relation: Pipeline System:

PSIG:

Attribute Category: Regulator Location:

Method Details:

2305 Pagé Road Orléans ON K1W 1H3

Nearest Intersection: Municipality:

Client Prov/State: ON Search Radius (km): .2

X: -75.5262811 Y: 45.4461769

Data Entry Status:

lot 5 con 2

ON

Data Src:

Date Received: 12/6/1960 Selected Flag: True

Abandonment Rec:

Contractor: 1629 Form Version: 1

Owner: Street Name:

OTTAWA County:

GLOUCESTER TOWNSHIP Municipality: Site Info:

Lot:

005 Concession: 02 OF Concession Name:

Easting NAD83: Northing NAD83:

Zone:

UTM Reliability:

EHS

WWIS

PDF URL (Map): https://d2khazk8e83rdv.cloudfront.net/moe_mapping/downloads/2Water/Wells_pdfs/150\150\1218.pdf

Additional Detail(s) (Map)

 Well Completed Date:
 1960/12/06

 Year Completed:
 1960

 Depth (m):
 11.2776

 Latitude:
 45.4474418679155

 Longitude:
 -75.5259526163014

 Path:
 150\1501218.pdf

Bore Hole Information

Bore Hole ID: 10023261 **Elevation:** 91.277290

DP2BR: 1.00 Elevrc: Spatial Status: Zone:

 Spatial Status:
 Zone:
 18

 Code OB:
 r
 East83:
 458870.80

 Code OB Desc:
 Bedrock
 North83:
 5032792.00

 Open Hole:
 Org CS:

Cluster Kind: UTMRC:

Date Completed: 06-Dec-1960 00:00:00 **UTMRC Desc:** margin of error : 100 m - 300 m

Remarks: Location Method: p

Location Source Date:

Improvement Location Source: Improvement Location Method: Source Revision Comment:

Supplier Comment:

Overburden and Bedrock Materials Interval

Formation ID: 930991266

Layer: 1

Color:

General Color:

Mat1: 09

Most Common Material: MEDIUM SAND

Mat2: Mat2 Desc: Mat3: Mat3 Desc:

Formation Top Depth: 0.0 Formation End Depth: 1.0 Formation End Depth UOM: ft

Overburden and Bedrock Materials Interval

Formation ID: 930991267

 Layer:
 2

 Color:
 2

 General Color:
 GREY

 Mat1:
 15

Most Common Material: LIMESTONE

Mat2: Mat2 Desc: Mat3: Mat3 Desc:

Formation Top Depth: 1.0
Formation End Depth: 37.0

Formation End Depth UOM:

Method of Construction & Well

<u>Use</u>

Method Construction ID:961501218Method Construction Code:1Method Construction:Cable Tool

Other Method Construction:

Pipe Information

 Pipe ID:
 10571831

 Casing No:
 1

 Comment:
 1

Alt Name:

Construction Record - Casing

Casing ID: 930039416

Layer: 2 Material: 4

Open Hole or Material: OPEN HOLE

Depth From:

Depth To: 37
Casing Diameter: 2
Casing Diameter UOM: inch
Casing Depth UOM: ft

Construction Record - Casing

Casing ID: 930039415

Layer: 1
Material: 1

Open Hole or Material: STEEL

Depth From:
Depth To: 6
Casing Diameter: 2
Casing Diameter UOM: inch
Casing Depth UOM: ft

Results of Well Yield Testing

Pump Test ID: 991501218

Pump Set At:

Static Level:8.0Final Level After Pumping:20.0Recommended Pump Depth:20.0Pumping Rate:4.0

Flowing Rate:

Recommended Pump Rate: 2.0 **Levels UOM:** ft

Rate UOM:

Water State After Test Code:

Water State After Test:

CLEAR

Pumping Test Method:

Pumping Duration HR:

Pumping Duration MIN:

O

Flowing:

No

Water Details

Number of Direction/ Elev/Diff Site DΒ Map Key Records Distance (m) (m)

Water ID: 933453911

Layer: Kind Code: Kind: **FRESH** Water Found Depth: 37.0 Water Found Depth UOM: ft

ENE/217.3 **32** 1 of 1 89.9 / 1.00 3636 Innes Rd **EHS** Ottawa ON K1C1T1

Order No: 20170925050

Status: С

Report Type: Custom Report 06-OCT-17 Report Date: 25-SEP-17 Date Received:

Previous Site Name: Lot/Building Size: Additional Info Ordered: Nearest Intersection: Municipality:

Client Prov/State: ON

Search Radius (km): .25 X:

-75.520375 Y: 45.447868

Order No: 22011900082

1 of 1 NNE/124.7 88.9 / 0.00 lot 5 con 2 **33 WWIS** ON

Well ID: 1501227 Data Entry Status:

Construction Date: Data Src:

2/16/1966 Primary Water Use: Commerical Date Received: Sec. Water Use: Selected Flag: True 0

Final Well Status: Water Supply Abandonment Rec: 3504 Water Type: Contractor:

Casing Material: Form Version: 1 Audit No: Owner: Tag: Street Name:

County:

Construction Method: OTTAWA Elevation (m): Municipality: **GLOUCESTER TOWNSHIP**

Elevation Reliability: Site Info: Depth to Bedrock: Lot: 005

Well Depth: 02 Concession: Overburden/Bedrock: Concession Name: OF Easting NAD83: Pump Rate:

Static Water Level: Northing NAD83: Flowing (Y/N): Zone:

UTM Reliability: Flow Rate:

Clear/Cloudy:

https://d2khazk8e83rdv.cloudfront.net/moe_mapping/downloads/2Water/Wells_pdfs/150\1501227.pdf PDF URL (Map):

Additional Detail(s) (Map)

Well Completed Date: 1966/01/03 Year Completed: 1966 Depth (m): 20.7264

45.448808424724 Latitude: Longitude: -75.5223846407465 Path: 150\1501227.pdf

Bore Hole Information

Bore Hole ID: 10023270 Elevation: 90.809173

20.00 DP2BR: Elevrc:

Spatial Status: Zone: 18

Code OB: East83: 459150.80 Code OB Desc: **Bedrock** North83: 5032942.00

Org CS:

UTMRC:

UTMRC Desc:

Location Method:

margin of error: 100 m - 300 m

Order No: 22011900082

Open Hole: Cluster Kind:

03-Jan-1966 00:00:00 Date Completed:

Remarks:

Elevrc Desc:

Location Source Date:

Improvement Location Source: Improvement Location Method: Source Revision Comment: Supplier Comment:

Overburden and Bedrock

Materials Interval

Formation ID: 930991285

Layer:

Color:

General Color:

Mat1: 15

Most Common Material: LIMESTONE

Mat2: Mat2 Desc: Mat3: Mat3 Desc:

Formation Top Depth: 20.0 Formation End Depth: 68.0 Formation End Depth UOM: ft

Overburden and Bedrock

Materials Interval

Formation ID: 930991284

Layer:

Color:

General Color:

Mat1: 05

CLAY Most Common Material: Mat2:

Mat2 Desc: Mat3: Mat3 Desc:

Formation Top Depth: 0.0 Formation End Depth: 20.0 Formation End Depth UOM: ft

Method of Construction & Well

<u>Use</u>

Method Construction ID: 961501227

Method Construction Code:

Method Construction: Cable Tool

Other Method Construction:

Pipe Information

Pipe ID: 10571840

Casing No:

Comment: Alt Name:

Construction Record - Casing

DΒ Map Key Number of Direction/ Elev/Diff Site Records Distance (m) (m) Casing ID: 930039435 Layer: 2 Material: Open Hole or Material: **OPEN HOLE** Depth From: 68 Depth To: Casing Diameter: 5 Casing Diameter UOM: inch Casing Depth UOM: ft Construction Record - Casing 930039434 Casing ID: Layer: Material: Open Hole or Material: STEEL Depth From: 22 Depth To: Casing Diameter: 5 Casing Diameter UOM: inch Casing Depth UOM: ft Results of Well Yield Testing Pump Test ID: 991501227 Pump Set At: Static Level: 4.0 Final Level After Pumping: 20.0 Recommended Pump Depth: 30.0 **Pumping Rate:** 8.0 Flowing Rate: Recommended Pump Rate: 8.0 Levels UOM: GPM Rate UOM: Water State After Test Code: 2 CLOUDY Water State After Test: Pumping Test Method: 1 **Pumping Duration HR:** Pumping Duration MIN: 0 Flowing: No

Water Details

 Water ID:
 933453921

 Layer:
 2

 Kind Code:
 1

 Kind:
 FRESH

 Water Found Depth:
 62.0

 Water Found Depth UOM:
 ft

Water Details

 Water ID:
 933453920

 Layer:
 1

 Kind Code:
 1

 Kind:
 FRESH

 Water Found Depth:
 40.0

 Water Found Depth UOM:
 ft

 34
 1 of 6
 WNW/124.4
 88.9 / 0.00
 3493 and 3497 Innes road

 Orléans ON K1C 1T1
 EHS

88.9 / 0.00

88.9 / 0.00

88.9 / 0.00

Order No: 20200526116

Status: C

Report Type: RSC Report (Urban)
Report Date: 29-MAY-20

WNW/124.4

WNW/124.4

Date Received: 26-MAY-20

Previous Site Name:

34

34

Lot/Building Size: 043 ha

2 of 6

Additional Info Ordered: City Directory

Nearest Intersection:

Municipality:

Client Prov/State: ON Search Radius (km): 3

X: -75.52619778 **Y:** 45.44756373

 Order No:
 20200526116

 Status:
 C

Report Type: RSC Report (Urban)

Report Date: 29-MAY-20 Date Received: 26-MAY-20

Previous Site Name:

Lot/Building Size: 043 ha

3 of 6

Additional Info Ordered: City Directory

3493 and 3497 Innes road Orléans ON K1C 1T1

Nearest Intersection:

Municipality:
Client Prov/State:
Search Radius (km):
3

X: -75.52619778 **Y**: 45.44756373

EHS

EHS

EHS

EHS

Order No: 22011900082

Order No: 20200526116

Status: C

Report Type: RSC Report (Urban)
Report Date: 29-MAY-20

Date Received: 26-MAY-20

Previous Site Name:

Lot/Building Size: 043 ha

Additional Info Ordered: City Directory

3493 and 3497 Innes road Orléans ON K1C 1T1

Nearest Intersection:

Municipality: Client Prov/State:

Client Prov/State: ON Search Radius (km): .3

X: -75.52619778 **Y:** 45.44756373

34 4 of 6 WNW/124.4 88.9 / 0.00

Order No: 20200526116

Status: C

Report Type: RSC Report (Urban)
Report Date: 29-MAY-20

Date Received: 26-MAY-20
Previous Site Name:

Lot/Building Size: 043 ha

Additional Info Ordered: City Directory

3493 and 3497 Innes road Orléans ON K1C 1T1

Nearest Intersection: Municipality:

Client Prov/State: ON

Search Radius (km): .3

X: -75.52619778 **Y:** 45.44756373

Order No: 20200526116

5 of 6

Status:CReport Type:RSC Report (Urban)Report Date:29-MAY-20

Date Received: 26-MAY-20

Previous Site Name:

Lot/Building Size: 043 ha

Additional Info Ordered: City Directory

3493 and 3497 Innes road Orléans ON K1C 1T1

Nearest Intersection: Municipality:

Client Prov/State: ON Search Radius (km): .3

X: -75.52619778 **Y**: 45.44756373

WNW/124.4

34

Number of Direction/ Elev/Diff Site DΒ Map Key Records Distance (m) (m)

WNW/124.4 34 6 of 6 88.9 / 0.00 3493 and 3497 Innes road Orléans ON K1C 1T1

Order No: 20200526116 Nearest Intersection: Municipality: Status:

Report Type: RSC Report (Urban) Client Prov/State: ON 29-MAY-20 Search Radius (km): Report Date: .3 Date Received: 26-MAY-20 -75.52619778 X:

Previous Site Name:

Lot/Building Size: 043 ha

1 of 1

35

Additional Info Ordered: City Directory

lot 5 con 2

ON

45.44756373

Y:

EHS

WWIS

Order No: 22011900082

Well ID: 1501220 Data Entry Status:

W/168.8

Construction Date: Data Src:

9/5/1962 Primary Water Use: Domestic Date Received: Sec. Water Use: Selected Flag: True

88.9 / 0.00

Water Supply Final Well Status: Abandonment Rec: Water Type: Contractor: 1504 Casing Material: Form Version:

Audit No: Owner: Tag: Street Name:

Construction Method: County: **OTTAWA**

Elevation (m): Municipality: **GLOUCESTER TOWNSHIP** Elevation Reliability: Site Info:

005 Depth to Bedrock: Lot: Well Depth: Concession: 02 OF

Overburden/Bedrock: Concession Name: Pump Rate: Easting NAD83: Static Water Level: Northing NAD83:

Flowing (Y/N): Zone:

Flow Rate: UTM Reliability: Clear/Cloudy:

https://d2khazk8e83rdv.cloudfront.net/moe_mapping/downloads/2Water/Wells_pdfs/150\1501220.pdf PDF URL (Map):

Additional Detail(s) (Map)

Well Completed Date: 1962/07/16 Year Completed: 1962 Depth (m): 11.2776

45.447078593807 Latitude: Longitude: -75.5266525658378 150\1501220.pdf Path:

Bore Hole Information

Bore Hole ID: 10023263 Elevation: 90.932769

DP2BR: 0.00 Elevrc:

Spatial Status: Zone: 18

Code OB: East83: 458815.80 Code OB Desc: Bedrock North83: 5032752.00

Open Hole: Org CS: Cluster Kind: UTMRC:

16-Jul-1962 00:00:00 Date Completed: **UTMRC Desc:** margin of error: 100 m - 300 m

Remarks: Location Method: Elevrc Desc:

Location Source Date:

Improvement Location Source: Improvement Location Method:

Source Revision Comment:

Supplier Comment:

Overburden and Bedrock

Materials Interval

Formation ID: 930991270

 Layer:
 1

 Color:
 2

 General Color:
 GREY

 Mat1:
 15

Most Common Material: LIMESTONE

Mat2: Mat2 Desc: Mat3: Mat3 Desc:

Formation Top Depth: 0.0 Formation End Depth: 37.0 Formation End Depth UOM: ft

Method of Construction & Well

<u>Use</u>

Method Construction ID: 961501220

Method Construction Code: 7

Method Construction: Diamond Other Method Construction:

Pipe Information

Pipe ID: 10571833

Casing No: Comment: Alt Name:

Construction Record - Casing

Casing ID: 930039419

Layer: 1
Material: 1
Open Hole or Material: STEEL

Depth From:

Depth To:8Casing Diameter:2Casing Diameter UOM:inchCasing Depth UOM:ft

Construction Record - Casing

Casing ID: 930039420

Layer: 2 Material: 4

Open Hole or Material: OPEN HOLE

Depth From:

Depth To: 37
Casing Diameter: 2
Casing Diameter UOM: inch
Casing Depth UOM: ft

Results of Well Yield Testing

| Мар Кеу | Number Records | | Direction/ Distance (m) | Elev/Diff (m) | Site | | DB |
|--|-------------------|------------|----------------------------|------------------|--------------------|----------------|------|
| Pump Test ID: | | | 991501220 | | | | |
| Pump Set At | : | | | | | | |
| Static Level: | | | 4.0 | | | | |
| Final Level After Pumping: | | | 20.0 | | | | |
| Recommended Pump Depth: Pumping Rate: | | eptn: | 20.0 8.0 | | | | |
| Flowing Rate | | | 0.0 | | | | |
| Recommended Pump Rate: | | ate. | 8.0 | | | | |
| Levels UOM: | • | 110. | ft | | | | |
| Rate UOM: | | | GPM | | | | |
| Water State | After Test C | ode: | 1 | | | | |
| Water State After Test: | | | CLEAR | | | | |
| Pumping Test Method: | | | 1 | | | | |
| Pumping Duration HR: | | | 2 | | | | |
| Pumping Duration MIN: | | | 0 | | | | |
| Flowing: | | | No | | | | |
| | | | | | | | |
| Water Details | <u>S</u> | | | | | | |
| Water ID: | | | 933453913 | | | | |
| Layer: | | | 1 | | | | |
| Kind Code: | | | 1 | | | | |
| Kind: | | | FRESH | | | | |
| Water Found Depth: | | | 37.0 | | | | |
| Water Found Depth UOM: | | 1 : | ft | | | | |
| 36 | 1 of 1 | | W/168.7 | 88.9 / 0.00 | | | |
| | | | | | ON | | BORE |
| Borehole ID: | | 615215 | | | Inclin FLG: | No | |
| OGF ID: | | 21551615 | 57 | | SP Status: | Initial Entry | |
| Status: | | | | | Surv Elev: | No | |
| Type: | | Borehole | | | Piezometer: | No | |
| Use: | | | | | Primary Name: | | |
| Completion I | Date: | JUL-1962 | 2 | | Municipality: | | |
| Static Water Level: 2.7 | | 2.7 | | | Lot: | | |
| Primary Water Use: | | | | | Township: | | |
| Sec. Water Use: | | | | | Latitude DD: | 45.447081 | |
| · · · · · · · · · · · · · · · · · · · | | 11.3 | | | Longitude DD: | -75.526653 | |
| | | Ground S | Surface | | UTM Zone: | 18 | |
| Depth Elev: | | | | | Easting: | 458816 | |
| Drill Method: | | 00.7 | | | Northing: | 5032752 | |
| 3 | | 92.7 | | | Location Accuracy: | Not Applicable | |
| Elev Reliabil Note: | | 00.0 | | | Accuracy: | Not Applicable | |
| DEM Ground Elev m: 90.9 | | 90.9 | | | | | |

Borehole Geology Stratum

Concession: Location D: Survey D: Comments:

218400843 Geology Stratum ID: Mat Consistency: Top Depth: Material Moisture: 0 Bottom Depth: 11.3 Material Texture: Material Color: Non Geo Mat Type: Grey Material 1: Limestone Geologic Formation: Geologic Group: Material 2: Material 3: Geologic Period: Material 4: Depositional Gen:

Gsc Material Description:

Stratum Description: LIMESTONE. GREY. WATER STABLE AT 295.0 FEET.0200E. BEDROCK. 10DROCK. BEDROCK. BEDRO

**Note: Many records provided by the department have a truncated [Stratum Description] field.

Number of Direction/ Elev/Diff Site DΒ Map Key

Records Distance (m)

(m)

Source

Data Survey Source Type: Source Appl: Spatial/Tabular Source Orig: Geological Survey of Canada Source Iden:

Varies Source Date: 1956-1972 Scale or Res:

Confidence: NAD27 Horizontal: Mean Average Sea Level Observatio: Verticalda:

Source Name: Urban Geology Automated Information System (UGAIS) Source Details: File: OTTAWA2.txt RecordID: 07723 NTS_Sheet:

Confiden 1:

Source List

Source Identifier: Horizontal Datum: NAD27

Source Type: **Data Survey** Vertical Datum: Mean Average Sea Level Source Date: 1956-1972 Universal Transverse Mercator Projection Name:

Scale or Resolution: Varies

Source Name: Urban Geology Automated Information System (UGAIS)

Source Originators: Geological Survey of Canada

37 1 of 9 N/135.3 88.9 / 0.00 **BELL CANADA GEN**

3605 INNIS ROAD **CUMBERLAND TWP. ON K1C 1T1**

ON0473533 Generator No: Status: SIC Code: 4821 Co Admin:

Choice of Contact: TELECOMMUN. CARRRIERS SIC Description: Approval Years: 97,98,99,00,02,03,04 Phone No Admin: PO Box No: Contam. Facility:

MHSW Facility: Country:

Detail(s)

Waste Class: 146

Waste Class Desc: OTHER SPECIFIED INORGANICS

Waste Class:

Waste Class Desc: ALKALINE WASTES - HEAVY METALS

37 2 of 9 N/135.3 88.9 / 0.00 **BELL (OUT OF BUSINESS) GEN**

3605 INNIS ROAD

CUMBERLAND TWP. ON K1C 1T1

Order No: 22011900082

ON0473533 Generator No: Status: SIC Code: 4821 Co Admin:

SIC Description: TELECOMMUN. CARRRIERS Choice of Contact: Approval Years: Phone No Admin: PO Box No: Contam. Facility: Country: MHSW Facility:

Detail(s)

Waste Class:

OTHER SPECIFIED INORGANICS Waste Class Desc:

Waste Class:

ALKALINE WASTES - HEAVY METALS Waste Class Desc:

Map Key Number of Direction/ Elev/Diff Site DΒ Records Distance (m) (m) 88.9 / 0.00 37 3 of 9 N/135.3 **BELL CANADA GEN 3605 INNIS ORLEANS ON K1C 1T1** Generator No: ON4745213 Status: SIC Code: Co Admin: SIC Description: Choice of Contact: Approval Years: 05 Phone No Admin: Contam. Facility: PO Box No: Country: MHSW Facility: Detail(s) Waste Class: 221 LIGHT FUELS Waste Class Desc: Waste Class: 251 Waste Class Desc: **OIL SKIMMINGS & SLUDGES** Waste Class: 252 Waste Class Desc: WASTE OILS & LUBRICANTS 37 4 of 9 N/135.3 88.9 / 0.00 Bell Canada **DTNK** Innis Rd 3605, Orleans ON **ORLEANS ON Delisted Commercial Fuel Oil Tanks** Licence No: Facility Type: Registration No: 200204-1519 Fuel Type: Posse File No: FS OIL 2006-00410 **Corrosion Protection:** Posse Reg No: NBR: Instance No: Contact Name: c/o Alain Naud Status Name: Contact Address: 3685 Aylmer - Bureau 200 Tank Type: Contact Address2: Tank Size: 4546 L Contact Suite: Fiberglass reinforced plastic Montreal Tank Material: Contact City: Tk Age(as of 05/1992): 12 yrs Contact Prov: QC Tank Address: Innis Rd 3605, Orleans ON Contact Postal: H2X 2C5 Instance Type: Province: Instance Creation Dt: Letter Sent: Instance Install Dt: Context: Distributor: Esso Item: Item Desc: Comments: Device Instld Loc: Description: Original Source: CFOT Record Date: Up to Apr 2013 **37** 5 of 9 N/135.3 88.9 / 0.00 Bell Canada CA 3605 Innes Road Ottawa ON K1C 1T1 7407-5V5LMA Certificate #:

Order No: 22011900082

 Certificate #:
 7407-5V5LM/

 Application Year:
 2004

 Issue Date:
 1/12/2004

 Approval Type:
 Air

 Status:
 Approved

Application Type: Client Name: Client Address:

Number of Direction/ Elev/Diff Site DΒ Map Key Distance (m) (m)

Records

Client City: Client Postal Code: Project Description: Contaminants:

Emission Control:

37 6 of 9 N/135.3 88.9 / 0.00 **BELL CANADA**

3605 INNES RD OTTAWA K1C 1T1 ON CA

FS Fuel Oil Tank

CFOT

ECA

FST

Order No: 22011900082

ON

Context:

Licence No: Item Description: Fuel Oil Tank FS Fuel Oil Tank Registration No: Instance Type: Posse File No: Facility Type: FS Fuel Oil Tank

Fuel Type: Posse Reg No: Fuel Oil

Status Name: Distributor: Tank Type: Double Wall UST Letter Sent: Tank Size: 10000 Comments: Fiberglass (FRP) Tank Material: Corrosion Protect: Instance No: 43536831 Province:

Inst Creation Date: 6/28/2006 Nhr:

Inst Install Date: 6/28/2006 FS FUEL OIL TANK Item:

Tank Age (as of 05/1992):

3605 INNES RD OTTAWA K1C 1T1 ON CA Device Installed Location:

Description: **NULL**

Contact Name: Contact Address: Contact Address2: Contact Suite: Contact City: Contact Prov: Contact Postal:

> 37 7 of 9 N/135.3 88.9 / 0.00 Bell Canada

3605 Innes Road Ottawa ON K1C 1T1

7407-5V5LMA **MOE District:** Ottawa Approval No:

2004-01-12 Approval Date:

City: -75.52272 Status: Approved Longitude: ECA Latitude: 45.449066 Record Type: Link Source: IDS Geometry X:

Rideau Valley SWP Area Name: ECA-AIR Approval Type: Project Type: AIR

Business Name: Bell Canada 3605 Innes Road

Address: Full Address:

Full PDF Link: https://www.accessenvironment.ene.gov.on.ca/instruments/2186-5TGRNR-14.pdf

PDF Site Location:

8 of 9 N/135.3 88.9 / 0.00 **BELL CANADA 37**

3605 INNES RD OTTAWA K1C 1T1 ON CA

ON

Geometry Y:

43536831 Manufacturer: Instance No: **NULL** Active Serial No: NULL Status: Cont Name: Ulc Standard: ULC-s615

Instance Type: Quantity: 1 EΑ Item: Unit of Measure:

Map Key Number of Direction/ Elev/Diff Site DB

Records Distance (m) (m)

Item Description: Fuel Oil Tank Fuel Type: Tank Type: Double Wall UST Fuel Type2: Install Date: 6/28/2006 Fuel Type3: Install Year: 2005 Piping Steel: Years in Service: 4.8 Piping Galvanized: **NULL** Tanks Single Wall St: Model: Description: **NULL** Piping Underground: Capacity: 10000 Num Underground:

Tank Material:Fiberglass (FRP)Panam Related:NULLCorrosion Protect:NULLPanam Venue:NULL

Overfill Protect:

Facility Type: FS FUEL OIL TANK
Parent Facility Type:

Facility Location: 3605 INNES RD OTTAWA K1C 1T1 ON CA

Device Installed Location:

37 9 of 9 N/135.3 88.9 / 0.00 Bell 3605 Innes Rd

Orleans ON K1C 1T1

Generator No: ON5017930 Status: Registered

SIC Code:

SIC Description:
Approval Years: As of Nov 2021

Approval Years: As of Nov 202° PO Box No:

Co Admin: Choice of Contact:

Order No: 22011900082

Phone No Admin: Contam. Facility: MHSW Facility:

Country: Canada MH

Detail(s)

Waste Class: 121 C

Waste Class Desc: Alkaline slutions - containing heavy metals

Waste Class: 112 C

Waste Class Desc: Acid solutions - containing heavy metals

38 1 of 1 NE/199.1 89.9 / 1.00 lot 4 con 3 WWIS

Well ID: 1501405 Data Entry Status:

Construction Date: Data Src:

Primary Water Use:DomesticDate Received:9/12/1961Sec. Water Use:0Selected Flag:True

Final Well Status: Water Supply Abandonment Rec:

Water Type: Contractor: 1802
Casing Material: Form Version: 1
Audit No: Owner:

Tag: Street Name:

Construction Method: County: OTTAWA

Elevation (m):Municipality:GLOUCESTER TOWNSHIPElevation Reliability:Site Info:

 Depth to Bedrock:
 Lot:
 004

 Well Depth:
 Concession:
 03

 Overburden/Bedrock:
 Concession Name:
 OF

Pump Rate:Easting NAD83:Static Water Level:Northing NAD83:Flowing (Y/N):Zone:

Flow Rate: UTM Reliability: Clear/Cloudy:

PDF URL (Map): https://d2khazk8e83rdv.cloudfront.net/moe_mapping/downloads/2Water/Wells_pdfs/150\1501405.pdf

Additional Detail(s) (Map)

 Well Completed Date:
 1961/08/28

 Year Completed:
 1961

 Depth (m):
 12.192

 Latitude:
 45.4488136823208

 Longitude:
 -75.5212337575523

 Path:
 150\1501405.pdf

Bore Hole Information

 Bore Hole ID:
 10023448
 Elevation:
 91.077880

 DP2BR:
 0.00
 Elevro:

DP2BR: 0.00 Elevro Spatial Status: Zone:

 Spatial Status:
 Zone:
 18

 Code OB:
 r
 East83:
 459240.80

 Code OB Desc:
 Bedrock
 North83:
 5032942.00

Open Hole: Org CS:

 Cluster Kind:
 UTMRC:
 5

 Date Completed:
 28-Aug-1961 00:00:00
 UTMRC Desc:
 margin of error : 100 m - 300 m

Remarks: Location Method:

Elevrc Desc: Location Source Date:

Improvement Location Source: Improvement Location Method: Source Revision Comment:

Supplier Comment:

Overburden and Bedrock

Materials Interval

 Formation ID:
 930991757

 Layer:
 1

 Color:
 2

 General Color:
 GREY

Mat1: GRET

Most Common Material: LIMESTONE

Mat2: Mat2 Desc: Mat3: Mat3 Desc:

Formation Top Depth: 0.0 Formation End Depth: 40.0 Formation End Depth UOM: ft

Method of Construction & Well

Use

Method Construction ID:961501405Method Construction Code:1

Method Construction: Cable Tool

Other Method Construction:

Pipe Information

 Pipe ID:
 10572018

 Casing No:
 1

Comment: Alt Name:

Construction Record - Casing

Casing ID: 930039780

Layer: 1
Material: 1

DB Map Key Number of Direction/ Elev/Diff Site Records Distance (m) (m) Open Hole or Material: STEEL Depth From:

Depth To: 15 Casing Diameter: 6 Casing Diameter UOM: inch Casing Depth UOM: ft

Construction Record - Casing

Casing ID: 930039781

2 Layer: Material:

OPEN HOLE Open Hole or Material:

Depth From:

Depth To: 40 Casing Diameter: 6 Casing Diameter UOM: inch Casing Depth UOM: ft

Results of Well Yield Testing

991501405 Pump Test ID:

Pump Set At:

12.0 Static Level: Final Level After Pumping: 28.0 Recommended Pump Depth: 28.0 Pumping Rate: 10.0 Flowing Rate: Recommended Pump Rate: 10.0 Levels UOM: **GPM** Rate UOM: Water State After Test Code: CLEAR Water State After Test: Pumping Test Method: **Pumping Duration HR:** 0 **Pumping Duration MIN:** No Flowing:

Water Details

Water ID: 933454111

Layer: Kind Code: **FRESH** Kind: Water Found Depth: 27.0 Water Found Depth UOM:

Water Details

933454112 Water ID: Layer: 2 Kind Code: **FRESH** Kind:

Water Found Depth: 38.0 Water Found Depth UOM: ft

1 of 1

Well ID: 1513947

Data Src:

lot 5 con 3

ON

Construction Date: Primary Water Use: **Domestic** Date Received:

87.9 / -1.00

Data Entry Status:

3/18/1974

WWIS

Order No: 22011900082

SW/229.9

39

Number of Direction/ Elev/Diff Site DΒ Map Key Records Distance (m) (m)

Selected Flag:

True

1504

Order No: 22011900082

1

Sec. Water Use: 0

Final Well Status: Water Supply

Abandonment Rec: Water Type: Contractor: Casing Material: Form Version: Audit No: Owner:

Street Name: Tag: **Construction Method:** County:

OTTAWA Municipality: **GLOUCESTER TOWNSHIP** Elevation (m): Elevation Reliability: Site Info:

Depth to Bedrock: Lot: 005 03 Well Depth: Concession: Overburden/Bedrock: Concession Name: OF Pump Rate:

Easting NAD83: Static Water Level: Northing NAD83:

Flowing (Y/N): Zone:

Flow Rate: UTM Reliability: Clear/Cloudy:

https://d2khazk8e83rdv.cloudfront.net/moe_mapping/downloads/2Water/Wells_pdfs/151\1513947.pdf PDF URL (Map):

Additional Detail(s) (Map)

Well Completed Date: 1973/08/04 Year Completed: 1973 Depth (m): 22.2504

45.4440694941561 Latitude: Longitude: -75.525281924859 Path: 151\1513947.pdf

Bore Hole Information

Bore Hole ID: 10035929 88.616668 Elevation:

DP2BR: 38.00 Elevrc: Spatial Status: Zone:

18 Code OB: East83: 458920.80

Bedrock Code OB Desc: North83: 5032417.00 Open Hole: Org CS:

Cluster Kind: UTMRC:

04-Aug-1973 00:00:00 UTMRC Desc: Date Completed: margin of error: 300 m - 1 km Remarks: Location Method:

Elevrc Desc:

Location Source Date: Improvement Location Source:

Improvement Location Method: **Source Revision Comment:**

Supplier Comment:

Overburden and Bedrock

Materials Interval

Formation ID: 931024872

Layer: Color: General Color: **BLUE** Mat1: 05

Most Common Material: CLAY Mat2: Mat2 Desc:

Mat3 Desc: Formation Top Depth: 0.0

Formation End Depth: 38.0 Formation End Depth UOM:

Mat3:

Overburden and Bedrock

Materials Interval

 Formation ID:
 931024873

 Layer:
 2

 Color:
 2

 General Color:
 GREY

 Mat1:
 15

Most Common Material: LIMESTONE

Mat2: Mat2 Desc: Mat3: Mat3 Desc:

Formation Top Depth: 38.0
Formation End Depth: 73.0
Formation End Depth UOM: ft

Method of Construction & Well

<u>Use</u>

Method Construction ID:961513947Method Construction Code:6Method Construction:Boring

Other Method Construction:

Pipe Information

 Pipe ID:
 10584499

 Casing No:
 1

Comment:
Alt Name:

Construction Record - Casing

Casing ID: 930063489

Layer: 1
Material: 1
Open Hole or Material: STEEL

Depth From:

Depth To:40Casing Diameter:2Casing Diameter UOM:inchCasing Depth UOM:ft

Results of Well Yield Testing

Pump Test ID: 991513947

Pump Set At:

Static Level: 4.0 Final Level After Pumping: 25.0 30.0 Recommended Pump Depth: Pumping Rate: 6.0 Flowing Rate: Recommended Pump Rate: 6.0 Levels UOM: GPM Rate UOM: Water State After Test Code: **CLEAR** Water State After Test:

Pumping Test Method:1Pumping Duration HR:1Pumping Duration MIN:30

Flowing: No

Draw Down & Recovery

 Pump Test Detail ID:
 934899256

 Test Type:
 Recovery

 Test Duration:
 60

 Test Level:
 4.0

 Test Level UOM:
 ft

Draw Down & Recovery

 Pump Test Detail ID:
 934099719

 Test Type:
 Recovery

 Test Duration:
 15

 Test Level:
 15.0

 Test Level UOM:
 ft

Draw Down & Recovery

 Pump Test Detail ID:
 934641786

 Test Type:
 Recovery

 Test Duration:
 45

 Test Level:
 4.0

 Test Level UOM:
 ft

Draw Down & Recovery

 Pump Test Detail ID:
 934380793

 Test Type:
 Recovery

 Test Duration:
 30

 Test Level:
 4.0

 Test Level UOM:
 ft

Water Details

 Water ID:
 933469701

 Layer:
 1

 Kind Code:
 1

 Kind:
 FRESH

 Water Found Depth:
 73.0

 Water Found Depth UOM:
 ft

40 1 of 1 SW/232.2 87.9/-1.00 lot 5 con 3 ON WWIS

Order No: 22011900082

Well ID: 1501416 Data Entry Status:

Construction Date: Data Src:

Primary Water Use:DomesticDate Received:1/19/1965Sec. Water Use:0Selected Flag:TrueFinal Well Status:Water SupplyAbandonment Rec:

Final Well Status: Water Supply

Water Type: Contractor: 1504

Casing Material: Form Version: 1

Audit No: Owner:

Tag: Street Name:

 Construction Method:
 County:
 OTTAWA

 Elevation (m):
 Municipality:
 GLOUCESTER TOWNSHIP

Elevation Reliability:

Depth to Bedrock:

Site Info:

Lot:

005

Well Depth:Concession:03Overburden/Bedrock:Concession Name:OF

Easting NAD83: Pump Rate: Static Water Level: Northing NAD83:

Flowing (Y/N):

Zone: Flow Rate: UTM Reliability:

Clear/Cloudy:

PDF URL (Map): https://d2khazk8e83rdv.cloudfront.net/moe_mapping/downloads/2Water/Wells_pdfs/150\1501416.pdf

Additional Detail(s) (Map)

1964/10/28 Well Completed Date: 1964 Year Completed: Depth (m): 15.8496

Latitude: 45.4440244899293 Longitude: -75.5252815071934 150\1501416.pdf Path:

Bore Hole Information

Bore Hole ID: 10023459 Elevation: 88.629432

DP2BR: 51.00 Elevrc:

Spatial Status: Zone: 18

Code OB: East83: 458920.80 Code OB Desc: Bedrock North83: 5032412.00

Open Hole: Org CS: Cluster Kind: UTMRC:

5 Date Completed: 28-Oct-1964 00:00:00 **UTMRC Desc:** margin of error: 100 m - 300 m

Order No: 22011900082

Remarks: Location Method: р5 Elevrc Desc:

Location Source Date:

Improvement Location Source: Improvement Location Method: **Source Revision Comment:**

Supplier Comment:

Overburden and Bedrock

Materials Interval

Formation ID: 930991778

Layer:

Color: General Color:

05 Mat1:

CLAY Most Common Material:

Mat2: Mat2 Desc: Mat3: Mat3 Desc:

Formation Top Depth: 0.0 51.0 Formation End Depth: Formation End Depth UOM:

Overburden and Bedrock

Materials Interval

Formation ID: 930991779 Layer: 2 Color: 2 General Color: **GREY** 15

Most Common Material: LIMESTONE

Mat1. Mat2:

Mat2 Desc: Mat3: Mat3 Desc:

Formation Top Depth: 51.0
Formation End Depth: 52.0
Formation End Depth UOM: ft

Method of Construction & Well

<u>Use</u>

Method Construction ID:961501416Method Construction Code:7

Method Construction: Diamond

Other Method Construction:

Pipe Information

 Pipe ID:
 10572029

 Casing No:
 1

Comment:
Alt Name:

Construction Record - Casing

Casing ID: 930039802

Layer: 1
Material: 1
Open Hole or Material: STEEL

Depth From:

Depth To: 52
Casing Diameter: 2
Casing Diameter UOM: inch
Casing Depth UOM: ft

Results of Well Yield Testing

Pump Test ID: 991501416

Pump Set At:

Static Level:2.0Final Level After Pumping:20.0Recommended Pump Depth:20.0Pumping Rate:6.0

Flowing Rate:

Recommended Pump Rate: 6.0
Levels UOM: ft
Rate UOM: GPM
Water State After Test Code: 1
Water State After Test: CLEAR
Pumping Test Method: 1
Pumping Duration HR: 2

Pumping Test Method:1Pumping Duration HR:2Pumping Duration MIN:0Flowing:No

Water Details

Water ID: 933454123

 Layer:
 1

 Kind Code:
 1

 Kind:
 FRESH

 Water Found Depth:
 52.0

 Water Found Depth UOM:
 ft

41 1 of 1 E/213.3 87.8 / -1.08 3636 INNES ROAD WWIS

Well ID: 7265308

Construction Date:

Primary Water Use: Monitoring and Test Hole

Sec. Water Use:

Final Well Status: Monitoring and Test Hole

Water Type:

Casing Material:

 Audit No:
 Z222235

 Tag:
 A168724

Construction Method: Elevation (m): Elevation Reliability: Depth to Bedrock: Well Depth:

Overburden/Bedrock: Pump Rate: Static Water Level: Flowing (Y/N): Flow Rate: Clear/Cloudy:

PDF URL (Map):

Additional Detail(s) (Map)

 Well Completed Date:
 2016/06/02

 Year Completed:
 2016

 Depth (m):
 4.57

 Latitude:
 45.4458258456959

 Longitude:
 -75.519132114733

Path:

Bore Hole Information

Bore Hole ID: 1006064840

DP2BR: Spatial Status: Code OB: Code OB Desc: Open Hole: Cluster Kind:

Date Completed: 02-Jun-2016 00:00:00

Remarks: Elevrc Desc:

Location Source Date:

Improvement Location Source: Improvement Location Method: Source Revision Comment: Supplier Comment:

Overburden and Bedrock

Materials Interval

Formation ID: 1006125343

Layer: 2 **Color:** 6

General Color: BROWN Mat1: 05
Most Common Material: CLAY

Data Entry Status:

Data Src:

Date Received: 6/17/2016
Selected Flag: True
Abandonment Rec:
Contractor: 7241

Form Version: 7
Owner:

Street Name: 3636 INNES ROAD

County: OTTAWA

Municipality: GLOUCESTER TOWNSHIP Site Info:

Lot: Concession: Concession Name: Easting NAD83: Northing NAD83:

Zone: UTM Reliability:

Elevation: 89.365386

Elevrc: Zone: 18

East83: 459403.00
North83: 5032609.00
Org CS: UTM83

UTMRC: 4

UTMRC Desc: margin of error: 30 m - 100 m

Order No: 22011900082

Location Method: wwr

 Mat2:
 11

 Mat2 Desc:
 GRAVEL

 Mat3:
 85

 Mat3 Desc:
 SOFT

 Formation Top Depth:
 0.3100000023841858

 Formation End Depth:
 1.2200000286102295

Formation End Depth UOM: m

Overburden and Bedrock Materials Interval

Formation ID: 1006125345

 Layer:
 4

 Color:
 2

 General Color:
 GREY

 Mat1:
 17

 Most Common Material:
 SHALE

Mat2: Mat2 Desc:

Mat3: 92

 Mat3 Desc:
 WEATHERED

 Formation Top Depth:
 3.3499999046325684

 Formation End Depth:
 4.570000171661377

Formation End Depth UOM: m

Overburden and Bedrock

Materials Interval

Formation ID: 1006125344

Layer: 2 Color: **GREY** General Color: Mat1: 05 Most Common Material: CLAY Mat2: 06 Mat2 Desc: SILT Mat3: 85 Mat3 Desc: SOFT

 Formation Top Depth:
 1.2200000286102295

 Formation End Depth:
 3.3499999046325684

Formation End Depth UOM:

Overburden and Bedrock

Materials Interval

Formation ID: 1006125342

 Layer:
 1

 Color:
 2

 General Color:
 GREY

 Mat1:
 11

 Most Common Material:
 GRAVEL

Mat2:

Mat2 Desc:

 Mat3:
 77

 Mat3 Desc:
 LOOSE

 Formation Top Depth:
 0.0

Formation End Depth: 0.3100000023841858

Formation End Depth UOM: m

Annular Space/Abandonment

Sealing Record

Plug ID: 1006125355

Layer:

 Plug From:
 0.10000001490116

 Plug To:
 1.22000002861023

Plug Depth UOM: m

Annular Space/Abandonment

Sealing Record

Plug ID: 1006125356

Layer: 3

 Plug From:
 1.22000002861023

 Plug To:
 4.57000017166138

Plug Depth UOM:

Annular Space/Abandonment

Sealing Record

Plug ID: 1006125354

Layer: 1 Plug From: 0

Plug To: 0.310000002384186

Plug Depth UOM: m

Method of Construction & Well

<u>Use</u>

Method Construction ID: 1006125353

Method Construction Code: 5

Method Construction: Air Percussion

Other Method Construction:

Pipe Information

Pipe ID: 1006125341

Casing No:

Comment: Alt Name:

Construction Record - Screen

Screen ID: 1006125350

Layer: 1 **Slot:** 10

Screen Top Depth: 3.09999990463257

Screen End Depth: 3.09999990403237 **Screen End Depth:** 4.57000017166138

Screen Material: 5
Screen Depth UOM: m
Screen Diameter UOM: cm

Screen Diameter: 4.82000017166138

Water Details

Water ID: 1006125348

Layer: Kind Code: Kind:

Water Found Depth:

Water Found Depth UOM: m

Number of Direction/ Elev/Diff Site DΒ Map Key Records Distance (m) (m) **Hole Diameter** Hole ID: 1006125347 Diameter: 7.619999885559082 Depth From: 0.3100000023841858 4.570000171661377 Depth To: Hole Depth UOM: m Hole Diameter UOM: cm Hole Diameter 1006125346 Hole ID: Diameter: 11.430000305175781 Depth From: 0.0 Depth To: 0.3100000023841858 Hole Depth UOM: Hole Diameter UOM: cm 42 1 of 15 NE/240.8 89.9 / 1.00 **BUILDERS WAREHOUSE LECHANTIER GEN** 3636 INNES RD., ORLEANS **GLOUCESTER ON K1C 1T1** ON0832300 Generator No: Status: 4799 SIC Code: Co Admin: SIC Description: OTHER STOR./WARE. Choice of Contact: Approval Years: 86,87,88,89,90 Phone No Admin: PO Box No: Contam. Facility: MHSW Facility: Country: Detail(s) Waste Class: 252 Waste Class Desc: WASTE OILS & LUBRICANTS 42 2 of 15 NE/240.8 89.9 / 1.00 **BUILDERS WAREHOUSE INC., THE 06-237 GEN** 3636 INNES RD., ORLEANS **GLOUCESTER ON K1C 1T1** Generator No: ON0832300 Status: SIC Code: 4799 Co Admin: OTHER STOR./WARE. Choice of Contact: SIC Description: Approval Years: 92,93,94,95,96,97,98 Phone No Admin: PO Box No: Contam. Facility: Country: MHSW Facility: Detail(s) Waste Class: 252 Waste Class Desc: WASTE OILS & LUBRICANTS BUILDERS WAREHOUSE INC., THE 42 3 of 15 NE/240.8 89.9 / 1.00 **GEN** 3636 INNES ROAD **GLOUCESTER ON K1C 1T1** ON0832300 Generator No: Status: SIC Code: Co Admin: 4799 SIC Description: OTHER STOR./WARE. Choice of Contact:

Approval Years: 99,00,01,04,05,06

PO Box No: Country:

Phone No Admin: Contam. Facility: MHSW Facility:

Number of Direction/ Elev/Diff Site Map Key

Records

Distance (m)

(m)

DΒ

Order No: 22011900082

Detail(s)

Waste Class: 252

Waste Class Desc: WASTE OILS & LUBRICANTS

42 4 of 15 NE/240.8 89.9 / 1.00 THE BUILDERS WAREHOUSE INC **PES**

3636 INNES ROAD **ORLEANS ON K1C 1T1**

Operator Box: Detail Licence No: Operator Class: Licence No: Status: Operator No:

Approval Date: Operator Type: Vendor

Oper Area Code: Report Source: Licence Type: Oper Phone No: Licence Type Code: Operator Ext: Licence Class: Operator Lot: Licence Control: **Oper Concession:** Operator Region: Latitude: Longitude: Operator District: **Operator County:** Lot: Concession: Op Municipality: Post Office Box: Region:

MOE District: District: County: SWP Area Name: Trade Name:

PDF Link: PDF Site Location:

> 42 5 of 15 NE/240.8 89.9 / 1.00 BMR/Builder's Warehouse SCT

3636 Innes Rd Orléans ON K1C 1T1

01-SEP-62 Established: 100000 Plant Size (ft2):

Employment:

--Details--

Description: Lumber, Plywood and Millwork Wholesaler-Distributors

SIC/NAICS Code: 416320

Other Home Furnishings Wholesaler-Distributors Description:

SIC/NAICS Code: 414390

Plumbing, Heating and Air-Conditioning Equipment and Supplies Wholesaler-Distributors Description:

SIC/NAICS Code:

Lumber, Plywood and Millwork Wholesaler-Distributors Description:

SIC/NAICS Code: 416320

Description: Hardware Wholesaler-Distributors

SIC/NAICS Code: 416330

Description: Electrical Wiring and Construction Supplies Wholesaler-Distributors

SIC/NAICS Code: 416110

Description: Other Specialty-Line Building Supplies Wholesaler-Distributors

SIC/NAICS Code:

Paint, Glass and Wallpaper Wholesaler-Distributors Description:

SIC/NAICS Code: 416340

| Map Key | Numbe Record | | Direction/ Distance (m) | Elev/Diff (m) | Site | DB |
|--|-----------------|------------------|----------------------------|------------------|---|-----|
| <u>42</u> | 6 of 15 | NE/240.8 | | 89.9 / 1.00 | THE BUILDERS WAREHOUSE INC 3636 INNES ROAD ORLEANS ON K1C 1T1 | PES |
| Detail Licen Licence No: Status: Approval Da | | | | | Operator Box: Operator Class: Operator No: Operator Type: | |
| Report Source: Licence Type: Licence Type Code: Licence Class: | | Vendor | | | Oper Area Code: Oper Phone No: Operator Ext: Operator Lot: | |
| Licence Cor Latitude: Longitude: Lot: | ntrol: | | | | Oper Concession: Operator Region: Operator District: Operator County: | |
| Concession Region: District: | : | | | | Op Municipality: Post Office Box: MOE District: | |
| County: Trade Name PDF Link: PDF Site Lo | | | | | SWP Area Name: | |
| 42 | 7 of 15 | • | NE/240.8 | 89.9 / 1.00 | THE BUILDERS WAREHOUSE INC 3636 INNES ROAD ORLEANS ON K1C 1T1 | PES |
| Detail Licen Licence No: | | 23-01-1455 | 7-0 | | Operator Box: Operator Class: | |
| Status: Approval Da Report Soul | | | | | Operator No: Operator Type: Oper Area Code: | |
| Licence Typ | e: e Code: | LIMITED | | | Oper Phone No: Operator Ext: | |
| Licence Cla Licence Cor Latitude: | | | | | Operator Lot: Oper Concession: Operator Region: | |
| Longitude: Lot: Concession | ı. . | | | | Operator District: Operator County: Op Municipality: | |
| Region: District: County: Trade Name PDF Link: | | | | | Post Office Box: MOE District: SWP Area Name: | |
| PDF Site Lo | cation: | | | | | |
| 42 | 8 of 15 | ı | NE/240.8 | 89.9 / 1.00 | The Builder's Warehouse inc 3636 Innes Rd. Orleans ON | GEN |
| Generator No: SIC Code: SIC Description: | | | LINE BUILDING | | Status: Co Admin: Choice of Contact: | |
| Approval Years: PO Box No: Country: | | WHOLESAL 2013 | ER-DISTRIBUTO | JK2 | Phone No Admin: Contam. Facility: MHSW Facility: | |

Number of Direction/ Elev/Diff Site DΒ Map Key (m)

Records

Distance (m)

Waste Class: 252 Waste Class Desc: WASTE OILS & LUBRICANTS

THE BUILDERS WAREHOUSE INC 42 9 of 15 NE/240.8 89.9 / 1.00 **PES**

3636 INNES ROAD **ORLEANS ON K1C1T1**

Detail Licence No:

Licence No: 14557

Status: Approval Date:

Detail(s)

Report Source:

Licence Type: Limited Vendor

Licence Type Code: 23 Licence Class: 01

Licence Control: Latitude: Longitude: Lot: Concession:

Region: District: County: Trade Name: PDF Link: PDF Site Location: Operator No: Operator Type:

Legacy Licenses (Excluding TS) Oper Area Code: 613 8242702 Oper Phone No:

Operator Ext: Operator Lot: Oper Concession: Operator Region: Operator District: **Operator County:** Op Municipality: Post Office Box: **MOE District:** SWP Area Name:

Operator Box:

Operator Class:

42

10 of 15 NE/240.8 89.9 / 1.00

7577010 Can Inc 3636 Innes Rd

Orleans ON K1C 1T1

Generator No: ON8280399 SIC Code: 444110

SIC Description: HOME CENTRES

Approval Years: 2016

PO Box No: Canada Country:

Status:

Marie France Juteau Co Admin: Choice of Contact: CO_ADMIN Phone No Admin: 4506554388 Ext.5840 **GEN**

GEN

Order No: 22011900082

Contam. Facility: No MHSW Facility: No

Detail(s)

Waste Class:

WASTE OILS & LUBRICANTS Waste Class Desc:

Waste Class:

Waste Class Desc: PAINT/PIGMENT/COATING RESIDUES

42 11 of 15 NE/240.8 89.9 / 1.00 7577010 Can Inc 3636 Innes Rd

Orleans ON K1C 1T1

ON8280399 Generator No: SIC Code: 444110

SIC Description: HOME CENTRES 2015

Approval Years: PO Box No:

Country: Canada Status: Co Admin: Choice of Contact:

CO_ADMIN 4506554388 Ext.5840 Phone No Admin:

Marie France Juteau

Contam. Facility: No MHSW Facility: No

Detail(s)

Number of Elev/Diff Site DΒ Map Key Direction/ Records Distance (m) (m) 145 Waste Class: Waste Class Desc: PAINT/PIGMENT/COATING RESIDUES Waste Class:

89.9 / 1.00 7577010 Can Inc **42** 12 of 15 NE/240.8 **GEN**

3636 Innes Rd Orleans ON K1C 1T1

Allan D Schwarz

Order No: 22011900082

CO_OFFICIAL

Generator No: ON8280399 Status: SIC Code: 444110 Co Admin: SIC Description:

Jean-Christophe Belzile HOME CENTRES Choice of Contact: CO OFFICIAL 2014 Phone No Admin: 450-655-6700 Ext.5838

PO Box No: Contam. Facility: No Country: Canada MHSW Facility: No

WASTE OILS & LUBRICANTS

Detail(s)

Waste Class Desc:

Approval Years:

Waste Class: 145

Waste Class Desc: PAINT/PIGMENT/COATING RESIDUES

Waste Class: 252

WASTE OILS & LUBRICANTS Waste Class Desc:

42 13 of 15 NE/240.8 89.9 / 1.00 The Builder's Warehouse inc **GEN** 3636 Innes Rd.

Choice of Contact:

Orleans ON K1C-1T1

Generator No: ON3164544 Status: SIC Code: 416310 Co Admin:

GENERAL-LINE BUILDING SUPPLIES SIC Description:

WHOLESALER-DISTRIBUTORS

Approval Years: 2014

PO Box No:

Country:

613-824-2702 Ext.327 Phone No Admin: Contam. Facility: No

Canada MHSW Facility: No

Detail(s)

Waste Class: 222

Waste Class Desc: **HEAVY FUELS**

Waste Class: 252

Waste Class Desc: WASTE OILS & LUBRICANTS

Waste Class:

PAINT/PIGMENT/COATING RESIDUES Waste Class Desc:

42 14 of 15 NE/240.8 89.9 / 1.00 GESTION BMR INC. O/A BUILDER'S **PES** WAREHOUSE/7577010 CANADA INC.

Operator Box:

3636 INNES RD **ORLEANS ON K1C1T1**

Detail Licence No: Licence No: 17044

Operator Class: Status: Operator No:

Approval Date: Operator Type: Legacy Licenses (Excluding TS) Oper Area Code: Report Source:

613 Licence Type: Limited Vendor Oper Phone No: 8242488

Licence Type Code: 23 Operator Ext: Licence Class: 01 Operator Lot: Licence Control: Oper Concession:

Number of Direction/ Elev/Diff Site DΒ Map Key Records Distance (m) (m) Latitude: Operator Region: Longitude: Operator District: Lot: Operator County: Concession: Op Municipality: Region: Post Office Box: **MOE District:** District: County: SWP Area Name: Trade Name: PDF Link: PDF Site Location: 15 of 15 NE/240.8 89.9 / 1.00 **BUILDER'S WAREHOUSE** 42 **PES** 3636 INNES ROAD, . R. #2 **ORLEANS ON K1C1T1** Detail Licence No: Operator Box: 130 10341 Licence No: Operator Class: Status: Operator No: Approval Date: Operator Type: Legacy Licenses (Excluding TS) Oper Area Code: 613 Report Source: Licence Type: Retail Vendor Class 03 Oper Phone No: 8242702 Licence Type Code: Operator Ext: 21 Licence Class: 03 Operator Lot: Licence Control: Oper Concession: Operator Region: Latitude: Longitude: Operator District: Operator County: Lot: Concession: Op Municipality: Region: Post Office Box: **MOE District:** District: County: SWP Area Name: Trade Name: PDF Link: PDF Site Location: 43 1 of 1 ESE/173.8 87.9 / -1.00 3636 Innes Rd **WWIS** Orleans ON 7343048 Well ID: Data Entry Status: Construction Date: Data Src: 9/18/2019 Primary Water Use: Monitoring Date Received: Sec. Water Use: Selected Flag: True **Observation Wells** Final Well Status: Abandonment Rec: Water Type: 6964 Contractor: Casing Material: Form Version: 7 Audit No: 7315217 Owner: A272506 Street Name: 3636 Innes Rd Tag: Construction Method: **OTTAWA** County: **GLOUCESTER TOWNSHIP** Elevation (m): Municipality: Elevation Reliability: Site Info: Depth to Bedrock: Lot: Well Depth: Concession: Overburden/Bedrock: Concession Name: Easting NAD83: Pump Rate: Static Water Level: Northing NAD83: Flowing (Y/N): Zone:

UTM Reliability:

Order No: 22011900082

Flow Rate:

Clear/Cloudy:
PDF URL (Map):

Map Key Number of Direction/ Elev/Diff Site DB
Records Distance (m) (m)

Additional Detail(s) (Map)

 Well Completed Date:
 2019/08/28

 Year Completed:
 2019

 Depth (m):
 3.6066984

 Latitude:
 45.4452036824972

 Longitude:
 -75.519369367009

Path:

Bore Hole Information

Bore Hole ID: 1007658493

DP2BR: Spatial Status: Code OB: Code OB Desc: Open Hole:

Cluster Kind:

Date Completed: 28-Aug-2019 00:00:00

Remarks: Elevrc Desc:

Location Source Date:

Improvement Location Source: Improvement Location Method: Source Revision Comment:

Supplier Comment:

Overburden and Bedrock

Materials Interval

Formation ID: 1008065867

Layer: Color: 6 **BROWN** General Color: Mat1: 28 SAND Most Common Material: 05 Mat2: Mat2 Desc: CLAY Mat3: 85 Mat3 Desc: SOFT

 Formation Top Depth:
 0.0

 Formation End Depth:
 9.333000183105469

Formation End Depth UOM: ft

Overburden and Bedrock

Materials Interval

Formation ID: 1008065868

 Layer:
 2

 Color:
 2

 General Color:
 GREY

 Mat1:
 15

Most Common Material: LIMESTONE

Mat2: Mat2 Desc:

Mat3: 85
Mat3 Desc: SOFT

 Formation Top Depth:
 9.333000183105469

 Formation End Depth:
 11.833000183105469

Formation End Depth UOM: ft

Annular Space/Abandonment

Elevation:

Elevrc: Zone:

Zone: 18
East83: 459384.00
North83: 5032540.00
Org CS: UTM83

UTMRC: 4

UTMRC Desc: margin of error : 30 m - 100 m

Location Method: ww

DB Map Key Number of Direction/ Elev/Diff Site Records Distance (m) (m)

Sealing Record

1008066498 Plug ID:

Layer: Plug From: 0

5.83300018310547 Plug To:

Plug Depth UOM:

Annular Space/Abandonment

Sealing Record

1008066499 Plug ID:

Layer:

Plug From: 5.83300018310547 Plug To: 11.8330001831055

Plug Depth UOM:

Method of Construction & Well

<u>Use</u>

Method Construction ID: 1008067082

Method Construction Code:

Method Construction: Diamond

Other Method Construction:

Pipe Information

Pipe ID: 1008065337

Casing No:

Comment: Alt Name:

Construction Record - Screen

Screen ID: 1008067568

Layer: 10 Slot:

Screen Top Depth: 6.83300018310547

Screen End Depth: 11.8330001831055

Screen Material: 5 Screen Depth UOM: ft Screen Diameter UOM: inch Screen Diameter: 2.375

Results of Well Yield Testing

1008067884 Pump Test ID:

Pump Set At: Static Level:

Final Level After Pumping:

Recommended Pump Depth:

Pumping Rate: Flowing Rate:

Recommended Pump Rate:

Levels UOM: ft GPM Rate UOM:

Water State After Test Code: Water State After Test:

0 Pumping Test Method:

Pumping Duration HR: **Pumping Duration MIN:**

Flowing:

Map Key Number of Direction/ Elev/Diff Site DB
Records Distance (m) (m)

Hole Diameter

Hole ID: 1008066780

 Diameter:
 3.70000047683716

 Depth From:
 9.333000183105469

 Depth To:
 11.833000183105469

Hole Depth UOM: ft
Hole Diameter UOM: Inch

Hole Diameter

Hole ID: 1008066779

Diameter: 8.0 Depth From: 0.0

Depth To: 9.333000183105469

Hole Depth UOM: ft
Hole Diameter UOM: Inch

44 1 of 1 E/227.9 88.9 / 0.00 3604 INNEG RD lot 4 con 3 WWIS

Data Entry Status:

Abandonment Rec:

Date Received:

Selected Flag:

Form Version:

Municipality:

Concession:

Concession Name:

Easting NAD83:

UTM Reliability:

Elevation:

Northing NAD83:

Contractor:

Owner: Street Name:

County:

Site Info:

Lot:

Zone:

Data Src:

Yes

True

Yes

7421

004 03

OF

18

Order No: 22011900082

7/23/2019

OTTAWA

3604 INNEG RD

GLOUCESTER TOWNSHIP

Well ID: 7341999
Construction Date:

Primary Water Use: Monitoring and Test Hole

Sec. Water Use:
Final Well Status: Abandoned-Other

Water Type: Casing Material:

Audit No: Z311292

Tag:

Construction Method: Elevation (m): Elevation Reliability: Depth to Bedrock: Well Depth:

Well Depth:
Overburden/Bedrock:
Pump Rate:

Static Water Level: Flowing (Y/N): Flow Rate: Clear/Cloudy:

PDF URL (Map):

Additional Detail(s) (Map)

Well Completed Date: 2019/06/21 Year Completed: 2019

Depth (m):

Latitude: 45.4458447189645 **Longitude:** -75.5189404759584

Path:

Bore Hole Information

Bore Hole ID: 1007658400 **DP2BR:**

DP2BR: Elevrc: Spatial Status: Zone:

 Code OB:
 East83:
 459418.00

 Code OB Desc:
 North83:
 5032611.00

 Open Hole:
 Org CS:
 UTM83

Number of Direction/ Elev/Diff Site DΒ Map Key Records Distance (m) (m) Cluster Kind: UTMRC: Date Completed: 21-Jun-2019 00:00:00 **UTMRC Desc:** margin of error: 30 m - 100 m Remarks: Location Method: wwr Elevrc Desc: Location Source Date: Improvement Location Source: Improvement Location Method: Source Revision Comment: Supplier Comment: Method of Construction & Well <u>Use</u> Method Construction ID: 1008000349 **Method Construction Code: Method Construction:** Other Method Other Method Construction: **HAND** 45 1 of 29 W/202.6 89.9 / 1.00 977998 ONTARIO LTD **PRT** 3469 INNES RD **GLOUCESTER ON K1C1T1** 5294 Location ID: Type: retail Expiry Date: 1994-11-30 Capacity (L): 113500 Licence #: 0076376011 2 of 29 W/202.6 89.9 / 1.00 977998 ONTARIO LTD 45 PRT 3469 INNES RD **GLOUCESTER ON K1C1T1** Location ID: 5294 Type: retail 1995-04-30 Expiry Date: Capacity (L): Licence #: 0076416569 45 3 of 29 W/202.6 89.9 / 1.00 **CANADIAN WASTE SERVICES** SPL BEHIND 3469 INNES ROAD. MOTOR VEHICLE (OPERATING FLUID) **OTTAWA CITY ON K1C 1T1** Ref No: 225610 Discharger Report: Material Group: Site No: Incident Dt: 5/16/2002 Health/Env Conseq: Year: Client Type: Incident Cause: PIPE/HOSE LEAK Sector Type: Incident Event: Agency Involved: Contaminant Code: Nearest Watercourse: Contaminant Name: Site Address: Contaminant Limit 1: Site District Office: Contam Limit Freq 1: Site Postal Code: Contaminant UN No 1: Site Region: **POSSIBLE** Site Municipality: **Environment Impact:** 20107 Nature of Impact: Soil contamination Site Lot: Receiving Medium: LAND Site Conc: Receiving Env: Northing:

Easting:

Site Geo Ref Accu:

Order No: 22011900082

Site Map Datum:

5/16/2002

MOE Response:

Dt MOE Arvl on Scn:

MOE Reported Dt:

Number of Direction/ Elev/Diff Site DΒ Map Key Records Distance (m) (m)

Dt Document Closed: SAC Action Class: Incident Reason: **EQUIPMENT FAILURE** Source Type:

Site Name: Site County/District: Site Geo Ref Meth:

CDN WASTE-UKN QUANTITY HYDRAULIC OIL TO LOT, CONTAINED. Incident Summary:

Contaminant Qty:

W/202.6 45 4 of 29 89.9 / 1.00 **INNES VETERNIARY CLINIC 21-555** 3469 INNES ROAD, BAY NO. 7

GLOUCESTER ON K1C 1T1

Status:

Generator No: ON1549600 SIC Code: 0211

SIC Description: **VETERINARY SERVICE** Approval Years: 92,93,94,95,96,97,98

PO Box No: Country:

Co Admin: Choice of Contact: Phone No Admin: Contam. Facility: MHSW Facility:

Detail(s)

Waste Class: 312

PATHOLOGICAL WASTES Waste Class Desc:

45 5 of 29 W/202.6 89.9 / 1.00 INNES VETERNIARY CLINIC **GEN** 3469 INNES ROAD BAY NO. 7

ON1549600 Generator No:

SIC Code: 0211 **VETERINARY SERVICE**

SIC Description: Approval Years: 99,00,01

PO Box No: Country:

Status: Co Admin:

GLOUCESTER ON K1C 1T1

GEN

Order No: 22011900082

Choice of Contact: Phone No Admin: Contam. Facility: MHSW Facility:

Detail(s)

Waste Class:

Waste Class Desc: PATHOLOGICAL WASTES

45 6 of 29 W/202.6 89.9 / 1.00 INNES VETERNIARY CLINIC **GEN** 3469 INNES ROAD

Status:

Co Admin:

Generator No: ON1549600

SIC Code: SIC Description:

Approval Years: PO Box No: Country:

02,03,04,05,06

Phone No Admin: Contam. Facility: MHSW Facility:

Choice of Contact:

OTTAWA ON K1C 1T1

Detail(s)

Waste Class: 312

Waste Class Desc: PATHOLOGICAL WASTES

977998 ONTARIO LTD C/0 PRONTO FOOD MART 45 7 of 29 W/202.6 89.9 / 1.00 **FSTH** 3469 INNES RD RR 2

ORLEANS ON K1C 1T1

Map Key Number of Direction/ Elev/Diff Site DΒ Records Distance (m) (m)

License Issue Date: 9/27/2002 Tank Status: Licensed Tank Status As Of: August 2007 Operation Type: Retail Fuel Outlet

Facility Type: Gasoline Station - Self Serve

--Details--

Status: Active Year of Installation: 1987

Corrosion Protection:

Capacity: 45480

Tank Fuel Type: Liquid Fuel Single Wall UST - Gasoline

Active Status: Year of Installation: 1987

Corrosion Protection:

45480 Capacity:

Liquid Fuel Single Wall UST - Gasoline Tank Fuel Type:

Active Status: Year of Installation: 1987

Corrosion Protection:

Capacity: 22730

Liquid Fuel Single Wall UST - Gasoline Tank Fuel Type:

89.9 / 1.00 977998 ONTARIO LTD C/0 PRONTO FOOD MART 45 8 of 29 W/202.6 **FSTH** 3469 INNES RD RR 2

ORLEANS ON K1C 1T1

Ottawa ON K1C 1T1

SPL

Order No: 22011900082

License Issue Date: 9/27/2002 Tank Status: Licensed December 2008 Tank Status As Of: Retail Fuel Outlet Operation Type:

Gasoline Station - Self Serve Facility Type:

--Details--

Active Status: Year of Installation: 1987

Corrosion Protection:

45480 Capacity:

Tank Fuel Type: Liquid Fuel Single Wall UST - Gasoline

Active Status: Year of Installation: 1987 **Corrosion Protection:**

45480 Capacity:

Tank Fuel Type: Liquid Fuel Single Wall UST - Gasoline

Active Year of Installation: 1987

Corrosion Protection:

Capacity: 22730

Liquid Fuel Single Wall UST - Gasoline Tank Fuel Type:

W/202.6 45 9 of 29 89.9 / 1.00 3469 Innes Road

Ref No: 3818-89J98D Discharger Report: Site No: Material Group:

Incident Dt: Health/Env Conseq:

Number of Direction/ Elev/Diff Site DΒ Map Key Records Distance (m) (m)

Agency Involved:

Site Postal Code:

Site Municipality:

Site Geo Ref Accu:

SAC Action Class:

3469 INNES ROAD **OTTAWA ON K1C 1T1**

Choice of Contact:

Phone No Admin:

Contam. Facility: MHSW Facility:

Status:

Co Admin:

INNES ROAD ANIMAL HOSPITAL

INNES ROAD ANIMAL HOSPITAL

INNES ROAD ANIMAL HOSPITAL

Site Map Datum:

Source Type:

Site Address: Site District Office:

Site Region:

Site Lot:

Site Conc:

Northing:

Easting:

Nearest Watercourse:

Year: Client Type: Incident Cause: Other Discharges Sector Type:

Incident Event:

Contaminant Code:

Contaminant Name: **ENGINE OIL** Contaminant Limit 1:

Contam Limit Freq 1: Contaminant UN No 1:

Environment Impact: Not Anticipated

Nature of Impact: Receiving Medium: Receiving Env:

MOE Response: No Field Response

Dt MOE Arvl on Scn:

MOE Reported Dt: 9/22/2010 **Dt Document Closed:** 9/23/2010 Incident Reason: **Equipment Failure**

Site Name:

Site County/District:

Site Geo Ref Meth:

OC Transpo - 50 L engine oil to sewer Incident Summary:

Contaminant Qty:

10 of 29 W/202.6 89.9 / 1.00 45

Sewer<UNOFFICIAL>

Generator No: ON1549600 SIC Code: 541940

SIC Description: Veterinary Services Approval Years: 2009

PO Box No: Country:

Detail(s)

45

Waste Class: Waste Class Desc: PATHOLOGICAL WASTES

ON1549600 Generator No:

W/202.6

SIC Code: 541940 SIC Description: Veterinary Services

11 of 29

Approval Years: PO Box No:

Country:

Status: Co Admin: Choice of Contact: 2010

89.9 / 1.00

Phone No Admin: Contam. Facility: MHSW Facility:

3469 INNES ROAD **OTTAWA ON K1C 1T1**

Detail(s)

Waste Class:

Waste Class Desc: PATHOLOGICAL WASTES

45 12 of 29 W/202.6 89.9 / 1.00

> 3469 INNES ROAD **OTTAWA ON K1C 1T1**

ON1549600 Generator No: Status: SIC Code: 541940 Co Admin:

erisinfo.com | Environmental Risk Information Services

Motor Vehicle

Watercourse Spills

GEN

GEN

GEN

Number of Direction/ Elev/Diff Site DΒ Map Key Records Distance (m) (m)

Veterinary Services SIC Description:

Approval Years: PO Box No: Country:

Phone No Admin: Contam. Facility: MHSW Facility:

Choice of Contact:

Detail(s)

Waste Class: 312

Waste Class Desc: PATHOLOGICAL WASTES

13 of 29 W/202.6 89.9 / 1.00 **2339401 ONTARIO INC** 45

3469 INNES RD RR 2 ORLÉANS K1C 1T1 ON CA

Gasoline

NULL

NULL

FST

FST

Order No: 22011900082

Manufacturer:

Ulc Standard:

Unit of Measure:

Serial No:

Quantity:

Fuel Type:

Fuel Type2:

Fuel Type3:

Piping Steel: Piping Galvanized:

Tanks Single Wall St:

Piping Underground:

Num Underground:

Panam Related: Panam Venue:

Instance No: 10762616

Status:

Cont Name:

Instance Type: FS Liquid Fuel Tank **FS LIQUID FUEL TANK**

Item: Item Description:

FS Liquid Fuel Tank Tank Type: Single Wall UST Install Date: 5/13/2009 1987 Install Year:

Years in Service:

NULL Model:

Description:

Capacity: 45480

Tank Material: Fiberglass (FRP)

Corrosion Protect:

Overfill Protect:

FS Liquid Fuel Tank Facility Type:

Parent Facility Type: FS Gasoline Station - Self Serve

Facility Location:

Device Installed Location: 3469 INNES RD RR 2 ORLÉANS K1C 1T1 ON CA

Fuel Storage Tank Details

Owner Account Name: 2339401 ONTARIO INC

Liquid Fuel Tank Details

Overfill Protection:

2339401 ONTARIO INC **Owner Account Name: FS LIQUID FUEL TANK** Item:

14 of 29 W/202.6 89.9 / 1.00 **2339401 ONTARIO INC** 45

3469 INNES RD RR 2 ORLÉANS K1C 1T1 ON CA

10762631 Instance No:

Status: Cont Name:

Instance Type:

FS Liquid Fuel Tank **FS LIQUID FUEL TANK** Item: Item Description: FS Liquid Fuel Tank Single Wall UST Tank Type:

Install Date: 5/13/2009 Install Year: 1987

Years in Service:

Model: **NULL**

Description:

Capacity: 22730 Manufacturer: Serial No:

Ulc Standard: Quantity: Unit of Measure:

Fuel Type: Gasoline Fuel Type2: NULL Fuel Type3: **NULL**

Piping Steel: Piping Galvanized: Tanks Single Wall St: Piping Underground:

Num Underground:

erisinfo.com | Environmental Risk Information Services

Map Key Number of Direction/ Elev/Diff Site DB

Records Distance (m) (m)

 Tank Material:
 Fiberglass (FRP)
 Panam Related:

 Corrosion Protect:
 Panam Venue:

Overfill Protect:

Facility Type: FS Liquid Fuel Tank

Parent Facility Type: FS Gasoline Station - Self Serve

Facility Location:

Device Installed Location: 3469 INNES RD RR 2 ORLÉANS K1C 1T1 ON CA

Fuel Storage Tank Details

Owner Account Name: 2339401 ONTARIO INC

Liquid Fuel Tank Details

Overfill Protection:

Owner Account Name:2339401 ONTARIO INCItem:FS LIQUID FUEL TANK

45 15 of 29 W/202.6 89.9 / 1.00 2339401 ONTARIO INC

3469 INNES RD RR 2 ORLÉANS K1C 1T1 ON CA

Gasoline

NULL

NULL

FST

GEN

Order No: 22011900082

ON

Manufacturer:

Ulc Standard:

Unit of Measure:

Serial No:

Quantity:

Fuel Type:

Fuel Type2:

Fuel Type3:

Piping Steel:

Piping Galvanized:

Tanks Single Wall St:

Piping Underground:

Num Underground:

Panam Related:

Panam Venue:

Instance No: 10762598

Status:

Cont Name:

Instance Type: FS Liquid Fuel Tank

Item:FS LIQUID FUEL TANKItem Description:FS Liquid Fuel TankTank Type:Single Wall USTInstall Date:5/13/2009

Install Date: 5/13/2
Install Year: 1987

Years in Service:

Model: NULL

Description:

Capacity: 45480

Tank Material: Fiberglass (FRP)

Corrosion Protect:

Overfill Protect:

Facility Type: FS Liquid Fuel Tank

Parent Facility Type: FS Gasoline Station - Self Serve

Facility Location:

Device Installed Location: 3469 INNES RD RR 2 ORLÉANS K1C 1T1 ON CA

Fuel Storage Tank Details

Owner Account Name: 2339401 ONTARIO INC

Liquid Fuel Tank Details

Overfill Protection:

Owner Account Name:2339401 ONTARIO INCItem:FS LIQUID FUEL TANK

45 16 of 29 W/202.6 89.9 / 1.00 INNES ROAD ANIMAL HOSPITAL

3469 INNES ROAD

OTTAWA ON K1C 1T1

Generator No: ON1549600 Status:
SIC Code: 541940 Co Admin:
SIC Poscription: Veterinary Services Choice of the control of the c

SIC Description:Veterinary ServicesChoice of Contact:Approval Years:2012Phone No Admin:

Map Key Number of Direction/ Elev/Diff Site DB

Records Distance (m) (m)

PO Box No: Contam. Facility:
Country: MHSW Facility:

Detail(s)

Waste Class: 312

Waste Class Desc: PATHOLOGICAL WASTES

45 17 of 29 W/202.6 89.9 / 1.00 INNES ROAD ANIMAL HOSPITAL GEN

OTTAWA ON

MHSW Facility:

 Generator No:
 ON1549600
 Status:

 SIC Code:
 541940
 Co Admin:

SIC Code: 541940 CO Admin:
SIC Description: VETERINARY SERVICES Choice of Contact:
Approval Years: 2013 Phone No Admin:
PO Box No: Contam. Facility:

PO Box No: Country:

Detail(s)

Waste Class: 312

Waste Class Desc: PATHOLOGICAL WASTES

45 18 of 29 W/202.6 89.9 / 1.00 2339401 ONTARIO INC 3469 INNES RD RR 2 ORLÉANS K1C 1T1 ON CA

ON

Manufacturer: Serial No:

Ulc Standard:

Unit of Measure:

Gasoline

Order No: 22011900082

Diesel

NULL

Quantity:

Fuel Type:

Fuel Type2:

Fuel Type3:

Piping Steel: Piping Galvanized:

Tanks Single Wall St:

Piping Underground:

Num Underground:

Panam Related: Panam Venue:

Instance No: 64701573

Status: Cont Name:

Instance Type: FS Liquid Fuel Tank

Item:FS LIQUID FUEL TANKItem Description:FS Liquid Fuel TankTank Type:Double Wall USTInstall Date:9/21/2015 11:53:35 AM

Install Year: 2015

Years in Service:

Model: NULL

Description:

Capacity: 65000

Tank Material: Fiberglass (FRP)

Corrosion Protect: Overfill Protect:

Facility Type: FS Liquid Fuel Tank

Parent Facility Type: FS Gasoline Station - Self Serve

Facility Location:

Device Installed Location: 3469 INNES RD RR 2 ORLÉANS K1C 1T1 ON CA

Fuel Storage Tank Details

Owner Account Name: 2339401 ONTARIO INC

Liquid Fuel Tank Details

Overfill Protection:

Owner Account Name: 2339401 ONTARIO INC
Item: FS LIQUID FUEL TANK

| Map Key | Number Records | | Elev/Diff (m) | Site | | DI |
|--|-------------------|---|------------------|---|------------------------------|-----|
| <u>45</u> | 19 of 29 | W/202.6 | 89.9 / 1.00 | 2339401 ONTARIO IN 3469 INNES RD RR 2 ON | C ORLÉANS K1C 1T1 ON CA | FST |
| Instance No: Status: Cont Name: Instance Type: Item: Item Description: Tank Type: Install Date: Install Year: Years in Service: Model: Description: Capacity: Tank Material: Corrosion Protect: Overfill Protect: Facility Type: | | FS Liquid Fuel Tank FS LiQUID FUEL TANK FS Liquid Fuel Tank Double Wall UST 9/21/2015 11:53:35 AM 2015 NULL 65000 Fiberglass (FRP) | | Manufacturer: Serial No: Ulc Standard: Quantity: Unit of Measure: Fuel Type2: Fuel Type3: Piping Steel: Piping Galvanized: Tanks Single Wall St: Piping Underground: Num Underground: Panam Related: Panam Venue: | Gasoline Gasoline NULL | |
| Parent Facility Type: Facility Location: Device Installed Location: | | FS Gasoline Station - Self Serve 3469 INNES RD RR 2 ORLÉANS K1C 1T1 ON CA | | | | |
| Owner Accol Liquid Fuel 1 Overfill Prote Owner Accol | Fank Details | 2339401 ONTARI 2339401 ONTARI | | | | |
| tem: | unt Name: | FS LIQUID FUEL | - | | | |
| <u>45</u> | 20 of 29 | W/202.6 | 89.9 / 1.00 | INNES ROAD ANIMAL 3469 INNES ROAD OTTAWA ON K1C 1T | | GEN |
| Generator No: SIC Code: SIC Description: Approval Years: PO Box No: Country: | | ON1549600 541940 VETERINARY SERVICES 2016 Canada | | Status: Co Admin: Choice of Contact: Phone No Admin: Contam. Facility: MHSW Facility: | CO_OFFICIAL No No | |
| Detail(s) | | | | | | |
| Waste Class: Waste Class | | 312 PATHOLOGICAL | WASTES | | | |
| 45 | 21 of 29 | W/202.6 | 89.9 / 1.00 | INNES ROAD ANIMAL | HOSPITAL | |

ON1549600 Generator No:

SIC Code: 541940 **VETERINARY SERVICES**

SIC Description: Approval Years: PO Box No:

2015

Country: Canada Status: Co Admin:

Choice of Contact:

Phone No Admin:

Contam. Facility: No MHSW Facility: No

CO_OFFICIAL

| Мар Кеу | Number Record | | Elev/Diff (m) | Site | DB |
|---|------------------|--|------------------|---|------|
| Detail(s) | | | | | |
| Waste Class Waste Class | | 312 PATHOLOGICAL V | VASTES | | |
| <u>45</u> | 22 of 29 | W/202.6 | 89.9 / 1.00 | INNES ROAD ANIMAL HOSPITAL 3469 INNES ROAD OTTAWA ON K1C 1T1 | GEN |
| Generator No: SIC Code: SIC Description: Approval Years: PO Box No: Country: | | ON1549600 541940 VETERINARY SERVICES 2014 Canada | | Status: Co Admin: Choice of Contact: CO_OFFICIAL Phone No Admin: Contam. Facility: No MHSW Facility: No | |
| Detail(s) | | | | | |
| Waste Class Waste Class | | 312 PATHOLOGICAL V | VASTES | | |
| <u>45</u> | 23 of 29 | W/202.6 | 89.9 / 1.00 | INNES ROAD ANIMAL HOSPITAL 3469 INNES ROAD OTTAWA ON K1C 1T1 | GEN |
| Generator No SIC Code: SIC Descript Approval Yea PO Box No: Country: | tion: | ON1549600 As of Dec 2018 Canada | | Status: Registered Co Admin: Choice of Contact: Phone No Admin: Contam. Facility: MHSW Facility: | |
| <u>Detail(s)</u> | | | | | |
| Waste Class Waste Class | | 312 P Pathological wastes | s | | |
| <u>45</u> | 24 of 29 | W/202.6 | 89.9 / 1.00 | INNES ROAD ANIMAL HOSPITAL 3469 INNES ROAD OTTAWA ON K1C 1T1 | GEN |
| Generator No SIC Code: SIC Descript Approval Ye PO Box No: Country: | tion: | ON1549600 As of Jul 2020 Canada | | Status: Registered Co Admin: Choice of Contact: Phone No Admin: Contam. Facility: MHSW Facility: | |
| Detail(s) | | | | | |
| Waste Class: Waste Class Desc: | | 312 P Pathological wastes | S | | |
| <u>45</u> | 25 of 29 | W/202.6 | 89.9 / 1.00 | 2339401 ONTARIO INC 3469 INNES RD RR 2 ORLEANS K1C 1T1 ON CA ON | DTNK |

| Map Key | Number Record | | Elev/Diff n) (m) | Site | DE |
|--|--|---|---------------------|---|------|
| <u>45</u> | 26 of 29 | W/202.6 | 89.9 / 1.00 | 2339401 ONTARIO INC 3469 INNES RD RR 2 ORLEANS K1C 1T1 ON CA ON | DTNK |
| 45 | 27 of 29 | W/202.6 | 89.9 / 1.00 | 2339401 ONTARIO INC 3469 INNES RD RR 2 ORLEANS K1C 1T1 ON CA ON | DTNK |
| <u>45</u> | 28 of 29 | W/202.6 | 89.9 / 1.00 | 3469 INNES RD GLOUCESTER ON K1C 1T1 | FST |
| Instance No Status: Cont Name: Instance Ty | : | 9796661 Active | | Manufacturer: Serial No: Ulc Standard: Quantity: | |
| Instance Type: Item: Item: Description: Tank Type: Install Date: Install Year: Years in Service: Model: | | FS GASOLINE STATION - | - SELF SERVE | Unit of Measure: Fuel Type: Fuel Type2: | |
| | | | | Fuel Type3: Piping Steel: 0 Piping Galvanized: 0 Tanks Single Wall St: 0 | |
| Description: Capacity: Tank Material: Corrosion Protect: | | | | Piping Underground: 3 Num Underground: 5 | |
| Tank Materi Corrosion F Overfill Pro | Protect: tect: | | | Panam Related: Panam Venue: | |
| Tank Materi Corrosion F Overfill Pro Facility Typ Parent Facil Facility Loc | Protect: tect: e: lity Type: | on: W/202.6 | 89.9 / 1.00 | INNES ROAD ANIMAL HOSPITAL 3469 INNES ROAD | GEN |
| Tank Materi Corrosion F Overfill Prot Facility Typ Parent Facil Facility Loc Device Insta | Protect: tect: ie: lity Type: ation: alled Locatio | | 89.9 / 1.00 | INNES ROAD ANIMAL HOSPITAL 3469 INNES ROAD OTTAWA ON K1C 1T1 Status: Registered | GEN |
| Tank Materi Corrosion F Overfill Prot Facility Typ Parent Facil Facility Loc Device Insta 45 Generator N SIC Code: SIC Descrip | Protect: tect: ie: lity Type: ation: alled Locatio 29 of 29 No: | W/202.6 | 89.9 / 1.00 | INNES ROAD ANIMAL HOSPITAL 3469 INNES ROAD OTTAWA ON K1C 1T1 Status: Registered Co Admin: Choice of Contact: | GEN |
| Tank Materi Corrosion F Overfill Prot Facility Typ Parent Facil Facility Loc Device Insta 45 Generator N SIC Code: SIC Descrip Approval Ye PO Box No: | Protect: tect: tect: lity Type: lity Type: ation: 29 of 29 No: btion: ears: | W/202.6 ON1549600 | 89.9 / 1.00 | INNES ROAD ANIMAL HOSPITAL 3469 INNES ROAD OTTAWA ON K1C 1T1 Status: Registered Co Admin: | GEN |
| Tank Materi Corrosion F Overfill Prof Facility Typ Parent Facil Facility Loc. Device Insta 45 Generator N SIC Code: SIC Descrip Approval Ye PO Box No: Country: | Protect: tect: tect: lity Type: lity Type: ation: 29 of 29 No: btion: ears: | <i>W/202.6</i> ON1549600 As of Nov 2021 | 89.9 / 1.00 | INNES ROAD ANIMAL HOSPITAL 3469 INNES ROAD OTTAWA ON K1C 1T1 Status: Registered Co Admin: Choice of Contact: Phone No Admin: Contam. Facility: | GEN |
| Tank Materi Corrosion F Overfill Prov Facility Typ Parent Facil Facility Loc. Device Insta 45 Generator N SIC Code: SIC Descrip Approval Ye PO Box No: Country: Detail(s) Waste Class | Protect: tect: tect: lity Type: lity Type: ation: 29 of 29 No: btion: ears: | <i>W/202.6</i> ON1549600 As of Nov 2021 | | INNES ROAD ANIMAL HOSPITAL 3469 INNES ROAD OTTAWA ON K1C 1T1 Status: Registered Co Admin: Choice of Contact: Phone No Admin: Contam. Facility: | GEN |
| Tank Materi Corrosion F Overfill Prot Facility Typ Parent Facil Facility Loc Device Insta 45 Generator N SIC Code: | Protect: tect: tect: lity Type: lity Type: ation: 29 of 29 No: btion: ears: | W/202.6 ON1549600 As of Nov 2021 Canada 312 P | | INNES ROAD ANIMAL HOSPITAL 3469 INNES ROAD OTTAWA ON K1C 1T1 Status: Registered Co Admin: Choice of Contact: Phone No Admin: Contam. Facility: | GEN |

| Мар Кеу | Number of Records | Direction/ Distance (m) | Elev/Diff (m) | Site | DB |
|--|--|---|------------------|---|----|
| Client Addre Client City: Client Postal Project Desc Contaminant Emission Co | l Code: cription: ts: | | | | |
| <u>46</u> | 2 of 3 | W/234.2 | 89.9 / 1.00 | R.M. OF OTTAWA-CARLETON INNES RD. PAGE RD. GLOUCESTER CITY ON | CA |
| Certificate #: Application Issue Date: Approval Tyle Status: Application I Client Name: Client Addre Client City: Client Postal | Year: pe: Type: : ss: I Code: | 7-1300-89- 89 8/8/1989 Municipal water Approved | | | |
| Project Desc Contaminant Emission Co | ts: | | | | |
| <u>46</u> | 3 of 3 | W/234.2 | 89.9 / 1.00 | GLOUCESTER CITY PAGE RD./INNES RD. GLOUCESTER CITY ON | CA |
| Certificate #: Application Issue Date: Approval Typ Status: Application Client Name. Client Addre Client City: Client Postal Project Desc Contaminant Emission Co | Year: pe: Type: : ss: Code: cription: | 3-0684-94- 94 6/21/1994 Municipal sewage Approved | | | |
| <u>47</u> | 1 of 2 | W/234.2 | 89.9 / 1.00 | GLOUCESTER CITY - SILVERBIRCH RD. PAGE RD./INNES RD./BUTTONFIELD GLOUCESTER CITY ON | CA |
| Certificate #: Application of Issue Date: Approval Tylestatus: Application of Client Name: Client Client Client Client Postal Project Description of Contaminant Emission Co | Year: pe: Type: : ss: I Code: cription: | 3-1068-92- 92 8/24/1992 Municipal sewage Approved | | | |

Map Key Number of Direction/ Elev/Diff Site DB
Records Distance (m) (m)

47 2 of 2 W/234.2 89.9 / 1.00 GLOUCESTER CITY

PAGE RD./INNES RD./MEADOWGLEN GLOUCESTER CITY ON CA

Order No: 22011900082

01000107111 0777

Certificate #: 3-1310-94Application Year: 94
Issue Date: 10/19/1994
Approval Type: Municipal sewage

Status: Approved

Application Type: Client Name: Client Address: Client City:

Client Postal Code: Project Description: Contaminants: Emission Control:

48 1 of 1 SSE/136.7 86.9 / -2.00 3490 Innes Road Ottawa ON

Order No: 20160705034 Nearest Intersection:

Status: C

Report Type: Custom Report Report Date: 07-JUL-16
Date Received: 05-JUL-16

Previous Site Name: Lot/Building Size:

Additional Info Ordered: City Directory

Municipality:
Client Prov/State: ON
Search Radius (km): .25

X: -75.521879 **Y:** 45.443518

49 1 of 1 WNW/196.6 89.9 / 1.00 lot 5 con 2 WWIS

Well ID: 1501229 Data Entry Status:

Construction Date: Data Src: 1

Primary Water Use:CommericalDate Received:2/29/1968Sec. Water Use:DomesticSelected Flag:TrueFinal Well Status:Water SupplyAbandonment Rec:

Water Type: Contractor: 1504
Casing Material: Form Version: 1
Audit No: Owner:

Tag: Street Name: Construction Method: County:

Construction Method:County:OTTAWAElevation (m):Municipality:GLOUCESTER TOWNSHIP

Elevation Reliability:Site Info:Depth to Bedrock:Lot:005Well Depth:Concession:02

Well Depth: Concession: 02
Overburden/Bedrock: Concession Name: OF

Pump Rate:Easting NAD83:Static Water Level:Northing NAD83:Flowing (Y/N):Zone:Flow Rate:UTM Reliability:

Clear/Cloudy:

PDF URL (Map): https://d2khazk8e83rdv.cloudfront.net/moe_mapping/downloads/2Water/Wells_pdfs/150\1501229.pdf

Additional Detail(s) (Map)

Well Completed Date: 1967/09/20

Map Key Number of Direction/ Elev/Diff Site DB Records Distance (m) (m)

Year Completed: 1967 **Depth (m):** 14.6304

Latitude: 45.447346554524 Longitude: -75.5271026324045 Path: 150\1501229.pdf

Bore Hole Information

Bore Hole ID: 10023272 **DP2BR:** 3.00

Spatial Status:
Code OB:
Code OB Desc:
Bedrock

Open Hole: Cluster Kind:

Date Completed: 20-Sep-1967 00:00:00

Remarks: Elevrc Desc:

Location Source Date:

Improvement Location Source: Improvement Location Method: Source Revision Comment:

Supplier Comment:

Overburden and Bedrock

Materials Interval

Formation ID: 930991288

 Layer:
 1

 Color:
 3

 General Color:
 BLUE

 Mat1:
 05

 Most Common Material:
 CLAY

Mat2: Mat2 Desc: Mat3: Mat3 Desc:

Formation Top Depth: 0.0 Formation End Depth: 3.0 Formation End Depth UOM: ft

Overburden and Bedrock

Materials Interval

 Formation ID:
 930991289

 Layer:
 2

 Color:
 2

 General Color:
 GREY

 Mat1:
 15

Most Common Material:

Mat2: Mat2 Desc: Mat3: Mat3 Desc:

Formation Top Depth: 3.0
Formation End Depth: 48.0
Formation End Depth UOM: ft

Method of Construction & Well

Use

Method Construction ID: 961501229

Elevation: 91.611801

Elevrc:

Zone: 18 **East83:** 458780.80 **North83:** 5032782.00

Org CS:

UTMRC:

UTMRC Desc: margin of error: 100 m - 300 m

Location Method: p5

LIMESTONE

DB Map Key Number of Direction/ Elev/Diff Site Records Distance (m) (m)

Method Construction Code:

Method Construction: Diamond

Other Method Construction:

Pipe Information

Pipe ID: 10571842

Casing No:

Comment: Alt Name:

Construction Record - Casing

930039439 Casing ID:

Layer: 2 Material:

Open Hole or Material:

OPEN HOLE

Depth From: Depth To: 48 2 Casing Diameter: Casing Diameter UOM: inch Casing Depth UOM:

Construction Record - Casing

930039438 Casing ID:

Layer: 1 Material: STEEL Open Hole or Material:

Depth From:

Depth To: 16 2 Casing Diameter: Casing Diameter UOM: inch Casing Depth UOM: ft

Results of Well Yield Testing

Pump Test ID: 991501229

Pump Set At:

Static Level: 20.0 Final Level After Pumping: 20.0 Recommended Pump Depth: 20.0 Pumping Rate: 8.0

Flowing Rate:

Recommended Pump Rate: 6.0 Levels UOM: ft GPM Rate UOM: Water State After Test Code: **CLEAR** Water State After Test: Pumping Test Method: 2 **Pumping Duration HR:** Pumping Duration MIN: 0 Flowing: No

Water Details

Water ID: 933453923

Layer: 1 Kind Code: **FRESH** Kind: Water Found Depth: 48.0 Water Found Depth UOM:

Map Key Number of Direction/ Elev/Diff Site DΒ Records Distance (m) (m)

lot 5 con 2 1 of 1 WNW/206.5 89.9 / 1.00 **50 WWIS** ON

1510714 Well ID: Data Entry Status:

Construction Date: Data Src:

Primary Water Use: Domestic Date Received: 2/23/1971 Sec. Water Use: Selected Flag: True

Final Well Status: Water Supply Abandonment Rec: Water Type: Contractor: 1504

Casing Material: Form Version: 1 Audit No: Owner:

Street Name: Tag:

Construction Method: County: **OTTAWA** Municipality:

GLOUCESTER TOWNSHIP Elevation (m): Elevation Reliability: Site Info:

Depth to Bedrock: Lot: 005 02 Well Depth: Concession:

Overburden/Bedrock: Concession Name: OF Pump Rate: Easting NAD83: Static Water Level: Northing NAD83:

Flowing (Y/N): Zone:

Flow Rate: UTM Reliability: Clear/Cloudy:

https://d2khazk8e83rdv.cloudfront.net/moe_mapping/downloads/2Water/Wells_pdfs/151\1510714.pdf PDF URL (Map):

Additional Detail(s) (Map)

Well Completed Date: 1970/05/09 Year Completed: 1970 Depth (m): 11.5824

45.4473459643637 Latitude: -75.5272305048956 Longitude: Path: 151\1510714.pdf

Bore Hole Information

Elevation: Bore Hole ID: 10032731 91.795059

DP2BR: 0.00 Elevrc: Spatial Status: Zone: 18

Code OB: East83: 458770.80 Code OB Desc: Bedrock North83: 5032782.00

Open Hole: Org CS: Cluster Kind: UTMRC:

Date Completed: 09-May-1970 00:00:00 UTMRC Desc:

margin of error: 30 m - 100 m Remarks: Location Method:

Order No: 22011900082

Elevrc Desc:

Location Source Date:

Overburden and Bedrock

Materials Interval

Improvement Location Source: Improvement Location Method: **Source Revision Comment:** Supplier Comment:

Formation ID:

931015637 Layer: Color: 2 **GREY** General Color: Mat1: 26

Map Key Number of Direction/ Elev/Diff Site DB
Records Distance (m) (m)

Most Common Material: ROCK

Mat2: Mat2 Desc: Mat3: Mat3 Desc:

Formation Top Depth: 0.0 Formation End Depth: 3.0 Formation End Depth UOM: ft

Overburden and Bedrock

Materials Interval

Formation ID: 931015638

 Layer:
 2

 Color:
 2

 General Color:
 GREY

 Mat1:
 15

Most Common Material: LIMESTONE

Mat2: Mat2 Desc: Mat3: Mat3 Desc:

Formation Top Depth: 3.0
Formation End Depth: 38.0
Formation End Depth UOM: ft

Method of Construction & Well

<u>Use</u>

Method Construction ID: 961510714

Method Construction Code:

Method Construction: Diamond

Other Method Construction:

Pipe Information

Pipe ID: 10581301

Casing No:

Comment: Alt Name:

Construction Record - Casing

Casing ID: 930058028

Layer:

Material: 2

Open Hole or Material: GALVANIZED

Depth From:

Depth To:20Casing Diameter:2Casing Diameter UOM:inchCasing Depth UOM:ft

Construction Record - Casing

Casing ID: 930058029

Layer: 2 Material: 4

Open Hole or Material: OPEN HOLE

Depth From:

Depth To: 38

Casing Diameter:

DB Map Key Number of Direction/ Elev/Diff Site Records Distance (m) (m)

Casing Diameter UOM: inch Casing Depth UOM: ft

Results of Well Yield Testing

Pump Test ID: 991510714

Pump Set At: 4.0 Static Level: Final Level After Pumping: 15.0 Recommended Pump Depth: 20.0 10.0 Pumping Rate:

Flowing Rate:

Recommended Pump Rate: 6.0 Levels UOM: ft **GPM** Rate UOM: Water State After Test Code:

Water State After Test: **CLEAR** 2

Pumping Test Method: **Pumping Duration HR: Pumping Duration MIN:** No Flowing:

Draw Down & Recovery

Pump Test Detail ID: 934097305 Draw Down Test Type:

Test Duration: 15 Test Level: 15.0 Test Level UOM: ft

Draw Down & Recovery

Pump Test Detail ID: 934380040 Draw Down Test Type: Test Duration: 30 Test Level: 15.0 Test Level UOM: ft

Draw Down & Recovery

Pump Test Detail ID: 934897985 Draw Down Test Type: Test Duration: 60 15.0 Test Level: Test Level UOM: ft

Draw Down & Recovery

934641199 Pump Test Detail ID: Test Type: Draw Down Test Duration: 45 15.0 Test Level: Test Level UOM: ft

Water Details

933465747 Water ID: Layer: 1 Kind Code:

FRESH Kind: Water Found Depth: 38.0

Map Key Number of Direction/ Elev/Diff Site DΒ Records Distance (m) (m)

Water Found Depth UOM:

1 of 1 WNW/215.3 89.9 / 1.00 lot 5 con 2 51 **WWIS** ON

Well ID: 1510715 Data Entry Status:

ft

Construction Date: Data Src:

2/23/1971 Primary Water Use: Domestic Date Received: Sec. Water Use: Selected Flag: True

Final Well Status: Water Supply Abandonment Rec:

Water Type: Contractor: 1504 Casing Material: Form Version: 1

Audit No: Owner: Street Name: Tag:

Construction Method: **OTTAWA** County:

Elevation (m): Municipality: **GLOUCESTER TOWNSHIP** Elevation Reliability: Site Info:

005 Depth to Bedrock: Lot: Well Depth: Concession: 02

Overburden/Bedrock: Concession Name: OF Pump Rate: Easting NAD83:

Static Water Level: Northing NAD83: Flowing (Y/N): Zone:

Flow Rate: UTM Reliability:

Clear/Cloudy:

PDF URL (Map): https://d2khazk8e83rdv.cloudfront.net/moe_mapping/downloads/2Water/Wells_pdfs/151\1510715.pdf

Additional Detail(s) (Map)

Well Completed Date: 1970/04/03 Year Completed: 1970 Depth (m): 9.7536

45.4475253908 Latitude: -75.5273600548505 Longitude: 151\1510715.pdf Path:

Bore Hole Information

Bore Hole ID: 10032732 Elevation: 91.955780

DP2BR: 0.00 Elevrc:

Spatial Status: Zone: 18 458760.80 Code OB: East83:

Code OB Desc: Bedrock North83: 5032802.00 Open Hole: Org CS:

Cluster Kind: UTMRC:

03-Apr-1970 00:00:00 UTMRC Desc: margin of error: 30 m - 100 m Date Completed:

Order No: 22011900082

Remarks: Location Method: Elevrc Desc:

Location Source Date: Improvement Location Source:

Improvement Location Method: Source Revision Comment:

Supplier Comment:

Overburden and Bedrock **Materials Interval**

Formation ID: 931015639

Layer: 2 Color: General Color: **GREY** Map Key Number of Direction/ Elev/Diff Site DB Records Distance (m) (m)

Mat1: 26
Most Common Material: ROCK

Mat2: Mat2 Desc: Mat3: Mat3 Desc:

0.0

Formation Top Depth: 0.0 Formation End Depth: 3.0 Formation End Depth UOM: ft

Overburden and Bedrock

Materials Interval

Formation ID: 931015640

 Layer:
 2

 Color:
 2

 General Color:
 GREY

 Mat1:
 15

Most Common Material: LIMESTONE

Mat2: Mat2 Desc: Mat3: Mat3 Desc:

Formation Top Depth: 3.0 Formation End Depth: 32.0 Formation End Depth UOM: ft

Method of Construction & Well

<u>Use</u>

Method Construction ID: 961510715

Method Construction Code: 7

Method Construction: Diamond

Other Method Construction:

Pipe Information

Alt Name:

Pipe ID: 10581302

Casing No: Comment:

Construction Record - Casing

Casing ID: 930058030

Layer: 1
Material: 2

Open Hole or Material: GALVANIZED

Depth From:

Depth To: 20
Casing Diameter: 2
Casing Diameter UOM: inch
Casing Depth UOM: ft

Construction Record - Casing

Casing ID: 930058031

Layer: 2 Material: 4

Open Hole or Material: OPEN HOLE

Depth From:

Depth To: 32

Map Key Number of Direction/ Elev/Diff Site DB
Records Distance (m) (m)

Casing Diameter:

Casing Diameter UOM: inch Casing Depth UOM: ft

Results of Well Yield Testing

Pump Test ID: 991510715

Pump Set At:4.0Static Level:4.0Final Level After Pumping:20.0Recommended Pump Depth:20.0Pumping Rate:10.0

Flowing Rate:

Recommended Pump Rate: 6.0 Levels UOM: Rate UOM: GPM Water State After Test Code: **CLEAR** Water State After Test: Pumping Test Method: 1 **Pumping Duration HR:** 2 **Pumping Duration MIN:** 0 Flowing: No

Draw Down & Recovery

 Pump Test Detail ID:
 934097306

 Test Type:
 Draw Down

 Test Duration:
 15

 Test Level:
 15.0

 Test Level UOM:
 ft

Draw Down & Recovery

 Pump Test Detail ID:
 934897986

 Test Type:
 Draw Down

 Test Duration:
 60

 Test Level:
 20.0

 Test Level UOM:
 ft

Draw Down & Recovery

 Pump Test Detail ID:
 934380041

 Test Type:
 Draw Down

 Test Duration:
 30

 Test Level:
 20.0

 Test Level UOM:
 ft

Draw Down & Recovery

 Pump Test Detail ID:
 934641200

 Test Type:
 Draw Down

 Test Duration:
 45

 Test Level:
 20.0

 Test Level UOM:
 ft

Water Details

 Water ID:
 933465748

 Layer:
 1

 Kind Code:
 1

 Kind:
 FRESH

Number of Direction/ Elev/Diff Site DΒ Map Key (m)

Records Distance (m)

Water Found Depth: 32.0 Water Found Depth UOM: ft

52 1 of 1 N/187.0 88.9 / 0.00 lot 5 con 2 **WWIS** ON

Well ID: 1501209 Data Entry Status:

Construction Date: Data Src:

Primary Water Use: Domestic Date Received: 1/19/1960 Sec. Water Use: Selected Flag: True

Final Well Status: Water Supply Abandonment Rec: Water Type: Contractor: 1504

Casing Material: Form Version: 1 Audit No: Owner:

Tag: Street Name:

Construction Method: OTTAWA County: Elevation (m): Municipality:

GLOUCESTER TOWNSHIP Elevation Reliability: Site Info:

Depth to Bedrock: 005 Lot: Well Depth: Concession: 02

Overburden/Bedrock: OF Concession Name: Pump Rate: Easting NAD83: Static Water Level: Northing NAD83:

Flowing (Y/N): Zone:

UTM Reliability: Flow Rate: Clear/Cloudy:

https://d2khazk8e83rdv.cloudfront.net/moe_mapping/downloads/2Water/Wells_pdfs/150\1501209.pdf PDF URL (Map):

Additional Detail(s) (Map)

Well Completed Date: 1959/09/22 Year Completed: 1959 Depth (m): 12.192

45.4496167452857 Latitude: -75.522775751816 Longitude: 150\1501209.pdf Path:

Bore Hole Information

Bore Hole ID: 90.790870 10023252 Elevation:

DP2BR: 17.00 Elevrc: Spatial Status: Zone: 18

Code OB: East83: 459120.80 Code OB Desc: **Bedrock** North83: 5033032.00

Open Hole: Org CS:

Cluster Kind: **UTMRC:** 22-Sep-1959 00:00:00 UTMRC Desc: margin of error: 100 m - 300 m Date Completed:

Order No: 22011900082

Remarks: Location Method: p5 Elevrc Desc:

Location Source Date:

Improvement Location Source: Improvement Location Method: Source Revision Comment:

Supplier Comment:

Overburden and Bedrock **Materials Interval**

Formation ID: 930991246

3 Layer:

Color:

Map Key Number of Direction/ Elev/Diff Site DB
Records Distance (m) (m)

General Color:

Mat1: 15

Most Common Material: LIMESTONE

Mat2: Mat2 Desc: Mat3: Mat3 Desc:

Formation Top Depth: 17.0 Formation End Depth: 40.0 Formation End Depth UOM: ft

Overburden and Bedrock

Materials Interval

Formation ID: 930991245

Layer:

Color:

General Color:

Mat1:11Most Common Material:GRAVELMat2:13

Mat2 Desc: BOULDERS

Mat3: Mat3 Desc:

Formation Top Depth: 14.0
Formation End Depth: 17.0
Formation End Depth UOM: ft

Overburden and Bedrock

Materials Interval

Formation ID: 930991244

Layer: 1

Color:

General Color:

Mat1: 05
Most Common Material: CLAY

Mat2: Mat2 Desc: Mat3: Mat3 Desc:

Formation Top Depth: 0.0
Formation End Depth: 14.0
Formation End Depth UOM: ft

Method of Construction & Well

<u>Use</u>

Method Construction ID: 961501209

Method Construction Code: 7

Method Construction: Diamond

Other Method Construction:

Pipe Information

Pipe ID: 10571822

Casing No:

Comment: Alt Name:

Construction Record - Casing

DB Map Key Number of Direction/ Elev/Diff Site Records Distance (m) (m)

Casing ID: 930039397

Layer: 2

Material:

Open Hole or Material:

Depth From: 17 Depth To: Casing Diameter: 2 Casing Diameter UOM: inch Casing Depth UOM:

Construction Record - Casing

930039396 Casing ID:

Layer: Material: Open Hole or Material: STEEL

Depth From:

15 Depth To: Casing Diameter: 2 Casing Diameter UOM: inch Casing Depth UOM: ft

Construction Record - Casing

Casing ID: 930039398

Layer: 3 Material:

Open Hole or Material: **OPEN HOLE**

Depth From: Depth To: 40 Casing Diameter: 2 Casing Diameter UOM: inch Casing Depth UOM:

Results of Well Yield Testing

Pump Test ID: 991501209

3.0 Static Level: Final Level After Pumping: 20.0 Recommended Pump Depth: 20.0 Pumping Rate: 9.0

Flowing Rate:

Pump Set At:

Recommended Pump Rate: 9.0 Levels UOM: ft **GPM** Rate UOM: Water State After Test Code:

Water State After Test: **CLEAR** Pumping Test Method: 1 Pumping Duration HR: 2 **Pumping Duration MIN:** 0 No Flowing:

Water Details

Water ID: 933453903

Layer: 1 Kind Code: **FRESH** Kind: Water Found Depth: 40.0 Water Found Depth UOM: ft

Number of Elev/Diff Site DΒ Map Key Direction/ Records Distance (m) (m)

Νo

BORE

Order No: 22011900082

ON Borehole ID: 615255 Inclin FLG:

OGF ID: 215516197 Initial Entry SP Status: Surv Elev: No

88.9 / 0.00

Status:

1 of 1

53

Type: Borehole Piezometer: No Use: Primary Name:

SEP-1959 Completion Date: Municipality: Static Water Level: Lot:

Primary Water Use: Township: Sec. Water Use:

N/187.2

Latitude DD: 45.449619 Total Depth m: 12.2 Longitude DD: -75.522776 Depth Ref: **Ground Surface** UTM Zone: 18

Depth Elev: Easting: 459121 Drill Method: Northing: 5033032 91.4

Orig Ground Elev m: Location Accuracy: Elev Reliabil Note: Accuracy:

Not Applicable DEM Ground Elev m: 90.8

Concession: Location D: Survey D: Comments:

Borehole Geology Stratum

Geology Stratum ID: 218400946 Mat Consistency: 4.3 Material Moisture: Top Depth: **Bottom Depth:** 5.2 Material Texture: Material Color: Non Geo Mat Type:

Material 1: Gravel Geologic Formation: Material 2: **Boulders** Geologic Group: Material 3: Geologic Period: Material 4: Depositional Gen:

Gsc Material Description:

Stratum Description: GRAVEL.

Geology Stratum ID: 218400947 Mat Consistency: Soft

Top Depth: 5.2 Material Moisture: 12.2 **Bottom Depth:** Material Texture: Material Color: Non Geo Mat Type: Grey Geologic Formation: Material 1: Limestone Material 2: Geologic Group: Material 3: Geologic Period: Material 4: Depositional Gen:

Gsc Material Description:

LIMESTONE. 000407STONE. 00172STIFF, FISSURED. CLAY. GREY, SOFT, FISSURED. CLAY. GREY, SOF Stratum Description:

**Note: Many records provided by the department have a truncated [Stratum Description] field.

218400945 Geology Stratum ID: Mat Consistency: Top Depth: Material Moisture: Bottom Depth: 4.3 Material Texture: Material Color: Non Geo Mat Type: Clay Material 1: Geologic Formation:

Material 2: Geologic Group: Material 3: Geologic Period: Material 4: Depositional Gen:

Gsc Material Description:

Stratum Description: CLAY.

Source

Data Survey Spatial/Tabular Source Type: Source Appl:

Number of Direction/ Elev/Diff Site DΒ Map Key Records Distance (m) (m)

Geological Survey of Canada Source Orig:

Source Iden: Source Date: 1956-1972 Scale or Res: Varies Confidence: Horizontal: NAD27

Observatio: Verticalda: Mean Average Sea Level

Source Name: Urban Geology Automated Information System (UGAIS) File: OTTAWA2.txt RecordID: 07763 NTS_Sheet: Source Details:

Confiden 1:

Source List

NAD27 Source Identifier: Horizontal Datum:

Data Survey Source Type: Vertical Datum: Mean Average Sea Level 1956-1972 Source Date: Projection Name: Universal Transverse Mercator

Scale or Resolution: Varies

Source Name: Urban Geology Automated Information System (UGAIS)

Source Originators: Geological Survey of Canada

1 of 1 N/183.7 88.9 / 0.00 2248 Boyer Road 54 **EHS** Ottawa ON K1C 1R4

Order No: 20140702041

Status: Standard Report Report Type: Report Date: 09-JUL-14 Date Received: 02-JUL-14

Previous Site Name: unknown

Lot/Building Size: 73ft x 46ft (City of Ottawa property information)

Additional Info Ordered:

3636 INNES ROAD **55** 1 of 1 E/242.9 88.6 / -0.28 **WWIS** OTTAWA ON

X:

Y:

Well ID: 7265307 Construction Date:

Primary Water Use: Monitoring and Test Hole

Sec. Water Use:

Final Well Status: Monitoring and Test Hole

Water Type: Casing Material:

Audit No: Z229832

A178468

Tag: Construction Method:

Elevation (m): Elevation Reliability: Depth to Bedrock: Well Depth:

Overburden/Bedrock:

Pump Rate: Static Water Level: Flowing (Y/N): Flow Rate:

Clear/Cloudy:

PDF URL (Map):

Additional Detail(s) (Map)

Well Completed Date: 2016/06/02 Year Completed: 2016 Depth (m): 4.11

Latitude: 45.4455583177513 Longitude: -75.518579802882

Data Entry Status:

Nearest Intersection:

Client Prov/State:

Search Radius (km):

Municipality:

Data Src: Date Received:

Selected Flag: True Abandonment Rec:

Contractor: 7241 Form Version:

Owner:

Site Info:

Street Name: 3636 INNES ROAD

ON

.25 -75.522705

45.449746

6/17/2016

Innes Ward, Orleans, City of Ottawa

Order No: 22011900082

OTTAWA County:

Municipality: **GLOUCESTER TOWNSHIP**

Lot: Concession:

Concession Name: Easting NAD83: Northing NAD83:

Zone:

UTM Reliability:

DB Map Key Number of Direction/ Elev/Diff Site

Records Distance (m) (m)

Path:

Bore Hole Information

Bore Hole ID: 1006064837 Elevation: 89.183479 DP2BR: Elevro:

Spatial Status: 18 Zone:

Code OB: 459446.00 East83: Code OB Desc: North83: 5032579.00 Open Hole: Org CS: UTM83 Cluster Kind: **UTMRC**:

Date Completed: 02-Jun-2016 00:00:00 UTMRC Desc: margin of error: 30 m - 100 m

Remarks: Location Method: wwr Elevrc Desc:

Location Source Date:

Improvement Location Source: Improvement Location Method: Source Revision Comment: **Supplier Comment:**

Overburden and Bedrock

Materials Interval

1006125314 Formation ID:

Layer: Color: 6 General Color: **BROWN** Mat1: 02

Most Common Material: **TOPSOIL** Mat2:

Mat2 Desc: Mat3: 85

SOFT Mat3 Desc: Formation Top Depth: 0.0

Formation End Depth: 0.3100000023841858

Formation End Depth UOM:

Overburden and Bedrock

Materials Interval

Formation ID: 1006125315

2 Layer: Color: **BROWN** General Color: Mat1: 05 Most Common Material: CLAY Mat2: 28 Mat2 Desc: SAND 85 Mat3: SOFT Mat3 Desc:

Formation Top Depth: 0.3100000023841858 1.2200000286102295 Formation End Depth:

Formation End Depth UOM:

Overburden and Bedrock

Materials Interval

Formation ID: 1006125316

Layer: 3 Color: 2 General Color: **GREY** Mat1: 05

Map Key Number of Direction/ Elev/Diff Site DB Records Distance (m) (m)

 Most Common Material:
 CLAY

 Mat2:
 06

 Mat2 Desc:
 SILT

 Mat3:
 85

 Mat3 Desc:
 SOFT

 Formation Top Depth:
 1.2200000286102295

 Formation End Depth:
 4.110000133514404

Formation End Depth UOM: m

Annular Space/Abandonment

Sealing Record

Plug ID: 1006125325

Layer:

 Plug From:
 0.310000002384186

 Plug To:
 0.910000026226044

Plug Depth UOM: m

Annular Space/Abandonment

Sealing Record

Plug ID: 1006125326

Layer: 3

 Plug From:
 0.910000026226044

 Plug To:
 4.1100001335144

Plug Depth UOM:

Annular Space/Abandonment

Sealing Record

Plug ID: 1006125324

Layer: 1
Plug From: 0

Plug To: 0.310000002384186

Plug Depth UOM: m

Method of Construction & Well

<u>Use</u>

Method Construction ID: 1006125323

Method Construction Code:

Method Construction: Air Percussion

Other Method Construction:

Pipe Information

Pipe ID: 1006125313

Casing No: 0

Comment: Alt Name:

Construction Record - Screen

Screen ID: 1006125320

Layer: 1 **Slot:** 10

 Screen Top Depth:
 1.05999994277954

 Screen End Depth:
 4.1100001335144

Screen Material: 5
Screen Depth UOM: m
Screen Diameter UOM: cm

Map Key Number of Direction/ Elev/Diff Site DB
Records Distance (m) (m)

Screen Diameter: 4.82000017166138

Water Details

Water ID: 1006125318

Layer: Kind Code: Kind:

Water Found Depth:
Water Found Depth UOM:

Hole Diameter

Hole ID: 1006125317

 Diameter:
 11.430000305175781

 Depth From:
 0.0

 Depth To:
 4.110000133514404

Hole Depth UOM: m
Hole Diameter UOM: cm

56 1 of 1 SSW/238.2 86.9 / -2.00 lot 5 con 3 WWIS

Well ID: 1510697 Data Entry Status:

Construction Date: Data Src:

Primary Water Use:DomesticDate Received:2/23/1971Sec. Water Use:0Selected Flag:True

Final Well Status: Water Supply

Abandonment Rec:

Water Type: Contractor: 1504

Water Type: Contractor:
Casing Material: Form Version:
Audit No: Owner:
Tag: Street Name:

Construction Method: County: OTTAWA

 Elevation (m):
 Municipality:
 GLOUCESTER TOWNSHIP

 Elevation Reliability:
 Site Info:

 Depth to Bedrock:
 Lot:
 005

Well Depth: Concession: 03
Overburden/Bedrock: Concession Name: OF
Pump Rate: Easting NAD83:

Static Water Level: Northing NAD83: Flowing (Y/N): Zone:

Flow Rate: UTM Reliability: Clear/Cloudy:

PDF URL (Map): https://d2khazk8e83rdv.cloudfront.net/moe_mapping/downloads/2Water/Wells_pdfs/151\1510697.pdf

Order No: 22011900082

Additional Detail(s) (Map)

 Well Completed Date:
 1970/08/13

 Year Completed:
 1970

 Depth (m):
 32.9184

 Latitude:
 45.443217351999

Longitude: -75.5246346733555
Path: 151\1510697.pdf

Bore Hole Information

Bore Hole ID: 10032720 **Elevation:** 88.418205

DP2BR: 100.00 **Elevrc:**

Spatial Status: Zone: 18

 Code OB:
 r
 East83:
 458970.80

 Code OB Desc:
 Bedrock
 North83:
 5032322.00

DB Map Key Number of Direction/ Elev/Diff Site Records Distance (m) (m)

Org CS:

UTMRC:

UTMRC Desc:

Location Method:

margin of error: 30 m - 100 m

Order No: 22011900082

Open Hole: Cluster Kind:

13-Aug-1970 00:00:00

Date Completed: Remarks:

Elevrc Desc:

Location Source Date:

Improvement Location Source: Improvement Location Method: Source Revision Comment: Supplier Comment:

Overburden and Bedrock

Materials Interval

931015611 Formation ID:

Layer: Color: 3 General Color: **BLUE** Mat1: 05 Most Common Material: CLAY

Mat2: Mat2 Desc: Mat3: Mat3 Desc:

Formation Top Depth: 0.0 Formation End Depth: 100.0 Formation End Depth UOM: ft

Overburden and Bedrock

Materials Interval

931015612 Formation ID: Layer: Color: 2 General Color: **GREY** Mat1: 15

LIMESTONE Most Common Material:

Mat2: Mat2 Desc: Mat3: Mat3 Desc:

Formation Top Depth: 100.0 Formation End Depth: 108.0 Formation End Depth UOM: ft

Method of Construction & Well

<u>Use</u>

Method Construction ID: 961510697 **Method Construction Code:**

Method Construction: Diamond Other Method Construction:

Pipe Information

Pipe ID: 10581290

Casing No: Comment: Alt Name:

Construction Record - Casing

Map Key Number of Direction/ Elev/Diff Site DB Records Distance (m) (m)

Casing ID: 930058011

Layer: 2 Material: 4

Open Hole or Material: OPEN HOLE

Depth From:

Depth To: 108

Casing Diameter:

Casing Diameter UOM: inch Casing Depth UOM: ft

Construction Record - Casing

Casing ID: 930058010

Layer: 1
Material: 2

Open Hole or Material: GALVANIZED

Depth From:

Depth To: 102
Casing Diameter: 2
Casing Diameter UOM: inch
Casing Depth UOM: ft

Results of Well Yield Testing

Pump Test ID: 991510697

Pump Set At:

Static Level:10.0Final Level After Pumping:40.0Recommended Pump Depth:50.0Pumping Rate:10.0

Flowing Rate:

Recommended Pump Rate: 6.0 Levels UOM: ft Rate UOM: GPM

Water State After Test Code: Water State After Test:

Pumping Test Method:1Pumping Duration HR:2Pumping Duration MIN:0Flowing:No

Draw Down & Recovery

 Pump Test Detail ID:
 934097298

 Test Type:
 Draw Down

 Test Duration:
 15

 Test Level:
 40.0

 Test Level UOM:
 ft

Draw Down & Recovery

 Pump Test Detail ID:
 934641192

 Test Type:
 Draw Down

 Test Duration:
 45

 Test Level:
 40.0

 Test Level UOM:
 ft

Draw Down & Recovery

Pump Test Detail ID:934897978Test Type:Draw DownTest Duration:60

Number of Direction/ Elev/Diff Site DΒ Map Key Records Distance (m) (m)

40.0 Test Level: Test Level UOM: ft

Draw Down & Recovery

Pump Test Detail ID: 934380033 Draw Down Test Type: Test Duration: 30 Test Level: 40.0 Test Level UOM: ft

Water Details

Water ID: 933465736

Layer: Kind Code:

FRESH Kind: Water Found Depth: 108.0 Water Found Depth UOM: ft

57 1 of 1 SSW/238.7 86.9 / -2.00 **BORE** ON

Borehole ID: 615174 Inclin FLG: No OGF ID: 215516116 SP Status: Initial Entry Status: Surv Elev: No Type: Borehole

Use:

Completion Date: Static Water Level: 0.3

Primary Water Use: Sec. Water Use:

Total Depth m: -999

Ground Surface Depth Ref:

Depth Elev: Drill Method:

Orig Ground Elev m: 88.4

Elev Reliabil Note:

DEM Ground Elev m: 88.3

Concession: Location D: Survey D: Comments:

Piezometer: No Primary Name:

Municipality:

Lot: Township:

Latitude DD: 45.443041 Longitude DD: -75.524378 UTM Zone: 18

Easting: 458991 Northing: 5032302

Location Accuracy:

Accuracy: Not Applicable

Borehole Geology Stratum

218400693 Geology Stratum ID: Top Depth: 0

Bottom Depth: 15.2

Material Color:

Material 1: Clay Material 2: Material 3:

Material 4: Gsc Material Description:

Stratum Description: CLAY.

Geology Stratum ID: 218400694

Top Depth: 15.2

Bottom Depth:

Black Material Color: Material 1: Gravel Mat Consistency: Material Moisture: Material Texture: Non Geo Mat Type: Geologic Formation: Geologic Group: Geologic Period: Depositional Gen:

Dense

Order No: 22011900082

Material Moisture: Material Texture: Non Geo Mat Type: Geologic Formation:

Mat Consistency:

Map Key Number of Direction/ Elev/Diff Site DB
Records Distance (m) (m)

Material 2:Geologic Group:Material 3:Geologic Period:Material 4:Depositional Gen:

Gsc Material Description:

Stratum Description: GRAVEL. WATER STABLE AT 288.9 FEET.BROWN, DENSE. BEDROCK. WEATHERED. BEDROCK. BLACK,

SOUND.

Source

Source Type: Data Survey Source Appl: Spatial/Tabular

Source Orig:Geological Survey of CanadaSource Iden:1Source Date:1956-1972Scale or Res:VariesConfidence:MHorizontal:NAD27

Observatio: Verticalda: Mean Average Sea Level

Source Name: Urban Geology Automated Information System (UGAIS)
Source Details: File: OTTAWA2.txt RecordID: 076820 NTS_Sheet: 31G05H

Confiden 1: Reliable information but incomplete.

Source List

Source Identifier: 1 Horizontal Datum: NAD27

Source Type:Data SurveyVertical Datum:Mean Average Sea LevelSource Date:1956-1972Projection Name:Universal Transverse MercatorScale or Resolution:Varies

Source Name: Urban Geology Automated Information System (UGAIS)

Source Originators: Geological Survey of Canada

Unplottable Summary

Total: 38 Unplottable sites

| DB | Company Name/Site Name | Address | City | Postal |
|----|--|---|--------------------|--------|
| CA | | Part of Lots 5 and 6, Conc. 3 Page Rd and Hydro Corridor Pt 2, Ref Plan 5R-14021 | Ottawa ON | |
| CA | | Page Rd Allowance bwt Lots 5 and 6, Conc. III | Ottawa ON | |
| CA | THE DOUGLAS MACDONALD DEVELOP.CORP. | INNES RD. | GLOUCESTER CITY ON | |
| CA | THE DOUGLAS MACDONALD DEVELOP.CORP. | INNES RD. | GLOUCESTER CITY ON | |
| CA | KLAUS MORITZ | INNES RD. | GLOUCESTER CITY ON | |
| CA | KLAUS MORITZ | INNES RD. | GLOUCESTER CITY ON | |
| CA | REG. MUN. OF OTTAWA- CARLETON | INNES RD. | GLOUCESTER CITY ON | |
| CA | R.M. OF OTTAWA-CARLETON | INNES ROAD | GLOUCESTER CITY ON | |
| CA | MINTO CONSTRUCTION CHAPEL HILL EAST | THORNECREST STREET | GLOUCESTER CITY ON | |
| CA | GOOD SHEPHERD ROMAN CATHOLIC CHURCH | INNES RD.,PT.LOT 9/CON.3, SWM | GLOUCESTER CITY ON | |
| CA | DOMICILE DEVELOPMENTS INC. IN TRUST | PRIVATE STREET #1/INNES ROAD | GLOUCESTER CITY ON | |
| CA | R.M. OF OTTAWA-CARLETON, | INNES RD. TRANSPORTATION DEPT. | GLOUCESTER CITY ON | |
| CA | LIFE CENTRE - STORMWATER MANAGEMENT FAC. | INNES ROAD/MUD CREEK | GLOUCESTER CITY ON | |
| CA | LIFE CENTRE - LIFE CENTRE CHURCH | INNES ROAD | GLOUCESTER CITY ON | |
| CA | MICHEL LAMARCHE ENTERPRISES INC. | PAGE ROAD X-7-1094-89 | GLOUCESTER CITY ON | |
| CA | City of Ottawa | Mer Bleue Rd (Innes Rd 700m south) | Ottawa ON | |
| CA | City of Ottawa | Trim Road between Blackburn Hamlet Bypass | Ottawa ON | |

and Innes Rd

| CA | City of Ottawa | Mer Bleue Rd (Innes Rd 700m south) | Ottawa ON | |
|------|---|---|--------------------|---------|
| CA | Riotrin Properties (Belcourt) Inc. | Belcourt Blvd., section South of Innes Road (Gloucester) | Ottawa ON | |
| CA | MICHEL LAMARCHE ENTERPRISES INC. PRIVATE | MEADOWGLEN DR./PAGE X3-1323-89 | GLOUCESTER CITY ON | |
| CA | R.M. OF OTTAWA-CARLETON | INNES RD. NORTH SIDE | GLOUCESTER CITY ON | |
| DTNK | DESCHENES CONSTRUCTION (ONTARIO) LTD | DOMTAR R BOYCE QUARRY LOT 25 GLOUCESTER TWP P0G 1K0 ON CA | ON | |
| DTNK | DESCHENES CONSTRUCTION (ONTARIO) LTD | DOMTAR R BOYCE QUARRY LOT 25 GLOUCESTER TWP P0G 1K0 ON CA | ON | |
| DTNK | DESCHENES CONSTRUCTION (ONTARIO) LTD | DOMTAR R BOYCE QUARRY LOT 25 GLOUCESTER TWP P0G 1K0 ON CA | ON | |
| EBR | Regional Group of Companies Inc. | Lots 21 & 22, Concession 4 from the Rideau River, Geographic Township of Gloucester West side of Bank Street, southwest of Blais Road CITY OF OTTAWA | ON | |
| ECA | The Bell Telephone Company of Canada or Bell Canada | Multiple Sites Across Ontario | Ottawa ON | H3B 2M8 |
| FST | DESCHENES CONSTRUCTION (ONTARIO) LTD | DOMTAR R BOYCE QUARRY LOT 25 GLOUCESTER TWP P0G 1K0 ON CA | ON | |
| FST | DESCHENES CONSTRUCTION (ONTARIO) LTD | DOMTAR R BOYCE QUARRY LOT 25 GLOUCESTER TWP POG 1K0 ON CA | ON | |
| GEN | FirstCanada ULC | CYRVILLE RD RIGHT OF WAY 185 METERS SOUTH OF INNES ROAD | OTTAWA ON | |
| GEN | FirstCanada ULC | CYRVILLE RD RIGHT OF WAY 185 METERS SOUTH OF INNES ROAD | OTTAWA ON | |
| GEN | FirstCanada ULC | CYRVILLE RD RIGHT OF WAY 185 METERS SOUTH OF INNES ROAD | OTTAWA ON | |
| GEN | FirstCanada ULC | CYRVILLE RD RIGHT OF WAY 185 METERS SOUTH OF INNES ROAD | OTTAWA ON | K1B 1A9 |
| LIMO | Rideau River Gloucester | Lot 26 Concession 6 Ottawa | ON | |
| SPL | City of Ottawa | Innes Road just east of 10 th Line <unofficial></unofficial> | Ottawa ON | |
| SPL | Unknown <unofficial></unofficial> | Innes Rd Eastbound at Blair | Ottawa ON | |
| SPL | Taggart Construction Limited | | Ottawa ON | |
| SPL | UNKNOWN | GREEN CREEK @ INNES RD. | GLOUCESTER CITY ON | |

Unplottable Report

Site:

Part of Lots 5 and 6, Conc. 3 Page Rd and Hydro Corridor Pt 2, Ref Plan 5R-14021 Ottawa ON

CA

Database:

CA

Certificate #: 7125-4WTRKD

Application Year:01Issue Date:5/18/01

Approval Type: Municipal & Private water

Status: Approved

Application Type: New Certificate of Approval
Client Name: Corporation of the City of Ottawa
Client Address: 110 Laurier Avenue West

Client City: Ottawa
Client Postal Code: K1P 1J1

Project Description: watermains to be constructed on Page Road and Easement within Hydro Corridor

Contaminants: Emission Control:

Site:

Page Rd Allowance bwt Lots 5 and 6, Conc. III Ottawa ON

Database:
CA

rage Nu Allowance DWL Lots 3 and 0, Conc. III Ottawa ON

Certificate #: 4785-4XFRCP
Application Year: 01

Issue Date: 6/8/01

Approval Type: Municipal & Private sewage

Status: Approved

Application Type:New Certificate of ApprovalClient Name:Corporation of the City of OttawaClient Address:110 Laurier Avenue West

Client City: Ottawa
Client Postal Code: K1P 1J1

Project Description: The works consist of installation of about 240 m of twin forcemains (300 mm and 400 mm dia.) that will become

part of the future Forest Valley P.S. forcemains. The works will be done at this time to take advantage of the road construction. The works include connection to the existing M. H. (bulkheads will be provided at stub ends) and installation of the drain chamber. The forcemains is located within Page Road from approximately 40 m south of

Order No: 22011900082

Montpelier PL to approximately 280 m south of Montpelier PL.

Contaminants: Emission Control:

Site: THE DOUGLAS MACDONALD DEVELOP.CORP.
INNES RD. GLOUCESTER CITY ON

Database:
CA

Certificate #: 3-1487-85-006

 Application Year:
 85

 Issue Date:
 12/23/85

Approval Type: Municipal sewage

Status: Approved

Application Type: Client Name: Client Address: Client City:

Client Postal Code: Project Description: Contaminants: Emission Control: Site: THE DOUGLAS MACDONALD DEVELOP.CORP.

INNES RD. GLOUCESTER CITY ON

Certificate #: 7-1125-85-006

Application Year:85Issue Date:12/23/85Approval Type:Municipal waterStatus:Approved

Application Type: Client Name: Client Address: Client City:

Client Postal Code: Project Description: Contaminants: Emission Control:

Site: KLAUS MORITZ

INNES RD. GLOUCESTER CITY ON

Certificate #: 3-0583-85-006

Application Year: 85
Issue Date: 6/7/85

Approval Type: Municipal sewage Status: Approved

Application Type: Client Name: Client Address: Client City:

Client Postal Code: Project Description: Contaminants: Emission Control:

Site: KLAUS MORITZ

INNES RD. GLOUCESTER CITY ON

Certificate #: 7-0394-85-006

Application Year:85Issue Date:5/30/85Approval Type:Municipal waterStatus:Approved

Application Type: Client Name: Client Address: Client City: Client Postal Code: Project Description.

Project Description: Contaminants: Emission Control:

Site: REG. MUN. OF OTTAWA-CARLETON INNES RD. GLOUCESTER CITY ON

Certificate #: 7-0153-85-006

Application Year:85Issue Date:3/21/85Approval Type:Municipal waterStatus:Approved

Application Type: Client Name: Client Address: Client City:

154

Client Postal Code:

Database: CA

CA

Database:

Database:

Database:

Project Description: Contaminants: **Emission Control:**

R.M. OF OTTAWA-CARLETON Site:

INNES ROAD GLOUCESTER CITY ON

3-0734-88-Certificate #: Application Year: 88

5/13/1988 Municipal sewage Approval Type:

Status: Approved

Application Type: Client Name: Client Address: Client City: Client Postal Code: Project Description:

Contaminants: **Emission Control:**

Issue Date:

Site: MINTO CONSTRUCTION CHAPEL HILL EAST THORNECREST STREET GLOUCESTER CITY ON

3-1642-86-Certificate #: Application Year: 10/22/1986 Issue Date: Municipal sewage Approval Type:

Status: Approved Application Type:

Client Name: Client Address: Client City: Client Postal Code: Project Description: Contaminants: **Emission Control:**

Site: GOOD SHEPHERD ROMAN CATHOLIC CHURCH

INNES RD., PT.LOT 9/CON.3, SWM GLOUCESTER CITY ON

3-0932-97-Certificate #: Application Year: 97 9/5/1997 Issue Date: Approval Type: Municipal sewage

Status: Approved

Application Type: Client Name: Client Address: Client City: Client Postal Code: Project Description: Contaminants:

Emission Control:

Site: DOMICILE DEVELOPMENTS INC. IN TRUST

PRIVATE STREET #1/INNES ROAD GLOUCESTER CITY ON

7-0032-90-Certificate #: Application Year: 90 2/1/1990 Issue Date: Approval Type: Municipal water Database:

Database: CA

Database: CA

Database: CA

Status: Approved

Application Type: Client Name: Client Address: Client City: Client Postal Code: Project Description: Contaminants:

Emission Control:

Site: R.M. OF OTTAWA-CARLETON,

INNES RD. TRANSPORTATION DEPT. GLOUCESTER CITY ON

Database:

Certificate #: 7-0814-88-Application Year: 88

Issue Date: 6/28/1988
Approval Type: Municipal water
Status: Approved

Application Type: Client Name: Client Address: Client City: Client Postal Code: Project Description: Contaminants:

Emission Control:

<u>Site:</u> LIFE CENTRE - STORMWATER MANAGEMENT FAC. INNES ROAD/MUD CREEK GLOUCESTER CITY ON

WINES ROAD/MOD CREEK GEOOCESTER CITT OF

Certificate #:3-0803-91-Application Year:91Issue Date:9/25/1991Approval Type:Municipal sewageStatus:Approved

Status: Application Type: Client Name: Client Address: Client City: Client Postal Code:

Project Description: Contaminants: Emission Control:

<u>Site:</u> LIFE CENTRE - LIFE CENTRE CHURCH INNES ROAD GLOUCESTER CITY ON

 Certificate #:
 3-0926-91

 Application Year:
 91

 Issue Date:
 7/3/1991

Approval Type: Municipal sewage Status: Approved

Application Type: Client Name: Client Address: Client City: Client Postal Code: Project Description: Contaminants:

Emission Control:

Site: MICHEL LAMARCHE ENTERPRISES INC.

Database:

Order No: 22011900082

Database:

Database:

PAGE ROAD X-7-1094-89 GLOUCESTER CITY ON

3-1323-89-Certificate #: Application Year: 89 7/17/1989 Issue Date: Approval Type: Municipal sewage Status: Approved

Application Type: Client Name: Client Address: Client City: Client Postal Code: **Project Description:** Contaminants: **Emission Control:**

City of Ottawa Site:

Mer Bleue Rd (Innes Rd 700m south) Ottawa ON

Certificate #: 2501-6V7Q25 Application Year: 2006

Issue Date: Approval Type: Municipal and Private Sewage Works

11/10/2006

Status: Approved

Application Type: Client Name: Client Address: Client City: Client Postal Code: Project Description:

Contaminants: **Emission Control:**

Site: City of Ottawa

Trim Road between Blackburn Hamlet Bypass and Innes Rd Ottawa ON

Certificate #: 3089-87UGQH

Application Year: 2010 8/10/2010 Issue Date:

Approval Type: Municipal and Private Sewage Works

Approved Status:

Application Type: Client Name: Client Address: Client City: Client Postal Code: Project Description: Contaminants:

Emission Control:

City of Ottawa Site:

Mer Bleue Rd (Innes Rd 700m south) Ottawa ON

8790-6VKTPK Certificate #: 2007 Application Year: Issue Date: 4/26/2007

Approval Type: Municipal and Private Sewage Works

Status: Approved

Application Type: Client Name: Client Address: Client City: Client Postal Code:

Project Description:

Database:

Database:

Database:

Order No: 22011900082 erisinfo.com | Environmental Risk Information Services

Contaminants: Emission Control:

Site: Riotrin Properties (Belcourt) Inc.

Belcourt Blvd., section South of Innes Road (Gloucester) Ottawa ON

Database:

 Certificate #:
 9743-7W4LGJ

 Application Year:
 2009

 Issue Date:
 9/23/2009

Approval Type: Municipal and Private Sewage Works

Status: Approved

Application Type: Client Name: Client Address: Client City: Client Postal Code: Project Description:

Contaminants: Emission Control:

Site: MICHEL LAMARCHE ENTERPRISES INC. PRIVATE

MEADOWGLEN DR./PAGE X3-1323-89 GLOUCESTER CITY ON

Database: CA

Database:

CA

Certificate #: 3-1305-89Application Year: 89
Issue Date: 7/17/1989
Approval Type: Municipal sewage
Status: Approved

Application Type: Client Name: Client Address: Client City:

Client Postal Code: Project Description: Contaminants: Emission Control:

Site: R.M. OF OTTAWA-CARLETON

INNES RD. NORTH SIDE GLOUCESTER CITY ON

Certificate #: 3-2060-88Application Year: 88
Issue Date: 10/30/1988
Approval Type: Municipal sewage
Status: Approved

Application Type: Client Name: Client Address: Client City: Client Postal Code: Project Description: Contaminants:

Emission Control:

Site: DESCHENES CONSTRUCTION (ONTARIO) LTD

DOMTAR R BOYCE QUARRY LOT 25 GLOUCESTER TWP POG 1KO ON CA ON

Database: DTNK

Site: DESCHENES CONSTRUCTION (ONTARIO) LTD

DOMTAR R BOYCE QUARRY LOT 25 GLOUCESTER TWP POG 1K0 ON CA ON

Database: DTNK

Site: DESCHENES CONSTRUCTION (ONTARIO) LTD

DOMTAR R BOYCE QUARRY LOT 25 GLOUCESTER TWP POG 1K0 ON CA ON

Database: DTNK

Database: EBR

Site: Regional Group of Companies Inc.

Lots 21 & 22, Concession 4 from the Rideau River, Geographic Township of Gloucester West side of Bank Street,

southwest of Blais Road CITY OF OTTAWA ON

EBR Registry No:012-3197Decision Posted:Ministry Ref No:MNRF INST 60/14Exception Posted:

Notice Type:Instrument DecisionSection:Notice Stage:Act 1:Notice Date:March 20, 2017Act 2:

Proposal Date: December 10, 2014 Site Location Map:

Year: 2014

Instrument Type: (ESA s.17(2) (c)) - Permit for activities with conditions to achieve overall benefit to the species

Off Instrument Name:

Posted By:
Company Name: Regional Group of Companies Inc.

Site Address: Location Other: Proponent Name:

Proponent Address: 1737 Woodward Drive, 2nd Floor, Ottawa Ontario, Canada K2C 0P9

Comment Period:

URL:

Site Location Details:

Lots 21 & 22, Concession 4 from the Rideau River, Geographic Township of Gloucester West side of Bank Street, southwest of Blais Road CITY OF OTTAWA

Site: The Bell Telephone Company of Canada or Bell Canada

Multiple Sites Across Ontario Ottawa ON H3B 2M8

MOE District:

Piping Steel:

Approval No: 1529-B8QPS5 Approval Date: 2019-12-11 City: Status: Approved Longitude: **ECA** Latitude: Record Type: Link Source: **IDS** Geometry X: SWP Area Name: Geometry Y:

Approval Type:ECA-AIRProject Type:AIR

Business Name: The Bell Telephone Company of Canada or Bell Canada

Address: Multiple Sites Across Ontario

Full Address:

Full PDF Link: https://www.accessenvironment.ene.gov.on.ca/instruments/9060-AW6T5N-14.pdf

PDF Site Location:

Site: DESCHENES CONSTRUCTION (ONTARIO) LTD

DOMTAR R BOYCE QUARRY LOT 25 GLOUCESTER TWP POG 1KO ON CA ON

Database: FST

Order No: 22011900082

Database: ECA

 Instance No:
 10763253
 Manufacturer:

 Status:
 Serial No:

 Cont Name:
 Ulc Standard:

 Instance Type:
 Quantity:

 Item:
 FS LIQUID FUEL TANK
 Unit of Measure:

Item Description:FS Liquid Fuel TankFuel Type:GasolineTank Type:Liquid Fuel Single Wall USTFuel Type2:NULLInstall Date:10/2/1989Fuel Type3:NULL

Install Year: 10/2/1969

Years in Service:Piping Galvanized:Model:NULLTanks Single Wall St:Description:Piping Underground:

Capacity: 9092 Num Underground: Panam Related: Tank Material: Steel **Corrosion Protect:** Panam Venue:

Overfill Protect: Facility Type:

FS Liquid Fuel Tank

Parent Facility Type: Facility Location:

Device Installed Location: DOMTAR R BOYCE QUARRY LOT 25 GLOUCESTER TWP P0G 1K0 ON CA

Fuel Storage Tank Details

Owner Account Name: DESCHENES CONSTRUCTION (ONTARIO) LTD

Liquid Fuel Tank Details

Overfill Protection:

Owner Account Name: DESCHENES CONSTRUCTION (ONTARIO) LTD

Item: FS LIQUID FUEL TANK

DESCHENES CONSTRUCTION (ONTARIO) LTD Site: DOMTAR R BOYCE QUARRY LOT 25 GLOUCESTER TWP POG 1K0 ON CA Database:

FST

10763238 Instance No: Manufacturer:

Status: Serial No: Cont Name: Ulc Standard: Instance Type: Quantity:

FS LIQUID FUEL TANK Unit of Measure: Item: Item Description: FS Liquid Fuel Tank Fuel Type:

Diesel Tank Type: Liquid Fuel Single Wall UST Fuel Type2: NULL Fuel Type3: Install Date: 5/25/1992 **NULL**

Install Year: 1979 Piping Steel: Years in Service: Piping Galvanized:

Model: NULL Tanks Single Wall St: Description: Piping Underground: 22730 Num Underground: Capacity: Tank Material: Steel Panam Related: Panam Venue:

Corrosion Protect: Overfill Protect:

Facility Type: FS Liquid Fuel Tank

Parent Facility Type:

Facility Location:

Device Installed Location: DOMTAR R BOYCE QUARRY LOT 25 GLOUCESTER TWP P0G 1K0 ON CA

Fuel Storage Tank Details

Owner Account Name: DESCHENES CONSTRUCTION (ONTARIO) LTD

Liquid Fuel Tank Details

Overfill Protection:

160

Owner Account Name: DESCHENES CONSTRUCTION (ONTARIO) LTD

Item: FS LIQUID FUEL TANK

FirstCanada ULC Database: Site: CYRVILLE RD RIGHT OF WAY 185 METERS SOUTH OF INNES ROAD OTTAWA ON **GEN**

ON3227797 Generator No: Status:

485410 SIC Code: Co Admin-

SIC Description: School and Employee Bus Transportation Choice of Contact: Phone No Admin: Approval Years: 2011 PO Box No: Contam. Facility:

Country: MHSW Facility:

> Order No: 22011900082 erisinfo.com | Environmental Risk Information Services

Detail(s)

Waste Class: 221

Waste Class Desc: LIGHT FUELS

Site: FirstCanada ULC CYRVILLE RD RIGHT OF WAY 185 METERS SOUTH OF INNES ROAD OTTAWA ON Database: **GEN**

Generator No: SIC Code: SIC Description: ON3227797 485410

Co Admin: School and Employee Bus Transportation

2010

Approval Years: PO Box No:

Choice of Contact: Phone No Admin: Contam. Facility:

Status:

MHSW Facility:

Detail(s)

Country:

Waste Class:

221

Waste Class Desc:

LIGHT FUELS

FirstCanada ULC Site:

CYRVILLE RD RIGHT OF WAY 185 METERS SOUTH OF INNES ROAD OTTAWA ON

Database: GEN

Generator No: SIC Code: SIC Description: ON3227797 485410

School and Employee Bus Transportation

Approval Years:

Choice of Contact: Phone No Admin: Contam. Facility:

Status:

Co Admin:

PO Box No: Country:

MHSW Facility:

Detail(s)

Waste Class:

221

Waste Class Desc:

LIGHT FUELS

Site: FirstCanada ULC

CYRVILLE RD RIGHT OF WAY 185 METERS SOUTH OF INNES ROAD OTTAWA ON K1B 1A9

Database: **GEN**

Database:

Order No: 22011900082

Generator No: SIC Code: SIC Description: ON3227797 485410

School and Employee Bus Transportation

Approval Years: 2012

PO Box No: Country:

Co Admin: Choice of Contact:

Phone No Admin: Contam. Facility: MHSW Facility:

Status:

Detail(s)

Waste Class:

221

Waste Class Desc:

ECA/Instrument No:

Lndfl Gas Mgmt (P):

Lndfl Gas Mgmt (F):

Lndfl Gas Mgmt (E):

Lndfl Gas Mgmt Sys:

Oper Status 2016:

C of A Issue Date:

C of A Issued to:

LIGHT FUELS

Site: Rideau River Gloucester

Lot 26 Concession 6 Ottawa ON

X9013

Historic

Natural Attenuation:

Liners:

Cover Material: Leachate Off-Site: Leachate On Site: Req Coll Lndfll Gas: Lndfll Gas Coll: Total Waste Rec: TWR Methodology: TWR Unit:

Landfill Gas Mntr: Leachate Coll Sys: ERC Est Vol (m3):

Tot Aprv Cap Unit:

ERC Volume Unit: ERC Dt Last Det: Landfill Type:

Source File Type:

Fill Rate: Fill Rate Unit: Tot Fill Area (ha): Tot Site Area (ha):

Footprint:

Tot Apprv Cap (m3): Contam Atten Zone: Grndwtr Mntr: Surf Wtr Mntr: Air Emis Monitor: Approved Waste Type:

Client Site Name: ERC Methodology:

Site Name:

Site Location Details:

Service Area: Page URL:

Site:

Historic and Closed Landfills

Last Report Year: MOE Region: **MOE District:** Site County: Lot: Concession:

Financial Assurance:

Latitude: Longitude: Easting: Northing: UTM Zone: Data Source:

City of Ottawa

Innes Road just east of 10 th Line <UNOFFICIAL> Ottawa ON

Ottawa

Rideau River Gloucester

Lot 26 Concession 6

Equipment Failure - Malfunction of system

Innes Road just east of 10 th Line <UNOFFICIAL>

City bus, 10 L antifreeze to ground, cleaning

Ref No: 3320-6C9JY7 Site No:

Incident Dt: 5/10/2005

Year:

Incident Cause: Incident Event:

Valve / Fitting Leak Or Failure

Land

5/10/2005

components

Contaminant Code:

Contaminant Name: **ANTI-FREEZE**

Contaminant Limit 1: Contam Limit Freg 1:

Contaminant UN No 1:

Not Anticipated Environment Impact: Nature of Impact:

Receiving Medium: Receiving Env:

MOE Response: Dt MOE Arvl on Scn:

MOE Reported Dt:

Dt Document Closed: Incident Reason:

Site Name: Site County/District:

Site Geo Ref Meth:

Incident Summary: Contaminant Qty:

Site: Unknown<UNOFFICIAL>

Ref No: 2061-8MDRQW

Innes Rd Eastbound at Blair Ottawa ON

Site No: Incident Dt: 10/6/2011 Year:

Incident Cause: Incident Event:

Contaminant Code: 13 Contaminant Name:

DIESEL FUEL Contaminant Limit 1:

Contam Limit Freq 1:

Database: SPL

Discharger Report: 0 Chemical

Material Group: Health/Env Conseq:

Client Type:

Sector Type: Other Motor Vehicle

Ottawa

Ottawa

Spill to Land

Agency Involved: Nearest Watercourse:

Site Address: Site District Office:

Site Postal Code:

Site Region: Site Municipality:

Site Lot: Site Conc: Northing: Easting:

Site Geo Ref Accu: Site Map Datum:

SAC Action Class:

Source Type:

Database:

Order No: 22011900082

Material Group: Health/Env Conseq:

Client Type: Sector Type: Agency Involved: Nearest Watercourse:

Discharger Report:

Site Address: Site District Office:

Innes Rd Eastbound at Blair

Site Postal Code:

erisinfo.com | Environmental Risk Information Services

162

Contaminant UN No 1: Site Region:

Not Anticipated **Environment Impact:** Site Municipality: Ottawa

Nature of Impact: Site Lot: Receiving Medium: Site Conc: Receiving Env: Northing:

MOE Response: No Field Response Easting: Dt MOE Arvl on Scn: Site Geo Ref Accu:

MOE Reported Dt: 10/6/2011 Site Map Datum: Dt Document Closed: 11/22/2011 SAC Action Class:

Incident Reason:

Source Type:

Site Name:

MVA Site: Ottawa Roads<UNOFFICIAL>

7584-BB3KRQ

Site County/District: Site Geo Ref Meth: Incident Summary:

MVA: diesel on road.

Contaminant Qty:

Ref No:

Taggart Construction Limited Site:

Ottawa ON

Discharger Report: Material Group:

Site No: NA Incident Dt: 4/4/2019 Year:

Health/Env Conseq: Client Type: Corporation

Land Spills

Database: SPL

Order No: 22011900082

Incident Cause: Incident Event: Contaminant Code: Contaminant Name: Sector Type: Agency Involved: Nearest Watercourse:

Site Address: Site District Office: Contaminant Limit 1:

Ottawa Site Postal Code:

Contam Limit Freq 1: Contaminant UN No 1: **Environment Impact:** Nature of Impact:

Site Region: Eastern Site Municipality: Ottawa

Site Lot: Receiving Medium: Site Conc: Receiving Env: MOE Response: Easting: Dt MOE Arvl on Scn:

Northing: Site Geo Ref Accu:

MOE Reported Dt: **Dt Document Closed:**

Site Map Datum: SAC Action Class: Source Type:

Incident Reason: Site Name:

1896 John Quinn rd, Metcalfe<UNOFFICIAL>

Site County/District: Site Geo Ref Meth: Incident Summary:

Mobile Crusher Relocation - 2019

Contaminant Qty:

Site: **UNKNOWN** Database: GREEN CREEK @ INNES RD. GLOUCESTER CITY ON

Ref No: 133852

Discharger Report: Site No: Material Group:

Incident Dt: 11/4/1996

Health/Env Conseq: Client Type:

Year: Incident Cause: **UNKNOWN** Incident Event: Contaminant Code: Contaminant Name:

4/9/2019

Agency Involved: Nearest Watercourse: Site Address: Site District Office: Site Postal Code: Site Region:

Sector Type:

Contaminant UN No 1: Environment Impact: **POSSIBLE** Nature of Impact: Water course or lake

Site Municipality: 20105 Site Lot:

Receiving Medium: WATER Receiving Env:

Site Conc: Northing: Easting:

MOE Response: Dt MOE Arvl on Scn: MOE Reported Dt:

Contaminant Limit 1:

Contam Limit Freq 1:

Site Geo Ref Accu:

11/4/1996

Site Map Datum:

 Dt Document Closed:
 SAC Action Class:

 Incident Reason:
 UNKNOWN
 Source Type:

Site Name: Site County/District: Site Geo Ref Meth:

Incident Summary: UNKNOWN SOURCE OF UNK QUANTITY OF UNK OIL IN CREEK

Contaminant Qty:

Site: Purolator Courier Database: Eastbound Lanes just east of Innes Rd Ottawa ON SPL

Ref No: 3071-98NH3R Discharger Report:

Site No: Material Group:
Incident Dt: 14-JUN-13 Health/Env Conseq:

Incident Dt: 14-JUN-13 Health/Env Conseq Year: Client Type:

Incident Cause: Collision/Accident Sector Type: Truck - Transport/Hauling

Incident Event: Agency Involved:
Contaminant Code: 13 Nearest Watercourse:

Contaminant Name: DIESEL FUEL Site Address: Eastbound Lanes just east of Innes Rd

Contaminant Limit 1: Site District Office:
Contam Limit Freq 1: Site Postal Code:
Contaminant UN No 1: Site Region:

Environment Impact: Not Anticipated Site Municipality: Ottawa

Nature of Impact:Soil ContaminationSite Lot:Receiving Medium:Site Conc:

Receiving Medium:

Receiving Env:

MOE Response:

No Field Response

Easting:

Dt MOE Arvl on Scn:

MOE Reported Dt:

14-JUN-13

Site Map Datum:

Dt Document Closed: SAC Action Class: Highway Spills (usually highway accidents)

Order No: 22011900082

Incident Reason: Operator/Human Error Source Type:

Site Name: County Road 174<UNOFFICIAL>

Site County/District: Site Geo Ref Meth:

Incident Summary: Purolator TT Roll-over on Queensway - 12 L's of dsl to ditch

Contaminant Qty: 12 L

Appendix: Database Descriptions

Environmental Risk Information Services (ERIS) can search the following databases. The extent of historical information varies with each database and current information is determined by what is publicly available to ERIS at the time of update. **Note:** Databases denoted with " * " indicates that the database will no longer be updated. See the individual database description for more information.

Abandoned Aggregate Inventory:

Provincial

AAGR

The MAAP Program maintains a database of abandoned pits and quarries. Please note that the database is only referenced by lot and concession and city/town location. The database provides information regarding the location, type, size, land use, status and general comments.*

Government Publication Date: Sept 2002*

Aggregate Inventory:

Provincial AGR

The Ontario Ministry of Natural Resources maintains a database of all active pits and quarries. The database provides information regarding the registered owner/operator, location name, operation type, approval type, and maximum annual tonnage.

Government Publication Date: Up to Nov 2021

Abandoned Mine Information System:

Provincial

AMIS

The Abandoned Mines Information System contains data on known abandoned and inactive mines located on both Crown and privately held lands. The information was provided by the Ministry of Northern Development and Mines (MNDM), with the following disclaimer: "the database provided has been compiled from various sources, and the Ministry of Northern Development and Mines makes no representation and takes no responsibility that such information is accurate, current or complete". Reported information includes official mine name, status, background information, mine start/end date, primary commodity, mine features, hazards and remediation.

Government Publication Date: 1800-Oct 2018

Anderson's Waste Disposal Sites:

Private

ANDR

The information provided in this database was collected by examining various historical documents which aimed to characterize the likely position of former waste disposal sites from 1860 to present. The research initiative behind the creation of this database was to identify those sites that are missing from the Ontario MOE Waste Disposal Site Inventory, as well as to provide revisions and corrections to the positions and descriptions of sites currently listed in the MOE inventory. In addition to historic waste disposal facilities, the database also identifies certain auto wreckers and scrap yards that have been extrapolated from documentary sources. Please note that the data is not warranted to be complete, exhaustive or authoritative. The information was collected for research purposes only.

Government Publication Date: 1860s-Present

Aboveground Storage Tanks:

Provincial

AST

Historical listing of aboveground storage tanks made available by the Department of Natural Resources and Forestry. Includes tanks used to hold water or petroleum. This dataset has been retired as of September 25, 2014 and will no longer be updated.

Government Publication Date: May 31, 2014

Automobile Wrecking & Supplies:

Private

AUWR

Order No: 22011900082

This database provides an inventory of known locations that are involved in the scrap metal, automobile wrecking/recycling, and automobile parts & supplies industry. Information is provided on the company name, location and business type.

Government Publication Date: 1999-Sep 30, 2021

Borehole: Provincial BORE

A borehole is the generalized term for any narrow shaft drilled in the ground, either vertically or horizontally. The information here includes geotechnical investigations or environmental site assessments, mineral exploration, or as a pilot hole for installing piers or underground utilities. Information is from many sources such as the Ministry of Transportation (MTO) boreholes from engineering reports and projects from the 1950 to 1990's in Southern Ontario. Boreholes from the Ontario Geological Survey (OGS) including The Urban Geology Analysis Information System (UGAIS) and the York Peel Durham Toronto (YPDT) database of the Conservation Authority Moraine Coalition. This database will include fields such as location, stratigraphy, depth, elevation, year drilled, etc. For all water well data or oil and gas well data for Ontario please refer to WWIS and OOGW.

Government Publication Date: 1875-Jul 2018

CA Provincial CA

This database contains the following types of approvals: Air & Noise, Industrial Sewage, Municipal & Private Sewage, Waste Management Systems and Renewable Energy Approvals. The MOE in Ontario states that any facility that releases emissions to the atmosphere, discharges contaminants to ground or surface water, provides potable water supplies, or stores, transports or disposes of waste, must have a Certificate of Approval before it can operate lawfully. Fields include approval number, business name, address, approval date, approval type and status. This database will no longer be updated, as CofA's have been replaced by either Environmental Activity and Sector Registry (EASR) or Environmental Compliance Approval (ECA). Please refer to those individual databases for any information after Oct.31, 2011.

Government Publication Date: 1985-Oct 30, 2011*

Dry Cleaning Facilities: Federal CDRY

List of dry cleaning facilities made available by Environment and Climate Change Canada. Environment and Climate Change Canada's Tetrachloroethylene (Use in Dry Cleaning and Reporting Requirements) Regulations (SOR/2003-79) are intended to reduce releases of tetrachloroethylene to the environment from dry cleaning facilities.

Government Publication Date: Jan 2004-Dec 2019

Commercial Fuel Oil Tanks:

Provincial CFOT

Locations of commercial underground fuel oil tanks. This is not a comprehensive or complete inventory of commercial fuel tanks in the province; this listing is a copy of records of registered commercial underground fuel oil tanks obtained under Access to Public Information.

Note that the following types of tanks do not require registration: waste oil tanks in apartments, office buildings, residences, etc.; aboveground gas or diesel tanks. Records are not verified for accuracy or completeness.

Government Publication Date: May 31, 2021

Chemical Manufacturers and Distributors:

Private CHEM

This database includes information from both a one time study conducted in 1992 and private source and is a listing of facilities that manufacture or distribute chemicals. The production of these chemical substances may involve one or more chemical reactions and/or chemical separation processes (i.e. fractionation, solvent extraction, crystallization, etc.).

Government Publication Date: 1999-Jan 31, 2020

<u>Chemical Register:</u> Private CHM

This database includes a listing of locations of facilities within the Province or Territory that either manufacture and/or distributes chemicals.

Government Publication Date: 1999-Sep 30, 2021

Compressed Natural Gas Stations:

Private CNC

Canada has a network of public access compressed natural gas (CNG) refuelling stations. These stations dispense natural gas in compressed form at 3,000 pounds per square inch (psi), the pressure which is allowed within the current Canadian codes and standards. The majority of natural gas refuelling is located at existing retail gasoline that have a separate refuelling island for natural gas. This list of stations is made available by the Canadian Natural Gas Vehicle Alliance.

Government Publication Date: Dec 2012 -Nov 2021

Inventory of Coal Gasification Plants and Coal Tar Sites:

Provincial COAL

Order No: 22011900082

This inventory includes both the "Inventory of Coal Gasification Plant Waste Sites in Ontario-April 1987" and the Inventory of Industrial Sites Producing or Using Coal Tar and Related Tars in Ontario-November 1988) collected by the MOE. It identifies industrial sites that produced and continue to produce or use coal tar and other related tars. Detailed information is available and includes: facility type, size, land use, information on adjoining properties, soil condition, site operators/occupants, site description, potential environmental impacts and historic maps available. This was a one-time inventory.*

Government Publication Date: Apr 1987 and Nov 1988*

Compliance and Convictions:

Provincial CONV

This database summarizes the fines and convictions handed down by the Ontario courts beginning in 1989. Companies and individuals named here have been found guilty of environmental offenses in Ontario courts of law.

Government Publication Date: 1989-Jul 2021

Certificates of Property Use: Provincial CPU

This is a subset taken from Ontario's Environmental Registry (EBR) database. It will include all CPU's on the registry such as (EPA s. 168.6) - Certificate of Property Use.

Government Publication Date: 1994 - Dec 31, 2021

Drill Hole Database:

Provincial DRL

The Ontario Drill Hole Database contains information on more than 113,000 percussion, overburden, sonic and diamond drill holes from assessment files on record with the department of Mines and Minerals. Please note that limited data is available for southern Ontario, as it was the last area to be completed. The database was created when surveys submitted to the Ministry were converted in the Assessment File Research Image Database (AFRI) project. However, the degree of accuracy (coordinates) as to the exact location of drill holes is dependent upon the source document submitted to the MNDM. Levels of accuracy used to locate holes are: centering on the mining claim; a sketch of the mining claim; a 1:50,000 map; a detailed company map; or from submitted a "Report of Work".

Government Publication Date: 1886 - Sep 2020

Delisted Fuel Tanks:

Provincial DTNK

List of fuel storage tank sites that were once found in - and have since been removed from - the list of fuel storage tanks made available by the regulatory agency under Access to Public Information.

Government Publication Date: May 31, 2021

Environmental Activity and Sector Registry:

Provincial EASR

On October 31, 2011, a smarter, faster environmental approvals system came into effect in Ontario. The EASR allows businesses to register certain activities with the ministry, rather than apply for an approval. The registry is available for common systems and processes, to which preset rules of operation can be applied. The EASR is currently available for: heating systems, standby power systems and automotive refinishing. Businesses whose activities aren't subject to the EASR may apply for an ECA (Environmental Compliance Approval), Please see our ECA database.

Government Publication Date: Oct 2011- Nov 30, 2021

Environmental Registry:

Provincial EBR

The Environmental Registry lists proposals, decisions and exceptions regarding policies, Acts, instruments, or regulations that could significantly affect the environment. Through the Registry, thirteen provincial ministries notify the public of upcoming proposals and invite their comments. For example, if a local business is requesting a permit, license, or certificate of approval to release substances into the air or water; these are notified on the registry. Data includes: Approval for discharge into the natural environment other than water (i.e. Air) - EPA s. 9, Approval for sewage works - OWRA s. 53(1), and EPA s. 27 - Approval for a waste disposal site. For information regarding Permit to Take Water (PTTW), Certificate of Property Use (CPU) and (ORD) Orders please refer to those individual databases.

Government Publication Date: 1994 - Dec 31, 2021

Environmental Compliance Approval:

Provincial

FCA

On October 31, 2011, a smarter, faster environmental approvals system came into effect in Ontario. In the past, a business had to apply for multiple approvals (known as certificates of approval) for individual processes and pieces of equipment. Today, a business either registers itself, or applies for a single approval, depending on the types of activities it conducts. Businesses whose activities aren't subject to the EASR may apply for an ECA. A single ECA addresses all of a business's emissions, discharges and wastes. Separate approvals for air, noise and waste are no longer required. This database will also include Renewable Energy Approvals. For certificates of approval prior to Nov 1st, 2011, please refer to the CA database. For all Waste Disposal Sites please refer to the WDS database.

Government Publication Date: Oct 2011- Nov 30, 2021

Environmental Effects Monitoring:

Federal

EEM

The Environmental Effects Monitoring program assesses the effects of effluent from industrial or other sources on fish, fish habitat and human usage of fisheries resources. Since 1992, pulp and paper mills have been required to conduct EEM studies under the Pulp and Paper Effluent Regulations. This database provides information on the mill name, geographical location and sub-lethal toxicity data.

Government Publication Date: 1992-2007*

ERIS Historical Searches:

Private EHS

ERIS has compiled a database of all environmental risk reports completed since March 1999. Available fields for this database include: site location, date of report, type of report, and search radius. As per all other databases, the ERIS database can be referenced on both the map and "Statistical Profile" page.

Government Publication Date: 1999-Nov 30, 2021

Environmental Issues Inventory System:

Federal

EIIS

Order No: 22011900082

The Environmental Issues Inventory System was developed through the implementation of the Environmental Issues and Remediation Plan. This plan was established to determine the location and severity of contaminated sites on inhabited First Nation reserves, and where necessary, to remediate those that posed a risk to health and safety; and to prevent future environmental problems. The EIIS provides information on the reserve under investigation, inventory number, name of site, environmental issue, site action (Remediation, Site Assessment), and date investigation completed.

Government Publication Date: 1992-2001*

Emergency Management Historical Event:

List of locations of historical occurrences of emergency events, including those assigned to the Ministry of Natural Resources by Order-In-Council (OIC) under the Emergency Management and Civil Protection Act, as well as events where MNR provided requested emergency response assistance. Many of these events will have involved community evacuations, significant structural loss, and/or involvement of MNR emergency response staff. These events fall into one of ten (10) type categories: Dam Failure; Drought / Low Water; Erosion; Flood; Forest Fire; Soil and Bedrock Instability; Petroleum Resource Center Event, EMO Requested Assistance, Continuity of Operations Event, Other Requested Assistance. EMHE record details are reproduced by ERIS under License with the Ontario Ministry of Natural Resources © Queen's Printer for Ontario, 2017.

Government Publication Date: Dec 31, 2016

Environmental Penalty Annual Report:

Provincial

Provincial

EPAR

This database contains data from Ontario's annual environmental penalty report published by the Ministry of the Environment and Climate Change. These reports provide information on environmental penalties for land or water violations issued to companies in one of the nine industrial sectors covered by the Municipal Industrial Strategy for Abatement (MISA) regulations.

Government Publication Date: Jan 1, 2011 - Dec 31, 2020

List of Expired Fuels Safety Facilities:

Provincial

EXP

List of facilities and tanks for which there was once a fuel registration. This is not a comprehensive or complete inventory of expired tanks/tank facilities in the province; this listing is a copy of previously registered tanks and facilities obtained under Access to Public Information. Includes private fuel outlets, bulk plants, fuel oil tanks, gasoline stations, marinas, propane filling stations, liquid fuel tanks, piping systems, etc; includes tanks which have been removed from the ground.

Notes: registration was not required for private fuel underground/aboveground storage tanks prior to January 1990, nor for furnace oil tanks prior to May 1, 2002; registration is not required for waste oil tanks in apartments, office buildings, residences, etc., or aboveground gas or diesel tanks. Records are not verified for accuracy or completeness.

Government Publication Date: May 31, 2020

Federal Convictions: Federal FCON

Environment Canada maintains a database referred to as the "Environmental Registry" that details prosecutions under the Canadian Environmental Protection Act (CEPA) and the Fisheries Act (FA). Information is provided on the company name, location, charge date, offence and penalty.

Government Publication Date: 1988-Jun 2007*

Contaminated Sites on Federal Land:

Federal

-CS

The Federal Contaminated Sites Inventory includes information on known federal contaminated sites under the custodianship of departments, agencies and consolidated Crown corporations as well as those that are being or have been investigated to determine whether they have contamination arising from past use that could pose a risk to human health or the environment. The inventory also includes non-federal contaminated sites for which the Government of Canada has accepted some or all financial responsibility. It does not include sites where contamination has been caused by, and which are under the control of, enterprise Crown corporations, private individuals, firms or other levels of government. Includes fire training sites and sites at which Per- and Polyfluoroalkyl Substances (PFAS) are a concern.

Government Publication Date: Jun 2000-Nov 2021

Fisheries & Oceans Fuel Tanks:

Federal

FOFT

Fisheries & Oceans Canada maintains an inventory of aboveground & underground fuel storage tanks located on Fisheries & Oceans property or controlled by DFO. Our inventory provides information on the site name, location, tank owner, tank operator, facility type, storage tank location, tank contents & capacity, and date of tank installation.

Government Publication Date: 1964-Sep 2019

Federal Identification Registry for Storage Tank Systems (FIRSTS):

Federal

FRST

Order No: 22011900082

A list of federally regulated Storage tanks from the Federal Identification Registry for Storage Tank Systems (FIRSTS). FIRSTS is Environment and Climate Change Canada's database of storage tank systems subject to the Storage Tank for Petroleum Products and Allied Petroleum Products Regulations. The main objective of the Regulations is to prevent soil and groundwater contamination from storage tank systems located on federal and aboriginal lands. Storage tank systems that do not have a valid identification number displayed in a readily visible location on or near the storage tank system may be refused product delivery.

Government Publication Date: May 31, 2018

For Formical FST Provincial FST

List of registered private and retail fuel storage tanks. This is not a comprehensive or complete inventory of private and retail fuel storage tanks in the province; this listing is a copy of registered private and retail fuel storage tanks, obtained under Access to Public Information.

Notes: registration was not required for private fuel underground/aboveground storage tanks prior to January 1990, nor for furnace oil tanks prior to May 1, 2002; registration is not required for waste oil tanks in apartments, office buildings, residences, etc., or aboveground gas or diesel tanks. Records are

not verified for accuracy or completeness.

Government Publication Date: May 31, 2021

Fuel Storage Tank - Historic:

Provincial FSTH

The Fuels Safety Branch of the Ontario Ministry of Consumer and Commercial Relations maintained a database of all registered private fuel storage tanks. Public records of private fuel storage tanks are only available since the registration became effective in September 1989. This information is now collected by the Technical Standards and Safety Authority.

Government Publication Date: Pre-Jan 2010*

Ontario Regulation 347 Waste Generators Summary:

Provincial

GEN

Regulation 347 of the Ontario EPA defines a waste generation site as any site, equipment and/or operation involved in the production, collection, handling and/or storage of regulated wastes. A generator of regulated waste is required to register the waste generation site and each waste produced, collected, handled, or stored at the site. This database contains the registration number, company name and address of registered generators including the types of hazardous wastes generated. It includes data on waste generating facilities such as: drycleaners, waste treatment and disposal facilities, machine shops, electric power distribution etc. This information is a summary of all years from 1986 including the most currently available data. Some records may contain, within the company name, the phrase "See & Use..." followed by a series of letters and numbers. This occurs when one company is amalgamated with or taken over by another registered company. The number listed as "See & Use", refers to the new ownership and the other identification number refers to the original ownership. This phrase serves as a link between the 2 companies until operations have been fully transferred.

Government Publication Date: 1986-Nov 30, 2021

Greenhouse Gas Emissions from Large Facilities:

Federal

GHG

List of greenhouse gas emissions from large facilities made available by Environment Canada. Greenhouse gas emissions in kilotonnes of carbon dioxide equivalents (kt CO2 eq).

Government Publication Date: 2013-Dec 2019

TSSA Historic Incidents:

Provincial HINC

List of historic incidences of spills and leaks of diesel, fuel oil, gasoline, natural gas, propane, and hydrogen recorded by the TSSA in their previous incident tracking system. The TSSA's Fuels Safety Program administers the Technical Standards & Safety Act 2000, providing fuel-related safety services associated with the safe transportation, storage, handling and use of fuels such as gasoline, diesel, propane, natural gas and hydrogen. Under this Act, the TSSA regulates fuel suppliers, storage facilities, transport trucks, pipelines, contractors and equipment or appliances that use fuels. Records are not verified for accuracy or completeness. This is not a comprehensive or complete inventory of historical fuel spills and leaks in the province. This listing is a copy of the data captured at one moment in time and is hence limited by the record date provided here.

Government Publication Date: 2006-June 2009*

Indian & Northern Affairs Fuel Tanks:

Federal

IAFT

The Department of Indian & Northern Affairs Canada (INAC) maintains an inventory of aboveground & underground fuel storage tanks located on both federal and crown land. Our inventory provides information on the reserve name, location, facility type, site/facility name, tank type, material & ID number, tank contents & capacity, and date of tank installation.

Government Publication Date: 1950-Aug 2003*

Fuel Oil Spills and Leaks:

Provincial

NIC

Listing of spills and leaks of diesel, fuel oil, gasoline, natural gas, propane, and hydrogen reported to the Spills Action Centre (SAC). This is not a comprehensive or complete inventory of fuel-related leaks, spills, and incidents in the province; this listing in a copy of incidents reported to the SAC, obtained under Access to Public Information. Includes incidents from fuel-related hazards such as spills, fires, and explosions. Records are not verified for accuracy or completeness.

Government Publication Date: May 31, 2021

Landfill Inventory Management Ontario:

Provincial

LIMO

The Landfill Inventory Management Ontario (LIMO) database is updated every year, as the Ministry of the Environment, Conservation and Parks compiles new and updated information. Includes small and large landfills currently operating as well as those which are closed and historic. Operators of larger landfills provide landfill information for the previous operating year to the ministry for LIMO including: estimated amount of total waste received, landfill capacity, estimated total remaining landfill capacity, fill rates, engineering designs, reporting and monitoring details, size of location, service area, approved waste types, leachate of site treatment, contaminant attenuation zone and more. The small landfills include information such as site owner, site location and certificate of approval # and status.

Government Publication Date: Feb 28, 2019

Canadian Mine Locations:

Private

MINE

Order No: 22011900082

This information is collected from the Canadian & American Mines Handbook. The Mines database is a national database that provides over 290 listings on mines (listed as public companies) dealing primarily with precious metals and hard rocks. Listed are mines that are currently in operation, closed, suspended, or are still being developed (advanced projects). Their locations are provided as geographic coordinates (x, y and/or longitude, latitude). As of 2002, data pertaining to Canadian smelters and refineries has been appended to this database.

Government Publication Date: 1998-2009*

Mineral Occurrences:

Provincial MNR

In the early 70's, the Ministry of Northern Development and Mines created an inventory of approximately 19,000 mineral occurrences in Ontario, in regard to metallic and industrial minerals, as well as some information on building stones and aggregate deposits. Please note that the "Horizontal Positional Accuracy" is approximately +/- 200 m. Many reference elements for each record were derived from field sketches using pace or chain/tape measurements against claim posts or topographic features in the area. The primary limiting factor for the level of positional accuracy is the scale of the source material. The testing of horizontal accuracy of the source materials was accomplished by comparing the plan metric (X and Y) coordinates of that point with the coordinates of the same point as defined from a source of higher accuracy.

Government Publication Date: 1846-Dec 2020

National Analysis of Trends in Emergencies System (NATES):

Federal

NATE

In 1974 Environment Canada established the National Analysis of Trends in Emergencies System (NATES) database, for the voluntary reporting of significant spill incidents. The data was to be used to assist in directing the work of the emergencies program. NATES ran from 1974 to 1994. Extensive information is available within this database including company names, place where the spill occurred, date of spill, cause, reason and source of spill, damage incurred, and amount, concentration, and volume of materials released.

Government Publication Date: 1974-1994*

Non-Compliance Reports:

Provincial

NCPL

The Ministry of the Environment provides information about non-compliant discharges of contaminants to air and water that exceed legal allowable limits, from regulated industrial and municipal facilities. A reported non-compliance failure may be in regard to a Control Order, Certificate of Approval, Sectoral Regulation or specific regulation/act.

Government Publication Date: Dec 31, 2019

National Defense & Canadian Forces Fuel Tanks:

Federal

NDFT

The Department of National Defense and the Canadian Forces maintains an inventory of all aboveground & underground fuel storage tanks located on DND lands. Our inventory provides information on the base name, location, tank type & capacity, tank contents, tank class, date of tank installation, date tank last used, and status of tank as of May 2001. This database will no longer be updated due to the new National Security protocols which have prohibited any release of this database.

Government Publication Date: Up to May 2001*

National Defense & Canadian Forces Spills:

Federal

NDSP

The Department of National Defense and the Canadian Forces maintains an inventory of spills to land and water. All spill sites have been classified under the "Transportation of Dangerous Goods Act - 1992". Our inventory provides information on the facility name, location, spill ID #, spill date, type of spill, as well as the quantity of substance spilled & recovered.

Government Publication Date: Mar 1999-Apr 2018

National Defence & Canadian Forces Waste Disposal Sites:

Federal

NDWD

The Department of National Defence and the Canadian Forces maintains an inventory of waste disposal sites located on DND lands. Where available, our inventory provides information on the base name, location, type of waste received, area of site, depth of site, year site opened/closed and status.

Government Publication Date: 2001-Apr 2007*

National Energy Board Pipeline Incidents:

Federal

NEBI

Locations of pipeline incidents from 2008 to present, made available by the Canada Energy Regulator (CER) - previously the National Energy Board (NEB). Includes incidents reported under the Onshore Pipeline Regulations and the Processing Plant Regulations related to pipelines under federal jurisdiction, does not include incident data related to pipelines under provincial or territorial jurisdiction.

Government Publication Date: 2008-Jun 30, 2021

National Energy Board Wells:

Federal

NEBP

Order No: 22011900082

The NEBW database contains information on onshore & offshore oil and gas wells that are outside provincial jurisdiction(s) and are thereby regulated by the National Energy Board. Data is provided regarding the operator, well name, well ID No./UWI, status, classification, well depth, spud and release

Government Publication Date: 1920-Feb 2003*

National Environmental Emergencies System (NEES):

In 2000, the Emergencies program implemented NEES, a reporting system for spills of hazardous substances. For the most part, this system only captured data from the Atlantic Provinces, some from Quebec and Ontario and a portion from British Columbia. Data for Alberta, Saskatchewan, Manitoba and the Territories was not captured. However, NEES is also a repository for previous Environment Canada spill datasets. NEES is composed of the historic datasets ' or Trends ' which dates from approximately 1974 to present. NEES Trends is a compilation of historic databases, which were merged and includes data from NATES (National Analysis of Trends in Emergencies System), ARTS (Atlantic Regional Trends System), and NEES. In 2001, the Emergencies Program determined that variations in reporting regimes and requirements between federal and provincial agencies made national spill reporting and trend analysis difficult to achieve. As a consequence, the department has focused efforts on capturing data on spills of substances which fall under its legislative authority only (CEPA and FA). As such, the NEES database will be decommissioned in December

Government Publication Date: 1974-2003*

National PCB Inventory: Federal NPCB

Environment Canada's National PCB inventory includes information on in-use PCB containing equipment in Canada including federal, provincial and private facilities. Federal out-of-service PCB containing equipment and PCB waste owned by the federal government or by federally regulated industries such as airlines, railway companies, broadcasting companies, telephone and telecommunications companies, pipeline companies, etc. are also listed. Although it is not Environment Canada's mandate to collect data on non-federal PCB waste, the National PCB inventory includes some information on provincial and private PCB waste and storage sites. Some addresses provided may be Head Office addresses and are not necessarily the location of where the waste is being used or stored.

Government Publication Date: 1988-2008*

National Pollutant Release Inventory:

Federal NPRI

Federal

Environment Canada has defined the National Pollutant Release Inventory ("NPRI") as a federal government initiative designed to collect comprehensive national data regarding releases to air, water, or land, and waste transfers for recycling for more than 300 listed substances.

Government Publication Date: 1993-May 2017

Oil and Gas Wells: Private OGWE

The Nickle's Energy Group (publisher of the Daily Oil Bulletin) collects information on drilling activity including operator and well statistics. The well information database includes name, location, class, status and depth. The main Nickle's database is updated on a daily basis, however, this database is updated on a monthly basis. More information is available at www.nickles.com.

Government Publication Date: 1988-Nov 30, 2021

Ontario Oil and Gas Wells:

Provincial OOGW

In 1998, the MNR handed over to the Ontario Oil, Gas and Salt Resources Corporation, the responsibility of maintaining a database of oil and gas wells drilled in Ontario. The OGSR Library has over 20,000+ wells in their database. Information available for all wells in the ERIS database include well owner/operator, location, permit issue date, and well cap date, license No., status, depth and the primary target (rock unit) of the well being drilled. All geology/stratigraphy table information, plus all water table information is also provide for each well record.

Government Publication Date: 1800-Jan 2021

Inventory of PCB Storage Sites:

Provincial

OPCB

The Ontario Ministry of Environment, Waste Management Branch, maintains an inventory of PCB storage sites within the province. Ontario Regulation 11/82 (Waste Management - PCB) and Regulation 347 (Generator Waste Management) under the Ontario EPA requires the registration of inactive PCB storage equipment and/or disposal sites of PCB waste with the Ontario Ministry of Environment. This database contains information on: 1) waste quantities; 2) major and minor sites storing liquid or solid waste; and 3) a waste storage inventory.

Government Publication Date: 1987-Oct 2004; 2012-Dec 2013

Orders: Provincial ORD

This is a subset taken from Ontario's Environmental Registry (EBR) database. It will include all Orders on the registry such as (EPA s. 17) - Order for remedial work, (EPA s. 18) - Order for preventative measures, (EPA s. 43) - Order for removal of waste and restoration of site, (EPA s. 44) - Order for conformity with Act for waste disposal sites, (EPA s. 136) - Order for performance of environmental measures.

Government Publication Date: 1994 - Dec 31, 2021

<u>Canadian Pulp and Paper:</u> Private PAP

This information is part of the Pulp and Paper Canada Directory. The Directory provides a comprehensive listing of the locations of pulp and paper mills and the products that they produce.

Government Publication Date: 1999, 2002, 2004, 2005, 2009-2014

Parks Canada Fuel Storage Tanks:

Federal

PCFT

Order No: 22011900082

Canadian Heritage maintains an inventory of known fuel storage tanks operated by Parks Canada, in both National Parks and at National Historic Sites. The database details information on site name, location, tank install/removal date, capacity, fuel type, facility type, tank design and owner/operator.

Government Publication Date: 1920-Jan 2005

Pesticide Register:

Provincial PES

The Ontario Ministry of the Environment and Climate Change maintains a database of licensed operators and vendors of registered pesticides.

Government Publication Date: Oct 2011- Nov 30, 2021

Provincial PINC Provincial PINC

List of pipeline incidents (strikes, leaks, spills). This is not a comprehensive or complete inventory of pipeline incidents in the province; this listing in an historical copy of records previously obtained under Access to Public Information. Records are not verified for accuracy or completeness.

Government Publication Date: May 31, 2021

Private and Retail Fuel Storage Tanks:

Provincial

PRT

The Fuels Safety Branch of the Ontario Ministry of Consumer and Commercial Relations maintained a database of all registered private fuel storage tanks and licensed retail fuel outlets. This database includes an inventory of locations that have gasoline, oil, waste oil, natural gas and/or propane storage tanks on their property. The MCCR no longer collects this information. This information is now collected by the Technical Standards and Safety Authority (TSSA).

Government Publication Date: 1989-1996*

Permit to Take Water:

Provincial PTTW

This is a subset taken from Ontario's Environmental Registry (EBR) database. It will include all PTTW's on the registry such as OWRA s. 34 - Permit to take water.

Government Publication Date: 1994 - Dec 31, 2021

Ontario Regulation 347 Waste Receivers Summary:

Provincial REC

Part V of the Ontario Environmental Protection Act ("EPA") regulates the disposal of regulated waste through an operating waste management system or a waste disposal site operated or used pursuant to the terms and conditions of a Certificate of Approval or a Provisional Certificate of Approval. Regulation 347 of the Ontario EPA defines a waste receiving site as any site or facility to which waste is transferred by a waste carrier. A receiver of regulated waste is required to register the waste receiving facility. This database represents registered receivers of regulated wastes, identified by registration number, company name and address, and includes receivers of waste such as: landfills, incinerators, transfer stations, PCB storage sites, sludge farms and water pollution control plants. This information is a summary of all years from 1986 including the most currently available data.

Government Publication Date: 1986-1990, 1992-2019

Record of Site Condition:

Provincial RSC

The Record of Site Condition (RSC) is part of the Ministry of the Environment's Brownfields Environmental Site Registry. Protection from environmental cleanup orders for property owners is contingent upon documentation known as a record of site condition (RSC) being filed in the Environmental Site Registry. In order to file an RSC, the property must have been properly assessed and shown to meet the soil, sediment and groundwater standards appropriate for the use (such as residential) proposed to take place on the property. The Record of Site Condition Regulation (O. Reg. 153/04) details requirements related to site assessment and clean up.

RSCs filed after July 1, 2011 will also be included as part of the new (O.Reg. 511/09).

Government Publication Date: 1997-Sept 2001, Oct 2004-Dec 2021

Retail Fuel Storage Tanks:

Private RST

This database includes an inventory of retail fuel outlet locations (including marinas) that have on their property gasoline, oil, waste oil, natural gas and / or propane storage tanks.

Government Publication Date: 1999-Sep 30, 2021

Scott's Manufacturing Directory:

Private

SCT

Order No: 22011900082

Scott's Directories is a data bank containing information on over 200,000 manufacturers across Canada. Even though Scott's listings are voluntary, it is the most comprehensive database of Canadian manufacturers available. Information concerning a company's address, plant size, and main products are included in this database.

Government Publication Date: 1992-Mar 2011*

Ontario Spills:

Provincial SPL

List of spills and incidents made available the Ministry of the Environment, Conservation and Parks. This database identifies information such as location (approximate), type and quantity of contaminant, date of spill, environmental impact, cause, nature of impact, etc. Information from 1988-2002 was part of the ORIS (Occurrence Reporting Information System). The SAC (Spills Action Centre) handles all spills reported in Ontario. Regulations for spills in Ontario are part of the MOE's Environmental Protection Act, Part X.

Government Publication Date: 1988-Sep 2020

Wastewater Discharger Registration Database:

Provincial

Information under this heading is combination of the following 2 programs. The Municipal/Industrial Strategy for Abatement (MISA) division of the Ontario Ministry of Environment maintained a database of all direct dischargers of toxic pollutants within nine sectors including: Electric Power Generation; Mining; Petroleum Refining; Organic Chemicals; Inorganic Chemicals; Pulp & Paper; Metal Casting; Iron & Steel; and Quarries. All sampling information is now collected and stored within the Sample Result Data Store (SRDS).

Government Publication Date: 1990-Dec 31, 2018

Private Anderson's Storage Tanks: **TANK**

The information provided in this database was collected by examining various historical documents, which identified the location of former storage tanks, containing substances such as fuel, water, gas, oil, and other various types of miscellaneous products. Information is available in regard to business operating at tank site, tank location, permit year, permit & installation type, no. of tanks installed & configuration and tank capacity. Data contained within this database pertains only to the city of Toronto and is not warranted to be complete, exhaustive or authoritative. The information was collected for research purposes only.

Government Publication Date: 1915-1953*

Transport Canada Fuel Storage Tanks:

Federal **TCFT**

List of fuel storage tanks currently or previously owned or operated by Transport Canada. This inventory also includes tanks on The Pickering Lands, which refers to 7,530 hectares (18,600 acres) of land in Pickering, Markham, and Uxbridge owned by the Government of Canada since 1972; properties on this land has been leased by the government since 1975, and falls under the Site Management Policy of Transport Canada, but is administered by Public Works and Government Services Canada. This inventory provides information on the site name, location, tank age, capacity and fuel type.

Government Publication Date: 1970 - Dec 2020

Variances for Abandonment of Underground Storage Tanks:

Provincial

VAR

Listing of variances granted for storage tank abandonment. This is not a comprehensive or complete inventory of tank abandonment variances in the province; this listing is a copy of tank abandonment variance records previously obtained under Access to Public Information. In Ontario, registered underground storage tanks must be removed within two years of disuse; if removal of a tank is not feasible, an application may be sought for a variance from this code requirement.

Records are not verified for accuracy or completeness.

Government Publication Date: May 31, 2021

Waste Disposal Sites - MOE CA Inventory:

Provincial

WDS

The Ontario Ministry of Environment, Waste Management Branch, maintains an inventory of known open (active or inactive) and closed disposal sites in the Province of Ontario. Active sites maintain a Certificate of Approval, are approved to receive and are receiving waste. Inactive sites maintain Certificate(s) of Approval but are not receiving waste. Closed sites are not receiving waste. The data contained within this database was compiled from the MOE's Certificate of Approval database. Locations of these sites may be cross-referenced to the Anderson database described under ERIS's Private Source Database section, by the CA number. All new Environmental Compliance Approvals handed out after Oct 31, 2011 for Waste Disposal Sites will still be found in this database.

Government Publication Date: Oct 2011- Nov 30, 2021

Waste Disposal Sites - MOE 1991 Historical Approval Inventory:

Provincial

WDSH

In June 1991, the Ontario Ministry of Environment, Waste Management Branch, published the "June 1991 Waste Disposal Site Inventory", of all known active and closed waste disposal sites as of October 30st, 1990. For each "active" site as of October 31st 1990, information is provided on site location, site/CA number, waste type, site status and site classification. For each "closed" site as of October 31st 1990, information is provided on site location, site/CA number, closure date and site classification. Locations of these sites may be cross-referenced to the Anderson database described under ERIS's Private Source Database section, by the CA number.

Government Publication Date: Up to Oct 1990*

Water Well Information System:

Provincial

WWIS

Order No: 22011900082

This database describes locations and characteristics of water wells found within Ontario in accordance with Regulation 903. It includes such information as coordinates, construction date, well depth, primary and secondary use, pump rate, static water level, well status, etc. Also included are detailed stratigraphy information, approximate depth to bedrock and the approximate depth to the water table.

Government Publication Date: Apr 30, 2021

Definitions

<u>Database Descriptions:</u> This section provides a detailed explanation for each database including: source, information available, time coverage, and acronyms used. They are listed in alphabetic order.

<u>Detail Report</u>: This is the section of the report which provides the most detail for each individual record. Records are summarized by location, starting with the project property followed by records in closest proximity.

<u>Distance:</u> The distance value is the distance between plotted points, not necessarily the distance between the sites' boundaries. All values are an approximation.

<u>Direction</u>: The direction value is the compass direction of the site in respect to the project property and/or center point of the report.

<u>Elevation:</u> The elevation value is taken from the location at which the records for the site address have been plotted. All values are an approximation. Source: Google Elevation API.

Executive Summary: This portion of the report is divided into 3 sections:

'Report Summary'- Displays a chart indicating how many records fall on the project property and, within the report search radii.

'Site Report Summary'-Project Property'- This section lists all the records which fall on the project property. For more details, see the 'Detail Report' section.

'Site Report Summary-Surrounding Properties'- This section summarizes all records on adjacent properties, listing them in order of proximity from the project property. For more details, see the 'Detail Report' section.

<u>Map Key:</u> The map key number is assigned according to closest proximity from the project property. Map Key numbers always start at #1. The project property will always have a map key of '1' if records are available. If there is a number in brackets beside the main number, this will indicate the number of records on that specific property. If there is no number in brackets, there is only one record for that property.

The symbol and colour used indicates 'elevation': the red inverted triangle will dictate 'ERIS Sites with Lower Elevation', the yellow triangle will dictate 'ERIS Sites with Higher Elevation' and the orange square will dictate 'ERIS Sites with Same Elevation.'

<u>Unplottables:</u> These are records that could not be mapped due to various reasons, including limited geographic information. These records may or may not be in your study area, and are included as reference.