Geotechnical Engineering

Environmental Engineering

Hydrogeology

Geological Engineering

Materials Testing

Building Science

Archaeological Services

patersongroup

Phase I Environmental Site Assessment

3718 Greenbank Road Half Moon Bay – Phase 8 Ottawa, Ontario

Prepared For

Mattamy Homes

Paterson Group Inc.

Consulting Engineers 154 Colonnade Road South Ottawa (Nepean), Ontario Canada K2E 7J5

Tel: (613) 226-7381 Fax: (613) 226-6344 www.patersongroup.ca February 23, 2021

Report: PE5176-1

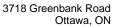




TABLE OF CONTENTS

EXE	CUTIV	E SUMMARY	i
1.0	INTRO	DDUCTION	1
2.0	PHAS	E I PROPERTY INFORMATION	2
3.0	SCOF	PE OF INVESTIGATION	3
4.0		ORDS REVIEW	
	4.1	General	4
	4.2	Environmental Source Information	4
	4.3	Physical Setting Sources	7
5.0	INTER	RVIEWS	
6.0	SITE	RECONNAISSANCE	ç
	6.1	General Requirements	ç
	6.2	Specific Observations at the Phase I Property	ç
7.0	REVIE	EW AND EVALUATION OF INFORMATION	
	7.1	Land Use History	10
	7.2	Conceptual Site Model	11
8.0		CLUSIONS	
9.0	STAT	EMENT OF LIMITATIONS	14
10.0	RFFF	RENCES	15

List of Figures

Figure 1 - Key Plan

Figure 2 - Topographic Map

Drawing PE5176-1 - Site Plan

Drawing PE5176-2 – Surrounding Land Use Plan

List of Appendices

Appendix 1 Survey Plan

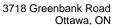
Aerial Photographs Site Photographs

Appendix 2 MECP Freedom of Information Search

Water Well Records TSSA Correspondence City of Ottawa HLUI

ERIS Search

Appendix 3 Qualifications of Assessors





EXECUTIVE SUMMARY

Assessment

Paterson Group was retained by Mattamy Homes to conduct a Phase I Environmental Site Assessment (Phase I-ESA) of 3718 Greenbank Road, in the City of Ottawa, Ontario. The purpose of this Phase I – Environmental Site Assessment was to research the past and current use of the site and study area and to identify any environmental concerns with the potential to have impacted the subject properties.

Based on the historical information, the Phase I Property has never been developed. The surrounding properties also remained vacant land with farmland further east and an aggregate extraction pit immediately west of the subject land circa 1970s. Recent residential developments began in the area in 2014 and expanded to the immediate area of the Phase I Property in 2017. Based on the historical review, the aggregate extraction pit at 3809 Borrisokane Road is not considered a potential environmental concern. Paterson recently completed the environmental work at 3809 Borrisokane Road, followed by the recent acceptance of a Record of Site Condition from the MECP and as such, is not considered to pose any risk to the Phase I Property.

Following the historical review, a site visit was conducted. The site is currently vacant and undeveloped land. The surrounding lands are occupied by residences and parkland to the east and vacant lands to the north, west and south. No potential environmental concerns were identified with the current use of the Phase I Property or properties within the Phase I Study Area.

Conclusion

Based on the results of the Phase I - Environmental Site Assessment, it is our opinion that a Phase II - Environmental Site Assessment is not required for the subject site.



1.0 INTRODUCTION

At the request of Mattamy Homes, Paterson Group (Paterson) conducted a Phase I Environmental Site Assessment (Phase I ESA) for 3718 Greenbank Road, in the City of Ottawa, Ontario. The purpose of this Phase I ESA was to research the past and current use of the site and study area and to identify any environmental concerns with the potential to have impacted the subject property.

Paterson was engaged to conduct this Phase I ESA by Ms. Mina Rassa of Mattamy Homes. The head office of Mattamy Homes is located at 100 Hines Road, Ottawa, Ontario.

This report has been prepared specifically and solely for the above noted project which is described herein. It contains all our findings and results of the environmental conditions at this site.

This Phase I-ESA report has been prepared in general accordance with the requirements of Ontario Regulation 153/04 as amended (Environmental Protection Act), and also complies with the requirements of CSA Z768-01. The conclusions presented herein are based on information gathered from a limited historical review and field inspection program. The findings of the Phase I - ESA are based on a review of readily available geological, historical and regulatory information and a cursory review made at the time of the field assessment. The historical research relies on information supplied by others, such as, local, provincial and federal agencies and was limited within the scope-of-work, time and budget of the project herein.



2.0 PHASE I PROPERTY INFORMATION

Address: 3718 Greenbank Road, Ottawa, Ontario.

Location: The subject site is located approximately 171 m west

of Enstatina Crescent, bounded on the north side by Dundonald Drive and bounded on the south side by Kilbirnie Drive, in Ottawa, Ontario. The subject site is shown on Figure 1 - Key Plan following the body of this

report.

Latitude and Longitude: 45° 14' 25.58" N, 75° 44' 32.34" W;

Site Description:

Configuration: Rectangular

Site Area: 44,860 m² (approximate).

Zoning: MR1 – Multi-Residential Zone

Current Use: The Phase I Property exists as vacant land.

Services: The subject site is not currently serviced, although it is

expected that upon development, the subject site will

be serviced by the municipality.



3.0 SCOPE OF INVESTIGATION

The scope of work for this Phase I – Environmental Site Assessment was as follows:

- Determine the historical activities on the subject site and study area by conducting a review of readily available records, reports, photographs, plans, mapping, databases and regulatory agencies;
- Investigate the existing conditions present at the subject site and study area by conducting site reconnaissance;
- Conduct interviews with persons knowledgeable of current and historic operations on the subject property, and if warranted, neighbouring properties;
- Present the results of our findings in a comprehensive report in general accordance with the requirements of Ontario Regulation 269/11 amending O.Reg. 153/04 made under the Environmental Protection Act and in compliance with the requirements of CSA Z768-01;
- Provide a preliminary environmental site evaluation based on our findings;
- Provide preliminary remediation recommendations and further investigative work if contamination is suspected or encountered.



4.0 RECORDS REVIEW

4.1 General

Phase I-ESA Study Area Determination

A radius of approximately 250 m was determined to be appropriate as a Phase I ESA Study Area for this assignment. Properties outside the 250 m radius are not considered to have impacted the subject land, based on their significant distance from the site.

First Developed Use Determination

Based on a historical review, the Phase I Property has never been developed.

National Archives

Fire Insurance Plans and city directories do not cover the Phase I Property or Study Area.

Survey Plan

A draft copy of the plan of survey, prepared by J.D. Barnes Ltd., was reviewed as part of this assessment. The survey plan shows the current configuration of the Phase I Property. A copy of the survey plan is provided in Appendix 1.

4.2 Environmental Source Information

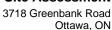
Environment and Climate Change Canada

A search of the National Pollutant Release Inventory (NPRI) was conducted electronically on February 2, 2021. The Phase I Property and properties within the Phase I Study Area were not listed in the NPRI database.

PCB Inventory

A search of national PCB waste storage sites was conducted. No PCB waste storage sites were identified on the Phase I Property or on properties within the 250m search radius.

Ontario Ministry of the Environment, Conservation and Parks (MECP) Instruments





A request was submitted to the MECP Freedom of Information office for information with respect to certificates of approval, permits to take water, certificates of property use or any other similar MECP issued instruments for the Phase I Property. A response had not been received at the time of issuance of this report. A copy of the response will be forwarded to the client.

MECP Coal Gasification Plant Inventory

The Ontario Ministry of Environment document titled "Municipal Coal Gasification Plant Site Inventory, 1991" was reviewed to reference the locations of former plants with respect to the site. No coal gasification plants were identified within the Phase I study area.

MECP Incident Reports

A request was submitted to the MECP Freedom of Information office for information with respect to records concerning environmental incidents, orders, offences, spills, discharges of contaminants or inspections maintained by the MECP for the site or adjacent properties. A response had not been received at the time of issuance of this report. A copy of the response will be forwarded to the client.

MECP Waste Management Records

A request was submitted to the MECP Freedom of Information office for information with respect to waste management records. A response had not been received at the time of issuance of this report. A copy of the response will be forwarded to the client.

MECP Submissions

A request was submitted to the MECP Freedom of Information office for information with respect to reports related to environmental conditions have been submitted to the MECP. A response had not been received at the time of issuance of this report. A copy of the response will be forwarded to the client.

MECP Brownfields Environmental Site Registry

A search of the MECP Brownfields Environmental Site Registry was conducted as part of this assessment for the site, neighbouring properties and the general area of the site.

One Record of Site Condition (RSC) was identified at 3809 Borrisokane Road, located immediately west of the Phase I Property, which was filed by Paterson



Group in December 2020. Based on the information contained in our files, no contaminated groundwater was encountered and as such, the former use of the neighbouring land is not considered to pose a risk to the Phase I Property.

MECP Waste Disposal Site Inventory

The Ontario Ministry of Environment document titled "Waste Disposal Site Inventory in Ontario, 1991" was reviewed as part of the historical research. This document includes all recorded active and closed waste disposal sites, industrial manufactured gas plants and coal tar distillation plants in the Province of Ontario. No former waste disposal sites were identified in the Phase I ESA Study Area.

Areas of Natural and Scientific Interest (ANSI)

A search for areas of natural significance and features within the Phase I study area was conducted on the web site of the Ontario Ministry of Natural Resources (MNR) on February 2, 2021. The search did not reveal any natural features or areas of natural significance within the Phase I Study Area.

Technical Standards and Safety Authority (TSSA)

The TSSA, Fuels Safety Branch in Toronto, was contacted on February 19, 2021, to inquire about current and former underground storage tanks, spills and incidents for the site and neighbouring properties. Based on the TSSA search results, there are no records pertaining to the Phase I Property or properties on the neighbouring lands. A copy of the TSSA response is provided in Appendix 2.

City of Ottawa Landfill Document

The document entitled "Old Landfill Management Strategy, Phase I – Identification of Sites, City of Ottawa", was reviewed. No former waste disposal sites were located within the Phase I Study Area.

City of Ottawa Historical Land Use Inventory

A search of the City's Historical Land Use Inventory (HLUI 2005) database for the subject property was conducted as part of the Phase I ESA. At the time of issuance of this report, a response had not been received. A copy of the response will be forwarded to the client.

Environmental Risk Inventory Source (ERIS) Report



An ERIS (Environmental Risk Information Service) Report was obtained for the Phase I Property and properties within the Phase I Study Area.

Based on the ERIS search results, there are no records identified on the Phase I Property or on properties within the 250 m search area. A copy of the ERIS report is included in Appendix 2.

4.3 Physical Setting Sources

Aerial Photographs

Historical air photos from the National Air Photo Library were reviewed in approximate ten (10) year intervals. The review period dates back to the first available air photos for the site. Based on the review, the following observations have been made:

1959	The subject site exists as vacant and undeveloped land as well as the surrounding area at this time.
1979	No significant changes are apparent on the subject site or the surrounding lands, with the exception of a farmstead to the east and an aggregate extraction site immediately west.
1984	The subject site and neighbouring properties remain unchanged from the previous photograph.
1993	The subject site as well as lands to the north, east, south and west remain unchanged from the previous photograph.
2005	No significant changes are apparent on the subject site or neighbouring properties.
2011	No significant changes are apparent on the subject site or the surrounding lands, with the exception that the former farmstead to the east is no longer present. A stormwater management pond is present further to the northwest.
2019	The subject site remains vacant at this time. The neighbouring lands to the east are occupied by a new residential development, while lands to the north and south are vacant.



Topographic Maps

Topographic maps were obtained from Natural Resources Canada - The Atlas of Canada website. The topographic maps indicate that the subject site and surrounding area are generally flat and slopes down in a northerly direction. An illustration of the referenced topographic map is present on Figure 2 - Topographic Map following the body of this report.

Physiographic Maps

A Physiographic Map was reviewed from the Natural Resources Canada - The Atlas of Canada website. According to this physiographic map, the site is located in the St. Lawrence Lowlands.

According to the mapping description provided: "The lowlands are plain-like areas that were all affected by the Pleistocene glaciations and are therefore covered by surficial deposits and other features associated with the ice sheets." The subject site is located in the Central St. Lawrence Lowland, "where the land is rarely more than 150 m above sea level, except for the Monteregian Hills, which consist of intrusive igneous rocks".

Geological Maps

The Geological Survey of Canada website on the Urban Geology of the National Capital Area was consulted as part of this assessment. Based on the information from NRCAN, bedrock in the area of the site consists of dolomite of the Oxford Formation. Based on the geological maps for the subject site, overburden om the site consists of glaciofluvial deposits with an overburden thickness ranging from 15 to 25 m.

Water Well Records

A well record search was conducted on February 19, 2021 for all drilled wells within 250 m of the Phase I Property. The search returned seven well records, three of which were monitoring wells, two abandoned wells and 2 domestic wells. No well records were identified on the Phase I Property.

Three monitoring well records were identified 100 m or more away from the Phase I Property. It is expected that these monitoring wells were associated with the newly developed residential area to the east. Two abandonment well records were also identified in the study area, both of which were associated with monitoring wells drilled in the area.



The two domestic wells were identified on neighbouring property to the east of the subject site, which were drilled in 1965 and 1994 to a maximum depth of approximately 68 m below the ground surface. Based on these well records, the stratigraphy in the area of the Phase I Property consists of clay, underlain by limestone, followed by sandstone. Bedrock was encountered at approximately 9 m below the ground surface. No other pertinent information was provided in these well records. A copy of theses well records are included in Appendix 2.

Water Bodies and Areas of Natural Significance

There are no waterbodies or areas of natural significance on the Phase I Property or within the Phase I Study Area.

5.0 INTERVIEWS

Property Owner Representative

As part of this assessment, Ms. Mina Rassa of Mattamy Homes was interviewed via email. According to Ms. Rassa, the Phase I Property has never been developed and has always existed as vacant land. Ms. Rassa was not aware of any environmental concerns with the subject site. Any other pertinent information obtained during the interview has been included in the relevant sections of this report.

6.0 SITE RECONNAISSANCE

6.1 General Requirements

The site assessment was conducted on February 5, 2021. Weather conditions were overcast, with a temperature of approximately -5 °C. Ms. Mandy Witteman from the Environmental Department of Paterson Group conducted the site visit. In addition to the site, the uses of neighbouring properties within the Phase I Study Area were also assessed at the time of the site reconnaissance.

6.2 Specific Observations at the Phase I Property

Site Features

The Phase I Property currently exists as vacant and undeveloped land, situated in a newly developing residential area. The site topography is undulating and slightly



below the grade of the neighbouring properties that were recently developed with residences and parkland.

Site drainage consists primarily of infiltration. The regional topography in the area slopes down in a northerly direction towards the Jock River.

No evidence of former rail lines were noted at the time of the site visit. No unidentified substances, chemicals or sources of fuel storage were observed on-site at the time of the site visit.

Subsurface Structures and Utilities

The Phase I Property is situated in a partially municipally serviced area. No underground utility services are expected to be present, however, upon development it is anticipated that the Phase I Property will be serviced by the municipality.

Neighbouring Properties

An inspection of the neighbouring properties was conducted from publicly accessible roadways at the time of the site inspection. Land use adjacent to the subject site was as follows:

North:	Vacant undeveloped land.
South:	Vacant undeveloped land.
West:	Vacant undeveloped land.
East:	Parkland, followed by residential dwellings.

Land use within the Phase I ESA Study Area is shown on Drawing PE5176-2 - Surrounding Land Use Plan. No PCAs were identified with the current use of the neighbouring lands.

7.0 REVIEW AND EVALUATION OF INFORMATION

7.1 Land Use History

The Phase I Property has never been developed and remains vacant at the present time.



Potentially Contaminating Activities

Based on the historical review and records search, there are no potentially contaminating activities (PCAs) were identified on-site or off-site, that would result in areas of potential environmental concern (APECs) on the Phase I Property.

Areas of Potential Environmental Concern

There are no PCAs that represent APECs on the Phase I Property.

Contaminants of Potential Concern

There are no APECs on the Phase I Property and as such, there are contaminants of potential concern (CPCs).

7.2 Conceptual Site Model

Geological and Hydrogeological Setting

Based on the information from NRCAN, bedrock in the area of the site consists of dolomite of the Oxford Formation. Based on the maps, the thickness of overburden ranges from 15 to 25 m in the area around the site and consists of glaciofluvial deposits. Groundwater flow is anticipated to flow in a northerly direction towards the Jock River.

Subsurface Structures and Utilities

The Phase I Property is situated in a partially municipally serviced area. No underground utility services are expected to be present, however, upon development it is anticipated that the Phase I Property will be serviced by the municipality.

Contaminants of Potential Concern

As per Section 7.1 of this report, there are no CPCs on the Phase I Property.

Existing Buildings and Structures

The Phase I Property is vacant land that has never been developed. There are no buildings or structures present on-site.

Areas of Natural Scientific Interest and Water Bodies

There are no areas of natural and scientific interest or waterbodies within the Phase I ESA Study Area.



Drinking Water Wells

No potable water wells were identified on the Phase I Property.

Neighbouring Land Use

Neighbouring land use in the Phase I Study Area consists of vacant land and residential developments. Land use is shown on Drawing PE5176-2 Surrounding Land Use Plan.

Potentially Contaminating Activities and Areas of Potential Environmental Concern

As per Section 7.1 of this report, there are no PCAs that represent APECs on the Phase I Property.

Assessment of Uncertainty and/or Absence of Information

The information available for review as part of the preparation of this Phase I ESA is considered to be sufficient to conclude that there are no potentially contaminating activities on or off-site that have resulted in areas of potential environmental concern (APECs) on the Phase I Property. The absence of any potentially contaminating activities was confirmed by a variety of independent sources, and as such, the conclusions of this report are not affected by uncertainty which may be present with respect to the individual sources.



8.0 CONCLUSIONS

Assessment

Paterson Group was retained by Mattamy Homes to conduct a Phase I Environmental Site Assessment (Phase I-ESA) of 3718 Greenbank Road, in the City of Ottawa, Ontario. The purpose of this Phase I — Environmental Site Assessment was to research the past and current use of the site and study area and to identify any environmental concerns with the potential to have impacted the subject properties.

Based on the historical information, the Phase I Property has never been developed. The surrounding properties also remained vacant land with farmland further east and an aggregate extraction pit immediately west of the subject land circa 1970s. Recent residential developments began in the area in 2014 and expanded to the immediate area of the Phase I Property in 2017. Based on the historical review, the aggregate extraction pit at 3809 Borrisokane Road is not considered a potential environmental concern. Paterson recently completed the environmental work at 3809 Borrisokane Road, followed by the recent acceptance of a Record of Site Condition from the MECP and as such, is not considered to pose any risk to the Phase I Property.

Following the historical review, a site visit was conducted. The site is currently vacant and undeveloped land. The surrounding lands are occupied by residences and parkland to the east and vacant lands to the north, west and south. No potential environmental concerns were identified with the current use of the Phase I Property or properties within the Phase I Study Area.

Conclusion

Based on the results of the Phase I - Environmental Site Assessment, it is our opinion that a Phase II - Environmental Site Assessment is not required for the subject site.



9.0 STATEMENT OF LIMITATIONS

This Phase I - Environmental Site Assessment report has been prepared under the supervision of a Qualified Person, in general accordance with O.Reg. 153/04 as amended and meets the requirements of CSA Z768-01. The conclusions presented herein are based on information gathered from a limited historical review and field inspection program. The findings of the Phase I - ESA are based on a review of readily available geological, historical and regulatory information and a cursory review made at the time of the field assessment. The historical research relies on information supplied by others, such as, local, provincial and federal agencies and was limited within the scope-of-work, time and budget of the project herein.

Should any conditions be encountered at the subject site and/or historical information that differ from our findings, we request that we be notified immediately in order to allow for a reassessment.

This report was prepared for the sole use of Mattamy Homes. Permission and notification from the above noted party and Paterson will be required to release this report to any other party.

Paterson Group Inc.

Mandy Witteman, B.Eng., M.A.Sc.

Mark S. D'Arcy, P.Eng. QPESA

M.S. D'ARCY 90377839

Report Distribution:

- Mattamy Homes
- Paterson Group



10.0 REFERENCES

Federal Records

National Archives.

Maps and photographs (Geological Survey of Canada surficial and subsurface mapping).

Natural Resources Canada – The Atlas of Canada.

Environment Canada, National Pollutant Release Inventory.

PCB Waste Storage Site Inventory.

Provincial Records

MECP Freedom of Information and Privacy Office.

MECP Municipal Coal Gasification Plant Site Inventory, 1991.

MECP document titled "Waste Disposal Site Inventory in Ontario".

MECP Brownfields Environmental Site Registry.

Office of Technical Standards and Safety Authority, Fuels Safety Branch.

MNR Areas of Natural Significance.

MECP Water Well Inventory.

Municipal Records

The City of Ottawa Historical Land Use Inventory.

The City of Ottawa geoOttawa website.

Local Information Sources

Personal Interviews.

Public Information Sources

Google Earth.

Google Maps/Street View.

Private Information Sources

Eris Search

FIGURES

FIGURE 1 – KEY PLAN

FIGURE 2 – TOPOGRAPHIC MAP

DRAWING PE5176-1 – SITE PLAN

DRAWING PE5176-2 – SURROUNDING LAND USE PLAN

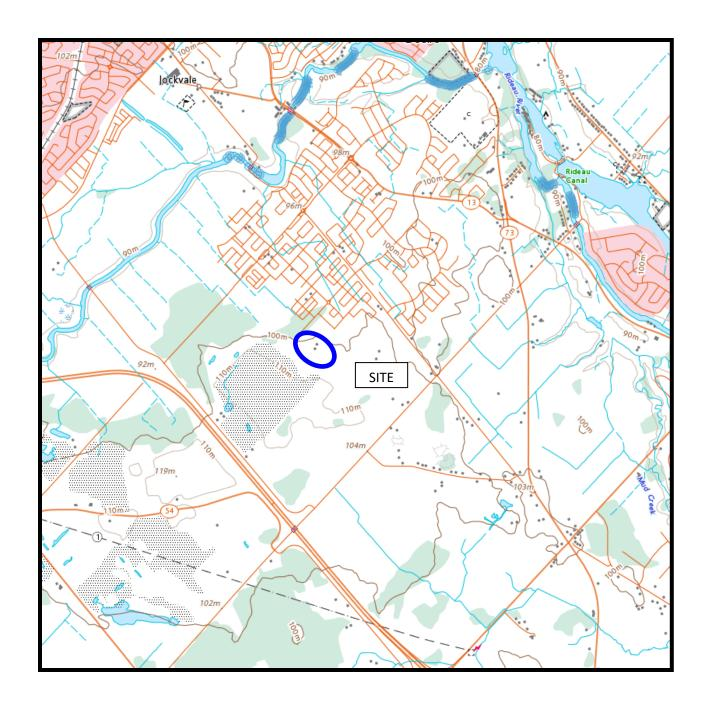


FIGURE 2 TOPOGRAPHIC MAP

patersongroup -

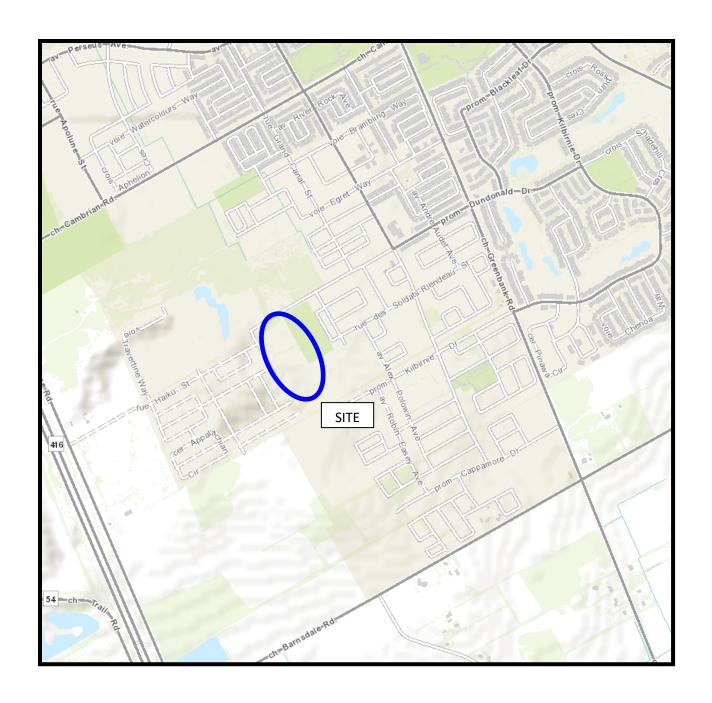
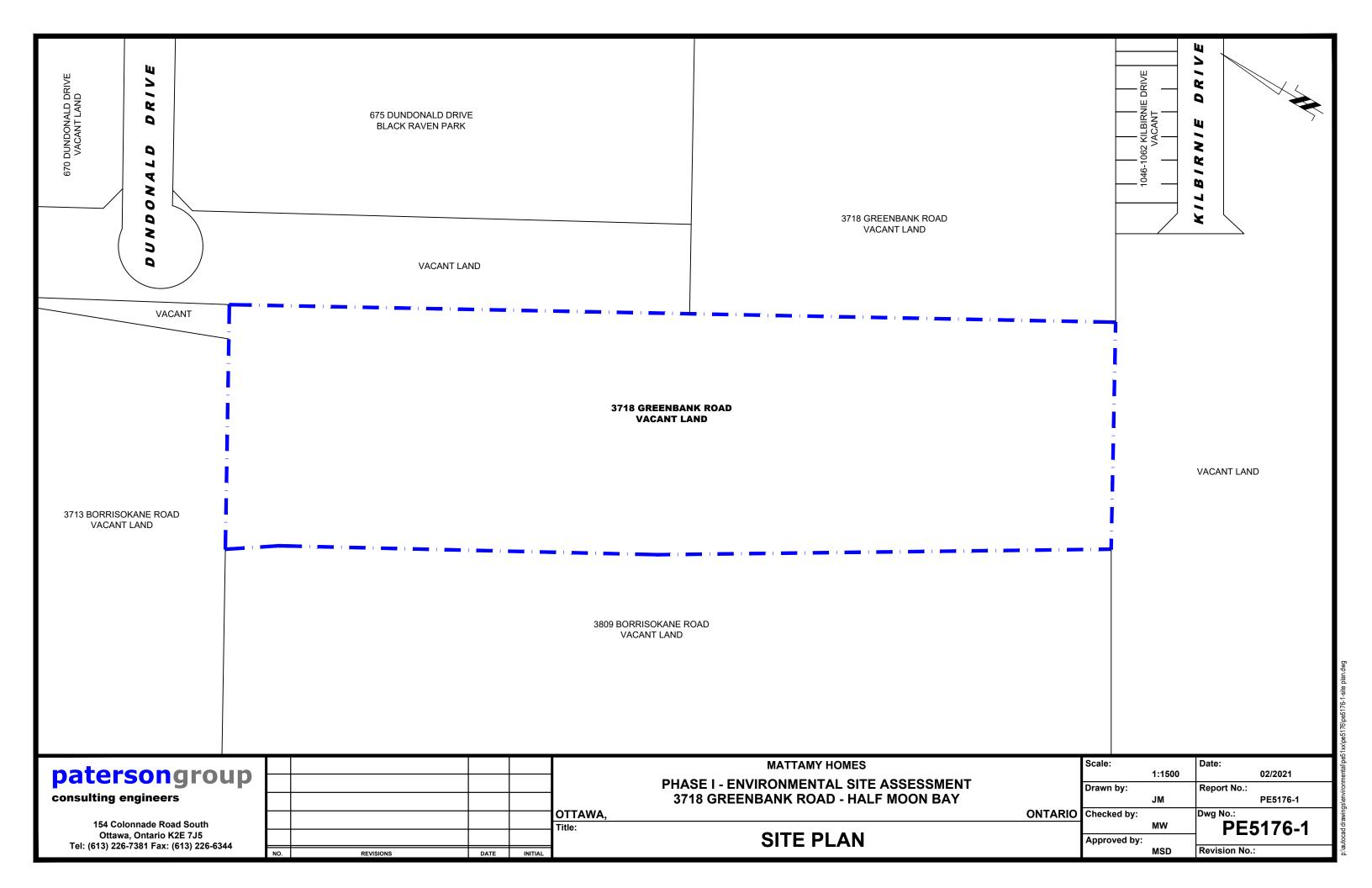
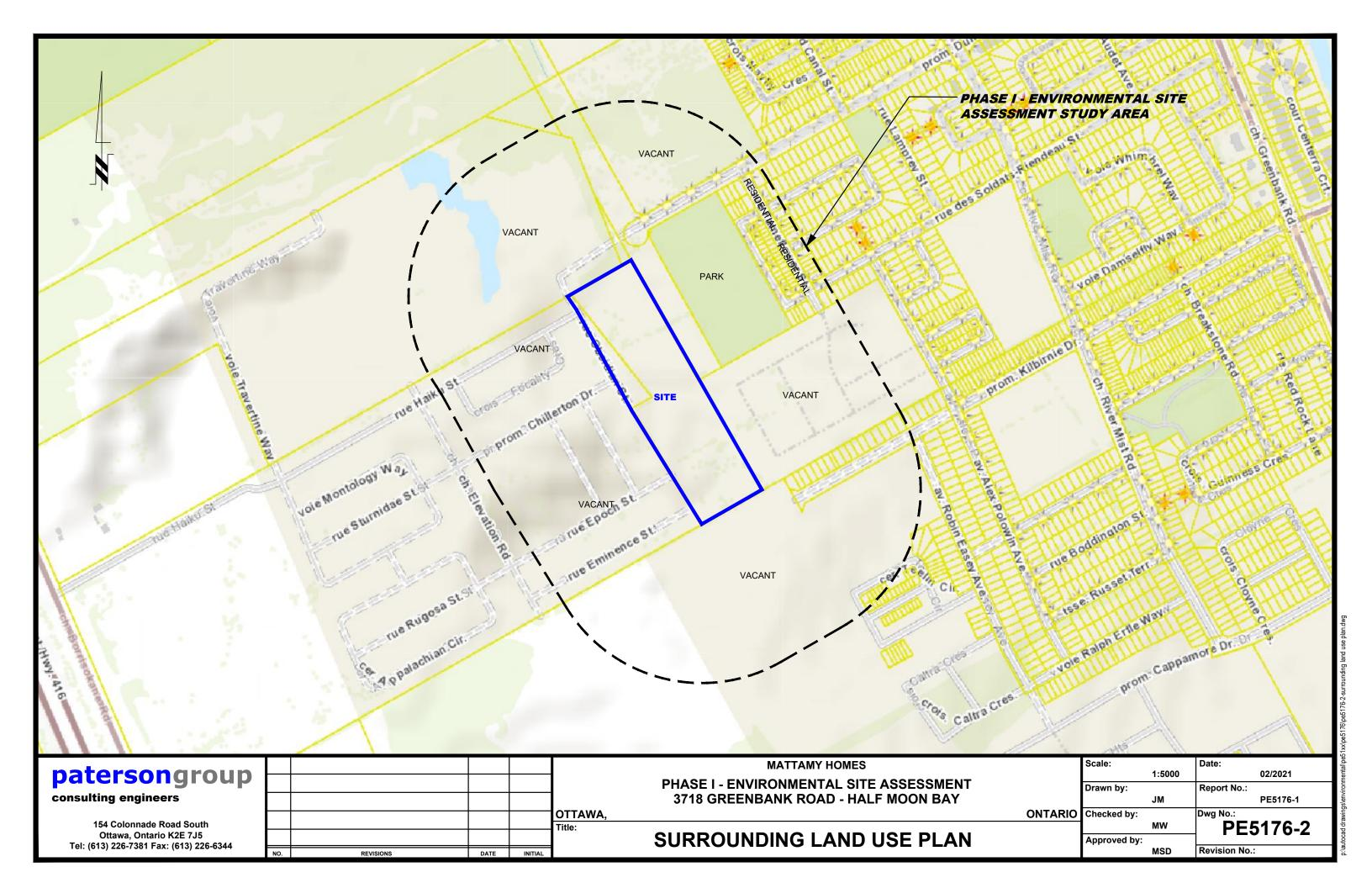


FIGURE 1 KEY PLAN

patersongroup



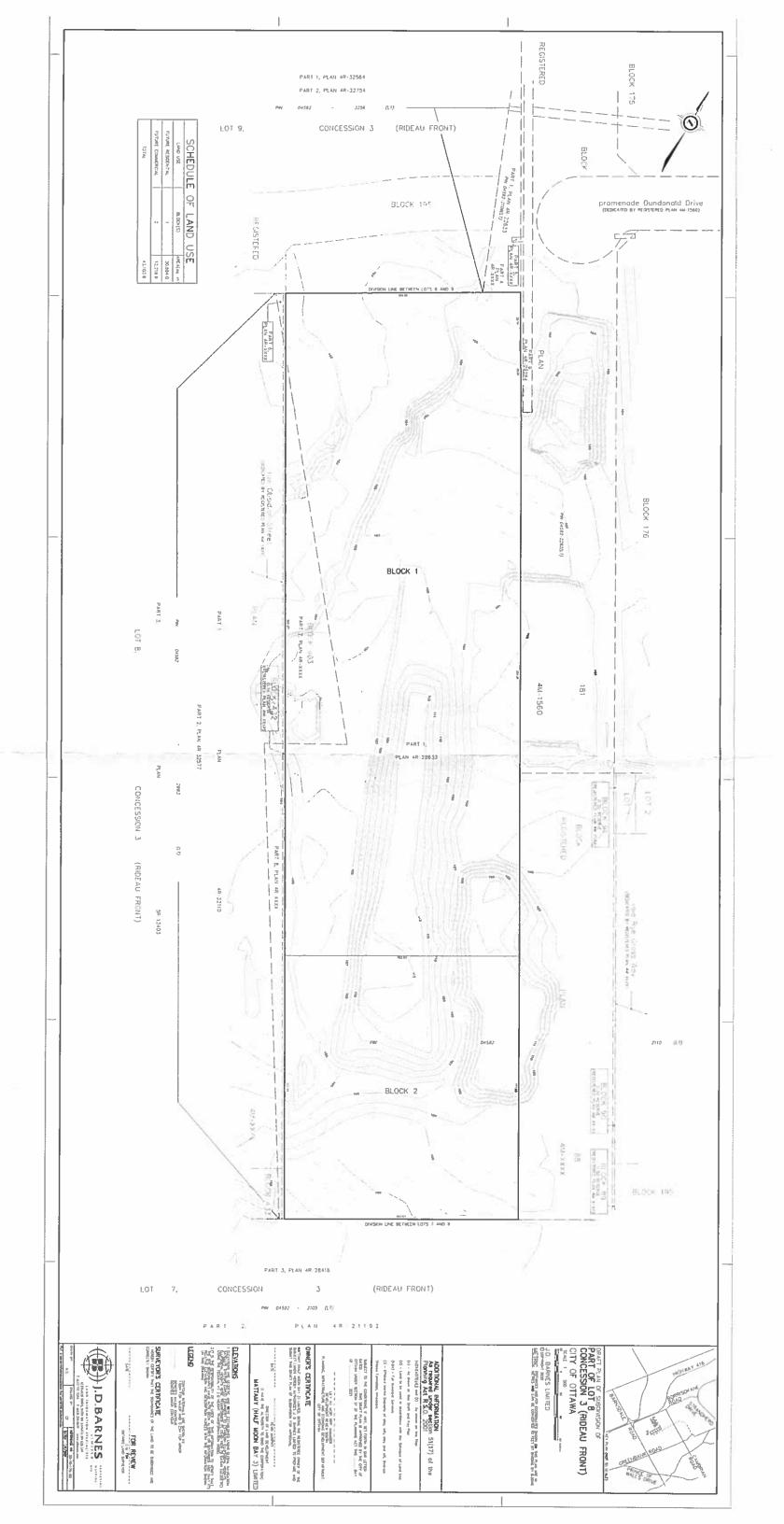


APPENDIX 1

SURVEY PLAN

AERIAL PHOTOGRAPHS

SITE PHOTOGRAPHS





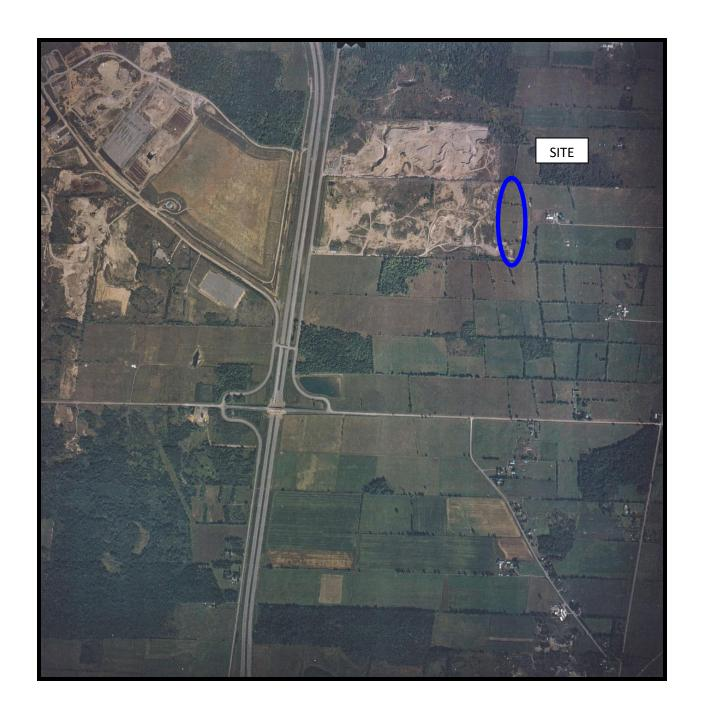
AERIAL PHOTOGRAPH 1959



AERIAL PHOTOGRAPH 1979




AERIAL PHOTOGRAPH 1984

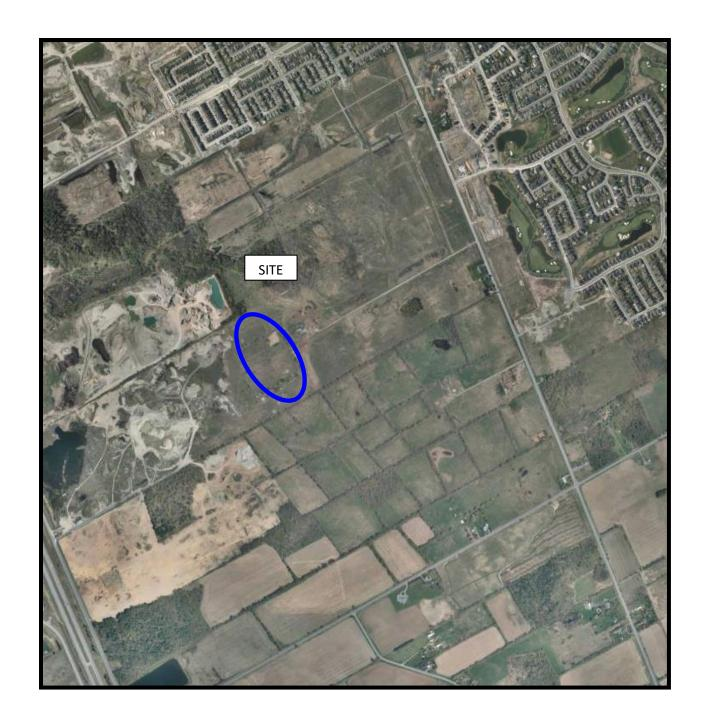


AERIAL PHOTOGRAPH 1993

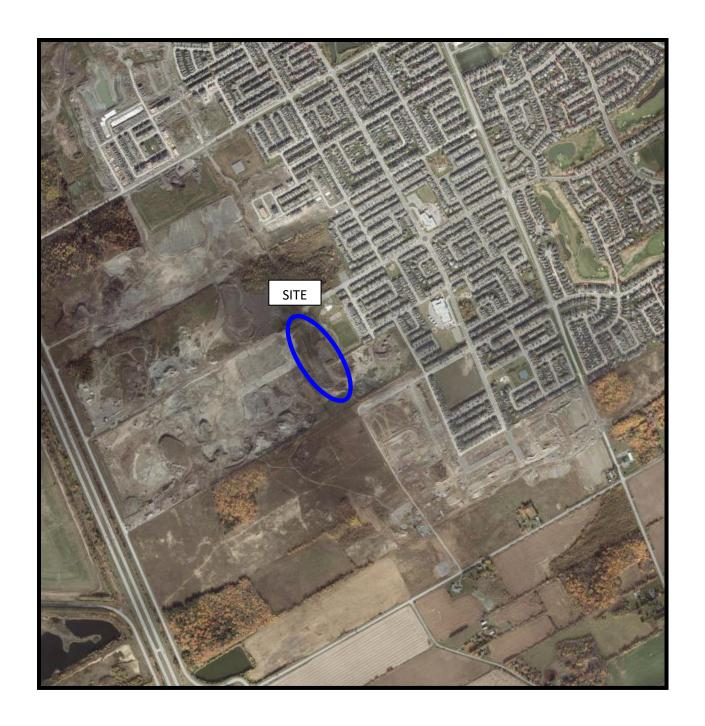
patersongroup



AERIAL PHOTOGRAPH 2005



AERIAL PHOTOGRAPH 2011



AERIAL PHOTOGRAPH 2019

Site Photographs

PE5176

3718 Greenbank Road, Half Moon Bay, Ottawa ON

February 5, 2021



Photograph 1: View of the eastern half of the Phase I Property, looking southeast.



Photograph 2: View of the western half of the Phase I Property, looking south.

APPENDIX 2

MECP FREEDOM OF INFORMATION SEARCH

WATER WELL RECORDS

TSSA CORRESPONDENCE

CITY OF OTTAWA HLUI SEARCH

ERIS REPORT



Map: Well records

This map allows you to search and view well record information from reported wells in Ontario.

Full dataset is available in the Open Data catalogue.

Go Back to Map

Well ID

Well ID Number: 7267739 Well Audit Number: *C33707* Well Tag Number: *A187172*

This table contains information from the original well record and any subsequent updates.

Well Location

Address of Well Location	
Township	NEPEAN TOWNSHIP
Lot	_
Concession	_
County/District/Municipality	OTTAWA-CARLETON
City/Town/Village	
Province	ON
Postal Code	n/a
UTM Coordinates	NAD83 — Zone 18 Easting: 441810.00 Northing: 5010333.00
Municipal Plan and Sublot Number	
Other	

Overburden and Bedrock Materials Interval

General Colour Most Common Material	Other Materials	General Description	Depth From	Depth To
-------------------------------------	-----------------	---------------------	---------------	-------------

Annular Space/Abandonment Sealing Record

Depth Depth Type of Sealant Used Volume From To (Material and Type) Placed

Method of Construction & Well Use

Method of Construction Well Use

Status of Well

Construction Record - Casing

Inside Diameter Open Hole or material Depth From To

Construction Record - Screen

Outside Diameter Material Depth Depth From To

Well Contractor and Well Technician Information

Well Contractor's Licence Number: 7328

Results of Well Yield Testing

After test of well yield	, water was
If pumping discontinu	ed, give reason
Pump intake set at	
Pumping Rate	
Duration of Pumping	
Final water level	
If flowing give rate	
Recommended pump	depth
Recommended pump	rate
Well Production	
Disinfected?	

Draw Down & Recovery

Draw Down Time(min)	Draw Down Water level	Recovery Time(min)	Recovery Water level
SWL			
1		1	
2		2	
3		3	
4		4	
5		5	
10		10	
15		15	
20		20	
25		25	
30		30	
40		40	
45		45	
50		50	
60		60	

Water Details

Water Found at Depth Kind

Hole Diameter

Audit Number: C33707

Date Well Completed: March 14, 2016

Date Well Record Received by MOE: July 25, 2016

Updated: January 24, 2020



Map: Well records

This map allows you to search and view well record information from reported wells in Ontario.

Full dataset is available in the Open Data catalogue.

Go Back to Map

Well ID

Well ID Number: 7292232 Well Audit Number: *C30080* Well Tag Number: *A200815*

This table contains information from the original well record and any subsequent updates.

Well Location

Address of Well Location	
Township	NEPEAN TOWNSHIP
Lot	006
Concession	RF 03
County/District/Municipality	OTTAWA-CARLETON
City/Town/Village	
Province	ON
Postal Code	n/a
UTM Coordinates	NAD83 — Zone 18 Easting: 441955.00 Northing: 5009210.00
Municipal Plan and Sublot Number	_
Other	_

Overburden and Bedrock Materials Interval

General Colour Most Common Material	Other Materials	General Description	Depth From	Depth To
-------------------------------------	-----------------	---------------------	---------------	-------------

Annular Space/Abandonment Sealing Record

Depth Depth Type of Sealant Used Volume From To (Material and Type) Placed

Method of Construction & Well Use

Method of Construction Well Use

Status of Well

Construction Record - Casing

Inside Diameter Open Hole or material Depth From To

Construction Record - Screen

Outside Diameter Material Depth Depth From To

Well Contractor and Well Technician Information

Well Contractor's Licence Number: 1844

Results of Well Yield Testing

After test of well yield, water was	
f pumping discontinued, give reas	on
ump intake set at	
Pumping Rate	
Ouration of Pumping	
inal water level	
f flowing give rate	
Recommended pump depth	
Recommended pump rate	
Vell Production	
Disinfected?	

Draw Down & Recovery

Draw Down Time(min)	Draw Down Water level	Recovery Time(min)	Recovery Water level
SWL			
1		1	
2		2	
3		3	
4		4	
5		5	
10		10	
15		15	
20		20	
25		25	
30		30	
40		40	
45		45	
50		50	
60		60	

Water Details

Water Found at Depth Kind

Hole Diameter

Depth Depth From To	Diameter
------------------------	----------

Audit Number: C30080

Date Well Completed: July 21, 2016

Date Well Record Received by MOE: August 09, 2017

Updated: January 24, 2020



Map: Well records

This map allows you to search and view well record information from reported wells in Ontario.

Full dataset is available in the Open Data catalogue.

Go Back to Map

Well ID

Well ID Number: 7339937 Well Audit Number: *C35493* Well Tag Number: *A246807*

This table contains information from the original well record and any subsequent updates.

Well Location

Address of Well Location	
Township	NEPEAN TOWNSHIP
Lot	009
Concession	RF 03
County/District/Municipality	OTTAWA-CARLETON
City/Town/Village	_
Province	ON
Postal Code	n/a
UTM Coordinates	NAD83 — Zone 18 Easting: 441630.00 Northing: 5010126.00
Municipal Plan and Sublot Number	_
Other	

Overburden and Bedrock Materials Interval

Annular Space/Abandonment Sealing Record

Depth Depth Type of Sealant Used Volume From To (Material and Type) Placed

Method of Construction & Well Use

Method of Construction Well Use

Status of Well

Construction Record - Casing

Inside Diameter Open Hole or material Depth From To

Construction Record - Screen

Outside Diameter Material Depth Depth From To

Well Contractor and Well Technician Information

Well Contractor's Licence Number: 7328

Results of Well Yield Testing

After test of well yield,	water was
If pumping discontinue	d, give reason
Pump intake set at	
Pumping Rate	
Duration of Pumping	
Final water level	
If flowing give rate	
Recommended pump d	epth
Recommended pump ra	ate
Well Production	
Disinfected?	

Draw Down & Recovery

Draw Down Time(min)	Draw Down Water level	Recovery Time(min)	Recovery Water level
SWL			
1		1	
2		2	
3		3	
4		4	
5		5	
10		10	
15		15	
20		20	
25		25	
30		30	
40		40	
45		45	
50		50	
60		60	

Water Details

Water Found at Depth Kind

Hole Diameter

Depth From	-	Diameter
From	10	

Audit Number: C35493

Date Well Completed: July 23, 2019

Date Well Record Received by MOE: August 22, 2019

Updated: January 24, 2020

UTM /18 z 414 2 0 8 0 E	31649	en e	15 N	6039
5 R 500915150 N Ontario Water Reso	urces Commission	Act	27 00 PES `	
Elev. 4 R 0131315 WATER WEL		,	TATO WITE	\wedge
Basin 25 County or District Carl 7		and the second second	nede	an
County of District Con. TI RP Lot # 7	Date completed	28	Oct	1965
OOM	iress RR	(day	Detaur	year)
	11 055			
Inside diameter of casing	Static level	Pumping		
Inside diameter of casing	Test-pumping ra			
Total length of casing 66	Pumping level	21'		
Type of screen			. "	
Length of screen	Duration of test p	oumping	7)NO	
Depth to top of screen Diameter of finished hole	Water clear or cle	oudy at end of	test / Coo	
Diameter of finished hole	Recommended p			G.P.M. w ground surface
	with pump setting	ng oiə. C		Record
Well Log		1	Depth(s) at	Kind of water
Overburden and Bedrock Record	From ft.	To ft.	which water(s) found	(fresh, salty, sulphur)
sand	0'	58'	67'	fresh
limestone	58'	65		
gravel	65	6/		
For what purpose(s) is the water to be used?		Location		1/
davry farm			distances of we licate north by	
Is well on upland, in valley or on hillside?	road and	Joi me. The	ficate north by	J. 2011.
Drilling or Boring Firm Capital Water		LO	1	
Dupply				
Address /243 Auron Rd Ollawa 733-0600			2	
Licence Number 1687			o pmo	
Name of Driller or Borer Lucy		. 1.	1500	
Address		- 4	3/10	
Date / Oct 28 1965				
Walter Lavanagh				·
(Signature of Licensed Drilling or Boring Contractor) Form 7 15M-60-4138				7
O W R C COPY			राष्ट्र	.58 762

The Ontario Water Resources Act

WATED WELL

THE WATER RECORD STATE OF THE WATER BACK BROWNER AND STATE BROWNE	Ontario Envir	ronment		/V/A I							
Comparison Com	Ontario			11	152	816	3		R.F	<u> </u>	ل <u>ڌ.وال</u>
A 3 Mold Shoots NOA 270 ox 50 over 100 ox 50 ox 50 over 100 ox 50 ox	COUNTY OF DISTRICT	A		TOWN, VILLAGE	·		CON BLOC	OL 3PC	T CR	144m)	pt 8"
LOG OF OVERBURDEN AND BEDROCK MATERIALS SIZE MISSINCTIONS CEMPAL COLOUR COMMINISTERS OF THE MATERIALS GENERAL COLOUR			2 // 5	2 M A	1 01		// A	0.70	15	PLETED &	"33 94
CONTROL COLOUR CONTROL COLOURS			ING	5 / low	ELEVATIO	ver,	/ \ - / /	A/O			YR
GENERAL COLOUP COMMON AUTHOR. GENERAL COLOUP COLOUP COLOUP COLOUP COLOUP COLOUP COLOUP COLOUP COLOUR COLOUP COLOUP COLOUP COLOUP COLOUP COLOUR COLOUP COLOUR COLO		M 10 12	17 18	1 24 21	261_1		30 31				47
GENERAL COLORS CONCERNATION CONTROL OF THE COLORS OF THE C		· · · · · · · · · · · · · · · · · · ·	OG OF OVERBURDEN A	AND BEDRO	OCK MATI	ERIALS	ISEE INSTR	UCTIONS		DEPTH	- FEET
The state of the s	GENERAL COLOUR		OTHER MATE	RIALS			GENERAL D	ESCRIPTION			
The state of the s			4								20
Grey Sandolos white layers /50 223 A	grey	Clay	Slove							0	メユ
Grey Sandolos white layers /50 223 A	7 0	1 /2								22	31
The property of the property o	grey	rangean	grave						· · · · · · · · · · · · · · · · · · ·	22	J(
The state of the s	01.04	l'investe :				<u>-</u>				3/	1.50
Sale	77	MINDOM									, 0
1	an Pen	sandstore	white la	UND						150	223
A	9		0								
A											
1											
A											
MATER RECORD St. CASING & OPEN HOLE RECORD WATER FOOD St. CASING & OPEN HOLE RECORD WATER FOOD St. CASING & OPEN HOLE RECORD WATER FOOD St. CASING & OPEN HOLE RECORD ST. CASING & OPE											
WATER FOUND SALES OF WATER LEVELS DURING ALL FROM ROAD AND LIST OF WELL FRO	1 2 10	14 15 1 1 1 1 1 1 1 1 1 1 1 1 1 1 1 1 1	51 CASING 9 O	DEAL HOLE	DECORD.		SIZE S) OF	OPENING 3	65 1-33 DIAME	TER 34-38	
SO	WATER FOUND		INSIDE	WALL	DEPTH - FEET	111	Y WATERIAL	AND TYPE			FEET
State	10-13	A MINEDALS	INCHES 10-51	INCHES F	a⊖M to	19	<u>ا</u> ك	AND TIPE			
Total	75-18 1	FRESH 3 DSULPHUR 4 DMINERALS	2 GALVANIZED 3 GONCRETE 4 GOPEN HOLE 5 DELASTIC	188 6	$\begin{vmatrix} 3 \end{vmatrix}$	5 [61	PLUGGING	& SEAL	ING RECO	RD
SALTY 6 GALS 1 PRESH 3 GALS 1 1 1 1 1 1 1 1 1	20-23	FRESH 3 DSULPHUR	17-18 1			20-23		м	ATERIAL AND		
SALTY 6 GAS CONTINUE CONTIN	25.20	FRESH 3 DSULPHUR	3 □ CONCRETE 4 □ □ OPEN HOLE 5 □ PLASTIC	5	10				emen	t grail	d
STATIC SALIVE S	30.13	GAS 3 SILIPHUR 34 10	2 □ GALVANIZED 3 □ CONCRETE			27.30					
STATIC WATER LEVEL 15 WATER LEVELS DURING 1 PUMPING LEVEL PRIOR 1 PRIOR 1 POR MINO 1 PRIOR 1 POR MINO 1 PRIOR 1 POR MINO 1 PRIOR 1 PRIOR 1 POR MINO 1 PRIOR 1		SALTY 6 GAS	5 PLASTIC								
STATIC LEVEL SUPPLY STATIC LEVEL WATER LEVEL SUPING STATIC LEVEL PROOF PUMPING LEVEL PROOF PUMPING 1		16) / 15-16) 17-18			LOC	ATION O	F WEL	L	
FINAL STATUS OF WELL STATUS OF WELL WATER SUPPLY SHALLOW STORMENOED SETTING	LEVEL	END OF WATER L	T DIPING	UMPING						FROM ROAD A	ND
FINAL STATUS OF WELL STATUS OF WELL WATER SUPPLY SHALLOW STORMENOED SETTING	TES!	190 11 20-21									1
FINAL STATUS OF WELL STATUS OF WORKINISHED OF WORKINISHED OF WORK STATUS OF WORKINISHED OF WORKINISHED OF WORK STATUS OF WORKINISHED OF WORK STATUS OF WORKINISHED OF WORK STATUS OF WORKINISHED OF WORK OF WORKINISHED OF WORK O	Z IF FLOWING	, - reci / rec									//.
FINAL STATUS OF WELL STATUS OF WORKINISHED OF WORKINISHED OF WORK STATUS OF WORKINISHED OF WORKINISHED OF WORK STATUS OF WORKINISHED OF WORK STATUS OF WORKINISHED OF WORK STATUS OF WORKINISHED OF WORK OF WORKINISHED OF WORK O	RECOMMENDED PUN		FEET								
STATUS OF WELL 2 OBSERVATION WELL GABANDONED POOR QUALITY 3 TEST HOLE 7 UNFINISHED 4 RECHARGE WELL DEWATERING SS-56 1 DOMESTIC S COMMERCIAL 2 STOCK G MUNICIPAL 3 IRRIGATION 7 PUBLIC SUPPLY USE INDUSTRIAL GOOLING OR AIR CONDITIONING OTHER 9 NOT USED	☐ SHALLOW		, , , , , , , , , , , , , , , , , , , ,	GPM GPM							
STATUS OF WELL 2 OBSERVATION WELL GABANDONED POOR QUALITY 3 TEST HOLE 7 UNFINISHED 4 RECHARGE WELL DEWATERING SS-56 1 DOMESTIC S COMMERCIAL 2 STOCK G MUNICIPAL 3 IRRIGATION 7 PUBLIC SUPPLY USE INDUSTRIAL GOOLING OR AIR CONDITIONING OTHER 9 NOT USED		38 1 5-5						-21n			
WATER Grant Grant	STATUS	2 OBSERVATION WEL	L # 🗍 ABANDONED POOR Q					A		1 /	
WATER Grant Grant	1								Gree	n burk Pl	
OTHER ONOT USED	WATER	2. STOCK 3 IRRIGATION	MUNICIPAL PUBLIC SUPPLY					toka		IXV.	
57 CABLE TOOL BORING	USE							Ì			
METHOD 2 GROTARY (CONVENTIONAL) 7 G DIAMOND	METHOD	CABLE TOOL	6 D BORING	gerð.				RIII	n,	····	
OF 3 ROTARY (REVERSE) DIETTING	OF	ON 4 D ROTARY (REVERSE) F 🔲 JETTING					Wensdala.	KI	10	7 1 7 7
5 WAIR PERCUSSION DIGGING OTHER DRILLERS REMARKS		5 MAIR PERCUSSION				REMARKS	. 1				
LUPSNYCE MUMBER > SOURCE OF A A OFF OF 400%	$\mathbf{I} \cdot \mathbf{I} \mathbf{G} \mathbf{G} \cdot \mathbf{n}_{A}$	ains Will			SOURCE		3	644			63-68 60
ADDRESS SIGNATURE OF TECHNICIAN CONTRACTOR SUBMISSION DATE	ADDRESS ADDRESS	326 Rich	mond () 1A		w	F INSPECTIO	N	INSPECTOR			
NAME OF WELL TECHNICIAN WELL TECHNICIAN'S LITTINGE NUMBER	NAME OF WELL	L TECHNICIAN	WELL	TECHNICIAN'S	T REMARK	(S					
SIGNATURE OF TECHNICIAN CONTRACTOR SUBMISSION DATE DAY 15 NO 8 YEAR	SIGNATURE	TECHNICIAN CONTRACTOR			FFIC						
MINISTRY OF THE ENVIRONMENT COPY SUBMISSION DATE DAY 15 MO 8 YR 14 FORM NO. 0506 (11/86) FORM S	MINISTRY	OF THE ENVIRONM	DAY 13 MO	YR!		<u> </u>	-		FO	RM NO. 0506 (11/86) FORM 9

Ontario	Ministry of the Envi		g No. (Place Sticker a	nd/or Print Below)		M	/ell R	cord!
Measurements recorded			NA		Regulation	1 903 Ontario W Page		ources Act
Well Owner's Inform	nation Last Name / 0							
ASIL CO	ONTRAC	TORS		E-mail Address			_	Constructed ell Owner
Mailing Address (Street N	lumber/Name)	JE, Box	Aunicipality	Province CODE	Postal Code	Teléphone	No. (inc.	area code)
Well Location								440
Address of Well Location	AMEFLON	JER STRE	ownship NE	PEAN	Lot	Concession	on C	
County/District/Municipali	APIET		city/Town/Village	PEAN		Province Ontario	Postal	Code
UTM Coordinates Zone	Easting No	ا حسما ا	Aunicipal Plan and Subl	ot-Number	1/5	Other		
NAD 8 3 U 6 4 4 4 4 4 4 4 4 4			rd (see instructions on the	back of this form)	[60]			
General Colour M	Most Common Material	Oth	er Materials	Gener	ral Description		From	th (m/t) To
	5" Ne	-11 Abo	ndon me	not (Du	illed)	<u>0'</u>	19.
						AVAILABLE TO THE PARTY OF THE P		
ACI DO	# 4n7	0441=	k					
CIN EX	CHURTE	2, 2/ W	./(~					
Depth Set at (m/ft)	Annular Type of Sea		Volume Placed	After test of well yield, \		Il Yield Testing		ecoverv
From To	(Material an		(m³/ft³)	☐ Clear and sand fr		Time Water Lev		Water Level (m/ft)
19, 0,	Hoeric	8	36005	If pumping discontinue	d, give reason:	Static Level		/
						1	1	
				Pump intake set at (m	n/ft)	2	2	
Method of Const	ruction	Well Us	ė	Pumping rate (I/min / (ЭРМ)	3	3	
Rotary (Conventional)	☐ Diamond ☐ Pub ☐ Jetting ☐ Dor	nestic Municipa	al Dewatering	Duration of pumping		5	5	
Boring	□ Driving □ Live □ Digging □ Imig	ation Cooling	e	hrs + m Final water level end of	nin Fpumping <i>(m/fi)</i>	10	10	
Air percussion Other, specify		ustrial er, <i>specify</i>		If flowing give rate (I/m	nin / GBM)	15	15	
Constr	ruction Record - Cas	ing Depth (m/fi)	Status of Well	Recommended pump		20	20	
Diameter (Galvanized, F (cm/in) Concrete, Plas	ibreglass, Thickness	From To	Replacement Well		-	25	25	***************************************
			Recharge Well Dewatering Well	Recommended oump	rate	30	30	
			Observation and/or Monitoring Hole	Well production (I/min	/ GPM)	40	40	
			Alteration (Construction)	Dismieuted?		50	50	WIII
Cons	truction Record - Scre		☐ Abandoned, Insufficient Supply	Yes No	Man of We	60 II Location	60	
Outside Diameter (Plastic, Galvan	ial Surviv	Depth (m/ft)	Abandoned, Poor Water Quality Abandoned, other,	Please provide a map l			back.	
(cm/in) (Flasuc, Galvani	izeu, Glesar)	From To	specify air	etion				
		(Sub	Other, specify	& Black fameflo		1 - a (d	H	ive
	Water Details		ole Diameter		Dur			
Water found at Depth Kin (m/ft) ☐ Gas ☐		Untested Dept	h (m/ft) Diameter To (cm/in)	0.	-1/5	Taco'		
Water found at Depth Kin		Untested		of Dlack	- C	V _		
Water found at Depth Kin	id of Water: Fresh	Untested		fameflo	Wer L)	
(m/ft) ☐ Gas ☐ Well (Other, specify Contractor and Well	Technician Informat	ìon	Str	eer	50°		
Business Name of Well Co	ntractor RILL INC	2 Can Well	Contractor's Licence No.		•			
Business Address (Street N		O Mui	nicipality	Comments:	Validition 0.00			
		E-mail Address	17					feb.
Bus.Telephone No. (inc. area	A P PO 2 code) Name of Well To	echnician (Last Name, I	First _, Name)	Well owner's Date Painformation package	ckage Delivered	Minis Audit No.	stry Use アクマ	Only 7クに1
611388	170 des	soulniers	Kos 1	delivered	ork Completed	/ 	San Carrie	1 CUL
	Signature of Technician	and/or Contractor Date		X _{No} Do	47011	3 Received	APR 1	9 2017
0506E (2014/11)	; t		Ministry's Copy			© Queen	s Printer for	Ontario, 2014
•								

Ontario Ministry of the Environment and Climate Change	Well Tag No. (Place Sticker and/or Print Below)	Well Record Regulation 903 Ontario Water Resources Act
Measurements recorded in: 🎇 Metric 🔲 Imperial		Page of
Well Owner's Information First Name / Organization	nC/ mailAddres	S Well Constructed
Mailing Address (Street Number/Name)	Municipality Province	Postal Code,Telephone No. (inc. area code)
100 CITIGATE DE	OTTANA ON	KILKE GISYIC FEI
Well Location Address of Well Location (Street Number/Name)	A Township WEPEAN	Lot Concession
County/District/Municipality	City/Town/Village	Province Postal Code
UTM Coordinates Zone , Easting , Northing	Municipal Plan and Sublot Number	Ontario Other
NAD 8 3 - ACT PUBLISHED Overburden and Bedrock Materials/Abandonment Se		ÖLÜNDS FONTEZ
General Colour Most Common Material		eneral Description Depth (<i>m/ft</i>) From To
Will MA. STATIC LARGE	G5 (Easting) GB(N	They). DOTH
(mm) (m)/EVEZ	V	\sqrt{m}
354 50mm 9.80	18442712 5009	593 00-13.10
115. 50m 350	18442059 5009	629 0.0-10.20
1415 50m 14t.	10 44680 200	1631 00 7.60
73-15 50 mm 3,20	1844700 300	1795 00-7.60
410 00	1011000 80	
Annular Space Depth Set at (m/ft) Type of Sealant Used	Volume Placed After test of well yi	Results of Well Yield Testing
From To (Material and Type)	(m³/ft³) ☐ Chear and sar	nd free Time Water Level Time Water Level
Seasone HOLEPLUG BOTA	If pumping discont	Statio
Csay:		1 1
	Pump intake set al	
Method of Construction ☐ Cable Tool ☐ Diamond ☐ Public	Well Use Pumping rate (Vmir	3 3 4 4 4
☐ Cable Tool ☐ Diamond ☐ Public ☐ Rotary (Conventional) ☐ Jetting ☐ Domestic ☐ Rotary (Reverse) ☐ Driving ☐ Livestock	Commercial Not used Duration of pumpir ☐ Municipal Dewatering hrs + ☐ Test Hole Monitoring	
☐ Boring ☐ Digging ☐ Irrigation ☐ Air percussion ☐ Industrial	Cooling & Air Conditioning Final water level er	nd of pumping (mg/s)
Other, specify Other, specify	If flowing give rate	Wmin / GPNn 15 15
Construction Record - Casing Inside Open Hole OR Material Wall Dept		mp septh (m/ft) 20 20
Diameter (Galvanized, Fibreglass, Com/in) Concrete, Plastic, Steel) (cm/in) From	To Replacement Well Recommended po	25 25
Im Ple ale	Recharge Well Dewatering Well (I/min / GPM)	30 30 40 40
	Observation and/or Monitoring Hole Alteration Well production (Vr.	nin / GPM) 50 50
	(Construction) Disinfected? Abandoned, Ves No	60 60
Construction Record - Screen	Insufficient Supply Abandoned, Poor	Map of Well Location
Sutside Material Depth Diameter (cm/in) (Plastic Galvanized, Steel) Slot No.	Water Quality To Water Quality Please provide a Abandoned, other,	map below following instructions on the back.
	Construction	6 1 1 1 0 1 0 W W
	Other specify	Numps tone
Water Details Water found at Depth Kind of Water: ☐ Fresh ☐ Uptested	Hole Diameter Depth (m/ft) Diameter	- Jubalivision
(m/it) Gas Other, specify Water found at Depth Kind of Water. Fresh Untested	From To (cm/in)	1315 NK 13
(m/ft) Gas Other, specify		
Water found at bepth Kind of Water: ☐ Fresh ☐ Untested (m/ft) ☐ Gas ☐ Other, specify		一一
Well Contractor and Well Technicia Business Name of Well Contractor	n Information Well-Contractor's Licence No.	
STANTOP DRIVING /NC Bysiness Address (Street Number/Name)	Municipality Comments: Rate	W AND
Province Postal Gode Business E-mail Add	19 PAKENHAM	BALLER P
ON KUNZXO Steinbo. a		te Package Delivered Ministry Use Only
Bus telephone No. (inc. see code) Name of Well Technician (I	ast Name First Name) information package delivered	Y Y N M D D Audit No. Z252129
Well Technician's Licence No. Signature of Technician and the	Date Submitted Yes Da	te Work Completed SEP 1 0 2019 Received
0506E (2014/11)	Ministry's Copy	© Queen's Printer for Ontario, 2014

Mandy Witteman

From: Public Information Services < publicinformationservices@tssa.org>

Sent: February 19, 2021 1:46 PM

To: Mandy Witteman

Subject: RE: Search records request (PE5176)

Follow Up Flag: Follow up Flag Status: Flagged

Good afternoon,

Thank you for your request for confirmation of public information.

We confirm that there are no records in our database of any fuel storage tanks at the subject addresses.

For a further search in our archives please complete our release of public information form found at https://www.tssa.org/en/about-tssa/release-of-public-information.aspx?mid=392 and email the completed form to publicinformationservices@tssa.org or through mail along with a fee of \$56.50 (including HST) per location. The fee is payable with credit card (Visa or MasterCard) or with a Cheque made payable to TSSA.

Although TSSA believes the information provided pursuant to your request is accurate, please note that TSSA does not warrant this information in any way whatsoever.

Thanks,



Sherees Thompson | Public Information Agent

Facilities
345 Carlingview Drive
Toronto, Ontario M9W 6N9

Tel: +1-416-734-3363 | Fax: +1-416-231-6183 | E-Mail: sthompson@tssa.org

www.tssa.org







From: Mandy Witteman < MWitteman@Patersongroup.ca>

Sent: February 19, 2021 12:13 PM

To: Public Information Services <publicinformationservices@tssa.org>

Subject: Search records request (PE5176)

[CAUTION]: This email originated outside the organisation.

Please do not click links or open attachments unless you recognise the source of this email and know the content is safe.

Good Morning

Could you please complete a search of your records for underground/aboveground storage tanks, historical spills or other incidents/infractions for the following addresses in Ottawa, ON:

Greenbank Road: 3718 Dondonald Drive: 670, 675 Borrisokane Rd; 3809, 3713

Thank you

Cheers,

Mandy Witteman, B.Eng., M.A.Sc.

patersongroup

solution oriented engineering over 60 years servicing our clients

154 Colonnade Road South Ottawa, Ontario, K2E 7J5 Tel: (613) 226-7381 Ext. 339

Cell: (403) 921-1157

This electronic message and any attached documents are intended only for the named recipients. This communication from the Technical Standards and Safety Authority may contain information that is privileged, confidential or otherwise protected from disclosure and it must not be disclosed, copied, forwarded or distributed without authorization. If you have received this message in error, please notify the sender immediately and delete the original message.

	Office Use Only	
Application Number:	Ward Number:	Application Received: (dd/mm/yyyy):
Client Service Centre Staff:		Fee Received: \$



Historic Land Use Inventory

Application Form

Notice of Public Record

All information and materials required in support of your application shall be made available to the public, as indicated by Section 1.0.1 of *The Planning Act*, R.S.O. 1990, C.P.13.

Municipal Freedom of Information and Protection Act

Personal information on this form is collected under the authority the *Planning Act*, RSO 1990, c. P. 13 and will be used to process this application. Questions about this collection may be directed by mail to Manager, Business Support Services, Planning Infrastructure and Economic Development Department, 110 Laurier Avenue West, Ottawa, K1P 1J1, or by phone at (613) 580-2424, ext. 24075

PE5176

	Background Information
*Site Address or Location:	3718 Greenbaule Rd, Ottana ON *Mandatory Field
Applicant/Agent l	nformation:
Name:	Manoly Witteman
Mailing Address:	154 Colonnade Rds, Ottawa On
Telephone:	(613)226-738/ Email Address: mwitteman@patersongroup.ca
Registered Proper	ty Owner Information: Same as above
Name:	Ms. Mina Rassa (Mattarny Homes)
Mailing Address:	100-50 Hines Rd, Ottark ON
Telephone:	68)226-738/ Email Address: mina rassa matany corp-com

Site Details

Legal Description and PIN:	
What is the land currently used for?	racant land.
Lot frontage:	m Lot depth: m Lot area: m²
OR Lot a	area: (irregular lot) 4,590 m²
Does the site	have Full Municipal Services: C Yes No
	Required Fees
	to visit the Historic Land Use Inventory website ees must be paid in full at the time of application submission.
Planning Fee	\$128.00
	Submittal Requirements

- 1. Consent to Disclose Information: Consultants and other third parties may make requests for information on behalf of an individual or corporation. However, if the requester is not the owner of the property, the requester must provide the City of Ottawa with a 'consent to disclose information' letter, signed by the property owner. This will authorize the City of Ottawa to release any relevant information about the property or its owner(s) to the requester. Consent for disclosure is required in the event that personal information or proprietary company information is found concerning the property and its owner. All consents must clearly indicate the name of the property owner as well as the name of the requester, and must be signed and dated.
- 2. Disclaimer: Requesters must read and understand the conditions included in the attached disclaimer and submit a signed disclaimer to the City of Ottawa's Planning, Infrastructure and Economic Development Department. This disclaimer is related to the Historic Land Use Inventory and must be received by the City of Ottawa, signed and dated by the requestor, before the process can begin.
- 3. A site plan or key plan of the property, its location and particular features.
- 4. Any significant dates or time frames that you would like researched.

The following are required to be submitted with this application:

Disclaimer For use with HLUI Database

CITY OF OTTAWA ("the City") is the owner of the Historical Land Use Inventory ("HLUI"), a database of information on the type and location of land uses within the geographic area of Ottawa, which had or have the potential to cause contamination in soil, groundwater or surface water.

The City, in providing information from the HLUI, to Mandy Willeman (re: Patersongroup)

- The HLUI may contain erroneous information given that such records and sources of information may be flawed. Changes in
 municipal addresses over time may have introduced error in such records and sources of information. The City is not responsible
 for any errors or omissions in the HLUI and reserves the right to change and update the HLUI without further notice. The City
 does not, however, make any commitment to update the HLUI. Accordingly, all information from the HLUI is provided on an "as
 is" basis with no representation or warranty by the City with respect to the information's accuracy or exhaustiveness in
 responding to the request.
- 2. City staff will perform a search of the HLUI based on the information given by the Requester. City staff will make every effort to be accurate, however, the City does not provide an assurance, guarantee, warranty, representation (express or implied), as to the availability, accuracy, completeness or currency of information which will be provided to the Requester. The HLUI in no way confirms the presence or absence of contamination or pollution of any kind. The information provided by the City to the Requester is provided on the assumption that it will not be relied upon by any person whatsoever. The City denies all liability to any such persons attempting to rely on any information provided from the HLUI database.
- 3. The City, its employees, servants, agents, boards, officials or contractors take no responsibility for any actions, claims, losses, liability, judgments, demands, expenses, costs, damages or harm suffered by any person whatsoever including negligence in compiling or disseminating information in the HLUI.
- 4. Copyright is reserved to the City.
- 5. Any use of the information provided from the HLUI which a third party makes, or any reliance on or decisions to be based on it, are the responsibilities of such third parties. The City, its employees, servants, agents, boards, officials or contractors accept no responsibility for any damages, if any, suffered by a third party as a result of decisions made as a result of an information search of the HLUI.
- 6. Any use of this service by the Requestor indicates an acknowledgement, acceptance and limits of this disclaimer.
- 7. All information collected under this request and all records provided in response to this request are subject to the provisions of the Municipal Freedom of Information and Protection of Privacy Act, R.S.O. 1990, c. M.56, as amended.

Signed

Dated (dd/mm/yyyy):

Per: N

(Please print name)

E

LANGE CONSULTANT

patersongroup

Consulting Engineers

154 Colonnade Road South

Ottawa, Ontario Canada, K2E 7J5

Tel: (613) 226-7381

Fax: (613) 226-6344

February 2, 2021 File: PE5176-HLUI

City of Ottawa 110 Laurier Avenue W Ottawa, Ontario K1P 1J1

Subject:

Authorization Letter, HLUI Search Phase I-Environmental Site Assessment 3718 Greenbank Road, Ottawa ON Geotechnical Engineering Environmental Engineering Hydrogeology Geological Engineering Materials Testing Building Science Archaeological Services

www.patersongroup.ca

Dear Sir,

Please consider this letter as confirmation that Paterson Group has been retained to conduct a Phase I-Environmental Site Assessment at the aforementioned property.

With this letter, the property owner authorizes the City of Ottawa and other regulatory bodies to release, to Paterson Group, information requested for the purpose of completing an environmental assessment of the property.

Name of Company/Property Owner:	Mattamy (Half Moon Bay 3) Limited
Name of Representative	Mina Rassa
Signature of Representative	Mina Rassa
Date	02-Feb-2021



Project Property: PE5176 - Western part of 3718 Greenbank

Rd, Ottawa ON

PE5176 - Western part of 3718 Greenbank

Rd, Ottawa ON

ottawa ON K2C 3H2

Project No: 31905

Report Type: Standard Report
Order No: 21020200170

Requested by: Paterson Group Inc.

Date Completed: February 5, 2021

Table of Contents

Table of Contents	2
Executive Summary	
Executive Summary: Report Summary	
Executive Summary: Site Report Summary - Project Property	
Executive Summary: Site Report Summary - Surrounding Properties	7
Executive Summary: Summary By Data Source	8
Map	9
Aerial	
Topographic Map	
Detail Report	12
Unplottable Summary	16
Unplottable Report	17
Appendix: Database Descriptions	
Definitions	37

Notice: IMPORTANT LIMITATIONS and YOUR LIABILITY

Reliance on information in Report: This report DOES NOT replace a full Phase I Environmental Site Assessment but is solely intended to be used as a database review of environmental records.

License for use of information in Report: No page of this report can be used without this cover page, this notice and the project property identifier. The information in Report(s) may not be modified or re-sold.

Your Liability for misuse: Using this Service and/or its reports in a manner contrary to this Notice or your agreement will be in breach of copyright and contract and ERIS may obtain damages for such mis-use, including damages caused to third parties, and gives ERIS the right to terminate your account, rescind your license to any previous reports and to bar you from future use of the Service.

No warranty of Accuracy or Liability for ERIS: The information contained in this report has been produced by ERIS Information Limited Partnership ("ERIS") using various sources of information, including information provided by Federal and Provincial government departments. The report applies only to the address and up to the date specified on the cover of this report, and any alterations or deviation from this description will require a new report. This report and the data contained herein does not purport to be and does not constitute a guarantee of the accuracy of the information contained herein and does not constitute a legal opinion nor medical advice. Although ERIS has endeavored to present you with information that is accurate, ERIS disclaims, any and all liability for any errors, omissions, or inaccuracies in such information and data, whether attributable to inadvertence, negligence or otherwise, and for any consequences arising therefrom. Liability on the part of ERIS is limited to the monetary value paid for this report.

Trademark and Copyright: You may not use the ERIS trademarks or attribute any work to ERIS other than as outlined above. This Service and Report (s) are protected by copyright owned by ERIS Information Limited Partnership. Copyright in data used in the Service or Report(s) (the "Data") is owned by ERIS or its licensors. The Service, Report(s) and Data may not be copied or reproduced in whole or in any substantial part without prior written consent of ERIS.

Executive Summary

Property Information:

Project Property: PE5176 - Western part of 3718 Greenbank Rd, Ottawa ON

PE5176 - Western part of 3718 Greenbank Rd, Ottawa ON ottawa ON K2C 3H2

Order No: 21020200170

Project No: 31905

Coordinates:

 Latitude:
 45.2399589

 Longitude:
 -75.7416634

 UTM Northing:
 5,009,874.88

 UTM Easting:
 441,790.09

UTM Zone: 18T

Elevation: 343 FT

104.54 M

Order Information:

Order No: 21020200170

Date Requested: February 2, 2021

Requested by: Paterson Group Inc.

Report Type: Standard Report

Historical/Products:

Executive Summary: Report Summary

Database	Name	Searched	Project Property	Within 0.25 km	Total
AAGR	Abandoned Aggregate Inventory	Υ	0	0	0
AGR	Aggregate Inventory	Υ	0	0	0
AMIS	Abandoned Mine Information System	Υ	0	0	0
ANDR	Anderson's Waste Disposal Sites	Υ	0	0	0
AST	Aboveground Storage Tanks	Υ	0	0	0
AUWR	Automobile Wrecking & Supplies	Υ	0	0	0
BORE	Borehole	Y	0	0	0
CA	Certificates of Approval	Υ	0	0	0
CDRY	Dry Cleaning Facilities	Υ	0	0	0
CFOT	Commercial Fuel Oil Tanks	Υ	0	0	0
CHEM	Chemical Manufacturers and Distributors	Υ	0	0	0
СНМ	Chemical Register	Υ	0	0	0
CNG	Compressed Natural Gas Stations	Υ	0	0	0
COAL	Inventory of Coal Gasification Plants and Coal Tar Sites	Υ	0	0	0
CONV	Compliance and Convictions	Υ	0	0	0
CPU	Certificates of Property Use	Υ	0	0	0
DRL	Drill Hole Database	Υ	0	0	0
DTNK	Delisted Fuel Tanks	Y	0	0	0
EASR	Environmental Activity and Sector Registry	Υ	0	0	0
EBR	Environmental Registry	Y	0	0	0
ECA	Environmental Compliance Approval	Υ	0	0	0
EEM	Environmental Effects Monitoring	Y	0	0	0
EHS	ERIS Historical Searches	Υ	0	0	0
EIIS	Environmental Issues Inventory System	Y	0	0	0
EMHE	Emergency Management Historical Event	Y	0	0	0
EPAR	Environmental Penalty Annual Report	Y	0	0	0
EXP	List of Expired Fuels Safety Facilities	Υ	0	0	0
FCON	Federal Convictions	Υ	0	0	0
FCS	Contaminated Sites on Federal Land	Υ	0	0	0
FOFT	Fisheries & Oceans Fuel Tanks	Υ	0	0	0
FRST	Federal Identification Registry for Storage Tank Systems (FIRSTS)	Y	0	0	0
FST	Fuel Storage Tank	Y	0	0	0
FSTH	Fuel Storage Tank - Historic	Y	0	0	0
GEN	Ontario Regulation 347 Waste Generators Summary	Y	0	0	0
GHG	Greenhouse Gas Emissions from Large Facilities	Y	0	0	0
HINC	TSSA Historic Incidents	Υ	0	0	0

Database	Name	Searched	Project Property	Within 0.25 km	Total
IAFT	Indian & Northern Affairs Fuel Tanks	Υ	0	0	0
INC	Fuel Oil Spills and Leaks	Υ	0	0	0
LIMO	Landfill Inventory Management Ontario	Υ	0	0	0
MINE	Canadian Mine Locations	Υ	0	0	0
MNR	Mineral Occurrences	Υ	0	0	0
NATE	National Analysis of Trends in Emergencies System	Y	0	0	0
NCPL	(NATES) Non-Compliance Reports	Υ	0	0	0
NDFT	National Defense & Canadian Forces Fuel Tanks	Υ	0	0	0
NDSP	National Defense & Canadian Forces Spills	Υ	0	0	0
NDWD	National Defence & Canadian Forces Waste Disposal	Υ	0	0	0
NEBI	Sites National Energy Board Pipeline Incidents	Υ	0	0	0
NEBP	National Energy Board Wells	Υ	0	0	0
NEES	National Environmental Emergencies System (NEES)	Υ	0	0	0
NPCB	National PCB Inventory	Υ	0	0	0
NPRI	National Pollutant Release Inventory	Υ	0	0	0
OGWE	Oil and Gas Wells	Υ	0	0	0
OOGW	Ontario Oil and Gas Wells	Υ	0	0	0
OPCB	Inventory of PCB Storage Sites	Υ	0	0	0
ORD	Orders	Υ	0	0	0
PAP	Canadian Pulp and Paper	Υ	0	0	0
PCFT	Parks Canada Fuel Storage Tanks	Υ	0	0	0
PES	Pesticide Register	Υ	0	0	0
PINC	Pipeline Incidents	Υ	0	0	0
PRT	Private and Retail Fuel Storage Tanks	Υ	0	0	0
PTTW	Permit to Take Water	Y	0	0	0
REC	Ontario Regulation 347 Waste Receivers Summary	Y	0	0	0
RSC	Record of Site Condition	Υ	0	0	0
RST	Retail Fuel Storage Tanks	Υ	0	0	0
SCT	Scott's Manufacturing Directory	Υ	0	0	0
SPL	Ontario Spills	Υ	0	0	0
SRDS	Wastewater Discharger Registration Database	Υ	0	0	0
TANK	Anderson's Storage Tanks	Υ	0	0	0
TCFT	Transport Canada Fuel Storage Tanks	Υ	0	0	0
VAR	Variances for Abandonment of Underground Storage Tanks	Y	0	0	0
WDS	Waste Disposal Sites - MOE CA Inventory	Y	0	0	0
WDSH	Waste Disposal Sites - MOE 1991 Historical Approval Inventory	Y	0	0	0
WWIS	Water Well Information System	Υ	0	1	1
		Total:	0	1	1

Executive Summary: Site Report Summary - Project Property

MapDBCompany/Site NameAddressDir/Dist (m)Elev diffPageKey(m)Number

No records found in the selected databases for the project property.

Executive Summary: Site Report Summary - Surrounding Properties

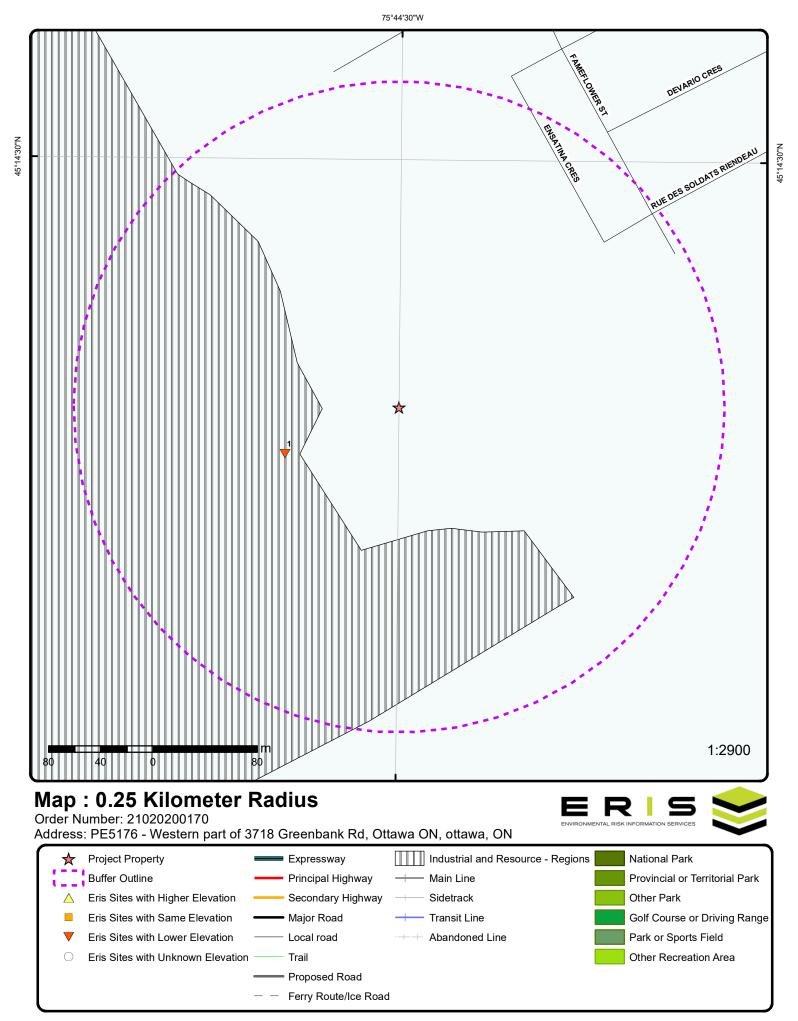
Map Key	DB	Company/Site Name	Address	Dir/Dist (m)	Elev Diff (m)	Page Number
1	WWIS		lot 8 con 3 ON	WSW/94.5	-0.24	<u>12</u>
			Well ID: 1528163			

Executive Summary: Summary By Data Source

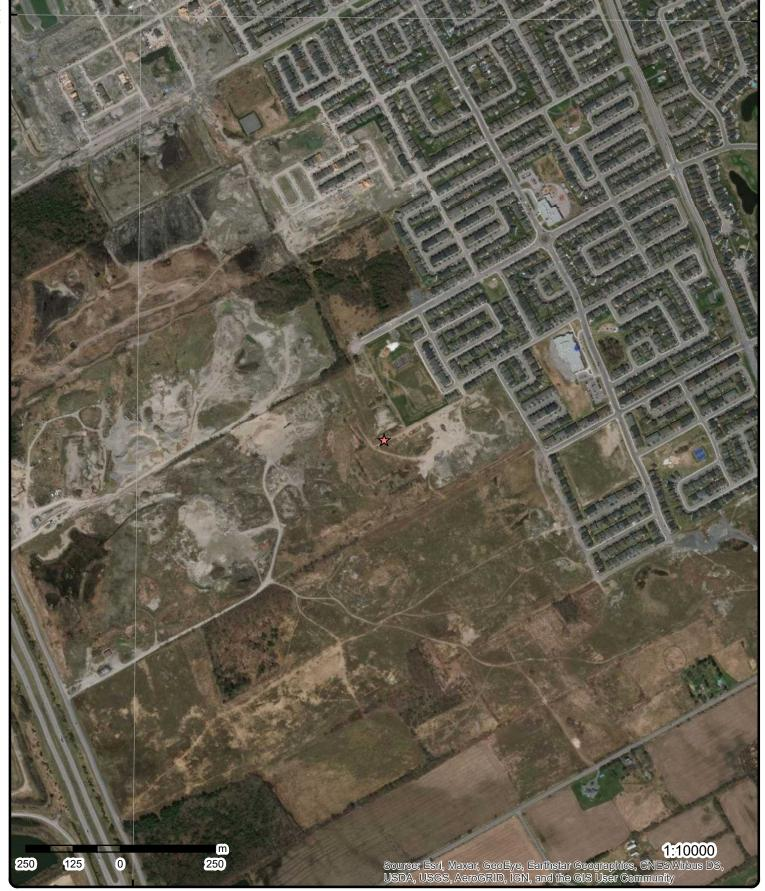
WWIS - Water Well Information System

A search of the WWIS database, dated Apr 30, 2020 has found that there are 1 WWIS site(s) within approximately 0.25 kilometers of the project property.

Lower Elevation	<u>Address</u>	Direction	Distance (m)	Map Key
	lot 8 con 3 ON	WSW	94.47	<u>1</u>
	Well ID: 1528163			



Source: © 2015 DMTI Spatial Inc.

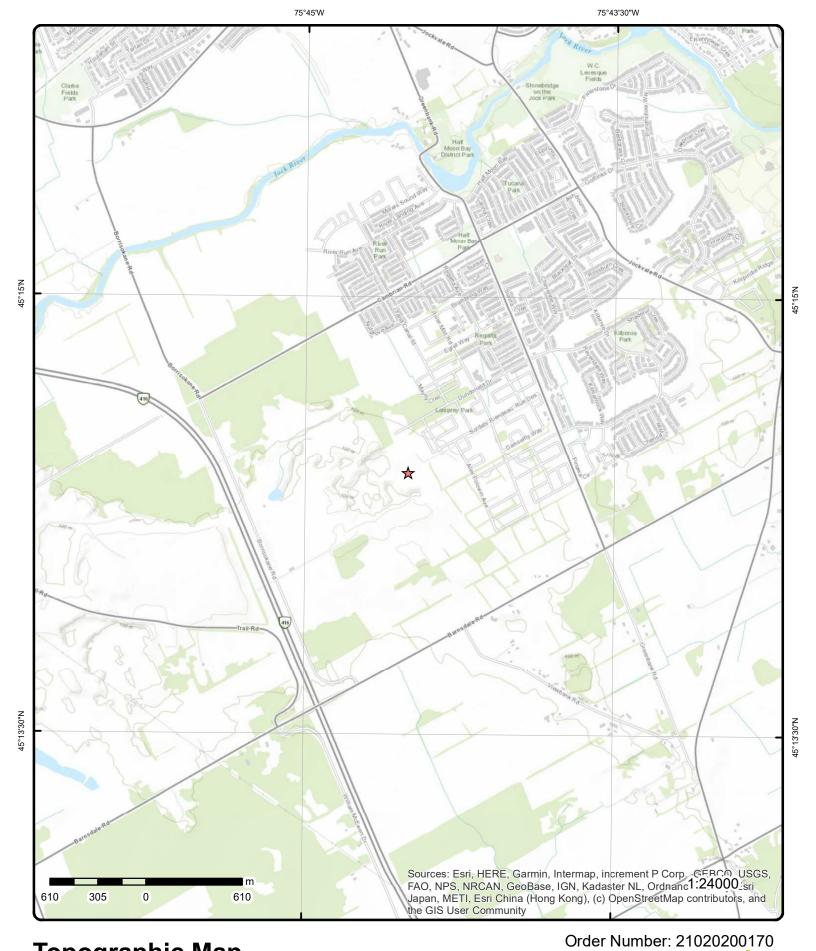


Aerial Year: 2015

Address: PE5176 - Western part of 3718 Greenbank Rd, Ottawa ON, otawa

Order Number: 21020200170





Topographic Map

Address: PE5176 - Western part of 3718 Greenbank Rd, Ottawa ON, Of

© EDIS Inform

© ERIS Information Limited Partnership

Detail Report

Мар Кеу	Number Record		Direction/ Distance (m)	Elev/Diff (m)	Site		DB
1	1 of 1	WS	SW/94.5	104.3 / -0.24	lot 8 con 3 ON		wwis
Well ID: Constructio Primary Wat Sec. Water (Final Well S Water Type: Casing Mate Audit No: Tag: Constructio Elevation (n Elevation Ro Depth to Be Well Depth: Overburden Pump Rate: Static Water	ter Use: Use: Use: Status: Serial: Ser	1528163 Domestic Water Supply 137477			Data Entry Status: Data Src: Date Received: Selected Flag: Abandonment Rec: Contractor: Form Version: Owner: Street Name: County: Municipality: Site Info: Lot: Concession: Concession Name: Easting NAD83: Northing NAD83: Zone:	1 11/6/1994 Yes 3644 1 OTTAWA NEPEAN TOWNSHIP 008 03 RF	
Depth to Be Well Depth: Overburden Pump Rate:	drock: /Bedrock: r Level: N):				Lot: Concession: Concession Name: Easting NAD83:	03	

https://d2khazk8e83rdv.cloudfront.net/moe_mapping/downloads/2Water/Wells_pdfs/152\1528163.pdf

Order No: 21020200170

Bore Hole Information

PDF URL (Map):

Bore Hole ID: 10049702 107.440612 Elevation: DP2BR: 31 Elevrc: Spatial Status: Zone: 18 Code OB: East83: 441702.7 Bedrock 5009839 Code OB Desc: North83: Org CS:

Open Hole: Cluster Kind:

UTMRC: Date Completed: 8/15/1994 UTMRC Desc: unknown UTM Remarks: **Location Method:**

Elevrc Desc: Location Source Date:

Improvement Location Source: Improvement Location Method: Source Revision Comment:

Supplier Comment:

Overburden and Bedrock

Materials Interval

931068795 Formation ID: Layer: 4 2 Color: General Color: **GREY** Mat1: 18

SANDSTONE Most Common Material:

Mat2:

Map Key Number of Direction/ Elev/Diff Site DB
Records Distance (m) (m)

Mat2 Desc: LAYERED

Mat3: Mat3 Desc:

Formation Top Depth: 150
Formation End Depth: 223
Formation End Depth UOM: ft

Overburden and Bedrock

Materials Interval

Formation ID: 931068793

 Layer:
 2

 Color:
 2

 General Color:
 GREY

 Mat1:
 14

Most Common Material: HARDPAN Mat2: 11
Mat2 Desc: GRAVEL

Mat2 Desc: Mat3: Mat3 Desc:

Formation Top Depth: 22
Formation End Depth: 31
Formation End Depth UOM: ft

Overburden and Bedrock

Materials Interval

Formation ID: 931068792

 Layer:
 1

 Color:
 2

 General Color:
 GREY

 Mat1:
 05

 Most Common Material:
 CLAY

 Mat2:
 12

 Mat2 Desc:
 STONES

Mat3: Mat3 Desc:

Formation Top Depth: 0
Formation End Depth: 22
Formation End Depth UOM: ft

Overburden and Bedrock

Materials Interval

 Formation ID:
 931068794

 Layer:
 3

 Color:
 2

 General Color:
 GREY

General Color: GREY Mat1: 15

Most Common Material: LIMESTONE

Mat2: Mat2 Desc: Mat3: Mat3 Desc:

Formation Top Depth: 31
Formation End Depth: 150
Formation End Depth UOM: ft

Method of Construction & Well

<u>Use</u>

Method Construction ID: 961528163

DB Map Key Number of Direction/ Elev/Diff Site Records Distance (m) (m)

Method Construction Code:

Method Construction: Air Percussion

Other Method Construction:

Pipe Information

Pipe ID: 10598272

Casing No:

Comment: Alt Name:

Construction Record - Casing

930086871 Casing ID:

Layer:

Material:

Open Hole or Material: STEEL

Depth From: Depth To: 35 Casing Diameter: 6 Casing Diameter UOM: inch Casing Depth UOM:

Construction Record - Casing

930086872 Casing ID: 2

Layer: Material:

OPEN HOLE Open Hole or Material:

Depth From:

223 Depth To: Casing Diameter: 6 Casing Diameter UOM: inch Casing Depth UOM: ft

Results of Well Yield Testing

Pump Test ID: 991528163

Pump Set At:

Static Level: 10 Final Level After Pumping: 120 Recommended Pump Depth: 120 Pumping Rate: 12

Flowing Rate:

Recommended Pump Rate: 10 Levels UOM: ft GPM Rate UOM: Water State After Test Code: **CLOUDY** Water State After Test:

Pumping Test Method: **Pumping Duration HR:** Pumping Duration MIN: 0 Flowing: No

Draw Down & Recovery

Pump Test Detail ID: 934387228 Test Type: Recovery Test Duration: 30 Test Level: 10 Test Level UOM: ft

Map Key Number of Direction/ Elev/Diff Site DB Records Distance (m) (m)

Draw Down & Recovery

 Pump Test Detail ID:
 934905348

 Test Type:
 Recovery

 Test Duration:
 60

 Test Level:
 10

 Test Level UOM:
 ft

Draw Down & Recovery

 Pump Test Detail ID:
 934656556

 Test Type:
 Recovery

 Test Duration:
 45

 Test Level:
 10

 Test Level UOM:
 ft

Draw Down & Recovery

 Pump Test Detail ID:
 934112419

 Test Type:
 Recovery

 Test Duration:
 15

 Test Level:
 11

 Test Level UOM:
 ft

Water Details

 Water ID:
 933487757

 Layer:
 1

 Kind Code:
 5

 Kind:
 Not stated

 Water Found Depth:
 150

 Water Found Depth UOM:
 ft

Water Details

 Water ID:
 933487758

 Layer:
 2

Layer: 2 Kind Code: 5

Kind: Not stated
Water Found Depth: 218
Water Found Depth UOM: ft

Unplottable Summary

Total: 16 Unplottable sites

DB	Company Name/Site Name	Address	City	Postal
CA	Mattamy (Half Moon Bay) Limited		Ottawa ON	
CA	Mattamy (Half Moon Bay) Limited		Ottawa ON	
CA	Mattamy (Half Moon Bay) Limited		Ottawa ON	
CA	Mattamy (Half Moon Bay) Limited		Ottawa ON	
CA	Mattamy (Half Moon Bay) Limited		Ottawa ON	
CA	Mattamy (Half Moon Bay 3) Limited		Ottawa ON	
CONV	Mattamy (Half Moon Bay) Limited		Ottawa ON	
ECA	Mattamy (Half Moon Bay) Limited		Ottawa ON	K2S 1B9
ECA	Mattamy (Half Moon Bay) Limited		Ottawa ON	K2S 1B9
ECA	Mattamy (Half Moon Bay 3) Limited		Ottawa ON	K2S 1B9
ECA	Mattamy (Half Moon Bay) Limited		Ottawa ON	K2K 2M5
ECA	Mattamy (Half Moon Bay) Limited		Ottawa ON	K2K 2M5
SPL	Enbridge Gas Distribution Inc.	Dundonald Street	Ottawa ON	
WWIS		lot 8	ON	
wwis		lot 8	ON	
wwis		lot 8	ON	

Unplottable Report

<u>Site:</u> Mattamy (Half Moon Bay) Limited

Ottawa ON

Database:

 Certificate #:
 9531-7EZK5S

 Application Year:
 2008

 Issue Date:
 6/5/2008

Approval Type: Municipal and Private Sewage Works

Approved

Status:

Application Type: Client Name: Client Address: Client City: Client Postal Code: Project Description: Contaminants:

Emission Control:

Site: Mattamy (Half Moon Bay) Limited

Ottawa ON

Database:

 Certificate #:
 2758-7X2KYB

 Application Year:
 2009

 Issue Date:
 10/22/2009

Approval Type: Municipal and Private Sewage Works

Status: Approved

Application Type: Client Name: Client Address: Client City: Client Postal Code: Project Description: Contaminants:

Emission Control:

<u>Site:</u> Mattamy (Half Moon Bay) Limited

Ottawa ON

Database:

 Certificate #:
 0804-89QHMU

 Application Year:
 2010

 Issue Date:
 10/4/2010

Approval Type: Municipal and Private Sewage Works

Status: Approved

Application Type: Client Name: Client Address: Client City: Client Postal Code: Project Description: Contaminants: Emission Control:

Site: Mattamy (Half Moon Bay) Limited

Ottawa ON

Database:

Order No: 21020200170

Certificate #: 4308-7GZQPE

Application Year: 2008

Issue Date: 8/21/2008

Approval Type: Municipal and Private Sewage Works

Status: Revoked and/or Replaced

Application Type:
Client Name:
Client Address:
Client City:
Client Postal Code:
Project Description:
Contaminants:
Emission Control:

Site: Mattamy (Half Moon Bay) Limited

Ottawa ON

 Certificate #:
 9696-8ASHGQ

 Application Year:
 2010

 Issue Date:
 11/12/2010

Approval Type: Municipal and Private Sewage Works

Status: Approved

Application Type: Client Name: Client Address: Client City: Client Postal Code: Project Description: Contaminants: Emission Control:

Site: Mattamy (Half Moon Bay 3) Limited

Ottawa ON

Database:

Database:

 Certificate #:
 2539-8KRPBJ

 Application Year:
 2011

 Issue Date:
 8/18/2011

Approval Type: Municipal and Private Sewage Works

Status: Approved

Application Type: Client Name: Client Address: Client City: Client Postal Code: Project Description: Contaminants: Emission Control:

Site: Mattamy (Half Moon Bay) Limited

Ottawa ON

Database: CONV

Order No: 21020200170

File No:073001Location:Crown Brief No:Region:Court Location:Ministry District:

Publication City:

Publication Title:

Act:
Act(s):
First Matter:
Second Matter:
Investigation 1:
Investigation 2:

Penalty Imposed: Description:

On June 24, 2010, Mattamy (Half Moon Bay) Limited was convicted of two violations for operating a waste disposal site without a Certificate of Approval and failing to conduct a waste audit covering the waste. The Court heard that

the company is developing a residential housing subdivision known as Half Moon Bay in the City of Ottawa. On March 21, 2009, ministry staff conducted an inspection of the housing development and observed an employee

burning wood waste in an open fire pit. The employee indicated it was the company's practice to burn leftover wood materials at the construction site. No approval had been issued by the ministry. In April 2009, ministry staff followed up with the company and inquired whether it had completed a waste audit and learned that it had not. The company completed and provided a final waste audit to the ministry on May 7, 2009. The company was charged following an investigation by the ministry's Investigations and Enforcement Branch. The company was fined \$24,000 plus a victim fine surcharge and given 60 days to pay the fine.

Database:

ECA

Database:

ECA

Order No: 21020200170

Background:

URL:

Additional Details

Publication Date:

Count: 2

Act: Regulation: Section:

Act/Regulation/Section: Date of Offence: Date of Conviction:

Date Charged: June 24, 2010

Charge Disposition: fine, victim fine surcharge

Fine: \$24,000

Synopsis:

Site: Mattamy (Half Moon Bay) Limited

Ottawa ON K2S 1B9

Approval No: 6310-7EVLSJ **MOE District:** Approval Date: 2008-05-23 City: Revoked and/or Replaced Status: Longitude: Record Type: **ECA** Latitude: Link Source: **IDS** Geometry X: SWP Area Name: Geometry Y:

Approval Type: ECA-Municipal Drinking Water Systems
Project Type: Municipal Drinking Water Systems

Address: Full Address: Full PDF Link:

Site: Mattamy (Half Moon Bay) Limited

Ottawa ON K2S 1B9

 Approval No:
 9531-7EZK5S
 MOE District:

 Approval Date:
 2008-06-05
 City:

 Status:
 Approved
 Longitude:

 Record Type:
 ECA
 Latitude:

Link Source: IDS Geometry X:
SWP Area Name: Geometry Y:
Approval Type: ECA-MUNICIPAL AND PRIVATE SEWAGE WORKS

Project Type: Address: Full Address:

Full PDF Link: https://www.accessenvironment.ene.gov.on.ca/instruments/9564-7EPREX-14.pdf

MUNICIPAL AND PRIVATE SEWAGE WORKS

Site: Mattamy (Half Moon Bay 3) Limited Database:
Ottawa ON K2S 1B9 ECA

Approval No: 2539-8KRPBJ **MOE District:** 2011-08-18 Approval Date: City: Approved Status: Longitude: Record Type: **ECA** Latitude: Link Source: IDS Geometry X: SWP Area Name: Geometry Y:

Approval Type: ECA-MUNICIPAL AND PRIVATE SEWAGE WORKS
Project Type: MUNICIPAL AND PRIVATE SEWAGE WORKS

Address: Full Address: Full PDF Link:

https://www.accessenvironment.ene.gov.on.ca/instruments/2386-8KKHNH-14.pdf

Mattamy (Half Moon Bay) Limited Site:

Ottawa ON K2K 2M5

Database: **ECA**

3997-BF2GWX Approval No: **MOE District:** 2019-08-16 Approval Date: City: Status: Approved Longitude: Record Type: **ECA** Latitude:

Link Source: **IDS** Geometry X: -8432475.9179 5661347.138499998 SWP Area Name: Geometry Y:

Approval Type: ECA-MUNICIPAL AND PRIVATE SEWAGE WORKS MUNICIPAL AND PRIVATE SEWAGE WORKS Project Type:

Address: Full Address:

https://www.accessenvironment.ene.gov.on.ca/instruments/7167-BEKRBP-14.pdf Full PDF Link:

Mattamy (Half Moon Bay) Limited Site:

Ottawa ON K2K 2M5

Database: **ECA**

Database: SPL

Order No: 21020200170

Approval No: 3263-BKWJW9 MOE District: Approval Date: 2020-01-28 City: Approved Longitude: Status: Record Type: Latitude: **ECA**

IDS Geometry X: Link Source: -8432476.3632 Geometry Y: SWP Area Name: 5661347.138499998

Approval Type: ECA-MUNICIPAL AND PRIVATE SEWAGE WORKS MUNICIPAL AND PRIVATE SEWAGE WORKS Project Type:

Address: Full Address:

Full PDF Link: https://www.accessenvironment.ene.gov.on.ca/instruments/7762-BKGSBE-14.pdf

Enbridge Gas Distribution Inc. Site: **Dundonald Street Ottawa ON**

Discharger Report:

Pipeline

Ottawa

Ref No: 0818-7HJMTS Site No: Material Group: Incident Dt:

Health/Env Conseq: Year: Client Type: Sector Type:

Incident Cause: Unknown Incident Event:

Agency Involved: Nearest Watercourse:

Contaminant Code: Contaminant Name: NATURAL GAS (METHANE) Site Address:

Contaminant Limit 1: Site District Office:

Contam Limit Freq 1: Site Postal Code: Contaminant UN No 1: Site Region:

Environment Impact: Not Anticipated Site Municipality: Ottawa Nature of Impact: Site Lot:

Receiving Medium: Site Conc: Receiving Env: Northing: Not MOE mandate MOE Response: Easting:

Dt MOE Arvl on Scn: Site Geo Ref Accu: 8/15/2008 MOE Reported Dt: Site Map Datum:

Dt Document Closed: 11/20/2008 SAC Action Class: Air Spills - Gases and Vapours Unknown - Reason not determined Incident Reason: Source Type:

near 3990 < UNOFFICIAL> Site Name:

Site County/District:

Site Geo Ref Meth:

Incident Summary: TSSA FSB: 1 1/4 main line strike Ottawa, Evac. Contaminant Qty:

Site: Database: **WWIS**

lot 8 ON

Well ID: 1528401 Construction Date:

Primary Water Use: Domestic

Sec. Water Use:

Abandoned-Quality Final Well Status:

Water Type:

Casing Material:

Audit No: 147796

Tag:

Construction Method: Elevation (m): Elevation Reliability: Depth to Bedrock:

Well Depth:

Overburden/Bedrock: Pump Rate: Static Water Level: Flowing (Y/N):

Flow Rate: Clear/Cloudy:

Bore Hole Information

Bore Hole ID: 10049938

DP2BR:

Spatial Status:

Code OB:

Code OB Desc: No formation data

Open Hole: Cluster Kind:

Date Completed: 12/9/1994

Remarks: Elevrc Desc:

Location Source Date:

Improvement Location Source: Improvement Location Method: Source Revision Comment:

Supplier Comment:

Annular Space/Abandonment

Sealing Record

Plug ID: 933113303 Layer: 0 Plug From:

Plug To: 41 Plug Depth UOM: ft

Method of Construction & Well

<u>Use</u>

Method Construction ID: 961528401

Method Construction Code:

Method Construction: Not Known

Other Method Construction:

Pipe Information

Pipe ID: 10598508

Casing No:

Comment: Alt Name:

Data Entry Status:

Data Src:

Date Received: 1/26/1995 Selected Flag: Yes

Abandonment Rec:

Contractor: 1558

Form Version: 1

Owner:

Street Name:

County: **OTTAWA**

Municipality: NEPEAN TOWNSHIP

Site Info:

Lot: 800

Concession: Concession Name: Easting NAD83: Northing NAD83:

Zone:

UTM Reliability:

Elevation: Elevrc:

Zone: 18

East83: North83: Org CS:

UTMRC:

UTMRC Desc: unknown UTM

Order No: 21020200170

Location Method: na Site: Database: **WWIS**

lot 8 ON

Well ID: 1522816

Construction Date: Primary Water Use: Domestic

Sec. Water Use:

Recharge Well Final Well Status:

Water Type:

Casing Material:

Audit No: 27054

Tag: **Construction Method:**

Elevation (m): Elevation Reliability: Depth to Bedrock:

Well Depth:

Overburden/Bedrock: Pump Rate: Static Water Level: Flowing (Y/N): Flow Rate: Clear/Cloudy:

Data Entry Status:

Data Src:

Date Received: 10/26/1988

Selected Flag: Yes

Abandonment Rec:

Contractor: 3644 Form Version: 1

Owner:

Street Name:

County: **OTTAWA**

Municipality: **NEPEAN TOWNSHIP**

Site Info:

Lot: 800

Concession: Concession Name: Easting NAD83: Northing NAD83:

Zone:

UTM Reliability:

Bore Hole Information

Bore Hole ID: 10044623 DP2BR: 67

Spatial Status:

Code OB:

Code OB Desc: Bedrock

Open Hole: Cluster Kind:

Date Completed:

8/8/1988

Remarks: Elevrc Desc:

Location Source Date:

Improvement Location Source: Improvement Location Method: Source Revision Comment:

Supplier Comment:

Elevation: Elevrc:

Zone: 18

East83: North83: Org CS:

UTMRC: 9

UTMRC Desc: unknown UTM

Location Method: na

Overburden and Bedrock

Materials Interval

Formation ID: 931052664

Layer: 2 Color: General Color: **GREY** Mat1: 05 Most Common Material: **CLAY** Mat2: 12 **STONES** Mat2 Desc:

Mat3: Mat3 Desc:

Formation Top Depth: 0 Formation End Depth: 28 Formation End Depth UOM: ft

Overburden and Bedrock

Materials Interval

Formation ID: 931052665

Layer: 2 Color: 2 General Color: **GREY** Mat1:

Most Common Material:HARDPANMat2:11Mat2 Desc:GRAVEL

Mat3: Mat3 Desc:

Formation Top Depth: 28
Formation End Depth: 67
Formation End Depth UOM: ft

Overburden and Bedrock

Materials Interval

Formation ID: 931052666

 Layer:
 3

 Color:
 2

 General Color:
 GREY

 Mat1:
 15

Most Common Material: LIMESTONE

 Mat2:
 90

 Mat2 Desc:
 VERY

 Mat3:
 85

 Mat3 Desc:
 SOFT

 Formation Top Depth:
 67

 Formation End Depth:
 90

 Formation End Depth UOM:
 ft

Overburden and Bedrock

Materials Interval

Formation ID: 931052667

 Layer:
 4

 Color:
 2

 General Color:
 GREY

 Mat1:
 15

Most Common Material: LIMESTONE

Mat2: Mat2 Desc: Mat3: Mat3 Desc:

Formation Top Depth: 90
Formation End Depth: 100
Formation End Depth UOM: ft

Method of Construction & Well

<u>Use</u>

Method Construction ID: 961522816

Method Construction Code: 5

Method Construction: Air Percussion

Other Method Construction:

Pipe Information

Alt Name:

Pipe ID: 10593193

Casing No: 1 Comment:

Construction Record - Casing

Casing ID: 930078054

Layer: 1
Material: 1
Open Hole or Material: STEEL

Depth From:

Depth To: 69

Casing Diameter: 6
Casing Diameter UOM: inch
Casing Depth UOM: ft

Construction Record - Casing

Casing ID: 930078055

Layer: 2

Material: 4

Open Hole or Material: OPEN HOLE

Depth From:
Depth To: 100
Casing Diameter: 6
Casing Diameter UOM: inch
Casing Depth UOM: ft

Results of Well Yield Testing

Pump Test ID: 991522816

Pump Set At:
Static Level: 7
Final Level After Pumping: 60
Recommended Pump Depth: 60
Pumping Rate: 20
Flowing Rate:

Recommended Pump Rate: 15
Levels UOM: ft
Rate UOM: GPM
Water State After Test Code: 2
Water State After Test: CLOUDY
Pumping Test Method: 1
Pumping Duration HR: 1

Pumping Test Method: 1
Pumping Duration HR: 1
Pumping Duration MIN: 0
Flowing: No

Draw Down & Recovery

Pump Test Detail ID: 934905170

Test Type:

 Test Duration:
 60

 Test Level:
 60

 Test Level UOM:
 ft

Draw Down & Recovery

Pump Test Detail ID: 934111556

Test Type:

 Test Duration:
 15

 Test Level:
 60

 Test Level UOM:
 ft

Draw Down & Recovery

Pump Test Detail ID: 934386979

Test Type:

Test Duration: 30
Test Level: 60
Test Level UOM: ft

Draw Down & Recovery

Pump Test Detail ID: 934647962

Test Type:

Test Duration: 45 **Test Level:** 60

Test Level UOM: ft

Water Details

Water ID: 933480846

 Layer:
 1

 Kind Code:
 1

 Kind:
 FRESH

 Water Found Depth:
 75

 Water Found Depth UOM:
 ft

Water Details

Water ID: 933480847

 Layer:
 2

 Kind Code:
 1

 Kind:
 FRESH

 Water Found Depth:
 94

 Water Found Depth UOM:
 ft

Well ID: 1500396 Data Entry Status:
Construction Date: Data Src:

Primary Water Use: Domestic Date Received: 2/26/1948

 Sec. Water Use:
 0
 Selected Flag:
 Yes

 Final Well Status:
 Water Supply
 Abandonment Rec:

Final Well Status:Water SupplyAbandonment Rec:Water Type:Contractor:1107Casing Material:Form Version:1

Audit No: Owner:
Tag: Street Name:

 Construction Method:
 County:
 OTTAWA

 Elevation (m):
 Municipality:
 OTTAWA CITY (GLOUCESTER)

Elevation Reliability:

Depth to Bedrock:

Lot:

008

Well Depth: Concession:
Overburden/Bedrock: Concession Name: JG

Overburden/Bedrock:Concession Name:JGPump Rate:Easting NAD83:Static Water Level:Northing NAD83:Flowing (Y/N):Zone:

Flow Rate: UTM Reliability: Clear/Cloudy:

Bore Hole Information

 Bore Hole ID:
 10022441
 Elevation:

 DP2BR:
 28
 Elevrc:

 Spatial Status:
 Zone:
 18

 Code OB:
 r
 East83:

 Code OB Desc:
 Bedrock
 North83:

Open Hole: Org CS: Cluster Kind: UTMRC:

Date Completed: 10/29/1947 **UTMRC Desc:** unknown UTM

Order No: 21020200170

Remarks: Location Method: na Elevro Desc:

Overburden and Bedrock Materials Interval

Location Source Date: Improvement Location Source: Improvement Location Method: Source Revision Comment: Supplier Comment:

Formation ID: 930989161

 Layer:
 1

 Color:
 3

 General Color:
 BLUE

 Mat1:
 05

 Most Common Material:
 CLAY

 Mat2:
 12

 Mat2 Desc:
 STONES

Mat3: Mat3 Desc:

Formation Top Depth: 0
Formation End Depth: 28
Formation End Depth UOM: ft

Overburden and Bedrock

Materials Interval

Formation ID: 930989162

Layer: 2

Color:

General Color:

 Mat1:
 26

 Most Common Material:
 ROCK

 Mat2:
 19

 Mat2 Desc:
 SLATE

Mat3: Mat3 Desc:

Formation Top Depth: 28
Formation End Depth: 51
Formation End Depth UOM: ft

Method of Construction & Well

<u>Use</u>

Method Construction ID: 961500396

Method Construction Code: 1

Method Construction: Cable Tool

Other Method Construction:

Pipe Information

Pipe ID: 10571011

Casing No:

Comment: Alt Name:

Construction Record - Casing

Casing ID: 930037816

Layer: 2 Material: 4

Open Hole or Material: OPEN HOLE

Depth From:

Depth To: 51
Casing Diameter: 4
Casing Diameter UOM: inch
Casing Depth UOM: ft

Construction Record - Casing

Casing ID: 930037815

Layer: 1
Material: 1
Open Hole or Material: STEEL

Depth From:

Depth To: 28
Casing Diameter: 4

Casing Diameter UOM: inch Casing Depth UOM:

Results of Well Yield Testing

Pump Test ID: 991500396

Pump Set At:

Static Level: 6 Final Level After Pumping: 6 Recommended Pump Depth:

Pumping Rate:

8 Flowing Rate: Recommended Pump Rate: 8 Levels UOM: ft Rate UOM: **GPM** Water State After Test Code:

Water State After Test: **CLEAR** Pumping Test Method: 0 **Pumping Duration HR:** Pumping Duration MIN: 30 Flowing: No

Water Details

Water ID: 933452913

Layer: Kind Code: 5

Kind: Not stated

Water Found Depth: 51 Water Found Depth UOM: ft

Appendix: Database Descriptions

Environmental Risk Information Services (ERIS) can search the following databases. The extent of historical information varies with each database and current information is determined by what is publicly available to ERIS at the time of update. **Note:** Databases denoted with " * " indicates that the database will no longer be updated. See the individual database description for more information.

Abandoned Aggregate Inventory:

Provincial

AGR

The MAAP Program maintains a database of abandoned pits and quarries. Please note that the database is only referenced by lot and concession and city/town location. The database provides information regarding the location, type, size, land use, status and general comments.*

Government Publication Date: Sept 2002*

Aggregate Inventory:

Provincial AGR

The Ontario Ministry of Natural Resources maintains a database of all active pits and quarries. The database provides information regarding the registered owner/operator, location name, operation type, approval type, and maximum annual tonnage.

Government Publication Date: Up to Sep 2020

Abandoned Mine Information System:

Provincial

AMIS

The Abandoned Mines Information System contains data on known abandoned and inactive mines located on both Crown and privately held lands. The information was provided by the Ministry of Northern Development and Mines (MNDM), with the following disclaimer: "the database provided has been compiled from various sources, and the Ministry of Northern Development and Mines makes no representation and takes no responsibility that such information is accurate, current or complete". Reported information includes official mine name, status, background information, mine start/end date, primary commodity, mine features, hazards and remediation.

Government Publication Date: 1800-Oct 2018

Anderson's Waste Disposal Sites:

Private

ANDR

The information provided in this database was collected by examining various historical documents which aimed to characterize the likely position of former waste disposal sites from 1860 to present. The research initiative behind the creation of this database was to identify those sites that are missing from the Ontario MOE Waste Disposal Site Inventory, as well as to provide revisions and corrections to the positions and descriptions of sites currently listed in the MOE inventory. In addition to historic waste disposal facilities, the database also identifies certain auto wreckers and scrap yards that have been extrapolated from documentary sources. Please note that the data is not warranted to be complete, exhaustive or authoritative. The information was collected for research purposes only.

Government Publication Date: 1860s-Present

Aboveground Storage Tanks:

Provincial

AST

Historical listing of aboveground storage tanks made available by the Department of Natural Resources and Forestry. Includes tanks used to hold water or petroleum. This dataset has been retired as of September 25, 2014 and will no longer be updated.

Government Publication Date: May 31, 2014

Automobile Wrecking & Supplies:

Private

AUWR

This database provides an inventory of known locations that are involved in the scrap metal, automobile wrecking/recycling, and automobile parts & supplies industry. Information is provided on the company name, location and business type.

Government Publication Date: 1999-Dec 31, 2020

Borehole:

Provincial

BORE

Order No: 21020200170

A borehole is the generalized term for any narrow shaft drilled in the ground, either vertically or horizontally. The information here includes geotechnical investigations or environmental site assessments, mineral exploration, or as a pilot hole for installing piers or underground utilities. Information is from many sources such as the Ministry of Transportation (MTO) boreholes from engineering reports and projects from the 1950 to 1990's in Southern Ontario. Boreholes from the Ontario Geological Survey (OGS) including The Urban Geology Analysis Information System (UGAIS) and the York Peel Durham Toronto (YPDT) database of the Conservation Authority Moraine Coalition. This database will include fields such as location, stratigraphy, depth, elevation, year drilled, etc. For all water well data or oil and gas well data for Ontario please refer to WWIS and OOGW.

Government Publication Date: 1875-Jul 2018

Certificates of Approval:

Provincial CA

This database contains the following types of approvals: Air & Noise, Industrial Sewage, Municipal & Private Sewage, Waste Management Systems and Renewable Energy Approvals. The MOE in Ontario states that any facility that releases emissions to the atmosphere, discharges contaminants to ground or surface water, provides potable water supplies, or stores, transports or disposes of waste, must have a Certificate of Approval before it can operate lawfully. Fields include approval number, business name, address, approval date, approval type and status. This database will no longer be updated, as CofA's have been replaced by either Environmental Activity and Sector Registry (EASR) or Environmental Compliance Approval (ECA). Please refer to those individual databases for any information after Oct.31, 2011.

Government Publication Date: 1985-Oct 30, 2011*

Dry Cleaning Facilities: Federal CDRY

List of dry cleaning facilities made available by Environment and Climate Change Canada. Environment and Climate Change Canada's Tetrachloroethylene (Use in Dry Cleaning and Reporting Requirements) Regulations (SOR/2003-79) are intended to reduce releases of tetrachloroethylene to the environment from dry cleaning facilities.

Government Publication Date: Jan 2004-Dec 2018

Commercial Fuel Oil Tanks:

Provincial CFOT

Locations of commercial underground fuel oil tanks. This is not a comprehensive or complete inventory of commercial fuel tanks in the province; this listing is a copy of records of registered commercial underground fuel oil tanks obtained under Access to Public Information.

Note that the following types of tanks do not require registration: waste oil tanks in apartments, office buildings, residences, etc.; aboveground gas or diesel tanks. Records are not verified for accuracy or completeness.

Government Publication Date: Jul 31, 2020

Chemical Manufacturers and Distributors:

Private CHEM

This database includes information from both a one time study conducted in 1992 and private source and is a listing of facilities that manufacture or distribute chemicals. The production of these chemical substances may involve one or more chemical reactions and/or chemical separation processes (i.e. fractionation, solvent extraction, crystallization, etc.).

Government Publication Date: 1999-Jan 31, 2020

<u>Chemical Register:</u> Private CHM

This database includes a listing of locations of facilities within the Province or Territory that either manufacture and/or distributes chemicals.

Government Publication Date: 1999-Dec 31, 2020

Compressed Natural Gas Stations:

Private CNC

Canada has a network of public access compressed natural gas (CNG) refuelling stations. These stations dispense natural gas in compressed form at 3,000 pounds per square inch (psi), the pressure which is allowed within the current Canadian codes and standards. The majority of natural gas refuelling is located at existing retail gasoline that have a separate refuelling island for natural gas. This list of stations is made available by the Canadian Natural Gas Vehicle Alliance.

Government Publication Date: Dec 2012 -Dec 2020

Inventory of Coal Gasification Plants and Coal Tar Sites:

Provincial COAL

Order No: 21020200170

This inventory includes both the "Inventory of Coal Gasification Plant Waste Sites in Ontario-April 1987" and the Inventory of Industrial Sites Producing or Using Coal Tar and Related Tars in Ontario-November 1988) collected by the MOE. It identifies industrial sites that produced and continue to produce or use coal tar and other related tars. Detailed information is available and includes: facility type, size, land use, information on adjoining properties, soil condition, site operators/occupants, site description, potential environmental impacts and historic maps available. This was a one-time inventory.*

Government Publication Date: Apr 1987 and Nov 1988*

Compliance and Convictions:

Provincial CONV

This database summarizes the fines and convictions handed down by the Ontario courts beginning in 1989. Companies and individuals named here have been found guilty of environmental offenses in Ontario courts of law.

Government Publication Date: 1989-Nov 2020

Certificates of Property Use: Provincial CPU

This is a subset taken from Ontario's Environmental Registry (EBR) database. It will include all CPU's on the registry such as (EPA s. 168.6) - Certificate of Property Use.

Government Publication Date: 1994-Dec 31, 2020

Drill Hole Database:

Provincial DRL

The Ontario Drill Hole Database contains information on more than 113,000 percussion, overburden, sonic and diamond drill holes from assessment files on record with the department of Mines and Minerals. Please note that limited data is available for southern Ontario, as it was the last area to be completed. The database was created when surveys submitted to the Ministry were converted in the Assessment File Research Image Database (AFRI) project. However, the degree of accuracy (coordinates) as to the exact location of drill holes is dependent upon the source document submitted to the MNDM. Levels of accuracy used to locate holes are: centering on the mining claim; a sketch of the mining claim; a 1:50,000 map; a detailed company map; or from submitted a "Report of Work".

Government Publication Date: 1886 - Sep 2020

Delisted Fuel Tanks:

Provincial DTNK

List of fuel storage tank sites that were once found in - and have since been removed from - the list of fuel storage tanks made available by the regulatory agency under Access to Public Information.

Government Publication Date: Jul 31, 2020

Environmental Activity and Sector Registry:

Provincial EASR

On October 31, 2011, a smarter, faster environmental approvals system came into effect in Ontario. The EASR allows businesses to register certain activities with the ministry, rather than apply for an approval. The registry is available for common systems and processes, to which preset rules of operation can be applied. The EASR is currently available for: heating systems, standby power systems and automotive refinishing. Businesses whose activities aren't subject to the EASR may apply for an ECA (Environmental Compliance Approval), Please see our ECA database.

Government Publication Date: Oct 2011-Dec 31, 2020

Environmental Registry:

Provincial EBR

The Environmental Registry lists proposals, decisions and exceptions regarding policies, Acts, instruments, or regulations that could significantly affect the environment. Through the Registry, thirteen provincial ministries notify the public of upcoming proposals and invite their comments. For example, if a local business is requesting a permit, license, or certificate of approval to release substances into the air or water; these are notified on the registry. Data includes: Approval for discharge into the natural environment other than water (i.e. Air) - EPA s. 9, Approval for sewage works - OWRA s. 53(1), and EPA s. 27 - Approval for a waste disposal site. For information regarding Permit to Take Water (PTTW), Certificate of Property Use (CPU) and (ORD) Orders please refer to those individual databases.

Government Publication Date: 1994-Dec 31, 2020

Environmental Compliance Approval:

Provincial

FCA

On October 31, 2011, a smarter, faster environmental approvals system came into effect in Ontario. In the past, a business had to apply for multiple approvals (known as certificates of approval) for individual processes and pieces of equipment. Today, a business either registers itself, or applies for a single approval, depending on the types of activities it conducts. Businesses whose activities aren't subject to the EASR may apply for an ECA. A single ECA addresses all of a business's emissions, discharges and wastes. Separate approvals for air, noise and waste are no longer required. This database will also include Renewable Energy Approvals. For certificates of approval prior to Nov 1st, 2011, please refer to the CA database. For all Waste Disposal Sites please refer to the WDS database.

Government Publication Date: Oct 2011- Dec 31, 2020

Environmental Effects Monitoring:

Federal

EEM

The Environmental Effects Monitoring program assesses the effects of effluent from industrial or other sources on fish, fish habitat and human usage of fisheries resources. Since 1992, pulp and paper mills have been required to conduct EEM studies under the Pulp and Paper Effluent Regulations. This database provides information on the mill name, geographical location and sub-lethal toxicity data.

Government Publication Date: 1992-2007*

ERIS Historical Searches:

Private EHS

ERIS has compiled a database of all environmental risk reports completed since March 1999. Available fields for this database include: site location, date of report, type of report, and search radius. As per all other databases, the ERIS database can be referenced on both the map and "Statistical Profile" page.

Government Publication Date: 1999-Oct 31, 2020

Environmental Issues Inventory System:

Federal

EIIS

Order No: 21020200170

The Environmental Issues Inventory System was developed through the implementation of the Environmental Issues and Remediation Plan. This plan was established to determine the location and severity of contaminated sites on inhabited First Nation reserves, and where necessary, to remediate those that posed a risk to health and safety; and to prevent future environmental problems. The EIIS provides information on the reserve under investigation, inventory number, name of site, environmental issue, site action (Remediation, Site Assessment), and date investigation completed.

Government Publication Date: 1992-2001*

Emergency Management Historical Event:

Provincial

List of locations of historical occurrences of emergency events, including those assigned to the Ministry of Natural Resources by Order-In-Council (OIC) under the Emergency Management and Civil Protection Act, as well as events where MNR provided requested emergency response assistance. Many of these events will have involved community evacuations, significant structural loss, and/or involvement of MNR emergency response staff. These events fall into one of ten (10) type categories: Dam Failure; Drought / Low Water; Erosion; Flood; Forest Fire; Soil and Bedrock Instability; Petroleum Resource Center Event, EMO Requested Assistance, Continuity of Operations Event, Other Requested Assistance. EMHE record details are reproduced by ERIS under License with the Ontario Ministry of Natural Resources © Queen's Printer for Ontario, 2017.

Government Publication Date: Dec 31, 2016

Environmental Penalty Annual Report:

Provincial

EPAR

This database contains data from Ontario's annual environmental penalty report published by the Ministry of the Environment and Climate Change. These reports provide information on environmental penalties for land or water violations issued to companies in one of the nine industrial sectors covered by the Municipal Industrial Strategy for Abatement (MISA) regulations.

Government Publication Date: Jan 1, 2011 - Dec 31, 2019

List of Expired Fuels Safety Facilities:

Provincial

EXP

List of facilities and tanks for which there was once a fuel registration. This is not a comprehensive or complete inventory of expired tanks/tank facilities in the province; this listing is a copy of previously registered tanks and facilities obtained under Access to Public Information. Includes private fuel outlets, bulk plants, fuel oil tanks, gasoline stations, marinas, propane filling stations, liquid fuel tanks, piping systems, etc; includes tanks which have been removed from the ground.

Notes: registration was not required for private fuel underground/aboveground storage tanks prior to January 1990, nor for furnace oil tanks prior to May 1, 2002; registration is not required for waste oil tanks in apartments, office buildings, residences, etc., or aboveground gas or diesel tanks. Records are not verified for accuracy or completeness.

Government Publication Date: Jul 31, 2020

Federal Convictions: Federal **FCON**

Environment Canada maintains a database referred to as the "Environmental Registry" that details prosecutions under the Canadian Environmental Protection Act (CEPA) and the Fisheries Act (FA). Information is provided on the company name, location, charge date, offence and penalty.

Government Publication Date: 1988-Jun 2007*

Contaminated Sites on Federal Land:

Federal

The Federal Contaminated Sites Inventory includes information on known federal contaminated sites under the custodianship of departments, agencies and consolidated Crown corporations as well as those that are being or have been investigated to determine whether they have contamination arising from past use that could pose a risk to human health or the environment. The inventory also includes non-federal contaminated sites for which the Government of Canada has accepted some or all financial responsibility. It does not include sites where contamination has been caused by, and which are under the control of, enterprise Crown corporations, private individuals, firms or other levels of government. Includes fire training sites and sites at which Per- and Polyfluoroalkyl Substances (PFAS) are a concern.

Government Publication Date: Jun 2000-Sep 2020

Fisheries & Oceans Fuel Tanks:

Federal

FOFT

Fisheries & Oceans Canada maintains an inventory of aboveground & underground fuel storage tanks located on Fisheries & Oceans property or controlled by DFO. Our inventory provides information on the site name, location, tank owner, tank operator, facility type, storage tank location, tank contents & capacity, and date of tank installation.

Government Publication Date: 1964-Sep 2019

Federal Identification Registry for Storage Tank Systems (FIRSTS):

Federal

FRST

Order No: 21020200170

A list of federally regulated Storage tanks from the Federal Identification Registry for Storage Tank Systems (FIRSTS). FIRSTS is Environment and Climate Change Canada's database of storage tank systems subject to the Storage Tank for Petroleum Products and Allied Petroleum Products Regulations. The main objective of the Regulations is to prevent soil and groundwater contamination from storage tank systems located on federal and aboriginal lands. Storage tank systems that do not have a valid identification number displayed in a readily visible location on or near the storage tank system may be refused product delivery.

Government Publication Date: May 31, 2018

Fuel Storage Tank: Provincial **FST**

List of registered private and retail fuel storage tanks. This is not a comprehensive or complete inventory of private and retail fuel storage tanks in the province; this listing is a copy of registered private and retail fuel storage tanks, obtained under Access to Public Information. Notes: registration was not required for private fuel underground/aboveground storage tanks prior to January 1990, nor for furnace oil tanks prior to May 1, 2002; registration is not required for waste oil tanks in apartments, office buildings, residences, etc., or aboveground gas or diesel tanks. Records are

not verified for accuracy or completeness. Government Publication Date: Jul 31, 2020

Fuel Storage Tank - Historic:

Provincial FSTH

The Fuels Safety Branch of the Ontario Ministry of Consumer and Commercial Relations maintained a database of all registered private fuel storage tanks. Public records of private fuel storage tanks are only available since the registration became effective in September 1989. This information is now collected by the Technical Standards and Safety Authority.

Government Publication Date: Pre-Jan 2010*

Ontario Regulation 347 Waste Generators Summary:

Provincial

GEN

Regulation 347 of the Ontario EPA defines a waste generation site as any site, equipment and/or operation involved in the production, collection, handling and/or storage of regulated wastes. A generator of regulated waste is required to register the waste generation site and each waste produced, collected, handled, or stored at the site. This database contains the registration number, company name and address of registered generators including the types of hazardous wastes generated. It includes data on waste generating facilities such as: drycleaners, waste treatment and disposal facilities, machine shops, electric power distribution etc. This information is a summary of all years from 1986 including the most currently available data. Some records may contain, within the company name, the phrase "See & Use..." followed by a series of letters and numbers. This occurs when one company is amalgamated with or taken over by another registered company. The number listed as "See & Use", refers to the new ownership and the other identification number refers to the original ownership. This phrase serves as a link between the 2 companies until operations have been fully transferred.

Government Publication Date: 1986-Jul 31, 2020

Greenhouse Gas Emissions from Large Facilities:

Federal

GHG

List of greenhouse gas emissions from large facilities made available by Environment Canada. Greenhouse gas emissions in kilotonnes of carbon dioxide equivalents (kt CO2 eq).

Government Publication Date: 2013-Dec 2018

TSSA Historic Incidents:

Provincial HINC

List of historic incidences of spills and leaks of diesel, fuel oil, gasoline, natural gas, propane, and hydrogen recorded by the TSSA in their previous incident tracking system. The TSSA's Fuels Safety Program administers the Technical Standards & Safety Act 2000, providing fuel-related safety services associated with the safe transportation, storage, handling and use of fuels such as gasoline, diesel, propane, natural gas and hydrogen. Under this Act, the TSSA regulates fuel suppliers, storage facilities, transport trucks, pipelines, contractors and equipment or appliances that use fuels. Records are not verified for accuracy or completeness. This is not a comprehensive or complete inventory of historical fuel spills and leaks in the province. This listing is a copy of the data captured at one moment in time and is hence limited by the record date provided here.

Government Publication Date: 2006-June 2009*

Indian & Northern Affairs Fuel Tanks:

Federal

IAFT

The Department of Indian & Northern Affairs Canada (INAC) maintains an inventory of aboveground & underground fuel storage tanks located on both federal and crown land. Our inventory provides information on the reserve name, location, facility type, site/facility name, tank type, material & ID number, tank contents & capacity, and date of tank installation.

Government Publication Date: 1950-Aug 2003*

Fuel Oil Spills and Leaks:

Provincial

NC

Listing of spills and leaks of diesel, fuel oil, gasoline, natural gas, propane, and hydrogen reported to the Spills Action Centre (SAC). This is not a comprehensive or complete inventory of fuel-related leaks, spills, and incidents in the province; this listing in a copy of incidents reported to the SAC, obtained under Access to Public Information. Includes incidents from fuel-related hazards such as spills, fires, and explosions. Records are not verified for accuracy or completeness.

Government Publication Date: Jul 31, 2020

Landfill Inventory Management Ontario:

Provincial

LIMO

The Landfill Inventory Management Ontario (LIMO) database is updated every year, as the Ministry of the Environment, Conservation and Parks compiles new and updated information. Includes small and large landfills currently operating as well as those which are closed and historic. Operators of larger landfills provide landfill information for the previous operating year to the ministry for LIMO including: estimated amount of total waste received, landfill capacity, estimated total remaining landfill capacity, fill rates, engineering designs, reporting and monitoring details, size of location, service area, approved waste types, leachate of site treatment, contaminant attenuation zone and more. The small landfills include information such as site owner, site location and certificate of approval # and status.

Government Publication Date: Feb 28, 2019

Canadian Mine Locations:

Private

MINE

Order No: 21020200170

This information is collected from the Canadian & American Mines Handbook. The Mines database is a national database that provides over 290 listings on mines (listed as public companies) dealing primarily with precious metals and hard rocks. Listed are mines that are currently in operation, closed, suspended, or are still being developed (advanced projects). Their locations are provided as geographic coordinates (x, y and/or longitude, latitude). As of 2002, data pertaining to Canadian smelters and refineries has been appended to this database.

Government Publication Date: 1998-2009*

Mineral Occurrences:

Provincial MNR

In the early 70's, the Ministry of Northern Development and Mines created an inventory of approximately 19,000 mineral occurrences in Ontario, in regard to metallic and industrial minerals, as well as some information on building stones and aggregate deposits. Please note that the "Horizontal Positional Accuracy" is approximately +/- 200 m. Many reference elements for each record were derived from field sketches using pace or chain/tape measurements against claim posts or topographic features in the area. The primary limiting factor for the level of positional accuracy is the scale of the source material. The testing of horizontal accuracy of the source materials was accomplished by comparing the plan metric (X and Y) coordinates of that point with the coordinates of the same point as defined from a source of higher accuracy.

Government Publication Date: 1846-Jan 2020

National Analysis of Trends in Emergencies System (NATES):

Federal

NATE

In 1974 Environment Canada established the National Analysis of Trends in Emergencies System (NATES) database, for the voluntary reporting of significant spill incidents. The data was to be used to assist in directing the work of the emergencies program. NATES ran from 1974 to 1994. Extensive information is available within this database including company names, place where the spill occurred, date of spill, cause, reason and source of spill, damage incurred, and amount, concentration, and volume of materials released.

Government Publication Date: 1974-1994*

Non-Compliance Reports:

Provincial

NCPL

The Ministry of the Environment provides information about non-compliant discharges of contaminants to air and water that exceed legal allowable limits, from regulated industrial and municipal facilities. A reported non-compliance failure may be in regard to a Control Order, Certificate of Approval, Sectoral Regulation or specific regulation/act.

Government Publication Date: Dec 31, 2018

National Defense & Canadian Forces Fuel Tanks:

Federal

NDFT

The Department of National Defense and the Canadian Forces maintains an inventory of all aboveground & underground fuel storage tanks located on DND lands. Our inventory provides information on the base name, location, tank type & capacity, tank contents, tank class, date of tank installation, date tank last used, and status of tank as of May 2001. This database will no longer be updated due to the new National Security protocols which have prohibited any release of this database.

Government Publication Date: Up to May 2001*

National Defense & Canadian Forces Spills:

Federal

NDSP

The Department of National Defense and the Canadian Forces maintains an inventory of spills to land and water. All spill sites have been classified under the "Transportation of Dangerous Goods Act - 1992". Our inventory provides information on the facility name, location, spill ID #, spill date, type of spill, as well as the quantity of substance spilled & recovered.

Government Publication Date: Mar 1999-Apr 2018

National Defence & Canadian Forces Waste Disposal Sites:

Federal

NDWD

The Department of National Defence and the Canadian Forces maintains an inventory of waste disposal sites located on DND lands. Where available, our inventory provides information on the base name, location, type of waste received, area of site, depth of site, year site opened/closed and status.

Government Publication Date: 2001-Apr 2007*

National Energy Board Pipeline Incidents:

Federal

NEBI

Locations of pipeline incidents from 2008 to present, made available by the Canada Energy Regulator (CER) - previously the National Energy Board (NEB). Includes incidents reported under the Onshore Pipeline Regulations and the Processing Plant Regulations related to pipelines under federal jurisdiction, does not include incident data related to pipelines under provincial or territorial jurisdiction.

Government Publication Date: 2008-Sep 30, 2020

National Energy Board Wells:

Federal

NEBP

Order No: 21020200170

The NEBW database contains information on onshore & offshore oil and gas wells that are outside provincial jurisdiction(s) and are thereby regulated by the National Energy Board. Data is provided regarding the operator, well name, well ID No./UWI, status, classification, well depth, spud and release

Government Publication Date: 1920-Feb 2003*

National Environmental Emergencies System (NEES):

In 2000, the Emergencies program implemented NEES, a reporting system for spills of hazardous substances. For the most part, this system only captured data from the Atlantic Provinces, some from Quebec and Ontario and a portion from British Columbia. Data for Alberta, Saskatchewan, Manitoba and the Territories was not captured. However, NEES is also a repository for previous Environment Canada spill datasets. NEES is composed of the historic datasets ' or Trends ' which dates from approximately 1974 to present. NEES Trends is a compilation of historic databases, which were merged and includes data from NATES (National Analysis of Trends in Emergencies System), ARTS (Atlantic Regional Trends System), and NEES. In 2001, the Emergencies Program determined that variations in reporting regimes and requirements between federal and provincial agencies made national spill reporting and trend analysis difficult to achieve. As a consequence, the department has focused efforts on capturing data on spills of substances which fall under its legislative authority only (CEPA and FA). As such, the NEES database will be decommissioned in December 2004.

Government Publication Date: 1974-2003*

National PCB Inventory: Federal NPCB

Environment Canada's National PCB inventory includes information on in-use PCB containing equipment in Canada including federal, provincial and private facilities. Federal out-of-service PCB containing equipment and PCB waste owned by the federal government or by federally regulated industries such as airlines, railway companies, broadcasting companies, telephone and telecommunications companies, pipeline companies, etc. are also listed. Although it is not Environment Canada's mandate to collect data on non-federal PCB waste, the National PCB inventory includes some information on provincial and private PCB waste and storage sites. Some addresses provided may be Head Office addresses and are not necessarily the location of where the waste is being used or stored.

Government Publication Date: 1988-2008*

National Pollutant Release Inventory:

Federal NPRI

Federal

Environment Canada has defined the National Pollutant Release Inventory ("NPRI") as a federal government initiative designed to collect comprehensive national data regarding releases to air, water, or land, and waste transfers for recycling for more than 300 listed substances.

Government Publication Date: 1993-May 2017

Oil and Gas Wells: Private OGWE

The Nickle's Energy Group (publisher of the Daily Oil Bulletin) collects information on drilling activity including operator and well statistics. The well information database includes name, location, class, status and depth. The main Nickle's database is updated on a daily basis, however, this database is updated on a monthly basis. More information is available at www.nickles.com.

Government Publication Date: 1988-Aug 31, 2020

Ontario Oil and Gas Wells:

Provincial OOGW

In 1998, the MNR handed over to the Ontario Oil, Gas and Salt Resources Corporation, the responsibility of maintaining a database of oil and gas wells drilled in Ontario. The OGSR Library has over 20,000+ wells in their database. Information available for all wells in the ERIS database include well owner/operator, location, permit issue date, and well cap date, license No., status, depth and the primary target (rock unit) of the well being drilled. All geology/stratigraphy table information, plus all water table information is also provide for each well record.

Government Publication Date: 1800-Jun 2020

Inventory of PCB Storage Sites:

Provincial

OPCB

The Ontario Ministry of Environment, Waste Management Branch, maintains an inventory of PCB storage sites within the province. Ontario Regulation 11/82 (Waste Management - PCB) and Regulation 347 (Generator Waste Management) under the Ontario EPA requires the registration of inactive PCB storage equipment and/or disposal sites of PCB waste with the Ontario Ministry of Environment. This database contains information on: 1) waste quantities; 2) major and minor sites storing liquid or solid waste; and 3) a waste storage inventory.

Government Publication Date: 1987-Oct 2004; 2012-Dec 2013

Orders: Provincial ORD

This is a subset taken from Ontario's Environmental Registry (EBR) database. It will include all Orders on the registry such as (EPA s. 17) - Order for remedial work, (EPA s. 18) - Order for preventative measures, (EPA s. 43) - Order for removal of waste and restoration of site, (EPA s. 44) - Order for conformity with Act for waste disposal sites, (EPA s. 136) - Order for performance of environmental measures.

Government Publication Date: 1994-Dec 31, 2020

<u>Canadian Pulp and Paper:</u> Private PAP

This information is part of the Pulp and Paper Canada Directory. The Directory provides a comprehensive listing of the locations of pulp and paper mills and the products that they produce.

Government Publication Date: 1999, 2002, 2004, 2005, 2009-2014

Parks Canada Fuel Storage Tanks:

Federal

PCFT

Order No: 21020200170

Canadian Heritage maintains an inventory of known fuel storage tanks operated by Parks Canada, in both National Parks and at National Historic Sites. The database details information on site name, location, tank install/removal date, capacity, fuel type, facility type, tank design and owner/operator.

Government Publication Date: 1920-Jan 2005

Pesticide Register:

Provincial PES

The Ontario Ministry of the Environment and Climate Change maintains a database of licensed operators and vendors of registered pesticides.

Government Publication Date: Oct 2011-Dec 31, 2020

Provincial PINC Provincial PINC

List of pipeline incidents (strikes, leaks, spills). This is not a comprehensive or complete inventory of pipeline incidents in the province; this listing in an historical copy of records previously obtained under Access to Public Information. Records are not verified for accuracy or completeness.

Government Publication Date: Oct 31, 2020

Private and Retail Fuel Storage Tanks:

Provincial

PRT

The Fuels Safety Branch of the Ontario Ministry of Consumer and Commercial Relations maintained a database of all registered private fuel storage tanks and licensed retail fuel outlets. This database includes an inventory of locations that have gasoline, oil, waste oil, natural gas and/or propane storage tanks on their property. The MCCR no longer collects this information. This information is now collected by the Technical Standards and Safety Authority (TSSA).

Government Publication Date: 1989-1996*

Permit to Take Water:

Provincial PTTW

This is a subset taken from Ontario's Environmental Registry (EBR) database. It will include all PTTW's on the registry such as OWRA s. 34 - Permit to take water.

Government Publication Date: 1994-Dec 31, 2020

Ontario Regulation 347 Waste Receivers Summary:

Provincial REC

Part V of the Ontario Environmental Protection Act ("EPA") regulates the disposal of regulated waste through an operating waste management system or a waste disposal site operated or used pursuant to the terms and conditions of a Certificate of Approval or a Provisional Certificate of Approval. Regulation 347 of the Ontario EPA defines a waste receiving site as any site or facility to which waste is transferred by a waste carrier. A receiver of regulated waste is required to register the waste receiving facility. This database represents registered receivers of regulated wastes, identified by registration number, company name and address, and includes receivers of waste such as: landfills, incinerators, transfer stations, PCB storage sites, sludge farms and water pollution control plants. This information is a summary of all years from 1986 including the most currently available data.

Government Publication Date: 1986-2016

Record of Site Condition:

Provincial RSC

The Record of Site Condition (RSC) is part of the Ministry of the Environment's Brownfields Environmental Site Registry. Protection from environmental cleanup orders for property owners is contingent upon documentation known as a record of site condition (RSC) being filed in the Environmental Site Registry. In order to file an RSC, the property must have been properly assessed and shown to meet the soil, sediment and groundwater standards appropriate for the use (such as residential) proposed to take place on the property. The Record of Site Condition Regulation (O. Reg. 153/04) details requirements related to site assessment and clean up.

RSCs filed after July 1, 2011 will also be included as part of the new (O.Reg. 511/09).

Government Publication Date: 1997-Sept 2001, Oct 2004-Nov 2020

Retail Fuel Storage Tanks:

Private RST

This database includes an inventory of retail fuel outlet locations (including marinas) that have on their property gasoline, oil, waste oil, natural gas and / or propane storage tanks.

Government Publication Date: 1999-Dec 31, 2020

Scott's Manufacturing Directory:

Private

SCT

Order No: 21020200170

Scott's Directories is a data bank containing information on over 200,000 manufacturers across Canada. Even though Scott's listings are voluntary, it is the most comprehensive database of Canadian manufacturers available. Information concerning a company's address, plant size, and main products are included in this database.

Government Publication Date: 1992-Mar 2011*

Ontario Spills:

Provincial SPL

List of spills and incidents made available the Ministry of the Environment, Conservation and Parks. This database identifies information such as location (approximate), type and quantity of contaminant, date of spill, environmental impact, cause, nature of impact, etc. Information from 1988-2002 was part of the ORIS (Occurrence Reporting Information System). The SAC (Spills Action Centre) handles all spills reported in Ontario. Regulations for spills in Ontario are part of the MOE's Environmental Protection Act, Part X.

Government Publication Date: 1988-Mar 2020; Jul 2020 - Aug 2020

Wastewater Discharger Registration Database:

Information under this heading is combination of the following 2 programs. The Municipal/Industrial Strategy for Abatement (MISA) division of the Ontario Ministry of Environment maintained a database of all direct dischargers of toxic pollutants within nine sectors including: Electric Power Generation; Mining; Petroleum Refining; Organic Chemicals; Inorganic Chemicals; Pulp & Paper; Metal Casting; Iron & Steel; and Quarries. All sampling information is now collected and stored within the Sample Result Data Store (SRDS).

Government Publication Date: 1990-Dec 31, 2017

Private Anderson's Storage Tanks: **TANK**

The information provided in this database was collected by examining various historical documents, which identified the location of former storage tanks, containing substances such as fuel, water, gas, oil, and other various types of miscellaneous products. Information is available in regard to business operating at tank site, tank location, permit year, permit & installation type, no. of tanks installed & configuration and tank capacity. Data contained within this database pertains only to the city of Toronto and is not warranted to be complete, exhaustive or authoritative. The information was collected for research purposes only.

Government Publication Date: 1915-1953*

Transport Canada Fuel Storage Tanks:

Federal **TCFT**

List of fuel storage tanks currently or previously owned or operated by Transport Canada. This inventory also includes tanks on The Pickering Lands, which refers to 7,530 hectares (18,600 acres) of land in Pickering, Markham, and Uxbridge owned by the Government of Canada since 1972; properties on this land has been leased by the government since 1975, and falls under the Site Management Policy of Transport Canada, but is administered by Public Works and Government Services Canada. This inventory provides information on the site name, location, tank age, capacity and fuel type.

Government Publication Date: 1970-Aug 2019

Variances for Abandonment of Underground Storage Tanks:

Provincial VAR

Provincial

Listing of variances granted for storage tank abandonment. This is not a comprehensive or complete inventory of tank abandonment variances in the province; this listing is a copy of tank abandonment variance records previously obtained under Access to Public Information. In Ontario, registered underground storage tanks must be removed within two years of disuse; if removal of a tank is not feasible, an application may be sought for a variance from this code requirement.

Records are not verified for accuracy or completeness.

Government Publication Date: Jul 31, 2020

Waste Disposal Sites - MOE CA Inventory:

Provincial WDS

The Ontario Ministry of Environment, Waste Management Branch, maintains an inventory of known open (active or inactive) and closed disposal sites in the Province of Ontario. Active sites maintain a Certificate of Approval, are approved to receive and are receiving waste. Inactive sites maintain Certificate(s) of Approval but are not receiving waste. Closed sites are not receiving waste. The data contained within this database was compiled from the MOE's Certificate of Approval database. Locations of these sites may be cross-referenced to the Anderson database described under ERIS's Private Source Database section, by the CA number. All new Environmental Compliance Approvals handed out after Oct 31, 2011 for Waste Disposal Sites will still be found in this database.

Government Publication Date: Oct 2011-Dec 31, 2020

Waste Disposal Sites - MOE 1991 Historical Approval Inventory:

Provincial **WDSH**

In June 1991, the Ontario Ministry of Environment, Waste Management Branch, published the "June 1991 Waste Disposal Site Inventory", of all known active and closed waste disposal sites as of October 30st, 1990. For each "active" site as of October 31st 1990, information is provided on site location, site/CA number, waste type, site status and site classification. For each "closed" site as of October 31st 1990, information is provided on site location, site/CA number, closure date and site classification. Locations of these sites may be cross-referenced to the Anderson database described under ERIS's Private Source Database section, by the CA number.

Government Publication Date: Up to Oct 1990*

Water Well Information System:

Provincial

WWIS

Order No: 21020200170

This database describes locations and characteristics of water wells found within Ontario in accordance with Regulation 903. It includes such information as coordinates, construction date, well depth, primary and secondary use, pump rate, static water level, well status, etc. Also included are detailed stratigraphy information, approximate depth to bedrock and the approximate depth to the water table.

Government Publication Date: Apr 30, 2020

Definitions

<u>Database Descriptions:</u> This section provides a detailed explanation for each database including: source, information available, time coverage, and acronyms used. They are listed in alphabetic order.

<u>Detail Report</u>: This is the section of the report which provides the most detail for each individual record. Records are summarized by location, starting with the project property followed by records in closest proximity.

<u>Distance:</u> The distance value is the distance between plotted points, not necessarily the distance between the sites' boundaries. All values are an approximation.

<u>Direction</u>: The direction value is the compass direction of the site in respect to the project property and/or center point of the report.

<u>Elevation:</u> The elevation value is taken from the location at which the records for the site address have been plotted. All values are an approximation. Source: Google Elevation API.

Executive Summary: This portion of the report is divided into 3 sections:

'Report Summary'- Displays a chart indicating how many records fall on the project property and, within the report search radii.

'Site Report Summary'-Project Property'- This section lists all the records which fall on the project property. For more details, see the 'Detail Report' section.

'Site Report Summary-Surrounding Properties'- This section summarizes all records on adjacent properties, listing them in order of proximity from the project property. For more details, see the 'Detail Report' section.

<u>Map Key:</u> The map key number is assigned according to closest proximity from the project property. Map Key numbers always start at #1. The project property will always have a map key of '1' if records are available. If there is a number in brackets beside the main number, this will indicate the number of records on that specific property. If there is no number in brackets, there is only one record for that property.

The symbol and colour used indicates 'elevation': the red inverted triangle will dictate 'ERIS Sites with Lower Elevation', the yellow triangle will dictate 'ERIS Sites with Higher Elevation' and the orange square will dictate 'ERIS Sites with Same Elevation.'

<u>Unplottables:</u> These are records that could not be mapped due to various reasons, including limited geographic information. These records may or may not be in your study area, and are included as reference.

APPENDIX 3

QUALIFICATIONS OF ASSESSORS