







93 Norman Street UDRP Formal Review May 7th, 2021

Context





Views of Site



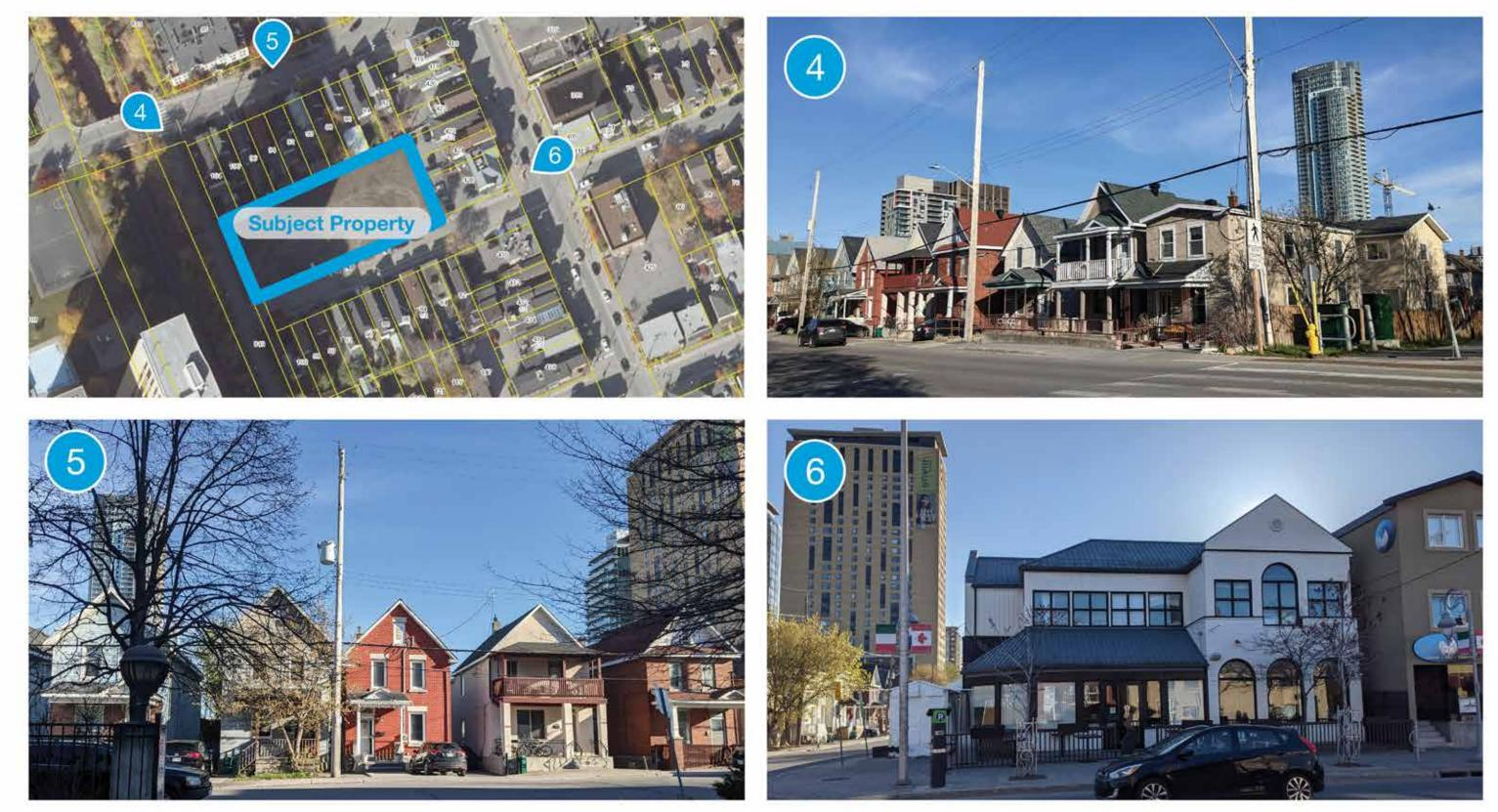








Views of Site





Views from Site













Views of Site - Interface with Pedestrian Realm












Nearby Amenities

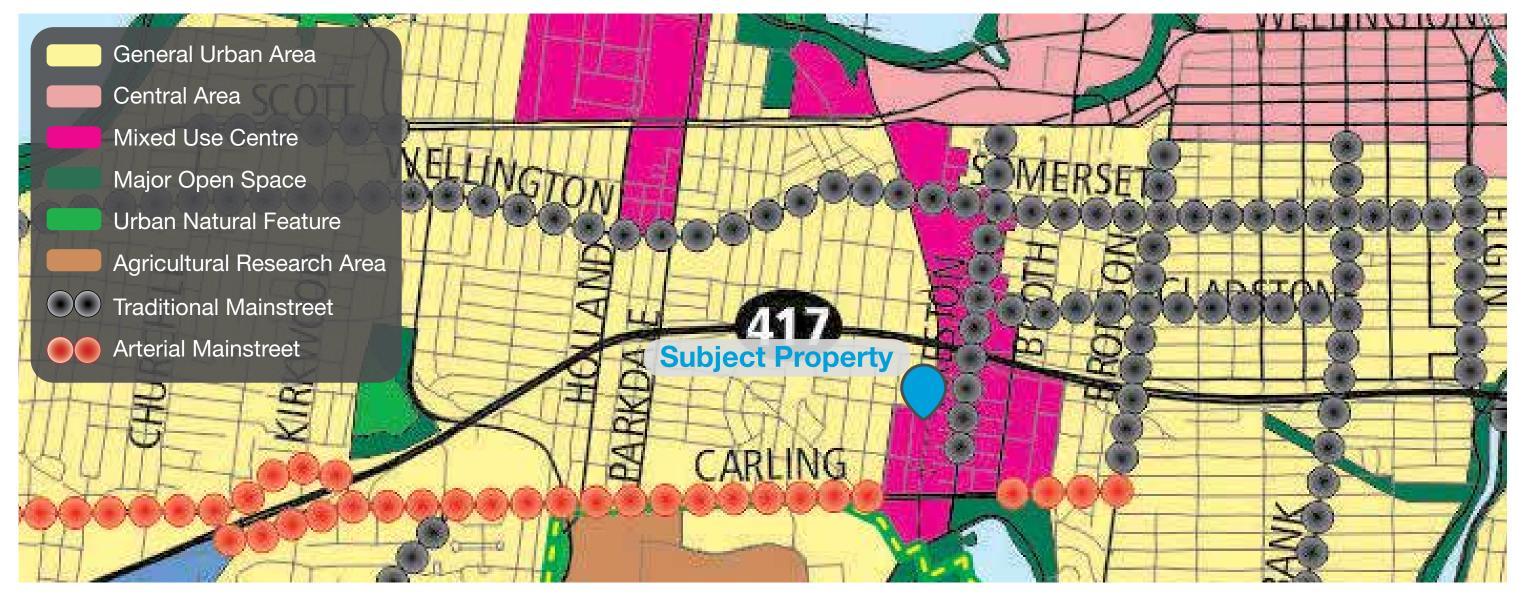








Policy Framework



Official Plan

- / Designated Mixed Use Centre in Schedule B of the Official Plan.
- / Mixed-use, transit supportive intensification encouraged, and a wide range of uses are permitted.
- / Development that increases range of housing options encouraged.



Policy Framework



Preston-Carling District Secondary Plan

- / Secondary Plan to guide development of area into downtown district
- / Subject property within "Mixed Use Neighbourhood" Land Use Character Area.
- / Building heights up to nine (9) storeys permitted.
- / Site specific policies set built-form transition half of the building to be maximum 5 storeys with step-backs.



Urban Design Guidelines for Transit-Oriented Development





The following select guidelines shaped the proposed development:

 / Redevelops the site with housing at transit-supportive densities (Guideline 1);

 Provides a transition in scale between the transit line and adjacent lower-intensity community (Guideline 9);

 / Steps back building above the fourth storey to maintain a more human scale along the sidewalk (Guideline 11);

/ Ground floor incorporates front yard living space (in the form of patios), transparent glazing and active resident entrances to create a streetscape that is appealing to pedestrians (Guideline 28); and

/ Provides vehicular parking underground only (Guideline 39).

Zoning By-law



- schedule.
- unit.



/ Subject property is zoned **Residential** Fifth Density Subzone B, Exception 2147, with a site-specific height schedule 329 (R5B [2147] S329).

/ Intent of zone is to permit wide mix of residential building forms.

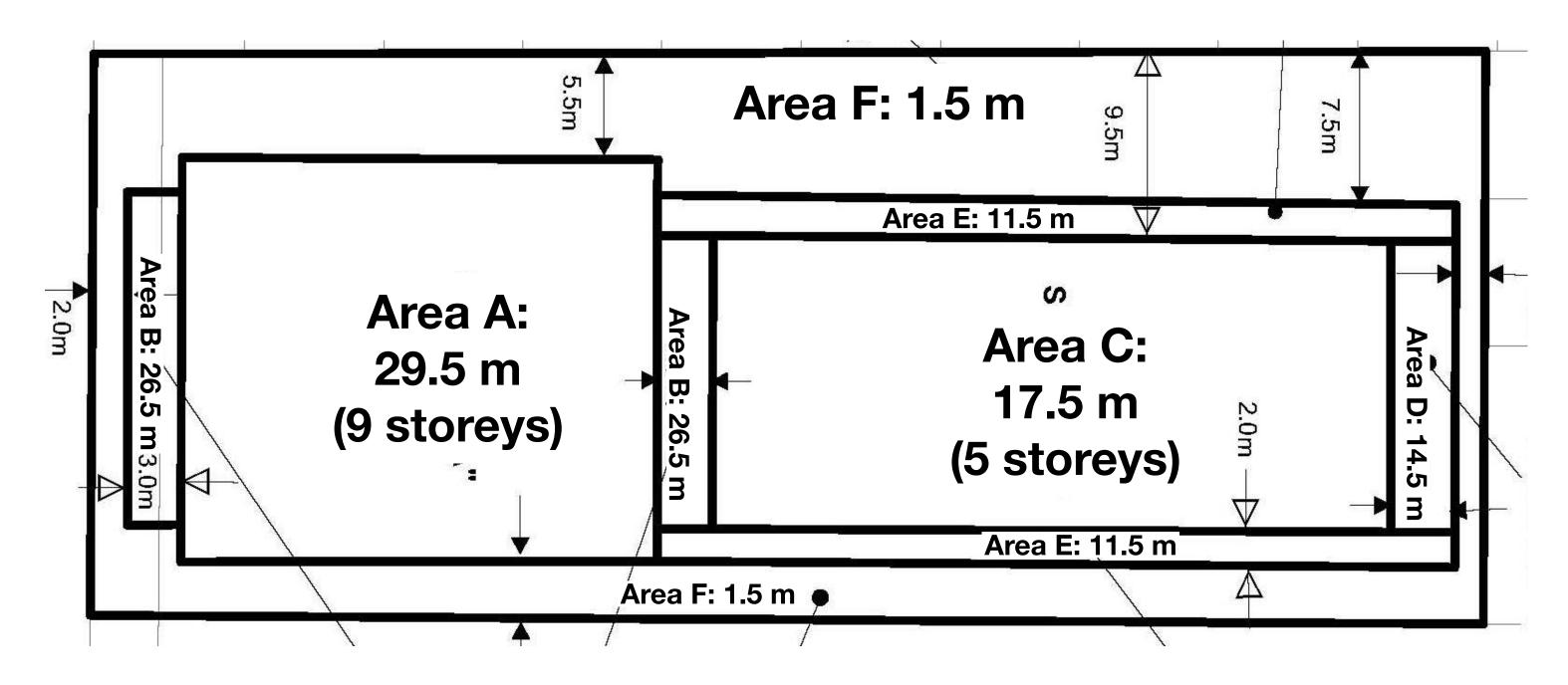
/ Built form set out by site-specific

/ Exception 2147 allows for zero vehicular parking for residents and sets an increased bicycle parking rate of 1 per

/ Exception 2147 also requires direct entrances from ground-floor units.

/ Proposal complies with the zoning.

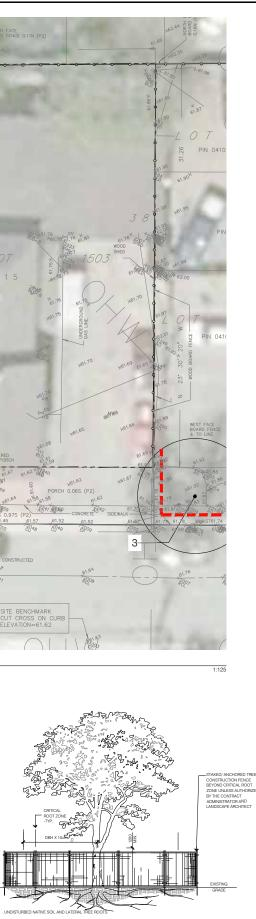
Zoning By-law - Site-Specific Schedule








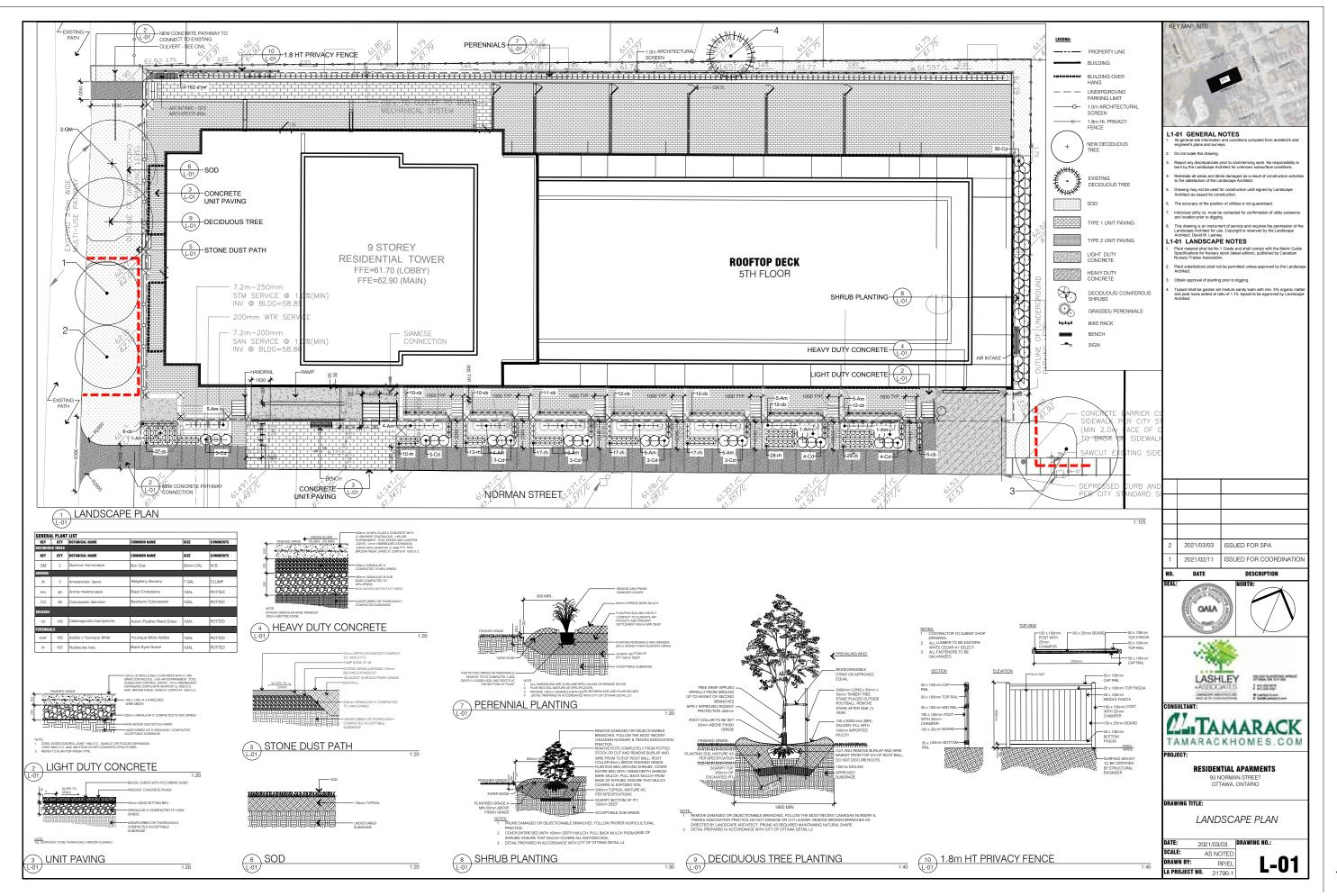
| NO. | TREE SPECIES | DBH (cm) | CONDITION | COMMENTS |
|-----|--|----------|-----------|----------|
| 1 | Burr Oak/ Quercus macrocarpa | 7 | Good | |
| 2 | Burr Oak/ Quercus macrocarpa | 6 | Good | |
| 3 | Common Buckthorn/ Rhamnus cathartica | 22 | Good | |
| 4 | Eastern White Cedar/Thuja occidentalis | 11 | Good | |

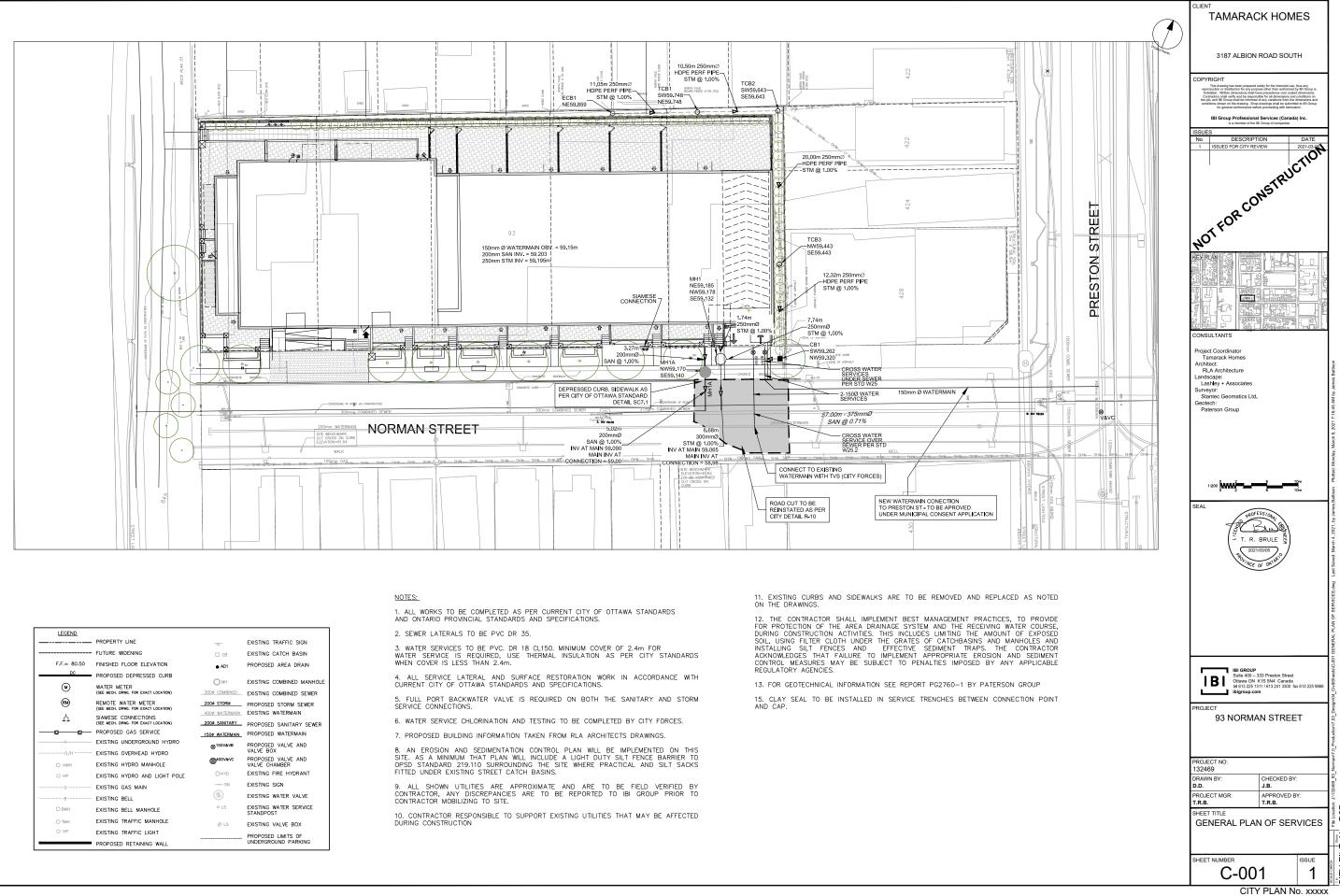






1.50



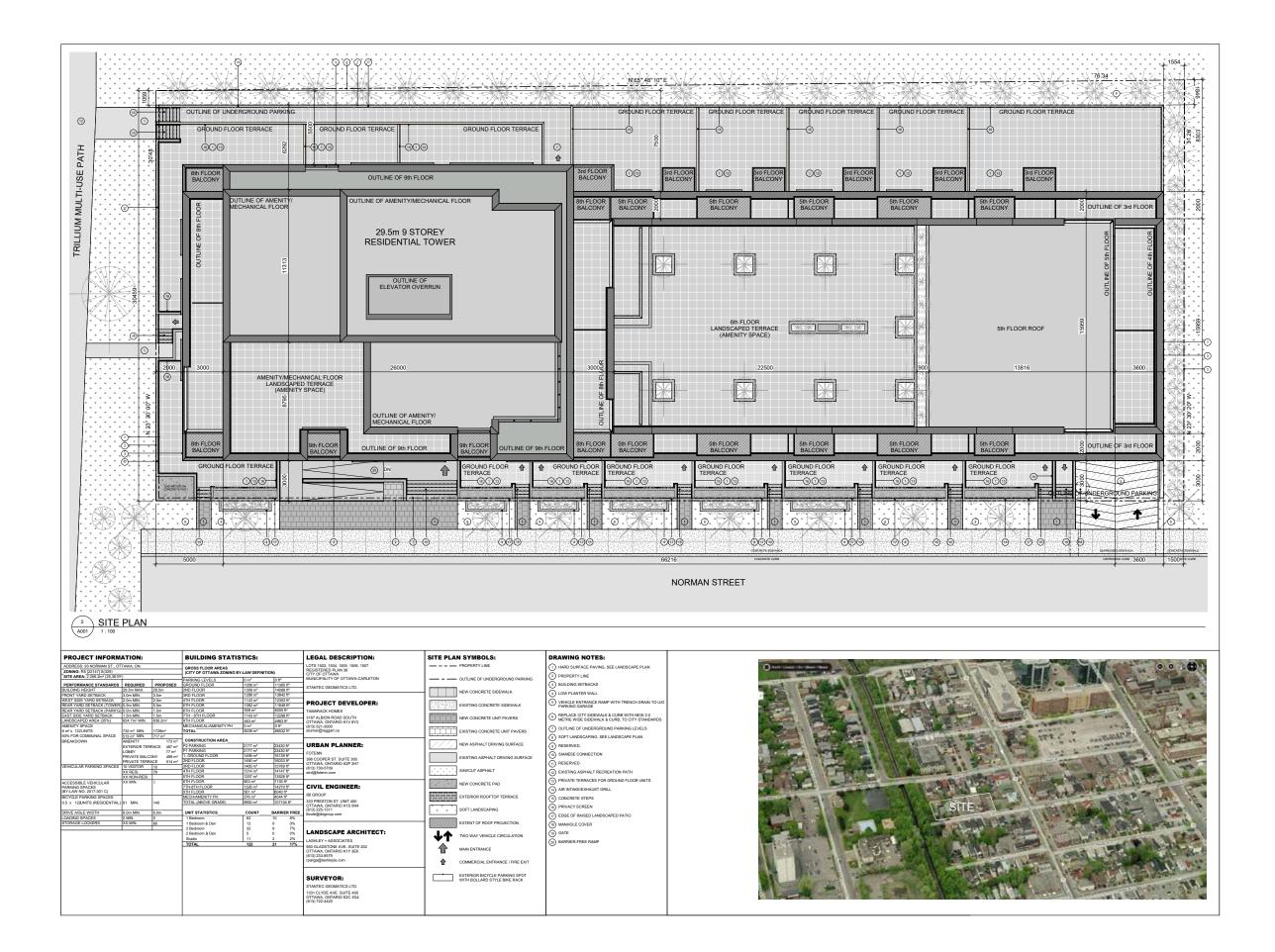


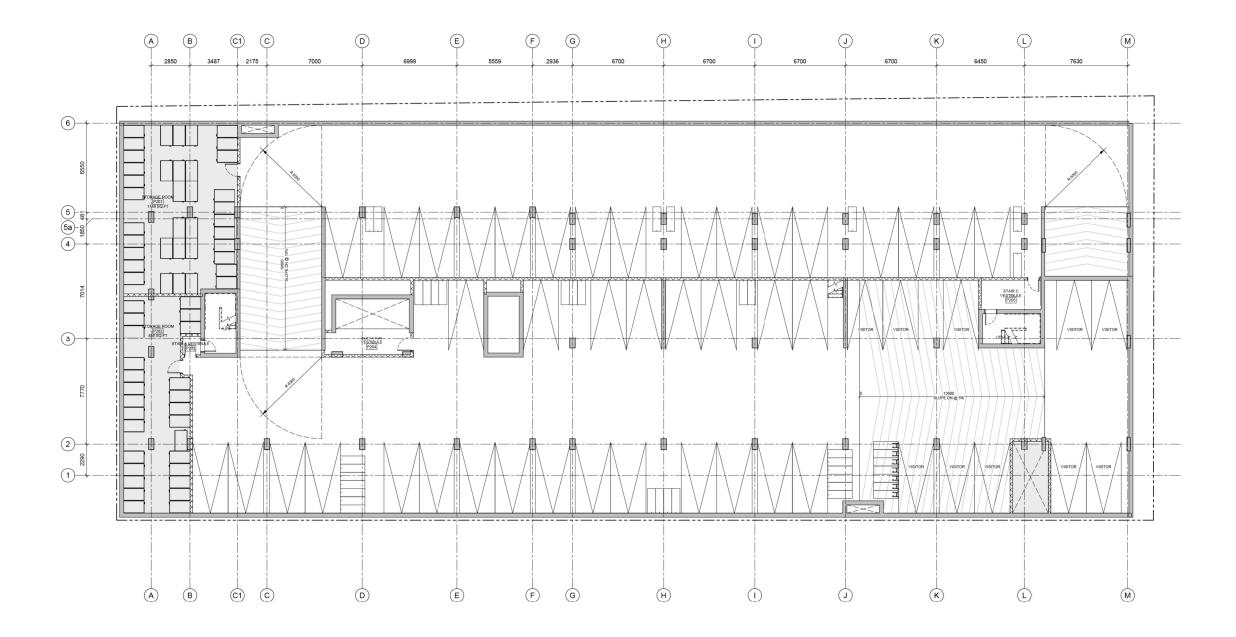
| LEGEND | | | |
|-------------|--|--------------------------|-------------------------------------|
| | PROPERTY LINE | -0- | EXISTING TRAFFIC SIGN |
| | FUTURE WIDENING | □ C8 | EXISTING CATCH BASIN |
| F.F.= 80.50 | FINISHED FLOOR ELEVATION | AD1 | PROPOSED AREA DRAIN |
| DC | PROPOSED DEPRESSED CURB | | |
| M | WATER METER | Омн | EXISTING COMBINED MANH |
| | (SEE MECH. DRWG. FOR EXACT LOCATION) | 300¢ COMBINED | EXISTING COMBINED SEWER |
| RM | REMOTE WATER METER (SEE MECH, DRWG, FOR EXACT LOCATION) | 200Ø STORM | PROPOSED STORM SEWER |
| | SIAMESE CONNECTIONS | 400¢ WATERMAIN | EXISTING WATERMAIN |
| | (SEE MECH. DRWG. FOR EXACT LOCATION) | 200¢ SANITARY | PROPOSED SANITARY SEW |
| <u> </u> | PROPOSED GAS SERVICE | 150¢ WATERMAIN | PROPOSED WATERMAIN |
| | EXISTING UNDERGROUND HYDRO | ⊗ ^{150V&VB} | PROPOSED VALVE AND |
| 0/H | EXISTING OVERHEAD HYDRO | 0.000000 | VALVE BOX |
| О НМН | EXISTING HYDRO MANHOLE | ⊗ ^{400V&VC} | PROPOSED VALVE AND VALVE CHAMBER |
| O HP | EXISTING HYDRO AND LIGHT POLE | ф-нүр | EXISTING FIRE HYDRANT |
| G | EXISTING GAS MAIN | SN | EXISTING SIGN |
| в | EXISTING BELL | ۲ | EXISTING WATER VALVE |
| ○ вмн | EXISTING BELL MANHOLE | o LS | EXISTING WATER SERVICE STANDPOST |
| O TMH | EXISTING TRAFFIC MANHOLE | LS | EXISTING VALVE BOX |
| O HP | EXISTING TRAFFIC LIGHT | | PROPOSED LIMITS OF |
| | PROPOSED RETAINING WALL | | UNDERGROUND PARKING |
| | | | |

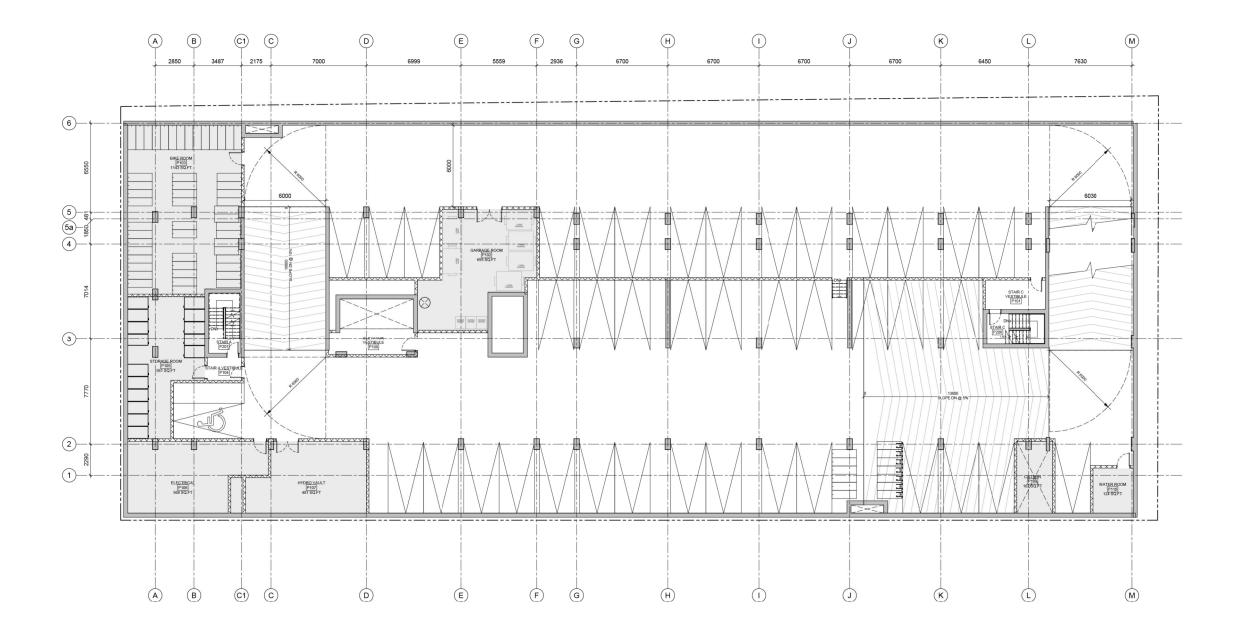
D07

_9 §Z FILE

≿

















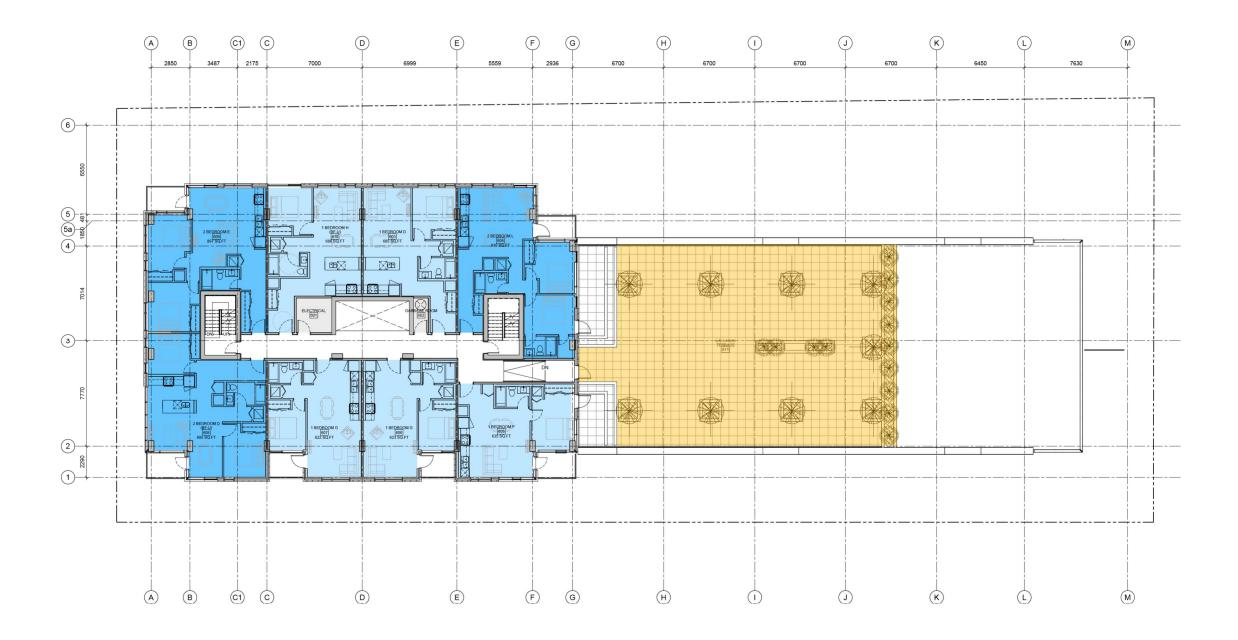




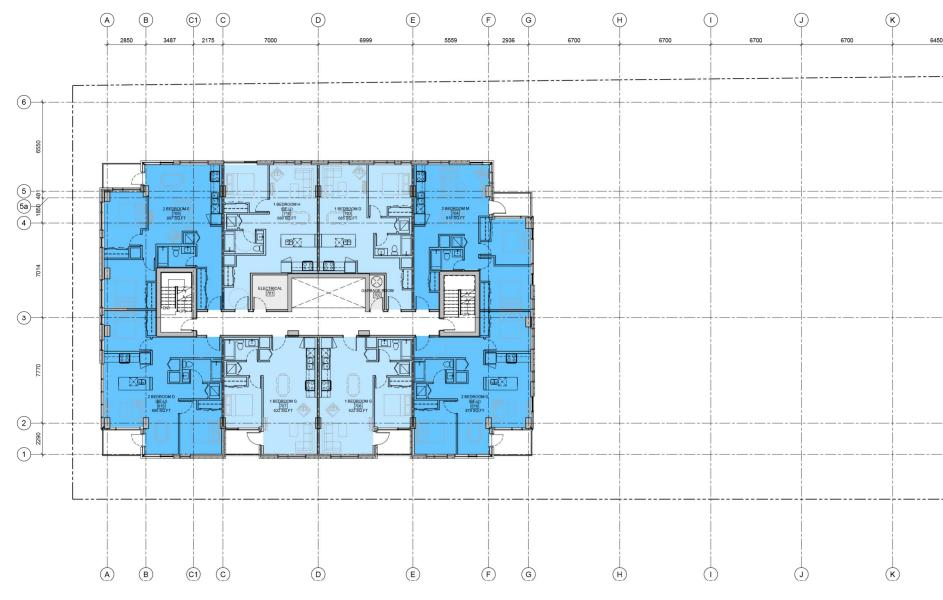




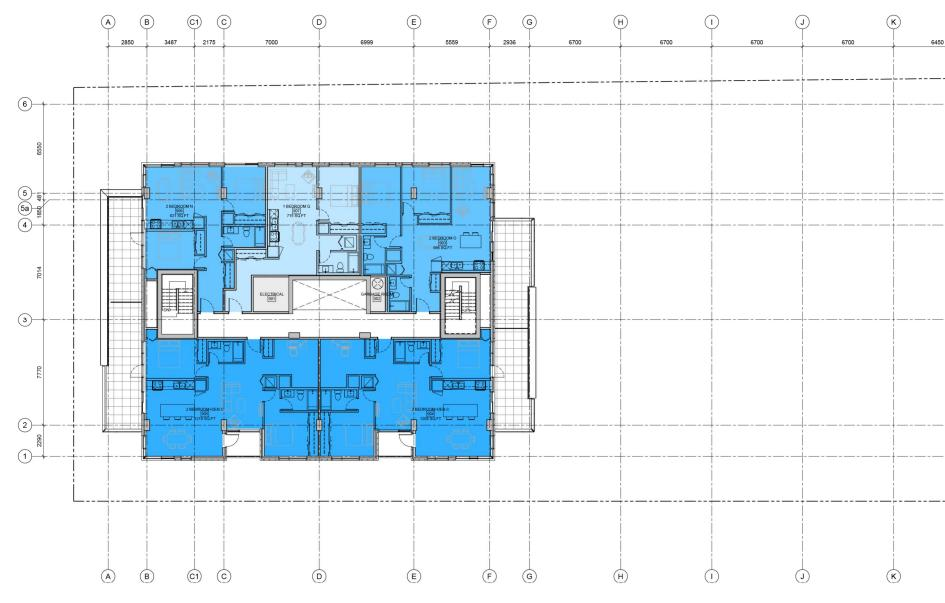




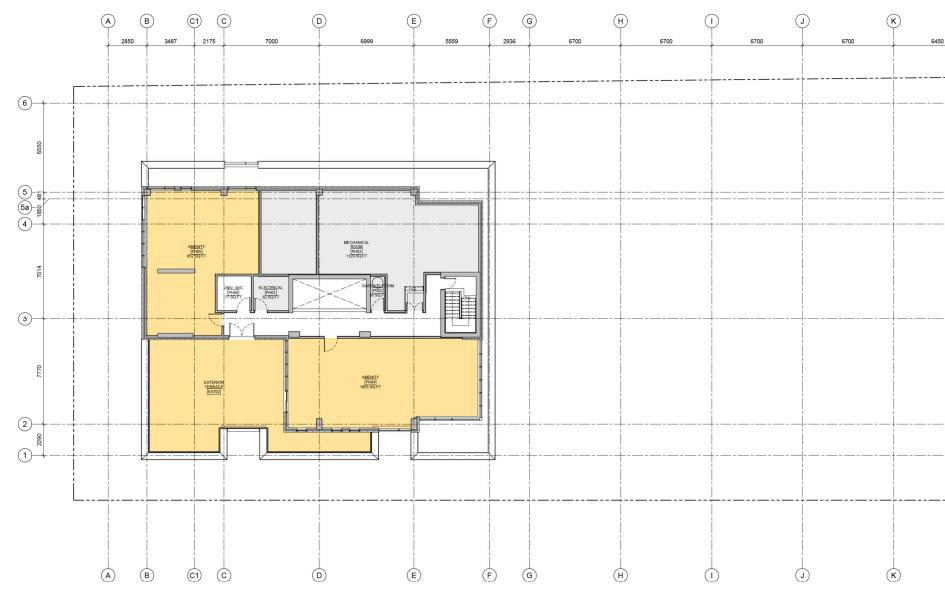




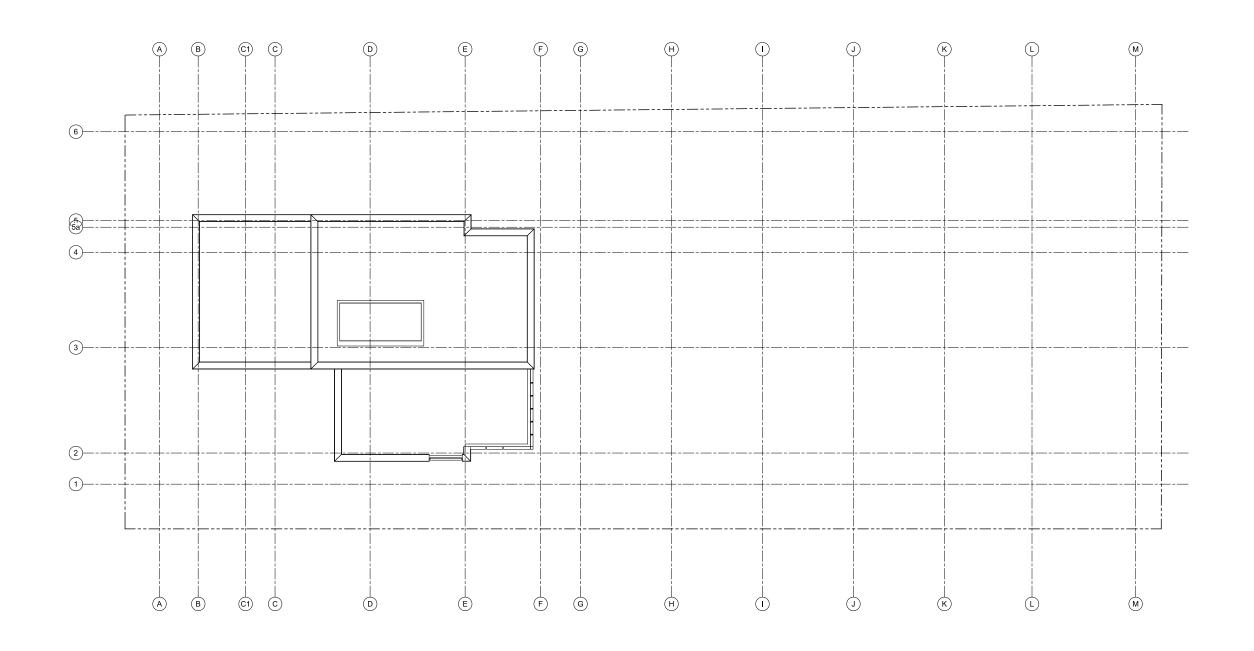






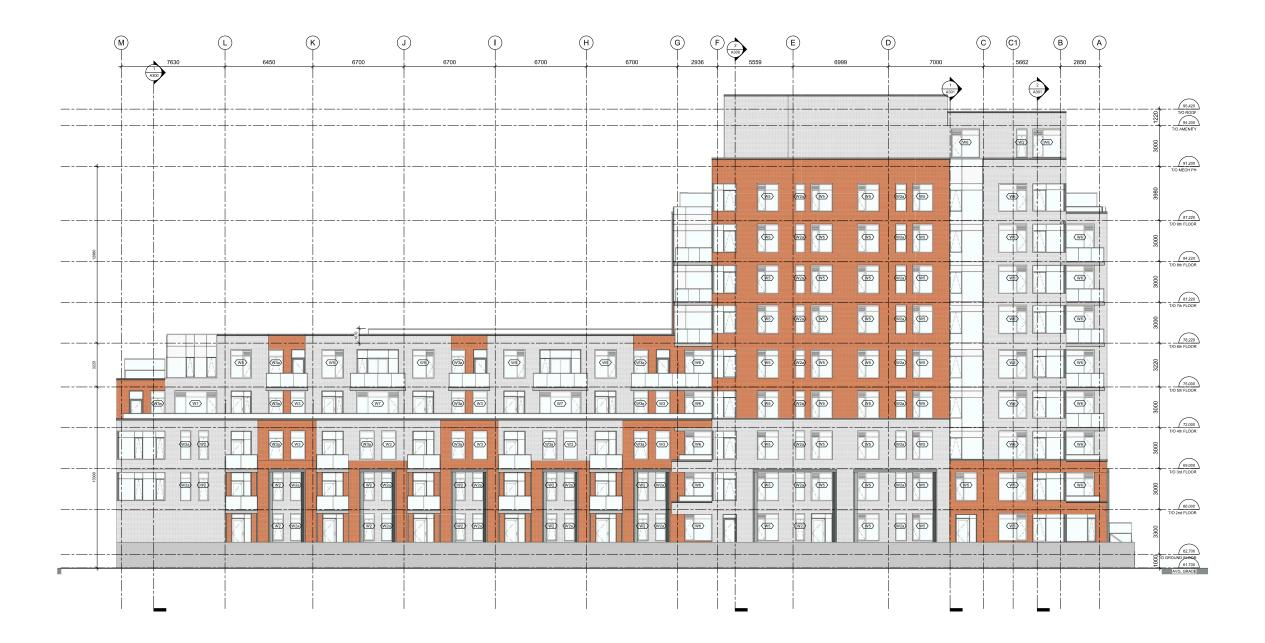


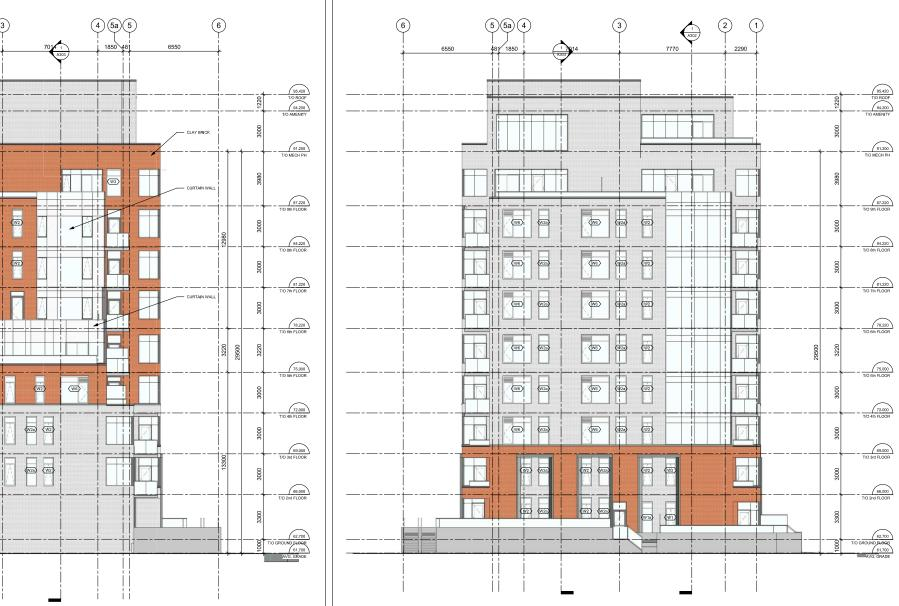


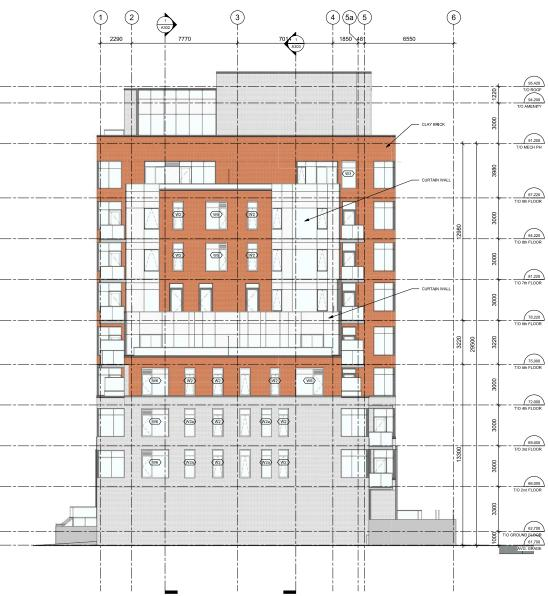




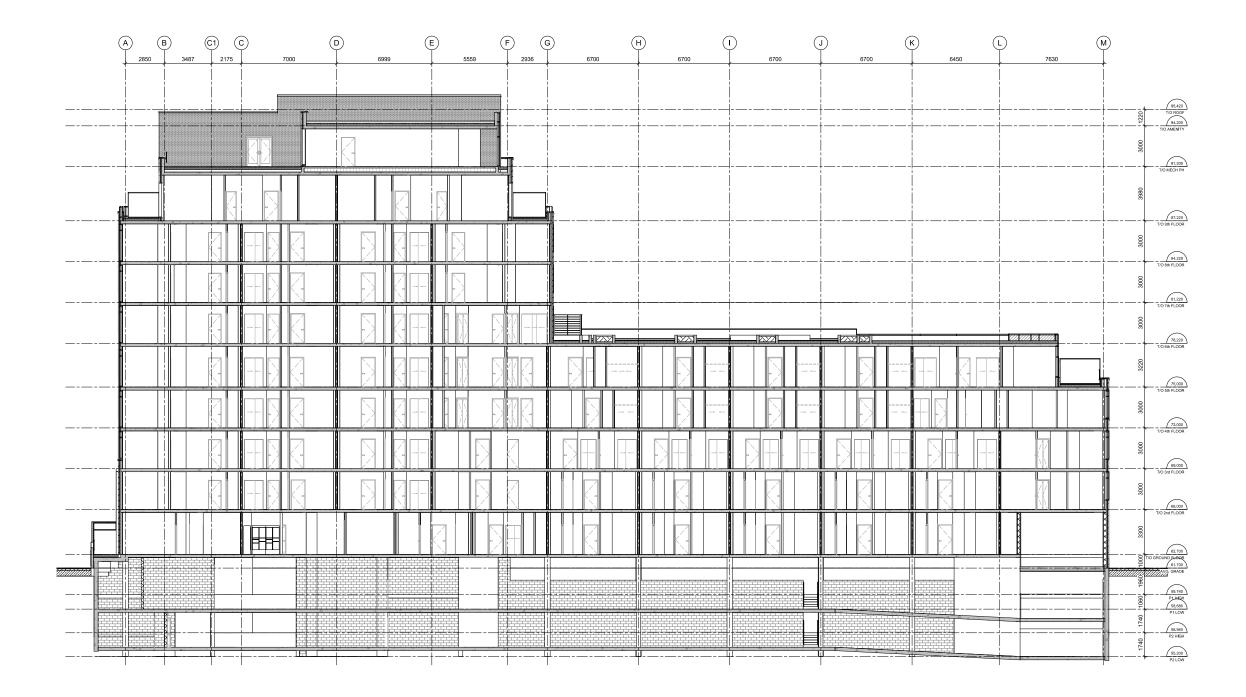












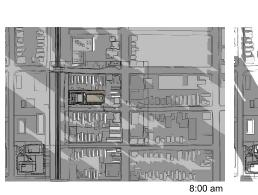
Þ



DECEMBER 21

T

JUNE 21, DST



damp-T

8:00 am

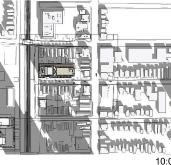


8:00 am

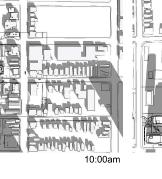
Contra

I.

AHHH



楟




ЛĒ

diminit.

- Poston

mrn -







LONUL

Ţ

- Ag

12:00 pm

המסלום היו



him

10110-

oppost:

wwg





2:00 pm

1000000000000000

ק-גטין

รูกการการ 🖸

Terretaria and a second second

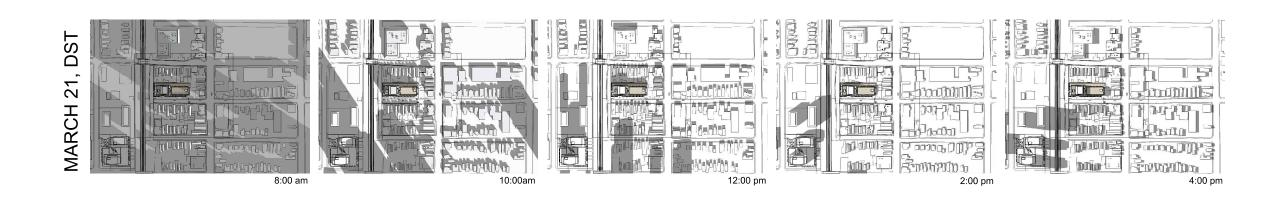




10:00am

12:00 pm

2:00 pm



h

둩

o H

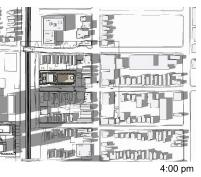
ה התמות

竹口

DUDO

Dallpl








4:00 pm

4



VIEW OF MAIN ENTRY LOOKING NORTH EAST









