

December 20, 2024 File: PE6680-LET.01R

Greystone Village Inc. 1737 Woodward Drive Ottawa. Ontario K2C 0P9

Attention: Mr. Evan Garfinkel

Subject: Phase I - Environmental Site Assessment Update

295, 325 and 355 Deschatelets Avenue

Ottawa, Ontario

patersongroup.ca

Consulting Engineers

Geotechnical Engineering

Environmental Engineering

Rural Development Design

Retaining Wall Design Noise and Vibration Studies

9 Auriga Drive

Hydrogeology

Materials Testing Building Science

K2E 7T9

Ottawa, Ontario

Tel: (613) 226-7381

Dear Sir,

Further to your request, Paterson Group (Paterson) conducted a Phase I -Environmental Site Assessment (Phase I ESA) Update for the aforementioned property. This report is an update of the previous Phase I ESA for the property addressed 175 Main Street, completed by Golder Associates and dated May, and is intended to meet the requirements of a Phase I ESA Update, as per the MECP Standard O.Reg. 153/04, as amended, under the Environmental Protection Act. This report is to be read in conjunction with the previous reports.

Site Information

The Phase I Property is located on the east and north side of Deschâtelets Avenue in the City of Ottawa, Ontario. The Properties are bounded by Des Oblats Avenue to the north and Deschâtelets Avenue to the south and west.

The Phase I Properties are irregularly shaped with an approximate total footprint of 1.3 ha. The site is situated in a municipally serviced area occupied primarily by residential properties and some commercial properties. The Phase I Property is currently vacant and undeveloped with no buildings or permanent structures on-site.



Records Review

Phase I ESA Study Area Determination

A radius of approximately 250m was determined to be appropriate as a Phase I Study Area for this assessment. Properties outside the 250m radius are not considered to have the potential to impact the Phase I Property, based on their separation distance.

First Developed Use Determination

Based on aerial photographs and the documentation reviewed, the Phase I Property have never been developed, but was parkland associated with a convent constructed in 1885.

Previous Engineering Reports

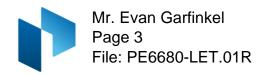
The following reports were reviewed prior to conducting this assessment:

□ Phase I Environmental Site Assessment, Oblates Property, 175 Main Street Ottawa, Ontario, prepared by Golder associates, dated May 2016.

According to the 2016 Phase I ESA which encompasses the subject and surrounding properties which comprised the original 175 Main Street site, the larger property was first developed as a convent in 1885 with additions and extensions being added in the 1920's, 1940's, 1948, 1950, and 1958; however, the Phase I Property itself has always been parkland.

Several Areas of Potential Environmental Concern (APECs) were identified on the 175 Main Street property, consisting of:

A small garage identified on the northeast side of the main building (stated to be
northwest in the original report) which reportedly was used for minor repairs and oil changes since the 1940's.
Two (2) Aboveground Storage Tanks (ASTs) containing Diesel Fuel, and one (1)
Underground Storage Tank (UST) containing Gasoline.
Numerous pole and pad mounted transformers.
The presence of the former ST. Paul University Dump on the south side of the
175 Main Street property, and the properties addressed 223 and 249 Main
Street.
Fill of an unknown composition and possible spreading of coal ash on the east
side of the 175 Main Street property along the Rideau River.
Fill containing construction debris, asphalt, and concrete on the south side of the
175 Main Street property and along the Rideau River.



None of the identified APECs are located on the current Phase I Property with the possible exception of the presence of Fill containing construction debris, asphalt, and concrete which was identified close to the southern portion of the property addressed 355 Deschatelets Avenue.

The 2016 Phase I ESA also identified 5 Potentially Contaminating Activities (PCAs) on nearby properties within a 250m radius of the subject property:

The presence of a former Retail Fuel Outlet (RFO) at the property addressed 129
Main Street.
The presence of a former Coal Tar Distillery and associated landfill, classified as a Group I Industrial site at properties addressed 170, 180, and 190 Lees Avenue
to the north and northeast.
The presence of the former Riverside dump on the opposite side of the Rideau
River.
The presence of the former Lees Avenue landfill at the property addressed 160
Lees Avenue to the north and northeast.
The presence of a former Royal Canadian Engineers workshop, classified as a Group II Industrial Site, at the property addressed 160 Lees Avenue.

Due to separation distances and/or being separated by the Rideau River, only the later 2 PCAs were considered to represent APECs for the 175 Main Street property. These APECs were not considered to have impacted the portion of the subject property that constitute the current Phase I Property.

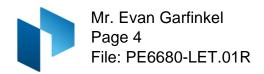
As a result of these findings a, Phase II ESA was recommended and carried out.

'Phase Two Environmental Site Assessment, Oblates Property, RSC #2, 175 Main Street, Ottawa, Ontario', prepared by Golder Associates, dated September 2016.

Following the 2016 Phase I ESA, the 175 Main Street property was divided into 3 parcels identified as RSC #1, RSC #2, and RSC #3 each of which were subject to a Phase II ESA as recommended by the 2016 Phase I ESA. The parcel identified as RSC #2 encompasses the current Phase I Property and neighbouring properties to the northeast, southeast, and west.

A total of 9 boreholes and 28 test pits were placed on the RSC #2 site, of which 2 boreholes and 5 test pits were located on the current Phase I Property. Various layers of debris free fill were identified on the current Phase I Property extending to between 0.8m to 1.7m below ground surface.

A total of 6 fill samples from the current Phase I Property were submitted to for analytical testing of PAH and metals parameters, 1 sample was also submitted for



PHCs F1-F4 and BTEX analysis. All samples from the current Phase I Property tested met the applicable Table 3 Residential/Parkland/Institutional (RPI) standards.

A total of 4 groundwater monitoring wells were installed, 1 of which was located on the current Phase I Property. Two (2) groundwater samples were submitted for analytical testing, 1 for PAH analysis and the other for metals. Both samples from the current Phase I Property tested met the applicable Table 3 Ground Water standards.

The Phase II ESA concluded that remediations would be necessary at various locations on the RSC #2 site, however none were within the current Phase I Property. These remediations were conducted in 2016 and resulted in the removal of all soil exceeding Table 3 standards. A Record of Site Condition was subsequently filed with the MECP for the RSC #2 lands which include the current Phase I Property, a copy of the RSC certificate and letter of acknowledgment for the Phase I Property are appended to this report.

Historical Review and Records Update

Ministry of the Environment, Conservation and Parks (MECP) Instruments

A response from the MECP Freedom of Information (FOI) office regarding a request for information with respect to certificates of approval, permits to take water, certificates of property use or any other similar MECP issued instruments for the Phase I Property was received on November 20th, 2024. This response includes records pertaining certificates of approval and permits to take water were included in this response. No potential environmental risks to the Phase I Property were identified.

A copy of the response has been appended to this report.

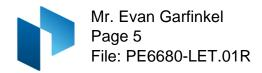
MECP Submissions

A response from the MECP FOI office regarding a request for information with respect to reports related to environmental conditions for the Phase I Property was received on November 20th, 2024. This response includes records pertaining RSCs for the 3 properties which comprised the original 175 Main Street site, the details of these RSCs are outlined below. No potential environmental risks to the Phase I Property were identified.

A copy of the response has been appended to this report.

MECP Incident Reports

A response from the MECP FOI office regarding a request for information with respect to records concerning environmental incidents, orders, offences, spills, discharges of contaminants or inspections maintained by the MECP for the site or adjacent properties



was received on November 20th, 2024. No incident records were included in the response, therefore no potential environmental risks to the Phase I Property were identified.

A copy of the response has been appended to this report.

MECP Waste Management Records

A response from the MECP FOI office regarding a request for information with respect to waste management records was received on November 20th, 2024. No waste management records were included in the response, therefore no potential environmental risks to the Phase I Property were identified.

A copy of the response has been appended to this report.

MECP Brownfields Environmental Site Registry

A search of the MECP Brownfields Environmental Site Registry was conducted as part of this assessment for the site, neighbouring properties and the general area of the site. Four (4) Records of Site Condition (RSCs) were filed for the Phase I Property and other properties within a 250m radius of the Phase I Property.

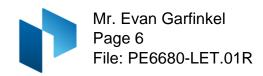
Three (3) of the identified RCSs pertain to parcels comprising the original 175 Main Street Phase I ESA property, including the current Phase I Properties, which were filed following Phase II ESAs and subsequent remediations of each property. Based on a review of the available RSC documents the soil and groundwater present on the Phase I Property complies with the applicable MECP Table 3 Residential standards.

The remaining RSC identified pertains to the property addressed 129 Main Street and was filled in November 2007 by Paterson Group. Due to the separation distance (approximately 150m) the RSC for 129 Main Street is not considered to represent an environmental concern to the Phase I Property.

A copy of the RSC certificate and letter of acknowledgment for the Phase I Property are appended to this report.

Technical Standards and Safety Authority (TSSA)

The TSSA, Fuels Safety Branch in Toronto, was contacted electronically on August 21, 2024, to inquire about current and former underground storage tanks, spills and incidents for the site and neighbouring properties. A response from the TSSA indicated that no records were listed in the TSSA registry for the Phase I Property or neighbouring properties. A copy of the TSSA response has been appended to this report.



City of Ottawa Historical Land Use Inventory (HLUI)

A response to a requisition form submitted to the City of Ottawa to request information from the City's Historical Land Use Inventory (HLUI) database for records pertaining to the Phase I Property as well as any properties situated within the Phase I Study Area was received on November 1, 2024. A review of the records identified 3 previously unidentified records pertaining to printing, sign and display manufacturing, and laundry activities at the property addressed 196 Main Street. These activities ended prior to the 2016 remediations, therefore they are not considered to represent an ongoing environmental risk to the Phase I Property. All remaining records identified are outside the study area or were addressed in the original environmental assessments.

A copy of the response has been appended to this report.

Environmental Risk Information Service (ERIS) Report

An ERIS (Environmental Risk Information Service) Report was obtained for Phase I Property and surrounding lands as part of this Phase I ESA. It should be noted that the ERIS report includes information that can normally be obtained through the MECP FOI, MECP well records search as well as several other records (i.e., incident reports, waste generators, etc.). The complete ERIS report has been appended to this report.

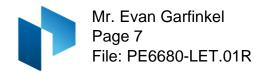
□ On-Site Records:

A total of five (5) records were identified for the Phase I Property, one (1) of which is a former ERIS search. One (1) of the records identified pertains to an RSC filled in September 2016, which is discussed in a previous section of this report (see MECP Brownfields Environmental Site Registry). The three (3) remaining records pertain to Environmental Compliance Approval (ECA) records for the Phase I Property. The records are limited to municipal and private sewage works and are not considered to pose an environmental risk to the Phase I Property.

□ Off-Site Records:

A total of 86 records from various databases were identified for surrounding properties within the Phase I Study Area, 9 of which are historical ERIS searches.

The ERIS report identified three (3) RSCs within the Phase I Study Area. Two (2) of RSCs identified pertain to adjacent properties which were originally part of the larger 175 Main Street property which included the Phase I Property and are discussed in a previous section of this report (see MECP Brownfields Environmental Site Registry). The remaining RSC identified pertains to the property addressed 129 Main Street and is discussed below.



There are twelve (12) records for the property addressed 129 Main Street, one of which is an RSC which was filed following a remediation of the property in 2007. The remaining records pertain to fuel storage tanks on the property, all of which are dated prior to the 2007 remediation. Due to the separation distance (approximately 150m) and an RSC identifying the property as being remediated in 2007, prior to the 2016 investigations, these records are not considered to represent an ongoing environmental concern.

The ERIS report identified 31 Ontario Waste Generator Records.

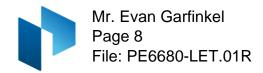
Eight (8) records were identified for the property addressed 175 Main Street. Five (5) of the records pertain to waste oils and lubricants at the property until 2005, prior to the 2016 investigations and are not considered to represent an ongoing environmental concern. The remaining records are registered to EQ homes for 2016 and 2017, based on the available information these records pertain to the remediation of the former 175 Main Street property and are not considered to represent an environmental concern to the Phase I Property.

The remaining Ontario Waste Generator Records pertain to medical wastes or have a separation distance of greater than 150m and are not considered to represent an environmental concern to the Phase I Property.

The ERIS report identified 6 Ontario Spill Records. One (1) of the records identified pertains to sanitary waste; due to the nature of sanitary waste this record is not considered to represent an environmental concern to the Phase I Property. One (1) of the records identified pertains to 6L of coolant spilled onto the road at 123 Main Street; due to the separation distance (approximately 240m) this record is not considered to represent an environmental concern to the Phase I Property. The remaining records identified occurred prior to the 2016 Remediation of the Phase I Property and are not considered to represent an ongoing environmental concern.

The ERIS report identified 1 Anderson's Waste Disposal Sites record approximately 35m south of the Phase I Property pertaining to the St Paul University dump which operated until 1938. Due to the records identifying operations ending prior to the 2016 investigations these records are not considered to represent an ongoing environmental concern.

The remaining records identified by the ERIS report are not considered to represent an environmental concern to the Phase I Property.



MECP Water Well Records

A search of the MECPs website for all drilled well records within 250 m of the Phase I Property was conducted on August 22, 2024. Seventeen (17) well records were identified within Phase I Study Area all of which pertain to monitoring wells and well decommissioning.

Aerial Photographs

Historical aerial photographs of the Phase I Study Area for years following the latest aerial photograph reviewed as part of the 2016 Phase I ESA from 2011 were obtained from the City of Ottawa's mapping website geoOttawa. Based on a review of these photographs, the following observations have been made:

- 2017 No significant changes have been made to the Phase I Property. Construction and associated activities can be seen adjacent to the Phase I Property to the south, east, and northeast. Construction can also be seen to the northwest on the property addressed 170 Main Street.
- The 295 and 355 Deschâtelets Avenue parts of the Phase I Property have been stripped and appear to be occupied by a site office and stagging/storage area. Construction activities to the south, northeast, and northwest have been completed. Parts of the building to the east have been demolished.

Property Owner Representative Interview

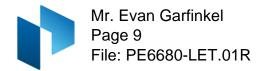
Mr. Evan Garfinkle with Regional Group was interviewed as part of this Phase I ESA Update. His answers to questions have been integrated into other sections of this report.

Site Reconnaissance

A site visit was conducted on August 22, 2024. Mr. Grant Paterson from the Environmental Department of Paterson Group conducted the site inspection. In addition to the site, the uses of neighbouring properties within the Phase I Study Area were also assessed at the time of the site visit.

Buildings and Structures

No permanent buildings or structures were observed on the Phase I Properties however, several construction trailers and seacans were observed on the south and central portions of the Phase I Property.



Site Features

The 295 and 355 Deschâtelets Avenue parts of the Phase I Property currently consist of vacant land being used for construction staging and storage and site trailers.

The 325 Deschâtelets Avenue part of the Phase I Property currently consists of lightly vegetated land with an asphalt laneway running east to west and a site trailer in the center of the property. A gravel access road runs north to south along the eastern side of the property.

Site drainage primarily occurs through infiltration on the Phase I Properties. The topography of the Phase I Properties slopes downward towards the edges of the properties. The regional topography slopes down towards the east in the direction of the Rideau River.

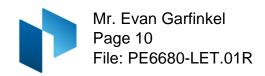
Two active ASTs were identified on the east side of the 325 Deschâtelets Avenue part of the Phase I Property, located on the asphalt laneway. Paterson was informed that the tanks are used for fueling of various construction vehicles and equipment associated with the on-going residential development in the vicinity of the Phase I Property. The tanks were noted to be in good condition at the time of the site inspection, with no signs of spills, staining, or odours observed in their vicinity. The presence of these tanks is not considered to represent an environmental concern to the Phase I Property.

No evidence of ozone-depleting substances (ODSs), underground storage tanks (USTs) or chemical storage was observed on the Phase I Property at the time of the site inspection.

A pad mounted transformer installed after the 2016 Phase II ESA was identified on the northeast side of the Phase I Property. The transformer was observed to be in good condition with no leaks or staining noted during the site visit. Due to the recent age of the transformer, its presence is not considered to represent an environmental concern to the Phase I Property.

No underground structures, drains, pits or sumps were observed on the exterior of the Phase I Property at the time of the site visit.

A layer of imported crushed stone material was present across the majority of the Phase I Properties except for the locations of the future parkland. This material is considered to be clean material and does not represent an environmental concern on the Phase I Property.



Neighbouring Properties

An inspection of the neighbouring properties was conducted from publicly accessible roadways at the time of the site visit. Land use adjacent to the Phase I Property was as follows:

North –	Des Oblats Avenue, followed by Residential dwellings;		
South –	Deschâtelets Avenue, followed by Residential dwellings and development;		
East –	Former convent;		
West -	Deschâtelets Avenue, followed by Residential dwellings.		

An automotive service garage was identified at the property addressed 115 Main Street, approximately 185m northwest of the Phase I Property. Due to the separation distance its presence is not considered to represent an environmental concern to the Phase I Property.

Assessment of Uncertainty and/or Absence of Information

The information available for review as part of the preparation of this Phase I-ESA Update is considered to be sufficient to conclude that there are no APECs on the Phase I Property. A variety of independent sources were consulted as part of this assessment, and as such, the conclusions of this report are not affected by uncertainty which may be present with respect to the individual sources.

Conclusions

The results of the records review, research, and site inspection indicated that there are no new potential environmental concerns regarding the subject site since the 2016 Phase I ESA. Based on the findings of this Phase I ESA Update, in our opinion, a Phase II Environmental Site Assessment is not required for the Phase I Property.

Statement of Limitations

This Phase I - Environmental Site Assessment Update report has been prepared in general accordance with O.Reg. 153/04, as amended. The conclusions presented herein are based on information gathered from a historical review and field inspection program. The findings of the Phase I ESA Update are based on a review of readily available geological, historical and regulatory information and a cursory review made at the time of the field assessment. The historical research relies on information supplied by others, such as local, provincial, and federal agencies and was limited within the scope-of-work, time, and budget of the project herein.

Should any conditions be encountered at the subject site and/or historical information that differ from our findings, we request that we be notified immediately in order to allow for a reassessment.

This report was prepared for the sole use of Greystone Village Inc. Permission and notification from Greystone Village Inc. and this firm will be required to release this report to any other party.

We trust that this submission satisfies your current requirements. Should you have any questions, please contact the undersigned.

Paterson Group Inc.

Gpat

Grant Paterson, Technologist

2

Mark S. D'Arcy, P.Eng., Q.P.ESA

Report Distribution:

☐ Greystone Village Inc. - Mr. Evan Garfinkel

Paterson Group





Mr. Evan Garfinkel Page 12

File: PE6680-LET.01R

Attachments:

Figure 1 - Key Plan
Aerial Photographs
Drawing PE6680-1 - Site Plan
Drawing PE6680-2 – Surrounding Land Use Plan
FOI Response
RSC Certificate
RSC Letter of Acknowledgment

☐ TSSA Correspondence

☐ HLUI Response

☐ ERIS Report



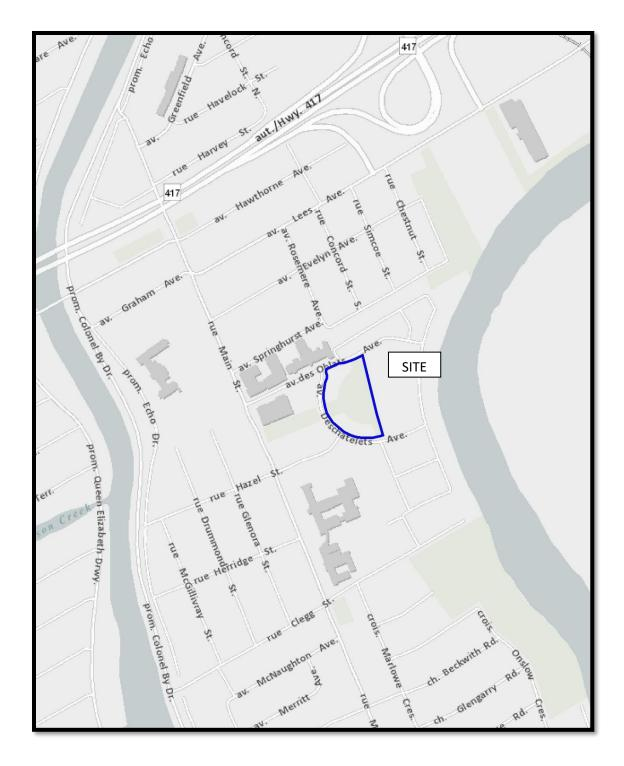


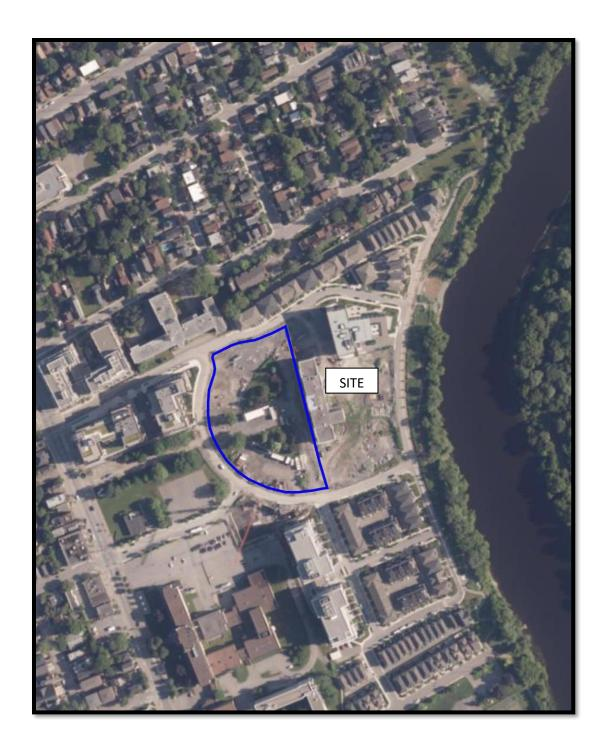
FIGURE 1
KEY PLAN





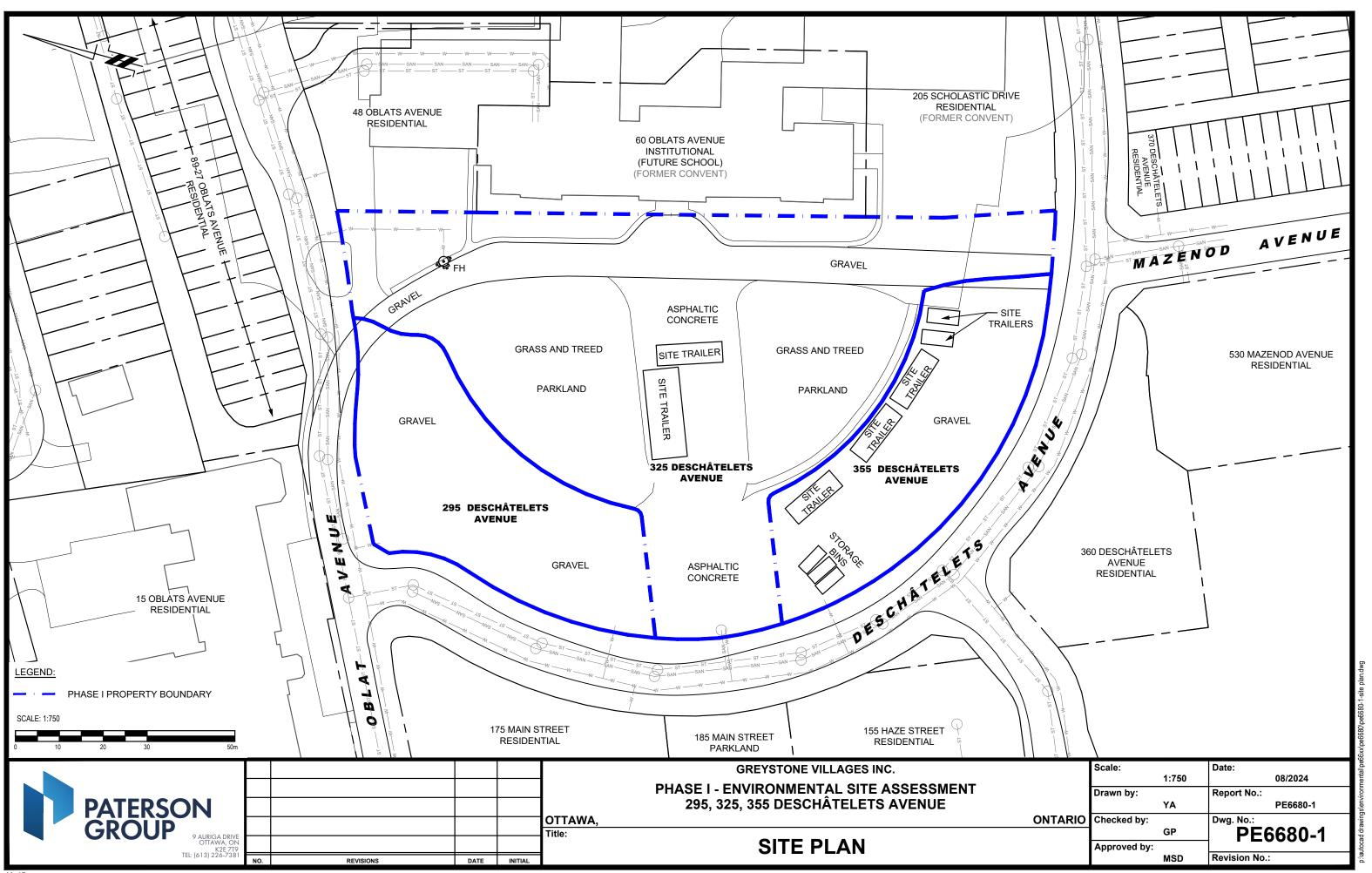
AERIAL PHOTOGRAPH 2017

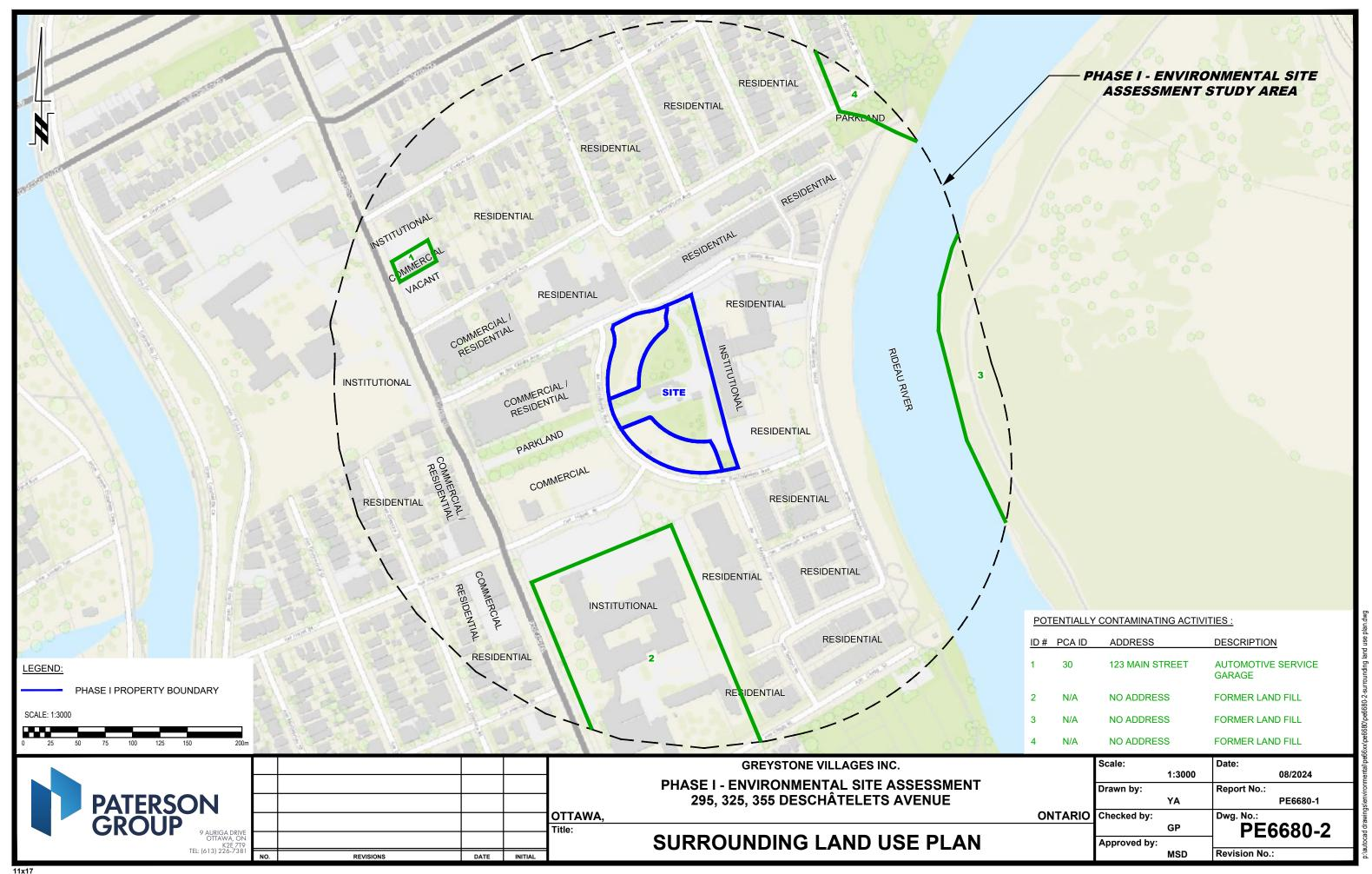




AERIAL PHOTOGRAPH 2022







Ministry of the Environment, Conservation and Parks

Corporate Services Branch 40 St. Clair Avenue West Toronto ON M4V 1M2

Ministère de l'Environnement, de la Protection de la nature et des Parcs

Direction des services ministériels 40, avenue St. Clair Ouest Toronto ON M4V 1M2



November 20, 2024

Grant Paterson
Paterson Group Inc.
9 Auriga Drive
Ottawa, Ontario K2E 7T9
gpaterson@patersongroup.ca

Dear Grant Paterson:

RE: MECP FOI A-2024-05732, Your Reference #: PE6680 – Record Release Letter

This letter is further to your request made pursuant to the Freedom of Information and Protection of Privacy Act (the Act) relating to:

295, 325, and 355 Deschâtelets Avenue (Known historical 175 Main Street), Ottawa

Timeframe: January 1st, 1900 to August 28th, 2024

Attached is a copy of the records.

You may request a review of my decision within 30 days from the date of this letter by contacting the Information and Privacy Commissioner/Ontario at http://www.ipc.on.ca. Please note there may be a fee associated with submitting the appeal.

If you have any questions, please contact Starlynn Bourque at 705-507-5049 or starlynn.bourque@ontario.ca.

Yours truly,

for

Josephine DeSouza Manager, Access and Privacy Office

Starlynn Bourque

Attachment



Ministry of the Environment and Climate Change

Environmental Approvals: Access and Service Integration Branch

135 St. Clair Avenue West 1* Floor Toronto ON: M4V 1P5 Tet:: 416 314-8001 Fax:: 416 314-8452 Ministère de l'Environnement et de l'Action en matière de changement climatique

Direction de l'accès aux autorisations environnementales et de l'intègration des services.

135, avenue St. Clair Ouest Rez-de-chaussée Toronic ON M4V 1P5 Tét: 416 314-8001 Tétéc: 416 314-8452

Via Email

November 3, 2017

DAVID KARDISH GREYSTONE VILLAGE INC. 1737 WOODWARD DRIVE, 2ND FLOOR OTTAWA ON K2C 0P9

Dear DAVID KARDISH:

Record of Site Condition Number 224044 Has Been Filed in the Environmental Site Registry for 175 MAIN STREET, OTTAWA

Pursuant to paragraph 3 of subsection 168.4(3.1) of the *Environmental Protection Act*, this is a written acknowledgment that Record of Site Condition (RSC) number 224044 has been filed in the Environmental Site Registry on November 3, 2017.

An electronic copy of this RSC can be viewed and downloaded from the Environmental Site Registry located here:

https://www.lrcsde.lrc.gov.on.ca/BFISWebPublic/pub/searchFiledRsc_search?request_locale=en

If you have any questions or require additional information, please contact Colin Lacey, Brownfields Filing and Review, at 416-326-2945.

Regards,

Colin Lacey

G70 (20)

Director

Subsection 168.4(3), Environmental Protection Act

Attachment

Paul A. Hurst, Golder Associates Ltd.

District Manager, Ottawa District Office, MOECC

File No.: 18-206



Record of Site Condition Under Part XV.1 of the Environmental Protection Act

Summary

Record of Site Condition Number	224044
Date Filed to Environmental Site Registry	2017/11/03
Certification Date	2017/08/23
Current Property Use	Residential
Intended Property Use	Residential
Certificate of Property Use Number	No CPU
Applicable Site Condition Standards	Full Depth Generic Site Conditions Standard, with Non-potable Ground Water, Coarse Textured Soil, for Residential property use
Property Municipal Address	175 MAIN STREET, OTTAWA, ON, K1S 1C3

Notice to Readers Concerning Due Diligence

This record of site condition (RSC) has been filed in the Environmental Site Registry to which the public has access and which contains a notice advising users of the Environmental Site Registry who have dealings with any property to consider conducting their own due diligence with respect to the environmental condition of the property, in addition to reviewing information in the Environmental Site Registry.

Contents of this Record of Site Condition

This RSC consists of this document which is available to be printed directly from the Environmental Site Registry as well as all supporting documentation indicated in this RSC to have been submitted in electronic format to the Ministry of the Environment and Climate Change.

Part 1: Property Ownership, Property Information and Owner's Certifications

Information about the owner who is submitting or authorizing the submission of the record of site condition

Owner name	GREYSTONE VILLAGE INC.
Owner type	Firm, corporation or partnership
Authorized person	DAVID KARDISH:
Mailing address	1737 WOODWARD DRIVE, 2ND FLOOR, OTTAWA Ontario, Canada
Postal Code	K2C 0P9
Phone	(613) 230-2100
Fax	
Email address	dkardish@regionalgroup.com:

Information about the agent

Agent name	PAULAHURST
Mailing address	1931 ROBERTSON ROAD, OTTAWA Ontario, Canada
Postal Code	K2H 5B7
Phone.	(613) 592-9600
Fax	
Email address	phurst@golder.com

Record of site condition property location information

Municipal address(es)	175 MAIN STREET, OTTAWA, ON K1S 1G3
Municipality	Ottawa
Legal description	See attached Lawyer's letter
Assessment roll number(s)	06-14-031-601-61900
Property identifier number(s)	04203-0846 (LT)

Record of site condition property geographical references.

Coordinate system	TUIM:
Datum	NAD 83
Zone	40
Easting	4.77 566 374
Northing	5,028,814.26

Record of site condition property use information

The following types of property uses are defined by the Regulation: Agricultural or other use, Commercial use, Community use, Industrial use, Institutional use, Parkland use, and Residential use.

Current property use	Residential
Intended property use	Residential
Certificate of property	No
use has been issued	
under section 168.6 of	
the Environmental	*
Protection Act	

Please see the signed statements of property owner, or agent, or receiver at the end of this record of site condition

The rest of this page has been left intentionally blank:

Part 2: List of reports, summary of site conditions and qualified person's statements and certifications

Qualified person's information.

Name	PAUL A HURST
Type of licence under Professional Engineers Act	Licence
Licence number	100103139
Qualified person's employer name	GOLDER ASSOCIATES LTD
Mailing address	1931 ROBERTSON ROAD, OTTAWA Ontario, K2H 5B7 Canada
Phone	(613) 592-9600
Fax	(613) 592-9601
Email address	phurst@golder.com

Municipal information

 Service of the contract of the co	🚁 to the transport of	******	
Local or single-tier			
1755 185 185 185 185 185 185 185 185 185 1			
CALCULATE STREET, SECTION STRE			
 Switcher (2000) Swi			

Ministry of the Environment and Climate Change District Office

District office Ottawa District Office	
District office address 2430 Don Reid Drive, Ottawa ON K1H 1E1	

Phase one environmental site assessment report

Document used as the phase one environmental site assessment report and updates in submitting the record of site condition for filling.

The date the last work on all of the records review, interviews and site reconnaissance	(vvvv/mm/dd)	
	(3,13)	
components of the phase one environmental site assessment was done (refer to clause 28(1)	landar a	-
(a) of O. Reg. 153/04)	2017-07-31	
(a) or or registation).		

Type of report	Report title	Date of report (yyyy/mm/dd)	Author of report	Name of consulting company
Phase one environmental site assessment	Phase Environmental Site Assessment, Oblates Properly, 175 Main Street, Otlawa, Ontario: Project Number 14 1122 0005 (1100)	2016-05-01	Tim Robertson, P.Eng., QP (ESA)	GOLDER ASSOCIATES LTD.
Update to phase one environmental site assessment	Phase One Environmental Site Assessment Update, RSC #3 - 175 Main Street, Ottawa Ontario, Project Number 1525113/1000/3	2017-08-31	Paul Hurst, P.Eng., QP (ESA)	GÖLDER ASSOCIATES LTD:

Reports and other documents related to the phase one environmental site assessment

Reports and other documents relied upon in certifying the information set out in section 10 of Schedule A or otherwise used in conducting the phase one environmental site assessment

Report title	Date of report (yyyy/mm/dd)	Author of report	Name of consulting company
N/A:			

Phase two environmental site assessment report

Document used as the phase two environmental site assessment report and updates in submitting the record of site condition for filling

The date the last work on all of the planning of the site investigation and con-	
	ducting the site (yvvv/mm/dd)
investigation components of the phase two environmental site assessment w	
33.5(1)(a) of O. Reg. 153/04)	

Tune of report	Report title	Date of report	Author	Name of consulting
i i y po or ropore	reportine	(yyyy/mm/dd)	of report	company
environmental	Phase Two Environmental Site Assessment, Oblates Property, RSC #3, 175 Main Street, Ottawa, Ontario, Project Number 1525113/1000/3	2017-09-07	Paul Hurst, P.Eng., QP (ESA)	GOLDER ASSOCIATES LTD.

Reports and other documents related to the phase two environmental site assessment

Reports and other documents relied upon in making any certifications in the record of site condition for the purposes of Part IV of Schedule A or otherwise used in conducting the phase two environmental site assessment

		Anthor	
	A CONTRACTOR OF THE CONTRACTOR		
— Secretaria de la compressión de la compress			

Environmental condition

Section 41 applies? No	
Section 43.1 applies? No	

Site condition information

Certification date (yyyy/mm/dd)	2017/08/23
Total area of record of site condition property (in hectares)	2.93370
Number of any previously filed record of site condition that applies to any part of the record of site condition property	
Number of any previously filed transition notice that applies to any part of the record of site condition property	
Soil texture	Coarse.
Assessment/restoration approach	Full depth generic
Site investigation includes the investigation, sampling and analysis of ground water?	Yes
Is there soil present that is sufficient to investigate, sample and analyze soil on, in or under the property in accordance with s. 6, Schedule E of O.Reg. 153/047	Yes
Site investigation includes the investigation, sampling and analysis of soil on, in or under the property which is used in the record of site condition?	Yes
Name of the laboratory used to analyze any samples collected of soil, ground water or sediment	MAXXAM ANALYTICS
Ground water condition (potable, non-potable)	Non-potable:
Applicable site condition standard	TABLE 3
Local or single-tier municipality non-potable written notification date	2017/07/12:
	I

Table 1 – Maximum contaminant concentrations compared to applicable site condition standards Measured concentration for contaminants in soil:

			rimum centration	Applicable site condition	
1	Acetone	<	0.5	16	ha\a
2	Bromomethane	×	0.05	0.06	µg/g
3	Carbon Tetrachloride	<	0.05	0.05	hâ\â
4	Chlorobenzene	<	0.05	2.4	µg/g
5.	Chloroform	<	0.05	0.05	hg/g
3	Dichlorobenzene, 1:2-	<	0.05	3.4	µg/g
7	Dichlorobenzene, 1,3-	<	0.05	4;8	на/а
8	Dichlorobenzene, 1,4-	<	0.05	0.083	hā\a
9	Dichlorodifluoromethane	 <	10.05	16	ug/g
1.0.	Dichloroethane, 1,1-	* <	† 0.05	3.5	₩₿ ^⅓ ġ:
11:	Dichloroethane, 1,2-	<	0.05	0.05	ha\a
12	Dichloroethylene, 1,1-	\	0.05:	0.05	μg/g
13	Dichloroethylene, 1,2-cis-	*	0:05	3.4	µg/g
14:	Dichloroethylene, 1,2-trans-	 <	0.05	0.084	haja:
15	Dichloropropane, 1,2-	† '<	0.05	0.05	µ9/g:
16	Dichloropropene,1,3-	<	0.05	0.05	µg/g:
17	Ethylene dibromide	 <	0:08	0.05	หล/ล
18	Hexane (n):	 <	0.05	2.8	µg/g
19	Methyl Ethyl Ketone	*	0.5	16	µg/g
20	Methyl (sobutyl Ketone) <	0.5	1.7	µg/g
21	Methyl tert-Butyl Ether (MTBE)	1 <	0.05	0.75	µg/g
22	Methylene Chloride	1<	0.05	0.1	µg/g
23	Styrene	1	0.05	0.7	49/g
24	Telrachloroethane, 1,1,1,2	h,	÷, 05	0.058	hairananan N9/G
25	Tetrachloroethane, 1,1,2,2-	1<	0.05	0.05	µg/g
26	Tetrachioroethylene	1 <.	0.05	0.28	µ9/9
27	Trichloroethane, 1,1,1-	<:	0.05	0.38	Ha/a
28	Trichloroethane, 1,1,2-	<	0.05	0.05	hg/9
29	Trichloroethylene	+	0.05	0.061	₩ g /g
30	Trichlorofluoromethane	 	0.05	4	H9/9
31	Vinyl Chloride	+	0.02	0.02	hā/g
32	Petroleum Hydrocarbons F1****	+	10.	22 	lug/g
33	Petroleum Hydrocarbons F2	·<	10	98	µg/g
34	Petroleum Hydrocarbons F3	<u> </u>	110	300	µg/g
35	Petroleum Hydrocarbons F4	.,,,,,,,,	54	2800	μg/g

... Continued on next page

Table 1 - Maximum contaminant concentrations compared to applicable site condition standards.

Measured concentration for contaminants in soil.

Continued from previous page....

Conti name	aminant 1		dmum centration	Applicable site condition	
36	Polychlorinated Biphenyls	<	0.01	0.35	µg/g
37	Benzene	<	Ö 02	0.21	µg∕g
38	Ethylbenzene	<	0.02	2	Hg/g
39	Tabene	<	0.02	2.3	µg/g
40	Xylene Mixture:	<	0.02	3.1	µg/g
41:	Acenaphthene		0.047	7.9	нд/д
42	Acenaphthylene		0.041	0.15	µg/g
43	Anthracene		0.079	0:67	hā\ā
44	Benzia anthracene		0.21	0.3	hā/ā
45	Benzo[a]pyrene		0.18	6.3	μg/g
46	Senzo[b]fluoranthene		0.33		ha _l a
47	Benzo(ghi)perylene		0.15	6.6	µg/g
48	Benzo[k]fluoranthene		0.11	0.78	µg/g
49	Chrysene		0.21	7	µg/g
50	Dibenz[a h]anthracene		0.038	0.1	μg/g
51.	Fluoranthene		0.51	0.69	hā/ā
52	Fluorene		0.04	62	h8/8
53	Indeno[1 2 3-cd]pyrene		0.17	0.38	h8/8
54	Methlynaphthalene, 2-(1-) ***		0.018	0.99	μg/g
55	Naphthalene	-	0.02	0.6	µg/g
56	Phenanthrene	1	0.33	6.2	hā/ā
57	Pyrene:		0.39	78	h8/8
58	Antimony		0.81	7.5	h6/8
59	Arsenic		4.1	18.	hâ/ā
60	Sefenium-	- Control of the Cont	0.76	2.4	hā\ā
61	Bariam		390	390	ha/a
62	Beryllium		1.4		na/a
63	Boron (total)	1	8.3	120	µg/g
64	Cadmium	-	0.33	1.2	hā\ā
65	Chromium Total		130	160	£3/9
66	Cobait	Ĺ	22	22	PG/G
67	Copper	T.	T 1	140	haţa
68	Lead	Ī	66	120	ha/a
69	Molybdanum	-	1.8	6.9	ug/g
70	Nickel		75	100	ha/a

Continued on next page

Table 1 - Maximum contaminant concentrations compared to applicable site condition standards Measured concentration for contaminants in soil

Continued from previous page:...

	aminant e	Mac	dimum centration	Applicable site condition	Unit of measure
71	Silver	<	E Z	20	hā\ā
72	Thaillium		0.57	1	Hā\ā
73	Uranium		2.9	23.	hã\a
74	Vanadium		86	86:	Hg/g
75.	Zinc	Service and the service and th	230	340	hā/a

Table 1 - Maximum contaminant concentrations compared to applicable site condition standards (Continued) Ground water

Contaminant name			Maximum concentration		Applicable site condition	Unit of measure	
1	Acetone			22	130000	µg/L	
2	Bromomethane		<	0.5	\$-\$	pg/L	
3	Carbon Tetrach	loride	<	0.2	\$ 2.79	ug/Ł	
4.	Chlorobenzene		<	02	630	:µg/L	
5	Chloroform		. ×.	0.2	2.4	ug/Ł	
6	Dichlorobenzer	ne, 1,2-	<	0.5:	4600	- μg/L:	
7	Dichlorobenzer	ne, 1,3-	<	0.5	9600	µg/L	
8	Dichlorobenzer	nė, 1 ₇ 4	· K	0.5	8.	HB/L	
9	Dichlorodifluoro	methane	<	1	4400	h0/F	
10	Dichlorcethane	1.1.	· <	0.5	320	ug/L	
11:	Dichloroethane	, 1,2-	1<		1.6	. Ħā <u>r</u>	
12	Dichloroethyler	ie, 1,1	<	0.2	1.6	µg/L	
13	Dichloroethyler	ne, 1,2-dis-	<u>;</u> <	0.5	1.6	h8/F	
14	Dichloroethyler	ne, 1.2-trans-	K _{je} ,	.0.5:	1,6	HQ/L	
15	Dichloropropar	10, 12	<	0.2	16	µg/l.	
16	Dichloroproper	e,1,3-	5	.O.S	5.2	μg/l	
17	Ethylene dibror	nide	<	6.2	0.25	µg/L	
18	Hexane (n)		<	1	5f	µg/L	
19	Methyl Ethyl Ke	done	: <	1.0	470000	hâ\r •••••••••	
20	Methyl Isobutyl	Ketone	<	5	140000	µg/L	
21	Methyl tert-But	d Ether (MTBE)	<	0.5	190	h8/f	
22	Methylene Chic	ride	Κ.	2	610	µg/≟:	
23	Styrene.		<	0.5	1.300	h8∉	
24	Tetrachlordetha	ine, 1,1,1,2-	. <	0.5	3.3	µg/L	
25	Tetrachloroetha	ine, 1,1,2,2-	: <	0.5	3.2	hã\f	
26	Tetrachloroethy	1ene	<	0.2	1.6	- ti∂∖r	
27	Trichloroethane	s, 1;1,1-	4°;	.0.2·	640	μg/L	
28	Trichloroethane	2, 1,1,2-	. <	0.5	4,7.	μg/L	
29	Trichloroethylei	ne:	. «	0.2	1.6	hB/L	
30:	Trichlarofluorar	hethane	<	0.5	2500	MB/T	
31	Vinyl Chioride	in the state of th	**************************************	0.2	0.5	hâ/ŗ	
randamina Li	Acenaphthene	and the second s	*	Q.05	806	· µg/Ł	
33	Acenaphthylen	3	ς.	0.05		μg/L	
34.	Anthracene		· K	0.05	2.4.	hã/ŗ	
35	Benz[a]anthrac	ene:	. 4	0.05	4.7	μg/L	

... Continued on next page

Table 1 - Maximum contaminant concentrations compared to applicable site condition standards (Continued)

Ground water

Continued from previous page....

Cont name	aminant •	(4 0.00000000000000000000000000000000000	imum centration	Applicable site condition	Unit of measure	
36	Benzo[a]pyrene	<	0.01	0.81	μg/L	
37	Benzo[b]fluoranthene	«;	0.05	0.75	µg/L	
38	Benzo[ghi]perylene	<	0.05	0.2	hâ∖ _{	
39	Benzo[k]fluoranthene	<	0.05	0.4	h8/F	
40	Chrysene	. <	0.05	-1	µg/L	
41	Dibenz[a h]anthracene	4	0.05	0.52	µg/L	
42	Fluoranthene	<	0.05	130	µg/L	
43	Fluorene	<	0.05	400	μg/L	
44	Indeno[1 2 3-cd]pyrene	×.	0.05	0.2	µg/L	
45	Methlynaphthalene, 2-(1-) ***	<	0.071	1800	μg/L	
46	Naphthalene		0.13	1400	tiā\ŗ	
47	Phenanthrene		0.12	580	µg/L	
48	Pyrene	<	0.05	68	µg/L	
49	Potychlorinated Biphenyls	<u> </u>	0.05	7:8	µg/L	
50	Petroleum Hydrocarbons F1***	İ	25	750	μg/L	
51	Petroleum Hydrocarbons F2		100	150	µg/L	
52	Petroleum Hydrocarbons F3		200	500	µg/L	
53	Petroleum Hydrocarbons F4	1 <	200	500	μg/L	
54	Berizene	<	0.2	44	µg/L	
55	Ethylbenzene	*	0.2	2300	hã/ŗ	
56	Toluene		0.28	18000	ug/L	
57	Xylene Mixture	<	0.4	4200	wg/L	
58	Antimony		0.75	20600	l work	
59	Arsenic		4.5	1900	jug/L	
60	Selenium		2.7	63	ug/L	
61	Barlum		190	29000	µg/L	
62	Beryllium	\ <	Ω.5	67	μg/L	
63	Boron (total)		120	45000	Hg/L	
64	Cadmium	**************************************	0.1	2.7.	hâ/r	
65	Chromium Total	in particular proper	in digita karing kaping ka S	.810	kg/L	
66	Cobalt	-	2	66	lug/L	
67	Copper	A demonstration of the second	1,4	87	Lug/L	
68	Lead	×	0.5	25	µg/L	
69	Molybdenum		7.5	9200	µg/L	
70	Nickel .		4	.490	μg/L	

... Continued on next page

Table 1 - Maximum contaminant concentrations compared to applicable site condition standards (Continued) Ground water

Continued from previous page....

Contaminant name			timum centration	Applicable site condition	
71	Silver	<	0.1	1	µg/L
72	Thalium		0.19	510	µg/L
73	Uranium		2.7	420	ug/L
7.4	Vanadium :		2.2	250	μg/L
75	Zinc	<	.5	1100	µg/L

Remedial action and mitigation

Remediated soils

Estimated quantities of the soil, if any, originating at and remaining on the record of site condition property that have been remediated, at a location either on or off the property, to reduce the concentration of contaminants in the soil. Indicate the remediation process or processes used and the estimated amount of soil remediated by each identified process.

2000 000 000 m 000000000000000000000000	
\$\forall YY \text{YY \text{Y \text{YY \text{Y	

Description of remediation

Description of any action taken to reduce the concentration of contaminants (including soil removals) on, in or under the record of site condition property.

Impacted soil was removed from the property and disposed of at a licensed waste disposal sife..

Soil or sediment removed and not returned

Estimated quantities of soil or sediment, if any, removed from and not returned to the record of site condition property.

	*
Estimated quantity of soil (in ground-volume in cubic metres) 47,890.7	
- 10 Bac がきとかが、からでは、からともが、それではないが、からないでは、ことが、アルトリングは、ことが、アルリングが、アルリングが、アルリングが、アルリングが、アルトリング・アル	
, more thank the total transfer and the total and the tota	
	- 4
	4 47
	.200.02.02.02.02.
	4
Estimated quantity of sediment (in ground volume to cubic metres)	i i
TO SET TO THE TAIL A TO THE ACTUAL TO THE ACCUST AND A TOTAL AND A	3
- 1 - 1 - 1 - 1 - 1 - 1 - 1 - 1 - 1 - 1	4
The first transfer of the form of the first transfer of the transfer of the first transf	- 4
1	
	v.

Soil brought to the property

Estimated quantity of the soil, if any, being brought from another property to and deposited at the record of site condition property, not including any soil that may have originated at but been remediated off the record of site condition property and that is identified in section 28 of Schedule A.

- $ -$	
Estimated quantity of soil prought to the property	
THE REPORTED AND PERSONS AND ALL PROPERTY AND ALL PROPERTY.	

Ground water control or treatment measures.

	n for filing.
None required:	. X.X. sa manananan maganan ya mananan sa
Ground water control or treatment measures that are required for the re- certification date.	cord of site condition property after the
None required	

Other activities including risk management measures

Constructed works that prior to the certification date for the purpose of submitting the record of site condition for filing, were required to control or otherwise mitigate the release or movement of known existing contaminants at the record of site condition property.

None required.

Constructed works that after the certification date, are required to control or otherwise mitigate the release or movement of known existing contaminants at the record of site condition property.

None required.

Monitoring or Maintenance

Soil Management Measures

Soil monitoring requirements or any requirements for care, maintenance or replacement or any monitoring or control works for known existing contaminants, if any, on the record of site condition property, after the certification date.

None required.

Ground water management measures

Ground water monitoring requirements or requirements for care, maintenance or replacement of any monitoring or control works or known existing contaminants, if any, on the record of site condition property, after the certification date.

None required.

Remediated or removed soil, sediment or ground water from near property boundary

Has any soil, se	diment	or groun	d water	at the	record	of site	ondition	property	/ that is	or was
located within 3	metres	of the re	cord of	site c	ondition	proper	ty bound	lary been	remed	iated or
removed for the	purpos	e of rem	ediation	7						

Yes

Qualified person's statements and certifications

As the qualified person, I certify that:

A phase one environmental site assessment of the record of site condition property, which includes the evaluation of the information gathered from a records review, site reconnaissance, interviews, a report and any updates required has been conducted in accordance with the regulation by or under the supervision of a qualified person as required by the regulation.

A phase two environmental site assessment of the record of site condition property, which includes the evaluation of the information gathered from planning and conducting a site investigation, a report, and any updates required, has been conducted in accordance with the regulation by or under the supervision of a qualified person as required by the regulation.

The information represents the site conditions at the sampling points at the time of sampling only and the conditions between and beyond the sampling points may vary.

As of 2017/08/23, in my opinion, based on the phase one environmental site assessment and the phase two environmental site assessment, and any confirmatory sampling, there is no evidence of any contaminants in the soil; ground water or sediment on, in or under the record of site condition property that would interfere with the type of property use to which the record of site condition property will be put, as specified in the record of site condition.

Ground water sampling has been conducted in accordance with the regulation by or under the supervision of a qualified person as required by the regulation.

I have, within the six months immediately before the submission of this record of site condition, given written notice of intention to apply non-potable ground water site condition standards to the clerk of the local municipality in which the property is located and the clerk of any upper-tier municipality in which the property is located.

As of 2017/08/23, in my opinion, based on the phase one and phase two environmental site assessments and any confirmatory sampling, the record of site condition property meets the applicable full depth generic site condition standards prescribed by section 37 of the regulation for all contaminants prescribed by the regulation in relation to the type of property use for which this record of site condition is filed, except for those contaminants (if any) specified in this record of site condition at Table 2, maximum contaminant concentrations compared to standards specified in a risk assessment.

As of 2017/08/23, the maximum known concentration of each contaminant in soil, sediment and ground water at the record of site condition property for which sampling and analysis has been performed is specified in this record of site condition at Table 1, maximum contaminant concentrations compared to applicable full depth generic site condition standards.

- I am a qualified person and have the qualifications required by section 5 of the regulation.
- I have in place an insurance policy that satisfies the requirements of section 7 of the regulation.

Lacknowledge that the record of site condition will be submitted for filling in the Environmental Site Registry, that records of site condition that are filed in the Registry are available for examination by the public and that the

Registry contains a notice advising users of the Registry who have dealings with any property to consider conducting their own due diligence with respect to the environmental condition of the property, in addition to reviewing information in the Registry.

The opinions expressed in this record of site condition are engineering or scientific opinions made in accordance with generally accepted principles and practices as recognized by members of the environmental engineering or science profession or discipline practising at the same time and in the same or similar location.

I do not hold and have not held and my employer GOLDER ASSOCIATES LTD.

- does not hold and has not held a direct or indirect interest in the record of site condition property or any property which includes the record of site condition property and was the subject of a phase one or environmental site assessment or risk assessment upon which this record of site condition is based.
- To the best of my knowledge, the certifications and statements in this part of the record of site condition are true as of 2017/08/23;

Z By signing this record of site condition. I make no express or implied warranties or guarantees.

By checking the boxes above, and entering my membership/licence number in this submission, I, PAUL A HURST,

Additional documentation provided by property owner or agent

The following documents have been submitted to the Ministry of the Environment and Climate Change as part of the record of site condition.

Certificate of status or equivalent for the owner.

Authorization for agent to submit record of site condition for filing

Lawyer's letter consisting of a legal description of the property

Copy of any deed(s), transfer(s) or other document(s) by which the record of site condition property was acquired

A Current plan of survey

Area(s) of potential environmental concern-

Table of current and past uses of the phase one property.

Phase 2 conceptual site model

Owner or agent certification statements

By checking the boxes above, and entering my membership/licence number in this submission, I, PAUL A HURST, a qualified person as defined in section 5 of O, Reg. 153/04 am, on 2017/11/01:

- a) signing this record of site condition submission as a qualified person, and
- b) making all certifications required as a qualified person for this record of site condition.

✓ Lagree

As an agent acting on behalf of the owner of the record of site condition property:

- 1. I acknowledge that the record of site condition will be submitted for filing in the Environmental Site Registry, that records of site condition that are filed in the Registry are available for examination by the public and that the Registry contains a notice advising users of the Registry who have dealings with any property to consider conducting their own due diligence with respect to the environmental condition of the property, in addition to reviewing information in the Registry.
- 2. I have conducted reasonable inquiries to obtain all information relevant to this record of site condition, including information from the other current owners of the record of site condition property named in this part of the record of site condition and I have obtained all information relevant to this record of site condition of which I am aware.
- I have disclosed all information referred to in paragraph 2 to any qualified person named in this record of site condition.
- To my knowledge, the statements made in this part of the record of site condition are true as November 1, 2017.
- 5. I have ensured that access to the entire property, including the phase one property, any phase two property and the record of site condition property, has been afforded to the qualified person and to persons supervised by the qualified person, for purposes of conducting the site reconnaissance.

I certify that I have been authorized by the owner of the record of site condition property to make the statements prescribed by this section on their behalf and that the owner of the record of site condition property has read and understands the statements being made on their behalf.

Paul A Hurst, P.Eng. QP (ESA)

Signature Rul Hurr

Date signed November 1, 2017





Ministry of the Environment and Climate Change

Environmental Approvals Access and Service Integration Branch

135 St. Clair Avenue West 1º Floor Toronto ON M4V 1P5 Tel. 416 314-8001 Fax. 416 314-8452 Ministère de l'Environnement et de l'Action en matière de changement climatique

Direction de l'accès aux autorisations environnementales et de l'intégration des services

135, avenue St. Clair Ouest Rez-de-chaussée Toronto ON M4V 1P5 Tel 416 314-8001 Téléc 416 314-8452

Via Email

November 2: 2017

David Kardish Greystone Village Inc. 1737 Woodward Drive, 2nd Floor Ottawa ON: K2C 0P9

Dear David Kardish:

Re: Notice of Receipt of Record of Site Condition (Confirmation Number 43797430) 175 Main Street, Ottawa

Pursuant to clause 168.4(3)(a) of the *Environmental Protection Act*, the Director is satisfied that everything required by subsection 168.4(2) has been submitted for filing. By December 15, 2017, the Director will give a notice or acknowledgement under subsection 168.4(3.1).

If you have any questions or require additional information, please contact Colin Lacey, Brownfields Filing and Review, at 416-326-2945.

Regards:

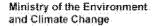
Colin Lacey
Director

Subsection 168.4(3), Environmental Protection Act

Paul A. Hurst, Golder Associates Ltd.

District Manager, Ottawa District Office, MOECC

File No.: 18-206



Environmental Approvals Access and Service Integration Branch

135 St. Clair Avenue West 1st Floor Toronto ON M4V 1P5

Tel: 416 314-8001 Fax: 416 314-8452 Ministère de l'Environnement et de l'Action en matière de changement climatique

Direction de l'accès aux autorisations environnementales et de l'intégration des services

135, avenue St. Clair Ouest Rez-de-chaussee Toronto ON M4V 1P5 Tel: 416 314-8001 Telec: 416 314-8452

Via Email

September 16, 2016

DAVID KARDISH GREYSTONE VILLAGE INC. 1737 WOODWARD DRIVE, 2ND FLOOR OTTAWA ON K2C 0P9

Dear DAVID KARDISH:

Re: Notice of Receipt of Record of Site Condition (Confirmation Number 43510086) 175 MAIN STREET, OTTAWA

Pursuant to clause 168.4(3)(a) of the *Environmental Protection Act*, the Director is satisfied that everything required by subsection 168.4(2) has been submitted for filing. By October 31, 2016, the Director will give a notice or acknowledgement under subsection 168.4(3.1).

If you have any questions or require additional information, please contact Colin Lacey, Brownfields Filing and Review, at 416-326-2945.

Regards,

G70 (--)

Colin Lacey
Director
Subsection 168.4(3), Environmental Protection Act

c: PAUL HURST; GOLDER ASSOCIATES LTD.
District Manager, Ottawa District Office, MOECC

File No.: 17-167



Ministry of the Environment and Climate Change

Environmental Approvals Access and Service Integration Branch

135 St. Clair Avenue West t[#] Floor Toronto ON: M4V: 1P5 Tel: 416 314-8001 Fax: 416/314-8452

Via Email

Ministère de l'Environnement et de l'Action en matière de changement climatique

Direction de l'accès aux autorisations environnementales et de l'intégration des services

135 avenue St. Clair Quest

Rez-de-cterussée Toronto ON, M4V 1P5 Tel:: 416.314-8061 Telec: 416 314-8452



August 16, 2016

STEVE GORDON GREYSTONE VILLAGE INC. 1737 WOODWARD DRIVE, 2ND FLOOR OTTAWA ON K2C 0P9

Dear STEVE GORDON:

Record of Site Condition Number 222394 Has Been Filed in the Environmental Site Registry for 175 MAIN STREET, OTTAWA

Pursuant to paragraph 3 of subsection 168.4(3.1) of the Environmental Protection Act, this is a written acknowledgment that Record of Site Condition (RSC) number 222394 has been filed in the Environmental Site Registry on August 16, 2016.

An electronic copy of this RSC can be viewed and downloaded from the Environmental Site Registry located here:

https://www.lrcsde.lrc.gov.on.ca/BFISWebPublic/pub/searchFiledRsc_search?request_locale=en

If you have any questions or require additional information, please contact Colin Lacey, Brownfields Filing and Review, at 416-326-2945.

Regards.

Colin Lacey Director

G70 (-~)

Subsection 168.4(3), Environmental Protection Act

Attachment

C.

PAUL A HURST, GOLDER ASSOCIATES LTD. District Manager, Ottawa District Office, MOECC

File No.: 17-108



Record of Site Condition Under Part XV.1 of the Environment Protection Act

Summary

Record of Site Condition Number	222394
Date Filed to Environmental Site Registry	2016/08/16
Certification Date	2016/06/27
Current Property Use	Residential
Intended Property Use	Residential
Certificate of Property Use Number	No CPU
Applicable Site Condition Standards	Full Depth Generic Site Conditions Standard, with Non-potable Ground Water, Coarse Textured Soil, for Residential property use
Property Municipal Address	175 MAIN STREET, OTTAWA, ON, K1S 1C3

Notice to Readers Concerning Due Diligence

This record of site condition (RSC) has been filed in the Environmental Site Registry to which the public has access and which contains a notice advising users of the Environmental Site Registry who have dealings with any property to consider conducting their own due diligence with respect to the environmental condition of the property, in addition to reviewing information in the Environmental Site Registry.

Contents of this Record of Site Condition

This RSC consists of this document which is available to be printed directly from the Environmental Site Registry as well as all supporting documentation indicated in this RSC to have been submitted in electronic format to the Ministry of the Environment and Climate Change.

Part 1: Property Ownership, Property Information and Owner's Certifications

Information about the owner who is submitting or authorizing the submission of the record of site condition

Owner name	GREYSTONE VILLAGE INC.	
Authorized person	STEVE GORDON	
Mailing address	1737 WOODWARD DRIVE, 2ND FLOOR, OTTAWA Ontario, Canada	
Postal Code	K2C.0P9	
Phone	(613) 230-2100:	
Fax		
Email address	sgordon@regionalgroup.com	

Information about the agent

Agent name	PAUL A HURST
Mailing address	1931 ROBERTSON RD, OTTAWA Ontario, Canada
Postal Code	K2H 5B7
Phone	(613) 592-9600
Fax	(613) 592-9601
Email address	phurst@golder.com

Record of site condition property location information

Municipal address(es)	175 MAIN STREET, OTTAWA, ON K1S 1C3
Municipality	Ottawa
Legal description	See attached Lawyer's letter
Assessment roll number(s)	06-14-031-601-61900
Property identifier number(s)	04203-0761 (LT)

Record of site condition property geographical references

Coordinate system	UTM
Datum	NAD 83
Zone	18.
Easting	447,256,82
Narthing	5,028,522.74

Record of site condition property use information

The following types of property uses are defined by the Regulation: Agricultural or other use, Commercial use, Community use, Industrial use, Institutional use, Parkland use, and Residential use.

Current property use	Residential
Intended property use	Residential
Certificate of property	No No
use has been issued	
under section 168.6 of	
the Environmental	
Protection Act	

Please see the signed statements of property owner, or agent, or receiver at the end of this record of site condition

The rest of this page has been left intentionally blank

Part 2: List of reports, summary of site conditions and qualified person's statements and certifications

Qualified person's information

Name	PAUL A HURST	
Type of licence under Professional Engineers Act	Licence	
Licence number	100103139	
Quallified person's employer name	GOLDER ASSOCIATES LTD.	
Mailing address	1931 ROBERTSON ROAD, OTTAWA Ontario, K2H 5B7 Canada	
Phone	(613) 592-9600	
Fax	(613) 592-9601	
Email address	phurst@golder.com	

Municipal information

The second in the second secon	
EDEXI ENESTICIE ENER CILLAWA	
1 34-34 MARTIN 194 I	
ence a production of the co	
TALEFIE PARTITATION	
131301111111111111111111111111111111111	
100 00 1 1 00 00 00 00 00 00 00 00 00 00	

Ministry of the Environment and Climate Change District Office

District Affice	\$
District office Ottawa District Office	
	A
	
District office address 2430 Don Raid Drive, Ottawa ON K1H 1E1	
District office address: [2430 DUR Reid Diffe, Ottawa ON KITH FE]	

Phase one environmental site assessment report

Document used as the phase one environmental site assessment report and updates in submitting the record of site condition for filling

<u> </u>	<u> </u>	zzzzzzeko kalanda ana ara da kalanda ana ana da kalanda ana kalanda ana ana ana ana ana ana ana ana ana	olometrolegisteriotoriokoagaministerio 2000/2000/2000/2000/2000/2000/2007/2007	* · · · · · · · · · · · · · · · · · · ·
***** * * * * * * * * * * * * * * * *			and the transfer and the first transfer and the transfer	Commonweal delication
The date the last work on	i ali oi me reculus revi	iew, interviews and site i	CUUIIIalbbalike	[{-X-X-X-X-X-X-X-X-X-X-X-X-X-X-X-X-X-X-X
components of the phase	, ana amuranmental el	ita accesement was dans	(refer to clause 28(1)	
POHIBOROUS OF HIS SHOOF	Onco Chivilannianich an	ist contractions are according	(ICIOI IO ORIGINA EUI I)	20142.00:00
1. Dol. 1. Dol. 1. 1. Dol. 1.				#010 <u>-00-0</u>
- (a) OIU Med. 153/041				

Type of report	Report title	Date of report (yyyy/mm/dd)	Author of report	Name of consulting company
Phase one environmental site assessment	Phase I Environmental Site Assessment, Oblates Property, 175 Main Street, Ottawa, Ontario, Project Number 1525113/1000-1	2016-05-01	Tim Robertson, P.ENG, QP (ESA)	GOLDER ASSOCIATES LTD
Update to phase one environmental site assessment	Phase One Environmental Site Assessment Update, RSC #1 - 175 Main Street, Ottawa, Ontario, Project Number 1525113/1000/1	2016-08-03	Paul Hurst, P.ENG, QP (ESA)	GOLDER ASSOCIATES LTD.

Reports and other documents related to the phase one environmental site assessment

Reports and other documents relied upon in certifying the information set out in section 10 of Schedule A or otherwise used in conducting the phase one environmental site assessment.

Report little	(yyyy/mm/dd) of report company
	interpretation of the control of the

Phase two environmental site assessment report

Document used as the phase two environmental site assessment report and updates in submitting the record of site condition for filing

The date the last work on all of the planning of the site investigation and conducting the site investigation components of the phase two environmental site assessment was done (refer to clause 33.5(1)(a) of O. Reg. 153/04)

(yyyy/mm/dd) 2016-06-27

Time of concert	Lange tills	Date of report	* , , , , , , , , , , , , , , , , , , ,	Name of consulting
Type of taport	Report file	(yyyy/mm/dd)	of report	company
Phase two	Phase Two Environmental Site Assessment,	2016-08-03	Paul Hurst,	GOLDER
environmental	Oblates Property RSC #1, 175 Main Street,		P.Eng. QP	ASSOCIATES LTD.
site assessment	Ottawa, Ontario. Project # 1525113/1000-1		(ESA)	
			<u> </u>	-

Reports and other documents related to the phase two environmental site assessment

Reports and other documents relied upon in making any certifications in the record of site condition for the purposes of Part IV of Schedule A or otherwise used in conducting the phase two environmental site assessmen

	······································
	Taractura and the second of th
	tings at earliest in this part that are interest as a second seco
Desertitis	
Kecon ine	
1 CC (CL) (111C)	roglici de la compara de l
	The second of the second of the second secon
V	* 1 1/1/1/1/1/1/1/1/1/1/1/1/1/1/1/1/1/1/
	TABLE STREET,
· · · · · · · · · · · · · · · · · · ·	126.3.8.8.
	The second secon
· b . 1 i ft.	
· (V:M	· · · · · · · · · · · · · · · · · · ·
7 N.C.Y.	

Environmental condition

TAPNICAL ALEXANDRIA SANDAL ALEXANDRIA SANDAL SERVICIO DE SANDAL SERVIC	

Site condition information

Certification date (yyyy/mm/dd)	2016/06/27
Total area of record of site condition property (in hectares)	2.85400
Number of any previously filed record of site condition that applies to any part of the record of site condition property	
Number of any previously filed transition notice that applies to any part of the record of site condition property	
Soil texture	Coarse
Assessment/restoration approach	Full depth generic
Site investigation includes the investigation, sampling and analysis of ground water?	Yes
is there soil present that is sufficient to investigate, sample and analyze soil on, in or under the property in accordance with s. 6, Schedule E of O.Reg. 153/04?	Yes
Site investigation includes the investigation, sampling and analysis of soil on, in or under the property which is used in the record of site condition?	Yes
Name of the laboratory used to analyze any samples collected of soil, ground water or sediment	MAXXAM ANALYTICS
Ground water condition (potable, non-potable)	Non-potable
Applicable site condition standard	TABLE 3
Local or single-tier municipality non-potable written notification date	2016/05/03

Table 1 – Maximum contaminant concentrations compared to applicable site condition standards

Measured concentration for contaminants in soil

Chromium VI	Con пат	aminant e		Maximum concentration		Unit of measure	
2 Mercury			901				
3 Antimony						***************************************	
A Arsenic			· · · · · · · · · · · · · · · · · · ·				
1.9		***************************************	· · · · · · · · · · · · · · · · · · ·	ŀ			
Benzene							
7 Ethylbenzene < 0.02							
8 Toluene							
9 Xylene Mixture			<u> </u>	***************************************			
Petroleum Hydrocarbons F1****							
Petroleum Hydrocarbons F2		7				. 	
Petroleum Hydrocarbons F3	~~~~~~~~~			<u> </u>			
Petroleum Hydrocarbons F4 C 50 2800 μg/g Acenaphthene D 0.024 T.9 μg/g Acenaphthylene D 0.018 D 0.15 μg/g Acenaphthylene D 0.054 D 0.67 μg/g Anthracene D 0.054 D 0.67 μg/g Benz[a]anthracene D 0.11 D D μg/g Benzo[a]pyrene D 0.13 D D μg/g Benzo[b]fluoranthene C 0.01 D 78 μg/g Benzo[k]fluoranthene D 0.078 D D D Benzo[k]fluoranthene D 0.064 D 78 μg/g Benzo[k]fluoranthene D 0.064 D 78 μg/g C Chrysene D 0.095 T μg/g C D D D D D C D D D D C D D D D C D D D C D D D C D D D C D D D C D			. 4.			· comercial exercises	
14 Acenaphthene 0.024 7.9 µg/g 15 Acenaphthylene 0.018 0.15 µg/g 16 Anthracene 0.064 0.67 µg/g 17 Benz[ajanthracene 0.11 0.5 µg/g 18 Benzo[ajpyrene 0.13 0.3 µg/g 19 Benzo[bjfluoranthene < 0.01							
15 Acenaphthylene 0.018 0.15 μg/g 16 Anthracene 0.054 0.67 μg/g 17 Benz[a]anthracene 0.11 0.5 μg/g 18 Benzo[a]pyrene 0.13 0.3 μg/g 19 Benzo[b]fluoranthene 0.01 0.78 μg/g 20 Benzo[k]fluoranthene 0.064 0.78 μg/g 21 Benzo[k]fluoranthene 0.064 0.78 μg/g 22 Chrysene 0.095 7 μg/g 23 Dibenz[a h]anthracene 0.019 0.1 μg/g 24 Fluoranthene 0.23 0.69 μg/g 25 Fluorene 0.026 62 μg/g 26 Indeno[1 2 3-cd]pyrene 0.091 0.38 μg/g 27 Methlynaphthalene, 2-(1-)*** 0.013 0.99 μg/g 28 Naphthalene 0.031 0.6 μg/g 29 Phenanthrene 0.21 6.2 μg/g 30 Pyrene 0.2 78					**::**:********************************		
16 Anthracene 0.054 0.67 μg/g 17 Benz[a]anthracene 0.11 0.5 μg/g 18 Benzo[a]pyrene 0.13 0.3 μg/g 19 Benzo[gh]perene 0.01 0.78 μg/g 20 Benzo[gh]perylene 0.078 6.6 μg/g 21 Benzo[k]fluoranthene 0.064 0.78 μg/g 22 Chrysene 0.095 7 μg/g 23 Dibenz[a h]anthracene 0.019 0.1 μg/g 24 Fiuoranthene 0.23 0.69 μg/g 25 Fluorene 0.026 62 μg/g 26 Indeno[1 2 3-cd]pyrene 0.091 0.38 μg/g 27 Methlynaphthalene, 2-(1-)**** 0.013 0.99 μg/g 28 Naphthalene 0.031 0.6 μg/g 29 Phenanthrene 0.21 6.2 μg/g 30 Pyrene 0.2 78 μg/g 31 Barium 390 390 390 μg/g 32 Beryllium 1.6 4 μg/g 33 Boron (total) 8 120 μg/g	10E/4 W/C000000C0P000				***************************************	hã\â	
17 Benz[a]anthracene 0.11 0.5 μg/g 18 Benzo[a]pyrene 0.13 0.3 μg/g 19 Benzo[b]fluoranthene < 0.01		Acenaphthylene		L	0.15	µg/g	
18 Benzo[a]pyrene 0.13 0.3 µg/g 19 Benzo[b]fluoranthene < 0.01 0.78 µg/g 20 Benzo[ghi]perylene 0.078 6.6 µg/g 21 Benzo[k]fluoranthene 0.064 0.78 µg/g 22 Chrysene 0.095 7 µg/g 23 Dibenz[a h]anthracene 0.019 0.1 µg/g 24 Fluoranthene 0.23 0.69 µg/g 25 Fluorene 0.026 62 µg/g 26 Indeno[1 2 3-cd]pyrene 0.091 0.38 µg/g 27 Methlynaphthalene, 2-(1-) *** 0.013 0.99 µg/g 28 Naphthalene 0.031 0.6 µg/g 29 Phenanthrene 0.21 6.2 µg/g 30 Pyrene 0.2 78 µg/g 31 Barium 390 390 µg/g 32 Beryllium 1.6 4 µg/g 33 Boron (total) 8 120 µg/g 34 Cadmium 0.22 1.2 µg/g		Anthracene		0.054	0.67	µg/g	
Benzo[b]fluoranthene < 0.01 0.78 μg/g	17	Benz[a]anthracene		0.11	0.5	hā/ā	
20 Benzo[ghi]perylene 0.078 6.6 μg/g 21 Benzo[k]fluoranthene 0.064 0.78 μg/g 22 Chrysene 0.095 7 μg/g 23 Dibenz[a h]anthracene 0.019 0.1 μg/g 24 Fluoranthene 0.23 0.69 μg/g 25 Fluorene 0.026 62 μg/g 26 Indeno[1 2 3-cd]pyrene 0.091 0.38 μg/g 27 Methlynaphthalene, 2-(1-)*** 0.013 0.99 μg/g 28 Naphthalene 0.031 0.6 μg/g 29 Phenanthrene 0.21 6.2 μg/g 30 Pyrene 0.2 78 μg/g 31 Barium 390 390 390 μg/g 32 Beryllium 1.6 4 μg/g 33 Boron (total) 8 120 μg/g 34 Cadmium 0.22 1.2 μg/g	18	Benzo[a]pyrene		0.13	0.3	ha\a	
21 Benzo[k]fluoranthene 0.064 0.78 μg/g 22 Chrysene 0.095 7 μg/g 23 Dibenz[a h]anthracene 0.019 0.1 μg/g 24 Fluoranthene 0.23 0.69 μg/g 25 Fluorene 0.026 62 μg/g 26 Indeno[1 2 3-cd]pyrene 0.091 0.38 μg/g 27 Methlynaphthalene, 2-(1-) **** 0.013 0.99 μg/g 28 Naphthalene 0.031 0.6 μg/g 29 Phenanthrene 0.21 6.2 μg/g 30 Pyrene 0.2 78 μg/g 31 Barium 390 390 μg/g 32 Beryllium 1.6 4 μg/g 33 Boron (total) 8 120 μg/g 34 Cadmium 0.22 1.2 μg/g	19	Benzo[b]fluoranthene		0.01	0.78	Hg/g	
22 Chrysene 0.095 7 μg/g 23 Dibenz[a h]anthracene 0.019 0.1 μg/g 24 Fluoranthene 0.23 0.69 μg/g 25 Fluorene 0.026 62 μg/g 26 Indeno[1.2 3-cd]pyrene 0.091 0.38 μg/g 27 Methlynaphthalene, 2-(1-)**** 0.013 0.99 μg/g 28 Naphthalene 0.031 0.6 μg/g 29 Phenanthrene 0.21 6.2 μg/g 30 Pyrene 0.2 78 μg/g 31 Barium 390 390 μg/g 32 Beryllium 1.6 4 μg/g 33 Boron (total) 8 120 μg/g 34 Cadmium 0.22 1.2 μg/g	20	Benzo[ghi]perylene		0.078	6.6	H3/8	
23 Dibenz[a h]anthracene 0.019 0.1 μg/g 24 Fluoranthene 0.23 0.69 μg/g 25 Fluorene 0.026 62 μg/g 26 Indeno[1 2 3-cd]pyrene 0.091 0.38 μg/g 27 Methlynaphthalene, 2-(1-)**** 0.013 0.99 μg/g 28 Naphthalene 0.031 0.6 μg/g 29 Phenanthrene 0.21 6.2 μg/g 30 Pyrene 0.2 78 μg/g 31 Barium 390 390 μg/g 32 Beryllium 1.6 4 μg/g 33 Boron (total) 8 120 μg/g 34 Cadmium 0.22 1.2 μg/g	21	Benzo[k]fluoranthene		0.064	0.78	µg/g	
24 Fluoranthene 0.23 0.69 μg/g 25 Fluorene 0.026 62 μg/g 26 Indeno[1.2 3-cd]pyrene 0.091 0.38 μg/g 27 Methlynaphthalene, 2-(1-) **** 0.013 0.99 μg/g 28 Naphthalene 0.031 0.6 μg/g 29 Phenanthrene 0.21 6.2 μg/g 30 Pyrene 0.2 78 μg/g 31 Barium 390 390 μg/g 32 Beryllium 1.6 4 μg/g 33 Boron (total) 8 120 μg/g 34 Cadmium 0.22 1.2 μg/g	22	Chrysene	د د د د د د د د د د د د د د د د د د د د	0.095	7	μg/g	
25 Fluorene 0.026 62 μg/g 26 Indeno[1.2.3-cd]pyrene 0.091 0.38 μg/g 27 Methlynaphthalene, 2-(1-) *** 0.013 0.99 μg/g 28 Naphthalene 0.031 0.6 μg/g 29 Phenanthrene 0.21 6.2 μg/g 30 Pyrene 0.2 78 μg/g 31 Barium 390 390 μg/g 32 Beryllium 1.6 4 μg/g 33 Boron (total) 8 120 μg/g 34 Cadmium 0.22 1.2 μg/g	23	Dibenz[a h]anthracene		0.019	0.1	µg/g	
26 Indeno[1.2.3-cd]pyrene 0.091 0.38 μg/g 27 Methlynaphthalene, 2-(1-) *** 0.013 0.99 μg/g 28 Naphthalene 0.031 0.6 μg/g 29 Phenanthrene 0.21 6.2 μg/g 30 Pyrene 0.2 78 μg/g 31 Barium 390 390 μg/g 32 Beryllium 1.6 4 μg/g 33 Boron (total) 8 120 μg/g 34 Cadmium 0.22 1.2 μg/g	24	Fluoranthene		0.23	0.69	₩9/g	
27 Methlynaphthalene, 2-(1-)**** 0.013 0.99 μg/g 28 Naphthalene 0.031 0.6 μg/g 29 Phenanthrene 0.21 6.2 μg/g 30 Pyrene 0.2 78 μg/g 31 Barium 390 390 μg/g 32 Beryllium 1.6 4 μg/g 33 Boron (total) 8 120 μg/g 34 Cadmium 0.22 1.2 μg/g	25	Fluorene		0.026	62	ha\a.	
27 Methlynaphthalene, 2-(1-) **** 0.013 0.99 μg/g 28 Naphthalene 0.031 0.6 μg/g 29 Phenanthrene 0.21 6.2 μg/g 30 Pyrene 0.2 78 μg/g 31 Barium 390 390 μg/g 32 Beryllium 1.6 4 μg/g 33 Boron (total) 8 120 μg/g 34 Cadmium 0.22 1.2 μg/g	26	Indeno[1.2.3-cd]pyrene	ունումունում անդական արձագանագում արևանց հավարի իրկարի իրկարի իրկարի կարևարի և հարարական արդադարական արդադարակ -	0.091	0.38	******************	
28 Naphthalene 0.031 0.6 μg/g 29 Phenanthrene 0.21 6.2 μg/g 30 Pyrene 0.2 78 μg/g 31 Barium 390 390 μg/g 32 Beryllium 1.6 4 μg/g 33 Boron (total) 8 120 μg/g 34 Cadmium 0.22 1.2 μg/g	27	Methlynaphthalene, 2-(1-) ***		0.013	0.99	********************	
29 Phenanthrene 0.21 6.2 μg/g 30 Pyrene 0.2 78 μg/g 31 Barium 390 390 μg/g 32 Beryllium 1.6 4 μg/g 33 Boron (total) 8 120 μg/g 34 Cadmium 0.22 1.2 μg/g	28	····	**************************************	0.031		,,,,,,,,,,,,,,,,,,,,,,,,,,,,,,,,,,,,,	
30 Pyrene 0.2 78 μg/g 31 Barium 390 390 μg/g 32 Beryllium 1.6 4 μg/g 33 Boron (total) 8 120 μg/g 34 Cadmium 0.22 1.2 μg/g	29	Phenanthrene		0.21	***************************************	·	
31 Barium 390 390 μg/g 32 Beryllium 1.6 4 μg/g 33 Boron (total) 8 120 μg/g 34 Cadmium 0.22 1.2 μg/g	30	Pyrene		0.2	78		
32 Beryllium 1.6 4 μg/g 33 Boron (total) 8 120 μg/g 34 Cadmium 0.22 1.2 μg/g	31	Barium	***************************************	390	390	e jeen madamadamadamadadama	
33 Boron (total) 8 120 μg/g 34 Cadmium 0.22 1.2 μg/g	32	Beryllium	***************************************	1.6			
34 Cadmium 0.22 1.2 µg/g	پمهنمهنمهمونون	Boron (total)		8	symply july july july july symmetric property and refresh defend the selection of the selec	·····	
		Cadmium		0.22	******	••	
	35			4	160	µg/g	

Continued on next page

Table 1 – Maximum contaminant concentrations compared to applicable site condition standards Measured concentration for contaminants in soil.

Continued from previous page....

Cont	aminant e	Maximum concentration		Applicable site condition		
36	Cobalt		22	22 .	-ig/g	
37	Copper		70	140	N9/9	
38	Léad		46	120	hā/ā	
39	Molybdenum		1,5	6.9	µg/g	
40	Nickel		85	190	Hg/g	
41	Silver	<	0.2	20	kg/g	
42	Thallium		0.57		jug/g	
43	Uranium		5.7	23	: hā/ā.	
44	Vanadium	***************************************	86	86	ha/a	
45	Zind		150	340	µg/g	

Table 1 - Maximum contaminant concentrations compared to applicable site condition standards (Continued)
Ground water

nam	taminant e		dmum centration	Applicable site condition		
1	Petroleum Hydrocarbons F1****	<	25	750	µg/L	
2	Petroleum Hydrocarbons F2	<	100	150	µg/L	
3	Petroleum Hydrocarbons F3	1 <	200	500	μg/L	
4:	Petroleum Hydrocarbons F4	. <	200	500	µg/L	
one-co-one-co-on-co one- on ²	Acetone	<	10	130000	µgA.	
<u> </u>	Bromomethane		0.6	5.6	.µg/L.	
7	Carbon Tetrachloride		0.2	0.79	µg/L	
3	Chlorobenzene	<	0.2	630	µg/L	
)	Chloroform	<	0.2	2,4	µg/L	
10	Dichlorobenzene, 1,2-	-	0,5	4600	µg/L	
11	Dichlorobenzene, 1,3	·····	0,5	9600	μg/L	
12	Dichlorobenzene, 1,4-	<	0.5	8	hg/L	
3:	Dichlorodifluoromethane	<	1	4400	µg/L	
14	Dichloroethane, 1,1		0.2	320	μg/L	
15	Dichloroethane; 1,2-	<	0.5	1.8	µg/L	
16	Dichloroethylene, 1,1-	<	0.2	1,6	µg/L	
17	Dichloroethylene, 1,2-cis-	<	0.5	1.6	µg/L	
18	Dichloroethylene, 1,2-trans-		Q.5	1.6	µg/L	
19.	Dichloropropane, 1,2-	······································	0.2	16	µg/L	
20	Dichloropropene, 1, 3-		g.5	5.2	µg/L	
21	Ethylene dibromide	<	0.2	0.25	µg/L	
22	Hexane (n)	1 <	***************************************	51	µg/L	
23.	Methyl Ethyl Ketone:	1 <	10	470000	hg/L	
24	Methyl Isobutyl Ketone			140000	μg/L	
25	Methyl tert-Butyl Ether (MTBE)	<	0,5	190	.µg/L	
26	Methylene Chloride	<	779 #	610	µg/L	
27	Styrene	<	0.5	1300	µg/L	
28	Tetrachloroethane, 1,1,1,2-	<	0.5	3,3	µg/L	
29	Tetrachloroethane, 1,1,2,2-	<	0.5	3.2	µg/L	
30	Tetrachioroethylene	· · · · · · · · · · · · · · · · · · ·	0.2	1,6	hā/r	
3.1	Trichloroethane, 1,1,1-		0.2	640	hā\r	
32	Trichloroethane, 1,1,2-	<	0.5	4.7	H9/L	
33	Trichloroethylene		0.2	1,6	μg/L	
	Trichlorofluoromethane:		0.5	2500	μg/L	
34		.]	4		. F 300°	

... Continued on next page

Table 1 - Maximum contaminant concentrations compared to applicable site condition standards (Continued).

Ground water

Continued from previous page ...

Cont Tami	aminant e	A	dmum centration	Applicable site condition	Unit of measure	
36	Acenaphthene	<	0.05	600	μġ/L	
37	Acenaphthylene	K.	0.05	1:8	µg/L.	
38	Anthracene	K	0.05	2.4	µg/L	
39	Benz[a]anthracene	ζ.	0.05	4.7	MB/F	
40	Benzo[a]pyrene	×	0.01	0.81	µg/L	
41	Benzo[b]fluoranthene	S.	[0.05]	\$.75	pg/L	
42	Benzo(ghi)perylene	!	0.05	we recommend to the second control of the second se	ha/F	
43	Benzo[k]fluoranthene	C	0.05	0:4	hā/t	
44	Chrysene	K.	.0.05	1	µg/L	
4.5.	Dibenz[a.h]anthracene	KC.	0.05	0.52	hg/L	
46	Fluoranthene	<	0.05	130	µg/L	
47	Fluorene	₹	0.05	400	μg/L.	
48	Indeno[1 2 3-cd]pyrene	<	0.05	0.2	µg/L	
49	Methlynaphthalene, 2-(1-) ***	C	0.071	1800	ug/L	
50	Naphthalene	Ī.	0.065	1400	ug/C	
51	Phenanthrene	MANAGE NEED	0.065	580	-µg/L	
52	Pyrene	<	0.05	68	μg/L	
53	Chromium VI		0.58	140	:µg/L:	
54:	Mercury	<	\$.1	0.29	µg/L	
55	Antimony		D.85	20000	µg/L	
56	Arsenic		1.3	1900	µg/L	
57	Selenium	* €:	2	63	hg/L	
58	Barium		150	29000	µg/L	
59	Beryllium	<	0.5	67	µg/L	
60	Boron (total)		210	45000	ugÆ	
61	Cadmium	K	0.1	2.7	µg/L	
62	Chromium Total	<	5	810	µg/L	
63	Cobalt	1,,,,,,,,,,,	7.2	66	µg/L	
64	Copper:		3	87	µg/L	
65	Lead	κ.	0.5.	25	hg/L	
66	Molybdenum		6.1	9200	µç/L	
67	Nickel	***************************************	13		µg/L	
68	Skyer	<	[G:1	1.5	µg/L	
69	Thallium	***************************************	0.12	510	µg/L	
70	Uranium		13	420	- µg/L	

... Continued on next page:

Table 1 - Maximum contaminant concentrations compared to applicable site condition standards (Continued)
Ground water

Continued from previous page....

Cont nam	aminant e	lyici.	dmum centration	Applicable site condition	Unit of measure
71	Vanadium		5.5	250	µg/L
72	Zinc	**************************************	13	1100	µg/L
73	Benzene		0.2	44	µg/L
74	Ethylbenzene	I <	0.2	2300	µg/L
75	Toluene		0.2	18000	hā/r
76	Xylene Mixture	<	0.4	4200	H9/L

Remedial action and mitigation

Remediated soils

Estimated quantities of the soil, if any, originating at and remaining on the record of site condition property that have been remediated, at a location either on or off the property, to reduce the concentration of contaminants in the soil. Indicate the remediation process or processes used and the estimated amount of soil remediated by each identified process.

Description of remediation

Description of any action taken to reduce the concentration of contaminants (including soil removals) on, in or under the record of site condition property.

Impacted soil was removed from the property and disposed of at a licensed waste disposal site...

Soil or sediment removed and not returned

Estimated quantities of soil or sediment, if any, removed from and not returned to the record of site condition property.

Estimated quantity of soil (in ground-volume in cubic metres) 70,176.7	

Soil brought to the property

Estimated quantity of the soil, if any, being brought from another property to and deposited at the record of site condition property, not including any soil that may have originated at but been remediated off the record of site condition property and that is identified in section 28 of Schedule A.

Estimated quantity of soil brought to the property	
in around-volume in cubic metres)	

Ground water control or treatment measures

Bround water control or treatment measures that were required for the record of site condition property prior to the certification date for the purpose of submitting the record of site condition for filing.
None required.
Ground water control or treatment measures that are required for the record of site condition property after the certification date.
Vone required.
Estimated volume of ground water, if any, removed from and not returned to the record of site condition property.
Estimated volume of ground water (in litres) 0.0

Other activities including risk management measures

Constructed works that prior to the certification date for the purpose of submitting the record of site condition for filing, were required to control or otherwise mitigate the release or movement of known existing contaminants at the record of site condition property.

None required.

Constructed works that after the certification date, are required to control or otherwise mitigate the release or movement of known existing contaminants at the record of site condition property.

None required.

Monitoring or Maintenance

Soil Management Measures

Soil monitoring requirements or any requirements for care, maintenance or replacement or any monitoring or control works for known existing contaminants, if any, on the record of site condition property, after the certification date.

None required.

Ground water management measures

Ground water monitoring requirements or requirements for care, maintenance or replacement of any monitoring or control works or known existing contaminants, if any, on the record of site condition property, after the certification date.

None required.

Remediated or removed soil, sediment or ground water from near property boundary

Has any soil, sediment or	ground water at the reci	ord of site condition or	operty that is or was	Yes
located within 3 metres of				
removed for the purpose				
. 1884-1111-1111-1111-111-111-111-111-111-				

Qualified person's statements and certifications

As the qualified person, I certify that:

D

A phase one environmental site assessment of the record of site condition property, which includes the evaluation of the information gathered from a records review, site reconnaissance, interviews, a report and any updates required, has been conducted in accordance with the regulation by or under the supervision of a qualified person as required by the regulation.

A phase two environmental site assessment of the record of site condition property, which includes the evaluation of the information gathered from planning and conducting a site investigation, a report, and any updates required, has been conducted in accordance with the regulation by or under the supervision of a qualified person as required by the regulation.

The information represents the site conditions at the sampling points at the time of sampling only and the conditions between and beyond the sampling points may vary.

As of 2016/06/27, in my opinion, based on the phase one environmental site assessment and the phase two environmental site assessment, and any confirmatory sampling, there is no evidence of any contaminants in the soil, ground water or sediment on, in or under the record of site condition property that would interfere with the type of property use to which the record of site condition property will be put, as specified in the record of site condition.

Ground water sampling has been conducted in accordance with the regulation by or under the supervision of a qualified person as required by the regulation.

I have, within the six months immediately before the submission of this record of site condition, given written notice of intention to apply non-potable ground water site condition standards to the clerk of the local municipality in which the property is located and the clerk of any upper-tier municipality in which the property is located.

As of 2016/06/27, in my opinion, based on the phase one and phase two environmental site assessments and any confirmatory sampling, the record of site condition property meets the applicable full depth generic site condition standards prescribed by section 37 of the regulation for all contaminants prescribed by the regulation in relation to the type of property use for which this record of site condition is filled, except for those contaminants (if any) specified in this record of site condition at Table 2, maximum contaminant concentrations compared to standards specified in a risk assessment.

As of 2016/06/27, the maximum known concentration of each contaminant in soil, sediment and ground water at the record of site condition property for which sampling and analysis has been performed is specified in this record of site condition at Table 1, maximum contaminant concentrations compared to applicable full depth generic site condition standards.

- I am a qualified person and have the qualifications required by section 5 of the regulation.
- All have in place an insurance policy that satisfies the requirements of section 7 of the regulation.

I acknowledge that the record of site condition will be submitted for filing in the Environmental Site Registry, that records of site condition that are filed in the Registry are available for examination by the public and that the Registry contains a notice advising users of the Registry who have dealings with any property to consider conducting their own due diligence with respect to the environmental condition of the property, in addition to reviewing information in the Registry.

The opinions expressed in this record of site condition are engineering or scientific opinions made in accordance with generally accepted principles and practices as recognized by members of the environmental engineering or science profession or discipline practising at the same time and in the same or similar location.

t do not hold and have not held and my employer GOLDER ASSOCIATES LTD.

- does not hold and has not held a direct or indirect interest in the record of site condition property or any property which includes the record of site condition property and was the subject of a phase one or environmental site assessment or risk assessment upon which this record of site condition is based.
- To the best of my knowledge, the certifications and statements in this part of the record of site condition are true as of 2016/06/27.
- By signing this record of site condition, I make no express or implied warranties or guarantees.

By checking the boxes above, and entering my membership/licence number in this submission, I, PAUL A HURST,

By checking the boxes above, and entering my membership/licence number in this submission, I, PAUL A HURST, a qualified person as defined in section 5 of O. Reg. 153/04 am; on 2016/08/04:

- a) signing this record of site condition submission as a qualified person, and
- b) making all certifications required as a qualified person for this record of site condition.

✓ Lagree

Additional documentation provided by property owner or agent

The following documents have been submitted to the Ministry of the Environment and Climate Change as part of the record of site condition

Certificate of status or equivalent for the owner

Authorization for agent to submit record of site condition for filling

Lawyer's letter consisting of a legal description of the property

Copy of any deed(s), transfer(s) or other document(s) by which the record of site condition property was acquired

A Current plan of survey

Area(s) of potential environmental concern

Table of current and past uses of the phase one property

Phase 2 conceptual site model

Owner or agent certification statements

As an agent acting on behalf of the owner of the record of site condition property:

- 1. I acknowledge that the record of site condition will be submitted for filing in the Environmental Site Registry, that records of site condition that are filed in the Registry are available for examination by the public and that the Registry contains a notice advising users of the Registry who have dealings with any property to consider conducting their own due diligence with respect to the environmental condition of the property, in addition to reviewing information in the Registry.
- 2. I have conducted reasonable inquiries to obtain all information relevant to this record of site condition, including information from the other current owners of the record of site condition property named in this part of the record of site condition and I have obtained all information relevant to this record of site condition of which I am aware.
- 3.1 have disclosed all information referred to in paragraph 2 to any qualified person named in this record of site condition.
- 4. To my knowledge, the statements made in this part of the record of site condition are true as of August 4, 2016.
- 5. I have ensured that access to the entire property, including the phase one property, any phase two property and the record of site condition property, has been afforded to the qualified person and to persons supervised by the qualified person, for purposes of conducting the site reconnaissance.

certify that I have been authorized by the owner of the record of site condition property to make the statements prescribed by this section on their behalf and that the owner of the record of site condition property has read and understands the statements being made on their behalf.

Date signed: August 4, 2016

Name of the agent: Paul Hurst, P.Eng.

Signature

000045



July 7, 2016 Project No. 1525113 / 1000

Ms. Rosemary Ash, Team Lead/Brownfields Filing & Review Ontario Ministry of the Environment and Climate Change 1st Floor 135 St Clair Ave West Toronto, ON M4V1P5

RATIONALE FOR NATURALLY OCCURRING BARIUM, COBALT AND VANADIUM IN OTTAWA MARINE CLAY ABOVE GENERIC STANDARDS TO SUPPORT A RECORD OF SITE CONDITION (RSC) AT 175 MAIN STREET, OTTAWA, ON

Dear Ms: Ash:

Golder Associates Ltd. (Golder) is currently preparing to submit for filing a Record of Site Condition (RSC) for an area identified as Phase 1A of the residential development of the former Oblates property, now proposed for residential development and referred to as Greystone Village, located at 175 Main Street in Ottawa, Ontario, (the "Site"). The location of the Site is shown on Figure 1. Prior to submitting the RSC paperwork, remediation is being conducted to remove debris fill. The debris fill is primarily impacted with polycyclic aromatic hydrocarbons (PAH), although there are some sporadic and limited metal impacts as well (primarily lead). Although this rationale is being submitted to MOECC in advance of filing an RSC for Phase 1A, there will be RSC's filed for Phases 1B, 2 and 3 as the Site is redeveloped in phases over time.

Based on the remediation conducted to date, naturally occurring metals (barium, cobait and vanadium) at concentrations greater than the Ontario Ministry of the Environment and Climate Change (MOECC) Soil, Ground Water and Sediment Standards for Use Under Part XV.1 of the Environmental Protection Act Table 3: Full Depth Generic Site Condition Standards in a Non-Potable Ground Water Condition, Residential/Parkland/Institutional Property Use, fine-textured soil, dated April 15, 2011 (MOECC Table 3 Standards) have been identified in a number of the soil verification samples taken from the native silty clay underlying the debris fill. It is noted that for these metals, the coarse and fine soil texture standards are equivalent.

In our experience, the presence of these metals above the MOECC Table 3 Standards is common in eastern Ontario and western Quebec where the clay is of marine origin (and different, for example, from clay having a glacial origin. Golder has observed these naturally occurring metals in Ottawa area clay samples over the years. We reached out to our local MOECC district engineer. Mr. Charles Goulet, on June 9th, 2016 and learned that other Ottawa area consultants have also observed this.

To support Golder's professional opinion and conclusion that the presence of barium, cobalt and vanadium in sity clay soil at concentrations above the MOECC Table 3 Standards at the Site are naturally occurring and therefore not the result of a Potentially Contaminating Activity, available metals data in silty clay samples from locations

Golder Associates Ltd.

1931 Robertson Read, Ottáwa, Ontário, Cáriade, K2H3B7 Tél: +1 (613) 502 9600 Pax: +1 (613) 592 9601. www.golder.com

Golder Associates: Operations in Adica; Asia, Australatia, Europe, Morth Amenda and Sonn America

Golder: Golder Associates and the GA globe design am trademarks of Golder Associates Corporation.

across the Ottawa region were compiled and analysed to evaluate the concentrations and variability of these metals. The purpose of this letter is to document our analysis and provide supporting rationale for applying a natural background argument for barium, cobalt and variadium in soil from the RSC for 175 Main Street, Ottawa, Ontario.

1.0 BRIEF CONCEPTUAL SITE MODEL AND PHASE II ESA CONCLUSIONS

The following provides a brief description of the Conceptual Site Model (CSM) and a summary of the Phase II ESA completed at the Site:

- The subsurface conditions encountered at the Site consist of topsoil, underlain by a layer of fill followed by native soils (silty clay). The topsoil is present mainly in the western portion of the Site and typically is about 0.1 to 0.3 metres thick. Fill at the Site can be further categorized into soil fill and debris fill, and the total fill thickness (soil fill and debris fill) ranges from approximately 0.9 to 8 metres. The total thickness of the fill increases from the west to the east, with the thickest fill encountered in the southeast portion of the Site (up to 8 metres).
- The groundwater table at the site is located in the upper silty clay layer at the Site. The groundwater flow direction is interpreted to be towards the east (which is towards the Rideau River east of the Site).
- The soil fill layer is present across most of the Site but is not continuous, whereas the debris fill layer underlies only the eastern and south portions of the Site and is generally continuous. Where the soil fill layer is present, it generally exists beneath the debris fill layer. In the western part of the property, the soil fill layer generally consists of silty sand and is typically about 1 to 1.5 metres thick. In the eastern and south portions of the Site, the debris fill layer ranges in thickness from approximately 0.4 to 7.2 metres (being thickest at the southeast portion of the Site), and is comprised of mixture of silty sand and debris/refuse consisting of ash, wood, plastic, wire, paper, brick fragments, asphalt pieces, concrete, metal fragments and/or glass. The soil fill layer beneath the debris fill ranges in thickness from 0 metres (i.e., not present) to up to approximately 2.4 metres, although is typically less than 1.5 metres in thickness. In some localized areas in the east part of the Site, a layer of soil fill overlies the debris fill.
- The soil sampling completed at the Site indicated that the concentrations of one or more metals in twelve (12) including a duplicate soil sample of the sixty-eight (68) soil samples analyzed for metals and the concentrations of PAHs in 22 (including a duplicate soil sample) of 68 soil samples analyzed for PAHs exceeded the MOECC Table 3 Standards. One soil sample of the 19 soil samples analyzed for PHC F1 to F4 and BTEX exceeded MOECC Table 3 Standards for PHC F3. In general, the metal, PHC F3 and PAH exceedances were identified in the soil samples collected from the debris fill tayer in the east and south parts of the Site, with a few exceptions where metal and PAHs exceedances were found in the samples collected from the topsoil and the soil fill layer. No soil exceedances were identified in the analyzed samples collected from the native silty clay soil. The results indicate that the metal and PAHs impacts and the isolated PHC F3 exceedance identified in soil are generally associated with the debris fill, and are concentrated in the east and south parts of the Site where the debris fill was placed.
- Multiple rounds of groundwater sampling completed at the Site indicated that the concentrations of the PHCs F1 to F4, BTEX, PAHs and metals in the eight groundwater samples (including duplicate samples) were below the applicable MOECC Table 3 Standards. The results indicated that the groundwater has not been impacted by the debris fill.



2.0 DISCUSSION ON BARIUM, COBALT AND VANADIUM CONCENTRATIONS AT THE SITE

The silty clay soils that underlie eastern Ontario and western Quebec, including the Ottawa area, were deposited about 10,000 years ago in a marine (salt water) environment within what is known as the Champiain Sea, after the retreat of the last glacier advance. Because of the marine environment, Champiain Sea clay has a particular mineralogical composition, structure and physical properties and physio-chemical characteristics, which are very different than (for example) the glacial silty clay till that was deposited in a fresh water environment and underlies much of southern and southwestern Ontario. After the Champiain Sea receded and the land re-emerged, the upper portion of the clay deposit was leached by fresh water that reduced its salinity (salt content), which altered the properties of this portion of the deposit. Over geologic time, in most areas where the silty clay soil forms the upper part of the soil profile and the water table has been at some depth below ground surface, the upper two to four metres has been weathered to form a stiff brown crust, which again altered the clay's physical and mineralogical characteristics. Below this weathered zone, the clay is grey in colour and it has essentially not been altered by the weathering process. It is also the marine depositional environment and subsequent processes that the silty clay soil has experienced that defines the types and concentrations of metals that are naturally occurring in these soils.

The area of the Site is underlain by this Champlain Sea clay. Along the eastern boundary of the Site is the Rideau River, the channel for which formed by erosion down through the clay deposit. The area adjacent to the river, comprising the eastern portion of the Greystone Village site, was originally low lying and then gradually sloped upwards to the west forming the original river slope and defining the flood plain for the river. This low lying area was subsequently raised by placement of up to about 6 to 8 metres (in the southern and central Phase 1A and 1B areas of the development) of debris fill that is being removed during development to remediate the Site. The original river bank slope has an upper brown weathered clay zone that is underlain by the grey silty clay; beneath the debris fill area, the grey silty clay is present.

At the Site, this original river bank slope with an upper brown weathered clay zone has been shown to have concentrations of barium, cobait and vanadium above the MOECC Table 3 Standards. Based on available data (31 samples to date), 22 of the samples have one or more of these metals greater than the MOECC Table 3 Standards. In contrast, of the 134 grey sifty clay samples soil verification samples collected to date closer to the river, only four of the samples have one or more of these metals greater than the MOECC Table 3 Standards.

The barium cobalt and variadium concentrations in the debris fill, the upper brown weathered clay and the grey silty clay soil are summarized in Table 1 below.

Table 1: Summary of Barium, Cobalt and Vanadium at 175 Main Street

Metal	MOECC Table 3 Standard (µg/g)	Average Concentration (µg/g)	Concentration Range (μg/g)	Standard Deviation (µg/g)	Metal Concentration Ratios
Debris Fill La	ayer (30 data points)	Michabak kalaba kalabak kalabab kalabak kalabak kalabak kalaba kalabak kalaba kalaba kalabak kalabak kalabak k	В на выні на за жине в жине в на выполня на	Socionina distributa de la constitución de la const	
Barium	390	145	22 - 400	88	8a : Co = 14.4
Cobalt	22	10	3 – 29	6	Ba: Vn = 3.2
Vanadium	86	. 46	14 - 120	25	**************************************

Metal	MOECC Table 3 Standard (µg/g)	Average Concentration (µg/g)	Concentration Range (µg/g)	Standard Deviation (µg/g)	Metal Concentration Ratios
Upper Weathe	red Brown Silty Cla	y Layer (31 data	points)		MILITAR MARK MARKANIA
Barium	390	340	110 - 560	130	2004
Cobalt	22	24	8 – 37	10	Ba: Co = 14.2 Ba: Vn = 3.2
Vanadium	86	105	43 – 150	35	DU VII = 3/Z
Grey Silty Cla	y Layer (134 data po	ints)	en e		Annininkin kitanin selektionin teori kosti madi kosti kisanin silinin k
Barium	390	178	36 -430	55	ekilintinteksimin helisi helimbelan kelan kelan kelan kilasi intuk masa
Cobalt		12:	5 29	3	Ba: Co = 14.5
Vanadium	86	59	26 – 120	12	Ba : Vn = 3.0
175 Main Stre	et Silty Clay (Upper its)	Weathered Brow	n Silty Clay and Gr	ey Silty Clay Co	mbined)
Barium	390	209	36 – 560	98	Ba : Co = 14.4 Ba : Vn = 3.1
Cobalt:	visi seri de de la compania del compania del compania de la compania del compania d	чивин част част настинати станивания и при настинати настинати настинати настинати настинати настинати настина Т	компония и компония к	осом ком неменую вырожност проделя в прод Проделя в проделя в про	
Vanadium	:85	.: 68	26 - 150	26	

Notes: Debris Fill Layer - metals data from the Phase II ESA for the Site

Sitty Clay Layers - metals data from the solf verification sampling conducted during the remediation of Phase 1A

As shown on Table 1 the average concentration of barium, cobalt and vanadium in the debris fill is less than the average concentrations of the metals in both the upper weathered brown silty clay and the grey silty clay at the Site. Within the debris fill dataset (30 samples), two samples (TP BE SA3 and TP BJ SA3) had concentrations of one or more of barium/cobalt/vanadium exceeding the MOECC Table 3 Standards. However, the Phase II ESA for the Site describes TP BE SA3 as silty clay, trace sand, grey brown (which is interpreted as a layer of reworked clay within the debris fill layer) and TP BJ SA3 as silty clay and brown sand, grey, some brick and trace wood. As both samples were predominantly silty clay, the presence of these metals is attributed to the presence of the silty clay in the sample. Given that a) the concentration of metals in the debris fill is less than these same metals in the silty clay at the Site and b) the Phase I ESA and subsequent Site work conducted has not identified any potential source for metals in the silty clay, it is interpreted that these metals are naturally occurring background metals:

Another indicator that the concentrations of barium, cobalt and variation in the silty clay samples at the Site are naturally occurring is the ratio of the metal concentrations to each other. If the ratio of the three metals between sites or datasets is similar, it suggests that the presence of the metals is natural (i.e., the same natural deposition process resulted in similar distribution of metals at each site). However, if the ratio of the metals between sites varies significantly, it suggests the impacts may be due to a contaminant source (i.e., the elevated concentration of a metal has likely affected the ratio). As shown on Table 1, the ratios of these metals between datasets show minimal variation and are essentially equivalent between datasets, and therefore provides further evidence that the metals are naturally occurring background metals.

3.0 COMPARISON OF SITE DATA TO OTTAWA REGIONAL DATA

To evaluate the variability in barium, cobalt and variadium concentrations in the Ottawa marine clay and compare the concentrations of these metals around Ottawa to the upper weathered brown silty clay and grey silty clay at the Site. Golder compiled four datasets from four distinct sites at the locations shown on Figure 1. The following sections discuss Golder's analysis.



3.1 Analysis of Ratio of Barium to Cobalt and Barium to Vanadium

For each of the datasets, it was confirmed that a) the Phase I ESA (when available) did not indicate metals as Contaminants of Concern (COC) and/or b) that a Phase II ESA for the site confirmed that metals were not a COC. Furthermore, for all datasets presented, the concentration of all COCs for the site met either the MOECC Table 1 background generic standards or in some limited cases where marginal exceedences of the MOECC Table 1 Standards were present, the samples met the MOECC Table 3 Standards. Therefore, all soil data used in the following analysis is interpreted to be from non-impacted samples.

The barium, cobalt and variadium concentrations in soil from the datasets are summarized in Table 2 below.

Table 2: Summan	of Rarium	Cohalt and Vanadium	Concentrations in Sc	oil across the Ottawa Region
taucz, gummai	fullanı,	, vougit alla ramaulum	i concentrations in ex	THE CONTRACT FILE PRICES AND LANGUE AND PRICES.

Metal	MOECC Table 3 Standard (µg/g)	Average Concentration (µg/g)	Concentration Range (µg/g)	Standard Deviation (µg/g)	Metal Concentration Ratios
Dataset #1 (25	i data points)	hisphophophophotaean mailign min nogli oh maan min ah min dyskab min in hi	Tisan censolocia ol sciudo cinicia indica landra landra la dia bedia bedia bedia bedia bedia bedia bedia bedia	вонали по	hokkanobobakobakobakobokianobobakoboliktekeobakobobbii
Barium	390	271	120 – 468	101	geograpisch zu des der Arte der Arte der Wester der Arte
Cobalt	22	18	10 - 29	5	Ba : Co = 15.1 Ba : Vn = 3.2
Vanadium	86	85	41 – 136	28	
Dataset #2 (4	data points)				
Barium	intercine qualitati tercon con con con con contra de la clasica de la cl	464	443 - 512	28	
Cobalt	22	25	23 – 26	THE RESIDENCE OF THE SHARE SHEET AND	Ba : Co = 18.8 Ba : Vn = 4.3
Vanadium	access	108	104 – 112	3	
Dataset #3 (8	data points)				iller (vallende den linde den den er en
Barium	390	350	250 - 430	48	
Cobalt	222	26	19 – 30	3	Ba : Co = 13.7 Ba : Vn = 3.1
Vanadium	. 86	114	85 - 140	16	
Dataset #4 (5	data points)				
Barium	390	462	392 – 544	48	
Cobalt	22	26	24 – 30	2	Ba : Co = 17.6 Ba : Vn = 4.2
Vanadium	86	111	103 - 121	6	
Ottawa Regio	nal Data - Datasets	#1, #2, #3 and #4	Combined (42 data	n points)	omer van oorschoolseet troublik stillelijke seen trek treien of konins streien streien streien skreien brei boel
Barium	390	327	120 - 544	113	**************************************
Cobalt	22	21	10 – 30	6	Ba : Co = 15.6 Ba : Vn = 3.4
Vanadium	86	96	41 - 140	27	



Note: Averages for the Ottawa Regional data set (42 data points) are taken from original data and are not weighted averages of data presented on Table 2.

As shown in Table 2, the ratios of barium to cobalt and barium and variadium are similar between each dataset. Given the spatial variably of the datasets across the Ottawa region, this similarity in ratios further indicates that the presence of barium, cobalt and variadium in clay across Ottawa are naturally occurring. A further analysis can be made by comparing the average ratio of these metals (Datasets #1, #2, #3 and #4 combined) to the ratio of these metals in the Site's upper weathered brown silty clay layer and the Site's grey silty clay layer. The ratios of these metals are summarized as follows in Table 3.

Table 3: Comparison of Metal Concentration Ratios between 175 Main Street Silty Clay and Other Silty Clay Soil in the Ottawa Region

Site / Dataset	Ratio of Barium to Cobalt	Ratio of Barium to Vanadium
175 Main Street upper weathered brown silty clay layer	14.2	3:2
175 Main Street grey silty clay layer	14.5	the first behalve the leavest was the desired and reduced in the desired and reduced as much the first interest at the second and the second and the second and the second as the second
Ottawa Region (Datasets #1, #2, #3 and #4 combined)	15.6	3.4

The similarity of the ratios as shown in Table 3 provides another line of evidence that the presence of these metals in silty clay across the Ottawa region, including 175 Main Street, are naturally occurring background metals.

3.2 Box and Whisker Plots

To assess the variability in the metal concentrations of both the Ottawa regional data and the data from 175 Main Street, Box and Whiskers Charts (Box Plots) were created. Box Plots are commonly used in the display of statistical analyses and are a standardized way of displaying the distribution of data based on a five number summary: minimum, first quartile, median, third quartile, and maximum. In a Box Plot, the centre line of the box is the median, the upper line is the 75% percentile and the lower line is the 25% percentile. The smaller lines at the top and box are the minimum and maximum. For all Box Plots shown below, the dataset used in the Ottawa Regional Dataset does not include any data from the Site.

The following three figures are presented:

- Figure A Ottawa Regional Data versus 175 Main Street Debris Fill.
- Figure B Ottawa Regional Data versus 175 Main Street Sity Clay (Upper Weathered Brown Silty Clay and Grey Silty Clay Combined)
- Figure C Ottawa Regional Data versus 175 Main Street Upper Weathered Brown Silty Clay.

For each figure, the overall Ottawa Regional Dataset average (yellow circle on each plot) is shown as well as the average of each individual dataset. The orange circle shown on each plot represents the average metal concentration of the dataset being evaluated. For example, in Figure 1, the orange circle is the average metal concentration in the debris fill dataset presented in Table 1.



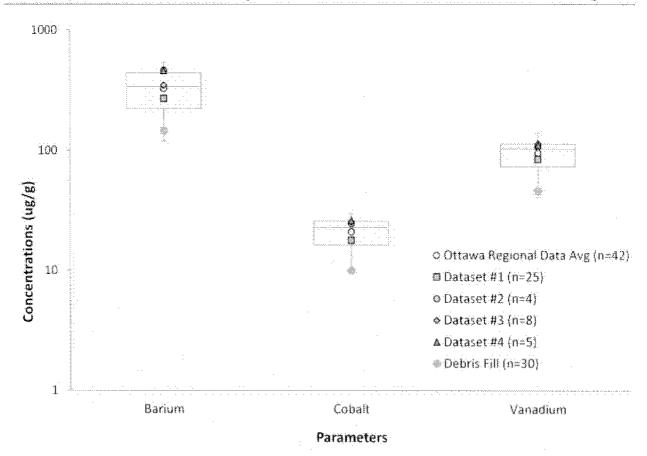
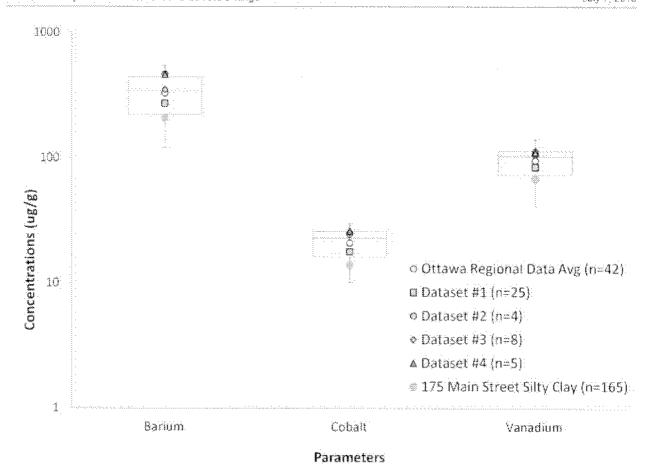


Figure A: Oltawa Regional Data versus 175 Main Street Debris Fill



Efycire B: Othavia Regional Data vectors 175 Main Street Stilly Cray (Opace Woodnamed Brown Sitty City) and Grey Sitty Cray Combined)

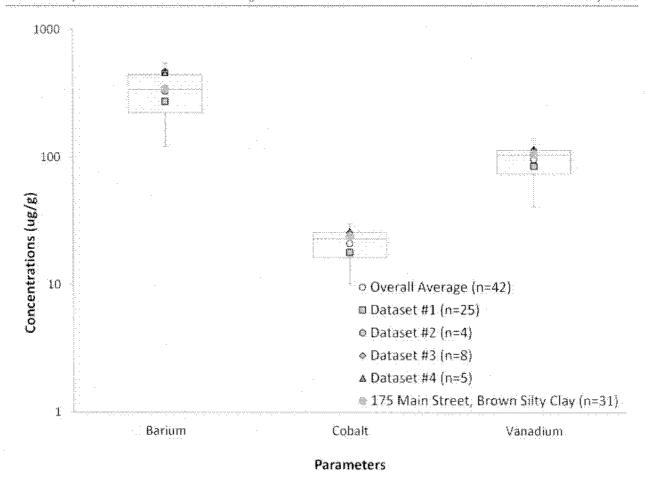


Figure C: Otláwa Regional Data vérsus 125 Máin Střeet Upper Weathered Brown Silty Clay

As shown on Figure A, the average metal concentrations in the debris fill are significantly lower than the observed range for Ottawa Regional Data. This further indicates that that elevated presence of these metals in the upper brown weathered silty clay (which is the layer of silty clay at the Site with MOECC Table 3 exceedences) at the Site are not caused by the overlying debris fill. Similarly, as shown on Figure B, the average metal concentrations in the combined silty clay dataset from the Site are also lower than the observed ranges for Ottawa Regional Data. Finally, as shown on Figure C, the average metal concentrations in the upper weathered brown silty clay at the Site fall within the observed chemical ranges for other clay samples at other sites from the Ottawa region.

The data indicates that the metal concentrations in the upper weathered brown silty clay at the Site are not elevated above what is normal for silty clay in the Ottawa area.

4.0 ANALYSIS OF METAL CONCENTRATIONS COMPARED TO TYPICAL CRUSTAL ABUNDANCES

Clay is typically formed by the weathering of rocks and soil. The weathering process involves physical disaggregation and chemical decomposition that change original minerals to clay minerals (USGS, http://pubs.usgs.gov/info/clays/). Given this, comparing typical metal concentrations in bedrock to the Ottawa Regional Data (and Site data) can provide additional context on the source of barium, cobalt and variadium. In

Canada (as well as outside of Canada), standard mining industry practice is to evaluate metal enrichment of mine waste rock and overburden by comparing results to typical elemental abundances in continental crust (Turekian and Wedepohl (1961)). Using a similar approach, the observed metal concentrations in Ottawa Region clay are compared to typical elemental abundances in continental crust in Table 4 below.

Table 4: Comparison of Barium, Cobalt and Vanadium Concentrations in Clay to Crustal Abundance

Data	Average Barium Concentration (µg/g)	Average Cobalt Concentration (µg/g)	Average Vanadium Concentration (µg/g)
Typical Crustal Abundance of Continental Crust	425.	25	120
Typical Crustal Abundance in Deep-Sea Clay	5°300	PPPP-PDR/Delinbobiliseomenilimenimini.nemeniminini.neg.c.c.c.qqqq.	120
Ottawa Regional Data - Datasets #1, #2, #3 and #4 Combined (42 data points)	327	21	96:
175 Main Street Silty Clay (Upper Weathered Brown Silty Clay and Grey Silty Clay Combined) (165 data points)	209		68

As shown in Table 4, the deep-sea clay crustal abundance and the typical continental crustal abundance average metal concentrations are higher in comparison to both the Ottawa Regional Data and the 175 Main Street clay dataset. Given that clay is a natural breakdown product from bedrock, the elevated (compared to MOECC Table 3 Standards) presence of these metals in the Ottawa area clay is reasonably similar in concentration to these naturally occurring metals in continental bedrock.

5.0 CONCLUSIONS

Barium, cobalt and variadium concentrations in Ottawa area soil were compiled for a number of datasets including:

- The debris fill layer at the Site:
- The upper weathered brown sitty clay layer at the Site;
- The grey silty clay layer at the Site; and,
- Four (4) datasets from silty clay sites across Ottawa (locations shown on Figure 1).

The Phase LESA and subsequent Site work conducted did not identify any potential barium, cobalt or variadium source(s) at the Site. Furthermore, based on the average concentrations of barium, cobalt and variadium in the debris fill at the Site being less than the upper weathered brown silty clay at the Site, the grey silty clay at the Site and the compiled Ottawa Regional dataset, it is further concluded that the debris fill at the Site is not a source of these metals.

The ratios of barlum to cobalt and barium to vanadium were examined for each dataset and found to be similar for all datasets. As the ratio of the three metals between datasets is similar, it suggests that the metals are naturally occurring background metals (i.e., the same natural deposition process (in a marine environment for Ottawa area clays) resulted in similar distribution of metals).



The variability of each dataset was examined by plotting Box and Whisker figures. For each figure, the dataset used was the Ottawa Regional Dataset and did not include any data from the Site. As shown on Figures A through C, the average metal concentrations of the debris fill and the combined silty clay dataset from the Site are lower than the observed ranges for the Ottawa Regional Dataset. Furthermore, the average metal concentrations in the upper weathered brown silty clay at the Site (where the majority of the MOECC Table 3 exceedences are) fall within the observed chemical ranges from the Ottawa Regional Dataset. The analysis indicates that the metal concentrations in the upper weathered brown silty clay are not elevated above what is normal for silty clay in the Ottawa area.

Based on above, it is Golder's interpretation and professional opinion that the presence of barium, cobalt and vanadium at concentrations above the MOECC Table 3 Standards at the Site are naturally occurring background metals and therefore not the result of a Potentially Contaminating Activity. As such, Golder intends to apply a natural background argument for barium, cobalt and vanadium in soil at the Site and exclude barium, cobalt and vanadium as Contaminants of Concern from the RSC for 175 Main Street, Ottawa, Ontario.

We kindly request that the MOECC review this letter and our evidence in advance of our planned RSC submission sometime on or around June 30, 2016. The raw electronic data used to prepare the datasets is available upon request and we welcome any questions, comments or discussion. Please do not hesitate to contact the undersigned.

GOLDER ASSOCIATES LTD.

Paul Hurst, QP(ESA), P.Eng.

Environmental Engineer

Tal Words

Paul Smolkin, QP(ESA), P.Eng.

Principal

PH/PAS/hw

ignidar grafigaturansum terilli Tid proji Tili ingrami grama promisida. 175 man grid jepotnogili - pra litin nahan melan in day mbatar ir nahan melan in day jebotnogili - pra litin nahan melan in day mbatar ir nahan melan in day jebotnogili - pra litin nahan melan in day mbatar ir nahan melan in day jebotnogili - pra litin nahan melan in day mbatar ir nahan melan in day jebotnogili - pra litin nahan melan in day mbatar ir nahan melan in day jebotnogili - pra litin nahan melan in day mbatar ir nahan melan ir nahan melan in day mbatar ir nahan melan in day mbatar ir nahan melan me

CC:

Mr. Charles Goulet, MOECC Ottawa District Office

Mr. David Kardish, Greystone Village Inc.

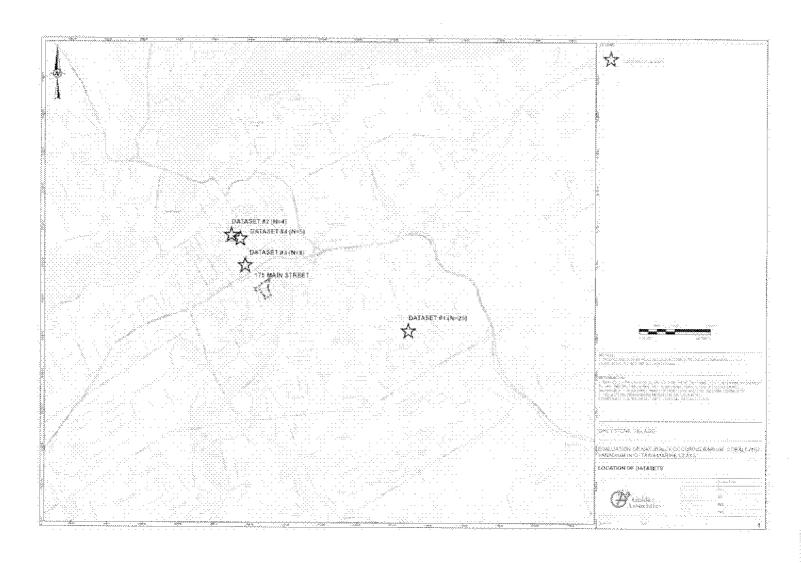
Mr. John Riddell, Novatech Engineering Consultants

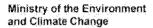
Attachment: Figure 1 - Location of Data Sets

REFERENCES

Turekian and Wedepohl (1961) Distribution of the Elements in some major units of the Earth's crust. Geological Society of America, Bulletin 72: 175-192)







Environmental Approvals Access and Service Integration Branch

135 St. Clair Avenue West 1st Floor Toronto ON M4V 1P5

Tel: 416 314-8001 Fax: 416 314-8452 Ministère de l'Environnement et de l'Action en matière de changement climatique

Direction de l'accès aux autorisations environnementales et de l'intégration des services

135, avenue St. Clair Ouest Rez-de-chaussee Toronto ON M4V 1P5 Tél: 416 314-8001 Téléc: 416 314-8452

Via Email

August 4, 2016

STEVE GORDON GREYSTONE VILLAGE INC. 1737 WOODWARD DRIVE, 2ND FLOOR OTTAWA ON K2C 0P9

Dear Mr. Gordon:

Re: Notice of Receipt of Record of Site Condition (Confirmation Number 43487407)
175 MAIN STREET, OTTAWA

Pursuant to clause 168.4(3)(a) of the *Environmental Protection Act*, the Director is satisfied that everything required by subsection 168.4(2) has been submitted for filing. By September 16, 2016, the Director will give a notice or acknowledgement under subsection 168.4(3.1).

If you have any questions or require additional information, please contact Colin Lacey, Brownfields Filing and Review, at 416-326-2945.

Regards.

Director

Colin Lacey

370 (--)

Subsection 168.4(3). Environmental Protection Act

PAUL A HURST, GOLDER ASSOCIATES LTD.
 District Manager, Ottawa District Office, MOECC

File No.: 17-108



Ministry of the Environment and Climate Change Ministère de l'Environnement et de l'Action en matière de changement climatique

ciimatique

PERMIT TO TAKE WATER

Surface and Ground Water NUMBER 6820-9YTKK4

Pursuant to Section 34.1 of the <u>Ontario Water Resources Act</u>, R.S.O. 1990 this Permit To Take Water is hereby issued to:

175 Main Street Regional Inc. 1737 Woodard Drive, Floor 2 Ottawa, Ontario K2C 0P9 Canada

For the water

taking from: Source 1 Site Remediation

Source 2 Building 1 Source 3 Building 2 Source 4 Building 3 Source 5 Service Trench

Source 6 Miscellaneous Ponded Areas

Located at: Lot H, Concession Broken Front D, Geographic Township of Nepean

Ottawa

For the purposes of this Permit, and the terms and conditions specified below, the following definitions apply:

DEFINITIONS

- (a) "Director" means any person appointed in writing as a Director pursuant to section 5 of the OWRA for the purposes of section 34.1, OWRA.
- (b) "Provincial Officer" means any person designated in writing by the Minister as a Provincial Officer pursuant to section 5 of the OWRA.
- (c) "Ministry" means Ontario Ministry of the Environment and Climate Change.
- (d) "District Office" means the Ottawa District Office.
- (e) "Permit" means this Permit to Take Water No. 6820-9YTKK4 including its Schedules, if any, issued in accordance with Section 34.1 of the OWRA.

- (f) "Permit Holder" means 175 Main Street Regional Inc..
- (g) "OWRA" means the Ontario Water Resources Act, R.S.O. 1990, c. O. 40, as amended.

You are hereby notified that this Permit is issued subject to the terms and conditions outlined below:

TERMS AND CONDITIONS

1. Compliance with Permit

- 1.1 Except where modified by this Permit, the water taking shall be in accordance with the application for this Permit To Take Water, dated June 5, 2015 and signed by Steve Gordon, and all Schedules included in this Permit.
- 1.2 The Permit Holder shall ensure that any person authorized by the Permit Holder to take water under this Permit is provided with a copy of this Permit and shall take all reasonable measures to ensure that any such person complies with the conditions of this Permit.
- 1.3 Any person authorized by the Permit Holder to take water under this Permit shall comply with the conditions of this Permit.
- 1.4 This Permit is not transferable to another person.
- 1.5 This Permit provides the Permit Holder with permission to take water in accordance with the conditions of this Permit, up to the date of the expiry of this Permit. This Permit does not constitute a legal right, vested or otherwise, to a water allocation, and the issuance of this Permit does not guarantee that, upon its expiry, it will be renewed.
- 1.6 The Permit Holder shall keep this Permit available at all times at or near the site of the taking, and shall produce this Permit immediately for inspection by a Provincial Officer upon his or her request.
- 1.7 The Permit Holder shall report any changes of address to the Director within thirty days of any such change. The Permit Holder shall report any change of ownership of the property for which this Permit is issued within thirty days of any such change. A change in ownership in the property shall cause this Permit to be cancelled.

2. General Conditions and Interpretation

2.1 Inspections

The Permit Holder must forthwith, upon presentation of credentials, permit a Provincial Officer to carry out any and all inspections authorized by the OWRA, the *Environmental Protection Act*,

R.S.O. 1990, the Pesticides Act, R.S.O. 1990, or the Safe Drinking Water Act, S.O. 2002.

2.2 Other Approvals

The issuance of, and compliance with this Permit, does not:

- (a) relieve the Permit Holder or any other person from any obligation to comply with any other applicable legal requirements, including the provisions of the *Ontario Water Resources Act*, and the *Environmental Protection Act*, and any regulations made thereunder; or
- (b) limit in any way any authority of the Ministry, a Director, or a Provincial Officer, including the authority to require certain steps be taken or to require the Permit Holder to furnish any further information related to this Permit.

2.3 Information

The receipt of any information by the Ministry, the failure of the Ministry to take any action or require any person to take any action in relation to the information, or the failure of a Provincial Officer to prosecute any person in relation to the information, shall not be construed as:

- (a) an approval, waiver or justification by the Ministry of any act or omission of any person that contravenes this Permit or other legal requirement; or
- (b) acceptance by the Ministry of the information's completeness or accuracy.

2.4 Rights of Action

The issuance of, and compliance with this Permit shall not be construed as precluding or limiting any legal claims or rights of action that any person, including the Crown in right of Ontario or any agency thereof, has or may have against the Permit Holder, its officers, employees, agents, and contractors.

2.5 Severability

The requirements of this Permit are severable. If any requirements of this Permit, or the application of any requirements of this Permit to any circumstance, is held invalid or unenforceable, the application of such requirements to other circumstances and the remainder of this Permit shall not be affected thereby.

2.6 Conflicts

Where there is a conflict between a provision of any submitted document referred to in this Permit, including its Schedules, and the conditions of this Permit, the conditions in this Permit shall take precedence.

3. Water Takings Authorized by This Permit

3.1 Expiry

This Permit expires on July 31, 2025. No water shall be taken under authority of this Permit after the expiry date.

3.2 Amounts of Taking Permitted

The Permit Holder shall only take water from the source, during the periods and at the rates and amounts of taking specified in Table A. Water takings are authorized only for the purposes specified in Table A.

Table A

X X X X X X X X X X X X X X X X X X X	Source Name / Description:	Source: Type:	Taking Specific Purpose:	Taking Major Category:	Max. Taken per Minute (litres):	Max. Num. of Hrs Taken per Day:	Max. Taken per Day (litres):	Max. Num. of Days Taken per Year:	Zone/ Easting/ Northing:
1	Source 1 Site Remediation	Pond Dugout	Construction	Dewatering Construction	5,600	24	372,000	365	18 447255 5028510
2	Source 2 Building 1	Pond Dugout	Construction	Dewatering Construction	20,000	24	1,340,000	365	18 447225 5028490
3	Source 3 Building 2	Pond Dugout	Construction	Dewatering Construction	20,000	24	1,340,000	365	18 447200 5028551
4	Source 4 Building 3	Pond Dugout	Construction	Dewatering Construction	20,000	24	1,340,000	365	18 447128 5028623
5	Source 5 Service Trench	Pond Dugout	Construction	Dewatering Construction	14,000	24	1,042,000	365	18 447270 5028560
6	Source 6 Miscellaneous Ponded Areas	Pond Dugout	Construction	Dewatering Construction	14,000	24	86,000	365	18 447270 5028560
X	Насим институт при институт		оон XII оон жооон жооон жооон жооон жооон жооон жооон Эргийн жооон жооон жооон жооон жооон жооон жооон жооон жооон	A CORRECT NO CORRECT N	OOD K DOOD K ROOM K BOOM K ROOM K ROOM K ROOM K ROOM K	Total Taking:	5,520,000	A STANSON MENNING MENN	

4. Monitoring

4.1 The Permit Holder shall maintain a record of all water takings. This record shall include the dates and times of water takings, the rates of taking and an estimated calculation of the total amounts of water taken per day for each day that water is taken under the authorization of this Permit. A separate record shall be maintained for each source. The Permit Holder shall keep all required records up to date and available at or near the site of the taking and shall produce the records immediately for inspection by a Provincial Officer upon his or her request.

5. Impacts of the Water Taking

5.1 Notification

The Permit Holder shall immediately notify the local District Office of any complaint arising from the taking of water authorized under this Permit and shall report any action which has been taken or is proposed with regard to such complaint. The Permit Holder shall immediately notify the local District Office if the taking of water is observed to have any significant impact on the surrounding waters. After hours, calls shall be directed to the Ministry's Spills Action Centre at 1-800-268-6060.

5.2 For Surface-Water Takings

The taking of water (including the taking of water into storage and the subsequent or simultaneous withdrawal from storage) shall be carried out in such a manner that streamflow is not stopped and is not reduced to a rate that will cause interference with downstream uses of water or with the natural functions of the stream.

For Groundwater Takings

If the taking of water is observed to cause any negative impact to other water supplies obtained from any adequate sources that were in use prior to initial issuance of a Permit for this water taking, the Permit Holder shall take such action necessary to make available to those affected, a supply of water equivalent in quantity and quality to their normal takings, or shall compensate such persons for their reasonable costs of so doing, or shall reduce the rate and amount of taking to prevent or alleviate the observed negative impact. Pending permanent restoration of the affected supplies, the Permit Holder shall provide, to those affected, temporary water supplies adequate to meet their normal requirements, or shall compensate such persons for their reasonable costs of doing so.

If permanent interference is caused by the water taking, the Permit Holder shall restore the water supplies of those permanently affected.

5.3 Prevention of Adverse Effects:

The Permit Holder shall ensure the taking of water under authority of this Permit does not result in an adverse effect on area waters.

5.4 The taking of water shall be carried out in such a manner as to prevent the disruption or removal of any fish, invertebrates or sediment from the watercourses.

5.5 Prevention of Structural Adverse Effects:

The Permit Holder shall take all measures necessary to prevent damage to buildings, bridges, structures, roads and/or railway lines that may be impacted either directly or indirectly by this taking.

5.6 Discharge Control Measures:

Any discharge of water to the land surface shall use a multi-barrier approach to control erosion and run-off prior to the discharge water re-entering the watercourse. Siltation control measures shall be installed at the discharge site(s) and shall be sufficient to control the volumes. Continuous care shall be taken to properly maintain the siltation control devices.

- 5.7 The discharge of water shall be controlled in such a way as to avoid erosion and sedimentation in the receiving stream.
- 5.8 The Permit Holder shall ensure that any water discharged to the natural environment does not result in scouring, erosion or physical alteration of stream channels or banks and that there is no flooding in the receiving area or water body, downstream water bodies, ditches or properties caused or worsened by this discharge.
- 5.9 The Permit Holder shall ensure that for any surface water taking and return, water that is pumped from upstream of the work-site and discharged downstream of the work-site shall be substantially the same as the water quality upstream.
- 5.10 The Permit Holder shall not discharge turbid water to any watercourse. Turbid water shall be defined as any discharge water from the excavation or diverted water with a maximum increase of 8 NTUs above the receiving stream's background levels.
- 5.11 Discharged Water to the Sanitary or Storm Sewer System:

 The Permit Holder shall ensure that any water that is taken for dewatering purposes and discharged to the City of Ottawa sewer system is in accordance with a City of Ottawa Sewer Use Agreement.

6. Director May Amend Permit

The Director may amend this Permit by letter requiring the Permit Holder to suspend or reduce the taking to an amount or threshold specified by the Director in the letter. The suspension or reduction in taking shall be effective immediately and may be revoked at any time upon notification by the Director. This condition does not affect your right to appeal the suspension or reduction in taking to the Environmental Review Tribunal under the *Ontario Water Resources Act*, Section 100 (4).

The reasons for the imposition of these terms and conditions are as follows:

- 1. Condition 1 is included to ensure that the conditions in this Permit are complied with and can be enforced.
- 2. Condition 2 is included to clarify the legal interpretation of aspects of this Permit.
- 3. Conditions 3 through 6 are included to protect the quality of the natural environment so as to safeguard the ecosystem and human health and foster efficient use and conservation of waters. These conditions allow for the beneficial use of waters while ensuring the fair sharing, conservation and sustainable use of the waters of Ontario. The conditions also specify the water takings that are authorized by this Permit and the scope of this Permit.

In accordance with Section 100 of the Ontario Water Resources Act, R.S.O. 1990, you may by written notice served upon me, the Environmental Review Tribunal and the Environmental Commissioner, Environmental Bill of Rights, R.S.O. 1993, Chapter 28, within 15 days after receipt of this Notice, require a hearing by the Tribunal. The Environmental Commissioner will place notice of your appeal on the Environmental Registry. Section 101 of the Ontario Water Resources Act, as amended provides that the Notice requiring a hearing shall state:

- The portions of the Permit or each term or condition in the Permit in respect of which the hearing is required, and;
- 2. The grounds on which you intend to rely at the hearing in relation to each portion appealed.

In addition to these legal requirements, the Notice should also include:

- The name of the appellant; 3.
- 4. The address of the appellant;
- 5. The Permit to Take Water number:
- 6. The date of the Permit to Take Water;
- 7. The name of the Director.
- 8. The municipality within which the works are located;

<u>AND</u>

This notice must be served upon:

The Secretary Environmental Review Tribunal 655 Bay Street, 15th Floor Toronto ON M5G 1E5 Fax: (416) 314-4506 Email:

ERTTribunalsecretary@ontario.ca

The Environmental Commissioner 1075 Bay Street 6th Floor, Suite 605

Toronto, Ontario M5S 2W5

The Director, Section 34.1, Ministry of the Environment and Climate Change

1259 Gardiners Rd, PO Box 22032

Kingston, ON K7P 3J6

<u>AND</u>

Further information on the Environmental Review Tribunal's requirements for an appeal can be obtained directly from the Tribunal:

by telephone at (416) 314-4600

by fax at (416) 314-4506

by e-mail at www.ert.gov.on.ca

This instrument is subject to Section 38 of the Environmental Bill of Rights that allows residents of Ontario to seek leave to appeal the decision on this instrument. Residents of Ontario may seek to appeal for 15 days from the date this decision is placed on the Environmental Registry. By accessing the Environmental Registry, you can determine when the leave to appeal period ends.

Dated at Kingston this 3 rd day of September, 2015.

Peter Taylor

Director, Section 34.1

Ontario Water Resources Act., R.S.O. 1990

oto Tayla

Schedule A

This Schedule "A" forms part of Permit To Take Water 6820-9YTKK4, dated September 3, 2015.



Ministry of the Environment and Climate Change Ministère de l'Environnement et de l'Action en matière de changement climatique

Application for Certificate of Approval of Municipal and Private Sewage Works

Approved

Client Information
Site Information
Project Technical Info Contact
Project Information

Instrument Information/Tracking Supporting Information Checklist Application Fees Fees Tracking BBR Requirements
BBR Tracking
BAA Requirements
Signatures

FA Document Approved Certificate Related Documents

APPLICATION SUMMARY

Work Unit: Application Verification Unit

Approved	Assigned		
1676-AASJT3	File #	0676	######################################
2447-AB4PHT	and a second the second constitution of the second second second second second second second second second sec		
New Certificate of Approval			
Greystone Village Inc.	Client#	7212-9XRKQB	MONTO MERCONERE MERCONE MERCONE ESCUPIE ESCUE
175 Main Street	Site #	5695-9XRKS9	054006540055400554005540055400554005540
			инин иноон иноон и некум некум иноон иноон и некум иноон и
ToR - Sanitary and Stormwa	ter Collection System s	ervicing Greystone Village	
Yue Hu	and a second the second constitution of the second second second second second second second second second sec		
2016/06/14			
Approved	Ву	Gregory Zimmer	Amerika
Insert Comments Here			HARMAN AND AND AND AND AND AND AND AND AND A
Please click button>	Initiated by	Client	коом жоом жоом коом жоом жоом жоом жоом
Please click button>]			<u></u>
18 days			NION KION KION KION KION KION KION KION
	1676-AASJT3 2447-AB4PHT New Certificate of Approval Greystone Village Inc. 175 Main Street TOR - Sanitary and Stormwa Yue Hu 2016/06/14 Approved Insert Comments Here Please click button> Please click button>	1676-AASJT3 File # 2447-AB4PHT New Certificate of Approval Greystone Village Inc. Client # 175 Main Street Site # - ToR - Sanitary and Stormwater Collection System s Yue Hu 2016/06/14 Approved By Insert Comments Here Please click button> Initiated by Please click button>]	1676-AASJT3 File # 0676 2447-AB4PHT New Certificate of Approval Greystone Village Inc. Client # 7212-9XRKQB 175 Main Street Site # 5695-9XRKS9 - TOR - Sanitary and Stormwater Collection System servicing Greystone Village Yue Hu 2016/06/14 Approved By Gregory Zimmer Insert Comments Here Please click button> Initiated by Client Please click button>

 From:
 Justin Gauthier

 To:
 Hu, Yue (MOECC)

Subject: Re: MOE Ref.#1676-AASJT3 draft approval confirm

Date: June 27, 2016 4:09:59 PM

Importance: High

Hi Yue,

I think that should work. Please send me the digital copy once approved.

Thanks in advance.

Regards,

Justin A. Gauthier | B.A.Sc., E.I.T.

NOVATECH Engineers, Planners & Landscape Architects

Sent from my Samsung Mobile on the Rogers Wireless Network.

----- Original message ------From: "Hu, Yue (MOECC)"

Date:06-27-2016 16:06 (GMT-05:00)

To: Justin Gauthier

Subject: RE: MOE Ref.#1676-AASJT3 draft approval confirm

Hi Justin,

Please find attached draft approval. Sorry I am not able to put "storm system" as it is not a part of our template, but I separated sanitary sewers and storm sewers into two parts, is it better now?

For the other ECA, the hard copy will be sent out within this week. The digital copy is just the attachment I sent to you in the previous email.

Cheers,

Janice

Janice (Yue Hu)

Application Assessment Assistant | Application Assessment Unit Environmental Approvals Access and Service Integration Branch

Ministry of the Environment and Climate Change 135 St. Clair Ave. West, 1st Floor | Toronto, Ontario M4V 1P5

Email: Yue.Hu@ontario.ca Phone: 416-212-3680

From: Justin Gauthier [mailto:j.gauthier@novatech-eng.com]

Sent: June 27, 2016 3:59 PM

To: Hu, Yue (MOECC)

Subject: Re: MOE Ref.#1676-AASJT3 draft approval confirm

Importance: High

Hi Yue,

Thanks for getting back to me. Could you add "... and storm system in blocks ..." for this private ECA. If not I presume it is not a huge issue, but there is no sanitary in those areas.

For the other ECA, it has already been sent digitally and hard copy?

Thanks in advance.

Regards,

Justin A. Gauthier | B.A.Sc., E.I.T.

NOVATECH Engineers, Planners & Landscape Architects

Sent from my Samsung Mobile on the Rogers Wireless Network.

----- Original message ------From: "Hu, Yue (MOECC)"

Date:06-27-2016 15:31 (GMT-05:00)

To: Justin Gauthier

Subject: RE: MOE Ref.#1676-AASJT3 draft approval confirm

Hi Justin,

Please find attached draft approval and double check the wordings I put. Since we are not able to put sewer appurtenances in the approval, I include the block names together with the sanitary and storm sewers. Let me know if you are okay with that.

Also, I have added your name in this approval. However, I won't be able to add your name in the approval for MOE Ref.#0784-AASJDD as that one has been approved last week. Please find attached ECA.

Thanks,

Janice

Janice (Yue Hu)

Application Assessment Assistant | Application Assessment Unit Environmental Approvals Access and Service Integration Branch Ministry of the Environment and Climate Change 135 St. Clair Ave. West, 1st Floor | Toronto, Ontario M4V 1P5

Email: Yue.Hu@ontario.ca Phone: 416-212-3680

From: Justin Gauthier [mailto:j.gauthier@novatech-eng.com]

Sent: June 27, 2016 3:11 PM

To: Hu, Yue (MOECC)

Subject: Re: MOE Ref.#1676-AASJT3 draft approval confirm

Importance: High

Hi Yue.

I beleive the sentence should remain as shown on the draft you received (this applies for the other ECA as well). These are most likely for the perforated pipe, etc on private property as well as icd's that are for flooding prevention, not stormwater (therefore these would be considered appartenances).

Also, please make sure my name is added to both of the ECA's.

Thanks in advance.

Regards,

Justin A. Gauthier | B.A.Sc., E.I.T.

NOVATECH Engineers, Planners & Landscape Architects

Sent from my Samsung Mobile on the Rogers Wireless Network.

----- Original message ------From: "Hu, Yue (MOECC)"

Date:06-27-2016 14:18 (GMT-05:00)

To: Justin Gauthier

Subject: MOE Ref.#1676-AASJT3 draft approval confirm

Hi Justin,

Please find attached draft approval I received from City of Ottawa and please note the highlighted sentence in the draft. Please clarify what types of the sewer appurtenances will be constructed, since we only put sewers in the approval and usually do not include any sewer appurtenances. And let me know if you are ok with we remove that highlighted part in the approval.

Thanks,

Janice (Yue Hu)

Application Assessment Assistant | Application Assessment Unit Environmental Approvals Access and Service Integration Branch Ministry of the Environment and Climate Change

135 St. Clair Ave. West, 1st Floor | Toronto, Ontario M4V 1P5

Email: Yue.Hu@ontario.ca Phone: 416-212-3680



Ministry of the Environment and Climate Change Ministère de l'Environnement et de l'Action en matière de changement climatique

ENVIRONMENTAL COMPLIANCE APPROVAL

NUMBER 2447-AB4PHT Issue Date: June 28, 2016

Greystone Village Inc. 1737 Woodward Drive, 2nd Floor Ottawa, Ontario K2C 0P9

Site Location: 175 Main Street

City of Ottawa, Ontario

You have applied under section 20.2 of Part II.1 of the <u>Environmental Protection Act</u>, R.S.O. 1990, c. E. 19 (Environmental Protection Act) for approval of:

sanitary and storm sewers to be constructed in the City of Ottawa, as follows:

- sanitary sewers on Philospher Private (from Station 110+0000 to Station 110+047.71); and
- storm sewers on Philospher Private (from Station 110+0000 to Station 110+047.71), and in Blocks 46, 48, 49, 51, 53 and 56;

all in accordance with the application from Greystone Village Inc., dated June 3, 2016, including final plans and specifications prepared by Novatech Engineering.

In accordance with Section 139 of the Environmental Protection Act, you may by written Notice served upon me and the Environmental Review Tribunal within 15 days after receipt of this Notice, require a hearing by the Tribunal. Section 142 of the Environmental Protection Act provides that the Notice requiring the hearing shall state:

- 1. The portions of the environmental compliance approval or each term or condition in the environmental compliance approval in respect of which the hearing is required, and;
- 2. The grounds on which you intend to rely at the hearing in relation to each portion appealed.

The Notice should also include:

- 3. The name of the appellant;
- 4. The address of the appellant;
- 5. The environmental compliance approval number;
- 6. The date of the environmental compliance approval;
- 7. The name of the Director, and;

8. The municipality or municipalities within which the project is to be engaged in.

And the Notice should be signed and dated by the appellant.

This Notice must be served upon:

The Secretary*
Environmental Review Tribunal
655 Bay Street, Suite 1500
Toronto, Ontario
M5G 1E5

AND

The Director appointed for the purposes of Part II.1 of the Environmental Protection Act Ministry of the Environment and Climate Change 135 St. Clair Avenue West, 1st Floor Toronto, Ontario M4V 1P5

* Further information on the Environmental Review Tribunal's requirements for an appeal can be obtained directly from the Tribunal at: Tel: (416) 212-6349, Fax: (416) 326-5370 or www.ert.gov.on.ca

The above noted activity is approved under s. 20.3 of Part II.1 of the Environmental Protection Act.

DATED AT TORONTO this 28th day of June, 2016

Gregory Zimmer, P.Eng.

Director

appointed for the purposes of Part II.1 of the

Environmental Protection Act

YH/

c: District Manager, MOECC Ottawa District Office
 M. Rick O'Connor, City Clerk, City of Ottawa
 Joshua White, P.Eng., Project Manager, Development Review, City of Ottawa
 Linda Carkner, Program Manager, Infrastructure, City of Ottawa
 J.G. Riddell, P.Eng., Novatech Engineering
 Justin A. Gauthier, Novatech Engineering

Ministry of the Environment and Climate Change

Operations Division 1st Floor

135 St Clair Ave W

Toronto ON M4V 1P5 Fax: (416) 314-8452 Telephone:

Ministère de l'Environnement et de l'Action en matière de changement climatique

Division des Opérations

1er étage 135 av St Clair O Toronto ON M4V 1P5 Télécopieur: (416) 314-8452

Téléphone :

June 14, 2016

ToR – Letter not Required.

Dear Sir/Madam:

Application for Approval of Municipal and Private Sewage Works Re:

ToR - Sanitary and Stormwater Collection System servicing Greystone Village

Ottawa City

Reference Number 1676-AASJT3

We acknowledge receipt of your application for approval dated May 15, 2016 and received on June 9, 2016 for the following:

Approval Type: Municipal and Private Sewage Works

Project Description: The proposal is for a new Environmental Compliance Approval from Greystone

Village Inc. for the installation of Sanitary and Storm Sewers to be constructed

on Philospher Private in the City of Ottawa.

Site Location: 175 Main Street

> Lot H, Concession D Ottawa City, Ontario

The Ministry's reference number for your application is 1676-AASJT3. Please quote this number in any correspondence or enquiries regarding this application.

Please note that your submission has only been screened with respect to the presence of the supporting documentation normally required for this type of application, and did not include any technical analysis of the documentation, and therefore you may still be requested to provide some additional information during our detailed technical review of the application. In such a case, the Reviewer will contact you and/or your identified Project Technical Information Contact at this time.

Also, please note that a duplicate copy of the application and all supporting information should have been sent to the local District Office of the Ministry. If this has not been done, please do so as soon as possible.

Should you have any questions related to your application, please contact me at the above phone number.

Ontario

Sincerely,

Yue Hu Environmental Assistant

c: District Manager, MOECC Ottawa Justin Gauthier, Novatech Mike Petepiece, Novatech



Ministry of the Environment and Climate Change Ministère de l'Environnement et de l'Action en matière de changement climatique

COMMENT / MEMORANDUM TO FILE

Document Author:	Yue Hu
Created On:	2016/06/14
C of A:	M&P Sewage CofA
Client:	Greystone Village Inc.
Project Description:	
Reference Number:	1676-AASJT3
Subject:	Source Protection: Screened Out
Notes:	
Notes: This application has	been screened using the Source Protection Information and Policy Search Tool and at the activity is not considered a significant drinking water threat and no source
Notes: This application has it was determined th	been screened using the Source Protection Information and Policy Search Tool and at the activity is not considered a significant drinking water threat and no source





Application for Certificate of Approval of Municipal and Private Sewage Works

Approved

Client Information
Site Information
Project Technical Info Contact
Project Information

Instrument Information/Tracking Supporting Information Checklist Application Fees Fees Tracking JEBR Requirements
JEBR Tracking
JEAA Requirements
Signatures

FA Document
Approved Certificate
Related Documents

APPLICATION SUMMARY

Work Unit: Application Evaluation Section

Status	Approved	Assigned	
IDS Reference #	5071-ANXLCQ	File #	0850
C of A #	3454-APEHFQ	monan perantu irantu menu menu menu menun perantu irantu menu menu menu menu menu menu menu men	
Application Type	New Certificate of Approval		
Client Name	Greystone Village Inc.	Client#	7212-9XRKQB
Client Aliases	The Regional Group		
Site Name	Greystone Village	Site#	4473-A8LM2U
NAICS Code	23721 - Land Subdivision		
Project Name	ToR - Stormwater Outlet to the R	ideau River to Serve Gre	ystone Village Development
Technical Reviewer	Miten Shah		
Assigned	2017/07/18		
Last Action	Approved	Ву	Christina Labarge
Document Links and Comments:	Insert Comments Here		
Attachment Names:			
Information Requests	Please click button>	Initiated by	Client
Supplementary Reviews	Please click button>]		
Overall Ministry Turnaround Time	19	Age [Calendar Days]	27

[Business Days]	
Approvals-only Turnaround Time	19
[Business Days]	

 From:
 Warnock, Charles

 To:
 Shah, Miten (MOECC)

Cc: dkardish@regionalgroup.com; Mike Petepiece; "Justin Gauthier"; White, Joshua

Subject: Draft ECA, Ref # 5071-ANXLCQ - Greystone Village Inc.

Date: July 28, 2017 10:57:13 AM

Hi Mr. Shah, I have reviewed the draft and the comments by Mr. Gauthier and have nothing further to add.

Thank you. Charles

From: Justin Gauthier [mailto:j.gauthier@novatech-eng.com]

Sent: July 27, 2017 2:16 PM

To: Shah, Miten (MOECC) < Miten. Shah@ontario.ca>; Warnock, Charles

<Charles.Warnock@ottawa.ca>

Cc: dkardish@regionalgroup.com; Mike Petepiece < m.petepiece@novatech-eng.com>

Subject: RE: Draft ECA, Ref # 5071-ANXLCQ - Greystone Village Inc.

Importance: High

Hi Miten,

Please find attached our revisions/additional information to the Draft ECA for Transfer of Review (ToR) – ECA application with MOE Ref # 5071-ANXLCQ for Greystone Village Inc., in the City of Ottawa, Ontario.

Thanks in advance.

Regards,

Justin A. Gauthier | B.A.Sc.

Project Manager | Land Development Engineering

NOVATECH Engineers, Planners & Landscape Architects

240 Michael Cowpland Drive, Suite 200, Ottawa, ON, K2M 1P6 | **Tel** 613.254.9643 x217 | **Fax** 613.254.5867 The information contained in this email message is confidential and is for exclusive use of the addressee.

From: Shah, Miten (MOECC) [mailto:Miten.Shah@ontario.ca]

Sent: Wednesday, July 26, 2017 3:07 PM

To: Justin Gauthier < j.gauthier@novatech-eng.com >; Warnock, Charles

<<u>Charles.Warnock@ottawa.ca</u>>

Cc: dkardish@regionalgroup.com; Mike Petepiece < m.petepiece@novatech-eng.com >

Subject: Draft ECA, Ref # 5071-ANXLCQ - Greystone Village Inc.

Good Afternoon,

I have attached **Draft ECA** for Transfer of Review (ToR) —ECA application with MOE **Ref # 5071-ANXLCQ** for Greystone Village Inc., in the City of Ottawa, Ontario.

Please fill in the missing information and provide names of personnel who you wish to "CC" the approved ECA, as it was not mentioned in provided draft.

Please review the draft, and respond with any additional comments you may have. However, this draft has not been reviewed by my supervisor yet and there may be some changes in later stage.

Try to provide your response as soon as possible or by **July 31, 2017**, to continue review of this application.

Should you have any questions, please contact me.

Thank you.

Miten Shah Application Assessment Officer

Environmental Approvals Access & Service Integration Branch, Ministry of the Environment and Climate Change 135 St. Clair Ave. W., 2nd Floor, Toronto, ON, Canada, M4V 1P5 Tel: (416) 212-3679 | Fax: (416) 314-8452

This e-mail originates from the City of Ottawa e-mail system. Any distribution, use or copying of this e-mail or the information it contains by other than the intended recipient(s) is unauthorized. Thank you.

Le présent courriel a été expédié par le système de courriels de la Ville d'Ottawa. Toute distribution, utilisation ou reproduction du courriel ou des renseignements qui s'y trouvent par une personne autre que son destinataire prévu est interdite. Je vous remercie de votre collaboration.



Ministry of the Environment and Climate Change Ministère de l'Environnement et de l'Action en matière de changement climatique

ENVIRONMENTAL COMPLIANCE APPROVAL

NUMBER 3454-APEHFQ Issue Date: July 31, 2017

Greystone Village Inc.
1737 Woodward Drive, 2nd Floor

Ottawa, Ontario K2C 0P9

Site Location: Greystone Village Phase 2 and 3

175 Main Street

City of Ottawa, Ontario

You have applied under section 20.2 of Part II.1 of the <u>Environmental Protection Act</u>, R.S.O. 1990, c. E. 19 (Environmental Protection Act) for approval of:

storm sewers and an associated **stormwater outfall** to be constructed in the City of Ottawa on Block 58, from Station (0+024.35) to Station (0+056.7), and discharging to the Rideau River;

one (1) oil/grit separator (catchment area - 2.7 hectares): - the establishment of an off-line oil/grit separator (model stormceptor 5000 or Equivalent) in the City of Ottawa, for the treatment and disposal of stormwater run-off for all storm events up to and including the 100-year storm event, to provide Enhanced Level water quality protection for a total catchment area of approximately 2.7 hectares, having a sediment storage capacity of 20,940 litres, an oil storage capacity of 3,360 litres, a total holding capacity of 24,710 litres, and a maximum treatment flow rate of 61 litres/second, discharging to Rideau River;

including erosion/sedimentation control measures during construction and all other controls and appurtenances essential for the proper operation of the aforementioned Works;

all in accordance with the submitted supporting documents listed in Schedule "A" forming part of this Approval.

For the purpose of this environmental compliance approval, the following definitions apply:

- 1. "Approval" means this entire document and any schedules attached to it, and the application;
- 2. "Director" means a person appointed by the Minister pursuant to section 5 of the EPA for the

purposes of Part II.1 of the EPA;

- 3. "District Manager" means the District Manager of the appropriate local District Office of the Ministry, where the Works are geographically located;
- 4. "EPA" means the Environmental Protection Act, R.S.O. 1990, c.E.19, as amended;
- 5. "Equivalent" means a substituted oil and grit separator that meets the required quality and performance standards of the approved oil and grit separator;
- 6. "Ministry" means the ministry of the government of Ontario responsible for the EPA and OWRA and includes all officials, employees or other persons acting on its behalf;
- 7. "Owner" means Greystone Village Inc., and includes its successors and assignees;
- 8. "OWRA" means the Ontario Water Resources Act, R.S.O. 1990, c. O.40, as amended;
- 9. "Water Supervisor" means the Water Supervisor of the appropriate local office of the Safe Drinking Water Branch of the Ministry, where the Works are geographically located;
- 10. "Works" means the sewage works described in the Owner's application, and this Approval.

You are hereby notified that this environmental compliance approval is issued to you subject to the terms and conditions outlined below:

TERMS AND CONDITIONS

1. GENERAL CONDITIONS

- 1. The *Owner* shall ensure that any person authorized to carry out work on or operate any aspect of the *Works* is notified of this *Approval* and the conditions herein and shall take all reasonable measures to ensure any such person complies with the same.
- 2. Except as otherwise provided by these Conditions, the *Owner* shall design, build, install, operate and maintain the *Works* in accordance with the description given in this *Approval*, and the application for approval of the *Works*.
- 3. Where there is a conflict between a provision of any document in the schedule referred to in this *Approval* and the conditions of this *Approval*, the conditions in this *Approval* shall take precedence, and where there is a conflict between the documents in the schedule, the document bearing the most recent date shall prevail.
- 4. Where there is a conflict between the documents listed in Schedule 'A' and the application, the

- application shall take precedence unless it is clear that the purpose of the document was to amend the application.
- 5. The conditions of this *Approval* are severable. If any condition of this *Approval*, or the application of any requirement of this *Approval* to any circumstance, is held invalid or unenforceable, the application of such condition to other circumstances and the remainder of this *Approval* shall not be affected thereby.
- 6. The issuance of, and compliance with the conditions of, this *Approval* does not:
 - a. relieve any person of any obligation to comply with any provision of any applicable statute, regulation or other legal requirement, including, but not limited to, the obligation to obtain approval from the local conservation authority/MNR necessary to construct or operate the sewage works; or
 - b. limit in any way the authority of the *Ministry* to require certain steps be taken to require the *Owner* to furnish any further information related to compliance with this *Approval*.

2. EXPIRY OF APPROVAL

- 1. This *Approval* will cease to apply to those parts of the *Work* which have not been constructed within five (5) years of the date of this *Approval*.
- 2. In the event that completion and commissioning of any portion of the *Works* is anticipated to be delayed beyond the specified expiry period, the *Owner* shall submit an application of extension to the expiry period, at least twelve (12) months prior to the end of the period. The application for extension shall include the reason(s) for the delay, whether there is any design change(s) and a review of whether the standards applicable at the time of *Approval* of the *Works* are still applicable at the time of request for extension, to ensure the ongoing protection of the environment.

3. CHANGE OF OWNER

- 1. The *Owner* shall notify the District Manager and the *Director*, in writing, of any of the following changes within thirty (30) days of the change occurring:
 - a. change of Owner;
 - b. change of address of the Owner;
 - c. change of partners where the *Owner* is or at any time becomes a partnership, and a copy of the most recent declaration filed under the <u>Business Names Act</u>, R.S.O. 1990, c.B17 shall be included in the notification to the District Manager; or
 - d. change of name of the corporation where the *Owner* is or at any time becomes a corporation, and a copy of the most current information filed under the <u>Corporations Information Act</u>,

R.S.O. 1990, c. C39 shall be included in the notification to the District Manager.

- 2. In the event of any change in ownership of the *Works*, other than a change to a successor municipality, the *Owner* shall notify in writing the succeeding owner of the existence of this *Approval*, and a copy of such notice shall be forwarded to the District Manager and the *Director*.
- 3. The *Owner* shall ensure that all communications made pursuant to this condition refer to the number at the top of this *Approval*.
- 4. Notwithstanding any other requirements in this *Approval*, upon transfer of the ownership or assumption of the *Works* to a municipality if applicable, any reference to the *District Manager* shall be replaced with the *Water Supervisor*.

4. OPERATION AND MAINTENANCE

- 1. If applicable, any proposed storm sewers or other stormwater conveyance in this *Approval* can be constructed but not operated until the proposed stormwater management facilities in this *Approval* or any other *Approval* that are designed to service the storm sewers or other stormwater conveyance are in operation.
- 2. The *Owner* shall make all necessary investigations, take all necessary steps and obtain all necessary approvals so as to ensure that the physical structure, siting and operations of the *Works* do not constitute a safety or health hazard to the general public.
- 3. The *Owner* shall undertake an inspection of the condition of the *Works*, at least once a year, and undertake any necessary cleaning and maintenance to ensure that sediment, debris and excessive decaying vegetation are removed from the *Works* to prevent the excessive build-up of sediment, oil/grit, debris and/or decaying vegetation, to avoid reduction of the capacity and/or permeability of the *Works*, as applicable. The *Owner* shall also regularly inspect and clean out the inlet to and outlet from the *Works* to ensure that these are not obstructed.
- 4. The *Owner* shall design, construct and operate the *Works* with the objective that the effluent from the *Works* is essentially free of floating and settleable solids and does not contain oil or any other substance in amounts sufficient to create a visible film, sheen, foam or discoloration on the receiving waters.
- 5. The *Owner* shall maintain a logbook to record the results of these inspections and any cleaning and maintenance operations undertaken, and shall keep the logbook at the *Owner's* administration office for inspection by the *Ministry*. The logbook shall include the following:
 - a. the name of the Works: and
 - b. the date and results of each inspection, maintenance and cleaning, including an estimate of the quantity of any materials removed and method of clean-out of the *Works*.

- 6. The *Owner* shall prepare an operations manual prior to the commencement of operation of the *Works* that includes, but is not necessarily limited to, the following information:
 - a. operating and maintenance procedures for routine operation of the Works;
 - b. inspection programs, including frequency of inspection, for the *Works* and the methods or tests employed to detect when maintenance is necessary;
 - c. repair and maintenance programs, including the frequency of repair and maintenance for the *Works*;
 - d. contingency plans and procedures for dealing with potential spills and any other abnormal situations and for notifying the District Manager; and
 - e. procedures for receiving, responding and recording public complaints, including recording any follow-up actions taken.
- 7. The Owner shall maintain the operations manual current and retain a copy at the location of the Works for the operational life of the Works. Upon request, the Owner shall make the manual available to Ministry staff.

5. TEMPORARY EROSION AND SEDIMENT CONTROL

- 1. The *Owner* shall install and maintain temporary sediment and erosion control measures during construction and conduct inspections once every two (2) weeks and after each significant storm event (a significant storm event is defined as a minimum of 25 mm of rain in any 24 hours period). The inspections and maintenance of the temporary sediment and erosion control measures shall continue until they are no longer required and at which time they shall be removed and all disturbed areas reinstated properly.
- 2. The *Owner* shall maintain records of inspections and maintenance which shall be made available for inspection by the *Ministry*, upon request. The record shall include the name of the inspector, date of inspection, and the remedial measures, if any, undertaken to maintain the temporary sediment and erosion control measures.

6. REPORTING

- 1. One (1) week prior to the start-up of the operation of the *Works*, the *Owner* shall notify the District Manager (in writing) of the pending start-up date.
- 2. The *Owner* shall, upon request, make all manuals, plans, records, data, procedures and supporting documentation available to *Ministry* staff.
- 3. The *Owner* shall prepare and submit a performance report to the District Manager on an annual basis, within ninety (90) days following the end of the period being reported upon. The first such report shall cover the first annual period following the commencement of operation of the *Works* and subsequent reports shall be submitted to cover successive annual periods following

thereafter. The reports shall contain, but shall not be limited to, the following information:

- a. a description of any operating problems encountered and corrective actions taken;
- b. a summary of all maintenance carried out on any major structure, equipment, apparatus, mechanism or thing forming part of the *Works*, including an estimate of the quantity of any materials removed from the *Works*:
- c. a summary of any complaints received during the reporting period and any steps taken to address the complaints;
- d. a summary of all spill or abnormal discharge events; and
- e. any other information the District Manager requires from time to time.

Schedule "A"

- 1. <u>Application for Environmental Compliance Approval under M&P Sewage Works,</u> dated May 15, 2017 and received on June 29, 2017, submitted by The Greystone Village Inc.;
- 2. Greystone Village Phase 2 and 3, 175 Main Street, Plan and Profile, Storm Outlet 2 (including Grading, Erosion and Sediment Control) Revision 4, dated May 26, 2017, prepared by Novatech Engineering;
- 3. Greystone Village Phase 2 and 3, 175 Main Street, Site Servicing, stormwater management, Noise, Erosion & Sediment Control design beirf, revised May 26, 2017, prepared by Novatech Engineering;

The reasons for the imposition of these terms and conditions are as follows:

- 1. Condition 1 is imposed to ensure that the *Works* are constructed and operated in the manner in which they were described and upon which approval was granted. This condition is also included to emphasize the precedence of conditions in the *Approval* and the practice that the *Approval* is based on the most current document, if several conflicting documents are submitted for review. Condition 1.6 is included to emphasize that the issuance of this *Approval* does not diminish any other statutory and regulatory obligations to which the *Owner* is subject in the construction, maintenance and operation of the *Works*. The Condition specifically highlights the need to obtain any necessary conservation authority approvals. The Condition also emphasizes the fact that this *Approval* doesn't limit the authority of the *Ministry* to require further information.
- 2. Condition 2 is included to ensure that, when the *Works* are constructed, the *Works* will meet the standards that apply at the time of construction to ensure the ongoing protection of the environment.
- 3. Condition 3 is included to ensure that the *Ministry* records are kept accurate and current with respect to approved *Works* and to ensure that subsequent owners of the *Works* are made aware of the *Approval* and continue to operate the *Works* in compliance with it.
- 4. Condition 4 is included as regular inspection and necessary removal of sediment and excessive decaying vegetation from the *Works* are required to mitigate the impact of sediment, debris and/or decaying vegetation on the treatment capacity of the *Works*. The Condition also ensures that adequate storage is maintained in the *Works* at all times as required by the design. Furthermore, this Condition is included to ensure that the *Works* are operated and maintained to function as designed. Condition 4.1 is included to prevent the operation of stormwater pipes and other conveyance until such time that their required associated stormwater management Works are also constructed.
- 5. Condition 5 is included as installation, regular inspection and maintenance of the temporary sediment and erosion control measures is required to mitigate the impact on the downstream receiving watercourse during construction until they are no longer required.
- 6. Condition 6 is included to provide a performance record for future references, to ensure that the *Ministry* is made aware of problems as they arise, and to provide a compliance record for all the terms and conditions outlined in this *Approval*, so that the *Ministry* can work with the *Owner* in resolving any problems in a timely manner.

In accordance with Section 139 of the Environmental Protection Act, you may by written Notice served upon me and the Environmental Review Tribunal within 15 days after receipt of this Notice, require a hearing by the Tribunal. Section 142 of the Environmental Protection Act provides that the Notice requiring the hearing shall state:

- a. The portions of the environmental compliance approval or each term or condition in the environmental compliance approval in respect of which the hearing is required, and;
- b. The grounds on which you intend to rely at the hearing in relation to each portion appealed.

The Notice should also include:

- 1. The name of the appellant;
- 2. The address of the appellant;
- 3. The environmental compliance approval number;
- 4. The date of the environmental compliance approval;
- 5. The name of the Director, and;
- 6. The municipality or municipalities within which the project is to be engaged in.

And the Notice should be signed and dated by the appellant.

This Notice must be served upon:

The Secretary*
Environmental Review Tribunal
655 Bay Street, Suite 1500
Toronto, Ontario
M5G 1E5

AND

The Director appointed for the purposes of Part II.1 of the Environmental Protection Act Ministry of the Environment and Climate Change 135 St. Clair Avenue West, 1st Floor Toronto, Ontario M4V 1P5

* Further information on the Environmental Review Tribunal's requirements for an appeal can be obtained directly from the Tribunal at: Tel: (416) 212-6349, Fax: (416) 326-5370 or www.ert.gov.on.ca

The above noted activity is approved under s. 20.3 of Part II.1 of the Environmental Protection Act.

DATED AT TORONTO this 31st day of July, 2017

Christina Labarge, P.Eng.

Director

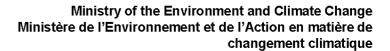
appointed for the purposes of Part II.1 of the

C. Labaye

Environmental Protection Act

MS/

c: District Manager, MOECC Ottawa office
 Justin Gauthier, Project Manager, Novatech Engineering
 City Clerk, City of Ottawa (File No. D07-16-15-0001)
 Joshua White, P.Eng., Senior Engineer, Development Review, City of Ottawa
 Linda Carkner, Program Manager, Row Unit, City of Ottawa





COMMENT / MEMORANDUM TO FILE

Document Author:	Miten Shah
Created On:	2017/07/18
C of A:	M&P Sewage CofA
Client:	Greystone Village Inc.
Project Description:	
Reference Number:	5071-ANXLCQ
Subject:	Source PRotection: Screened Out

Notes:

This application has been screened using the Source Protection Information and Policy Search Tool and it was determined that the activity is not considered a significant drinking water threat and no source protection policies apply.

Source Profestical

Source Protection Area Name Latt	tude Longitude UTM/Zone Easting Northing
Rideau Valley 45.40	09098 -75.675802 18 447116.83 5028619.7
Intake Protection Zones(s):	No
Wellhead Protection Area (WHPA) zone(s):	No
Groundwater Under Direct Influence of surface water (GUDI)/WHP	A-E. No
Issues Contributing Areas (ICA):	No
Significant Groundwater Recharge Area:	No
Highly Vulnerable Aquifer:	Yes Score: 6
Event Based Areas (EBAs)	No
Quantity Protection Zone (WHPA Q1):	No
SWPIA source water data version:	June 2, 2016

Primary Screening

Has the location or addre	ss for this site been confirme	d in the	¥-
Source Water Protection I	nformation Atlas (SWPIA)?		Yes
Date Confirmed			2017/06/19
Confirmed By:			Shannon Williams
* Ic thic erroaning accord	ciated with a new or increase:	1 PTTW /i a laveliidae	
renewals) at this site?	Juica will a liew of increase.	in the tro, exercises	

	Water Quality Water Quantity
	TEMINT MINITED FEMINITATION
Does this site have the potential for a significant drinking water threat?	N/m
Does no sections are horamento, a significant consent water ansat:	\$\$\$\$\$\$\$\$\$\$\$\$\$\$########################
	O Ma
Does this site have the potential for a moderate or low drinking water threat	P INO INO

Secondary Screening is not required.

Document Links and Comments:	Insert Comments Here	
Attachment Names:		v



Ministry of the Environment and Climate Change Ministère de l'Environnement et de l'Action en matière de changement climatique

Application for Certificate of Approval of Municipal and Private Sewage Works

Approved

Client Information
Site Information
Project Technical Info Contact
Project Information

Instrument Information/Tracking Supporting Information Checklist Application Fees Fees Tracking

EBR Requirements EBR Tracking EAA Requirements Signatures FA Document Approved Certificate Related Documents

APPLICATION SUMMARY

Work Unit: Application Assessment Unit

Status	Approved	Assigned	
IDS Reference #	5941-ANKJWM	File#	0740
C of A #	0292-AP6PWR		
Application Type	New Certificate of Approval		
Client Name	Greystone Village Inc.	Client#	7212-9XRKQB
Client Aliases	The Regional Group		
Site Name	Greystone Village	Site#	4473-A8LM2U
NAICS Code	23611 - Residential Building Con	struction	
Project Name	ToR-Sanitary and Stormwater Co Greystone Village Phases 2 & 3 I		ne Public ROW Roadways of the
Technical Reviewer	Shannon Williams		
Assigned	2017/06/30		
Last Action	Approved	Ву	Christina Labarge
Document Links and Comments:	Insert Comments Here		
Attachment Names:			
Information Requests	Please click button>	Initiated by	Client
Supplementary Reviews	Please click button>		
Overall Ministry	13	Age	20

Turnaround Time [Business Days]	[Calendar Days]	
Approvals-only Turnaround Time [Business Days]	13	



Ministry of the Environment and Climate Change Ministère de l'Environnement et de l'Action en matière de changement climatique

COMMENT / MEMORANDUM TO FILE

Document Author:	Vivian Tsapas
Created On:	2017/07/12
C of A:	M&P Sewage CofA
Client:	Greystone Village Inc.
Project Description:	
Reference Number:	5941-ANKJWM
Subject:	ToR New Agreement
[v=v=v=v=v=v=v=v=v=v=v=v=v=v=v=v=v=v=v=	

Notes:

This application is the first ECA to be drafted with the new terms and conditions under the new ToR agreement signed by the City of Ottawa. The Letter of Recommendation was not prepared as per the new agreement because the City was under the impression we would approve the ECA under the old agreement. Due to timing for the City of Ottawa, the signing Director has agreed to accept the current Letter of Recommendation that was submitted and approve the ECA with the new terms and conditions as per the new agreement (see e-mail). The Letter of Recommendation was not included in the list under Schedule "A" of the approval for this reason.

XIXIXIXIXIXIXIXIX	Document Links and Comments:	Insert Comments Here
XIXIXIXIXIX	Attachment Names:	RE ECA Transfer of Review Reference #5131-ANCLCR #5941-ANKJWM - Greystone Village Phase 2&3 Subdivision.msg

From: Labarge, Christina (MOECC)
To: Tsapas, Vivian (MOECC)

Cc: Jankovic, Sanja (MOECC); Williams, Shannon (MOECC)

Subject: RE: ECA Transfer of Review Reference #5131-ANCLCR/#5941-ANKJWM - Greystone Village Phase 2&3

Subdivision

Date: July 12, 2017 9:58:06 AM

Attachments: image001.png image002.jpg

Thanks Vivian!

Christina Labarge, P.Eng.

Supervisor, Application Review Unit

Environmental Approvals Access and Service Integration Branch, Ontario Ministry of the Environment and Climate Change 135 St. Clair Avenue West, 1st Floor, Toronto, Ontario, Canada M4V 1P5 Tel: (416)314-8172 • Fax: (416)314-8452 • Email: christina.labarge@ontario.ca



From: Tsapas, Vivian (MOECC) Sent: July 12, 2017 9:56 AM To: Labarge, Christina (MOECC)

Cc: Jankovic, Sanja (MOECC); Williams, Shannon (MOECC)

Subject: RE: ECA Transfer of Review Reference #5131-ANCLCR/#5941-ANKJWM - Greystone Village

Phase 2&3 Subdivision

Hi Christina,

I'm reviewing the drafts Shannon prepared right now. I spoke to the consultant yesterday and asked for the revised Letter of Recommendation (under the new agreement), that's probably why he's calling you.

As discussed yesterday, we will proceed with the existing letter of recommendation and prepare the approval with the new terms and conditions.

I just spoke to Justin and gave him an update.

Thanks

From: Labarge, Christina (MOECC)

Sent: July-12-17 9:46 AM

To: Tsapas, Vivian (MOECC); Williams, Shannon (MOECC) **Cc:** Jankovic, Sanja (MOECC); Labarge, Christina (MOECC)

Subject: FW: ECA Transfer of Review Reference #5131-ANCLCR/#5941-ANKJWM - Greystone Village

Phase 2&3 Subdivision **Importance:** High

I see in IDS that both of these ToR files are currently under review. Could I get an idea of when they may land on my desk (before I respond to Mr. Gauthier)? Thanks!

Christina Labarge, P.Eng.

Supervisor, Application Review Unit

Environmental Approvals Access and Service Integration Branch, Ontario Ministry of the Environment and Climate Change 135 St. Clair Avenue West, 1st Floor, Toronto, Ontario, Canada M4V 1P5 Tel: (416)314-8172 • Fax: (416)314-8452 • Email: christina.labarge@ontario.ca



From: Justin Gauthier [mailto:j.gauthier@novatech-eng.com]

Sent: July 10, 2017 2:37 PM **To:** Labarge, Christina (MOECC)

Subject: RE: ECA Transfer of Review Reference #5131-ANCLCR/#5941-ANKJWM - Greystone Village

Phase 2&3 Subdivision **Importance:** High

Hi Christina,

Further to my voicemail, could you please give me a call as soon as possible to discuss.

Thanks in advance.

Regards,

Justin A. Gauthier | B.A.Sc.

Project Manager | Land Development Engineering

NOVATECH Engineers, Planners & Landscape Architects

240 Michael Cowpland Drive, Suite 200, Ottawa, ON, K2M 1P6 | **Tel** 613.254.9643 x217 | **Fax** 613.254.5867 The information contained in this email message is confidential and is for exclusive use of the addressee.



Ministry of the Environment and Climate Change Ministère de l'Environnement et de l'Action en matière de changement climatique

ENVIRONMENTAL COMPLIANCE APPROVAL

NUMBER 0292-AP6PWR Issue Date: July 12, 2017

Greystone Village Inc. 1737 Woodward Drive, Unit 2 Ottawa, Ontario K2C 0P9

Site Location: Greystone Village, Phase 2 and 3

175 Main Street

City of Ottawa, Ontario

You have applied under section 20.2 of Part II.1 of the <u>Environmental Protection Act</u>, R.S.O. 1990, c. E. 19 (Environmental Protection Act) for approval of:

storm and sanitary sewers to be constructed in the City of Ottawa, as follows:

- sanitary sewers on Oblates Avenue (from Station 60+007.53 to Station 60+373.35), Scholastics Drive (from Station 10+0075 to Station 10+195.89), Deschatelets Avenue (from Station 70+000 to Station 70+132), and Block 58 (from Station 0+002 to Station 0+048.5); and
- storm sewers on Oblates Avenue (from Station 60+007.53 to Station 60+373.35), Scholastics Drive (from Station 10+0075 to Station 10+195.89), and Deschatelets Avenue (from Station 70+000 to Station 70+132);

all in accordance with the submitted application and supporting documents listed in Schedule "A" forming part of this Approval.

For the purpose of this environmental compliance approval, the following definitions apply:

- 1. "Approval" means this entire document and any schedules attached to it, and the application;
- 2. "Director" means a person appointed by the Minister pursuant to section 5 of the EPA for the purposes of Part II.1 of the EPA;
- 3. "District Manager" means the District Manager of the appropriate local District Office of the

Ministry, where the Works are geographically located;

- 4. "EPA" means the Environmental Protection Act, R.S.O. 1990, c.E.19, as amended;
- 5. "Ministry" means the ministry of the government of Ontario responsible for the EPA and OWRA and includes all officials, employees or other persons acting on its behalf;
- 6. "Owner" means Greystone Village Inc., and includes their successors and assignees;
- 7. "OWRA" means the Ontario Water Resources Act, R.S.O. 1990, c. O.40, as amended;
- 8. "Works" means the sewage works described in the Owner's application, and this Approval;
- 9. "Professional Engineer" means a person entitled to practice as a Professional Engineer in the Province of Ontario under a licence issued under the Professional Engineers Act.

You are hereby notified that this environmental compliance approval is issued to you subject to the terms and conditions outlined below:

TERMS AND CONDITIONS

1. GENERAL CONDITIONS

- 1. The Owner shall ensure that any person authorized to carry out work on or operate any aspect of the Works is notified of this Approval and the conditions herein and shall take all reasonable measures to ensure any such person complies with the same.
- 2. Except as otherwise provided by these Conditions, the Owner shall design, build, install, operate and maintain the Works in accordance with the description given in this Approval, and the application for approval of the Works.
- 3. Where there is a conflict between a provision of any document in the schedule referred to in this Approval and the conditions of this Approval, the conditions in this Approval shall take precedence, and where there is a conflict between the documents in the schedule, the document bearing the most recent date shall prevail.
- 4. Where there is a conflict between the documents listed in Schedule 'A' and the application, the application shall take precedence unless it is clear that the purpose of the document was to amend the application.
- 5. The conditions of this Approval are severable. If any condition of this Approval, or the application of any requirement of this Approval to any circumstance, is held invalid or unenforceable, the application of such condition to other circumstances and the remainder of this

Approval shall not be affected thereby.

- 6. The issuance of, and compliance with the conditions of, this Approval does not:
 - a. relieve any person of any obligation to comply with any provision of any applicable statute, regulation or other legal requirement, including, but not limited to, the obligation to obtain approval from the local conservation authority/MNR necessary to construct or operate the sewage works; or
 - b. limit in any way the authority of the Ministry to require certain steps be taken to require the Owner to furnish any further information related to compliance with this Approval.

2. EXPIRY OF APPROVAL

- 1. This Approval will cease to apply to those parts of the Work which have not been constructed within five (5) years of the date of this Approval.
- 2. In the event that completion and commissioning of any portion of the Works is anticipated to be delayed beyond the specified expiry period, the Owner shall submit an application of extension to the expiry period, at least twelve (12) months prior to the end of the period. The application for extension shall include the reason(s) for the delay, whether there is any design change(s) and a review of whether the standards applicable at the time of Approval of the Works are still applicable at the time of request for extension, to ensure the ongoing protection of the environment.

3. CHANGE OF OWNER

- 1. The Owner shall notify the District Manager and the Director, in writing, of any of the following changes within thirty (30) days of the change occurring:
 - a. change of Owner;
 - b. change of address of the Owner;
 - c. change of partners where the Owner is or at any time becomes a partnership, and a copy of the most recent declaration filed under the <u>Business Names Act</u>, R.S.O. 1990, c.B17 shall be included in the notification to the <u>District Manager</u>; or
 - d. change of name of the corporation where the Owner is or at any time becomes a corporation, and a copy of the most current information filed under the <u>Corporations Information Act</u>,
 R.S.O. 1990, c. C39 shall be included in the notification to the <u>District Manager</u>.
- 2. In the event of any change in ownership of the Works, other than a change to a successor municipality, the Owner shall notify in writing the succeeding owner of the existence of this Approval, and a copy of such notice shall be forwarded to the District Manager and the Director.

- 3. The Owner shall ensure that all communications made pursuant to this condition refer to the number at the top of this Approval.
- 4. Notwithstanding any other requirements in this Approval, upon transfer of the ownership or assumption of the Works to a municipality if applicable, any reference to the District Manager shall be replaced with the Water Supervisor.

4. OPERATION AND MAINTENANCE

1. If applicable, any proposed storm sewers or other stormwater conveyance in this Approval can be constructed but not operated until the proposed stormwater management facilities in this Approval or any other Approval that are designed to service the storm sewers or other stormwater conveyance are in operation.

Schedule "A"

1.	Application for Environmental Compliance Approval for Municipal and Private Sewage Wo	rks,
	dated May 17, 2017 and received on June 14, 2017, submitted by Greystone Village Inc.	

The reasons for the imposition of these terms and conditions are as follows:

- 1. Condition 1 is imposed to ensure that the Works are constructed and operated in the manner in which they were described and upon which approval was granted. This condition is also included to emphasize the precedence of conditions in the Approval and the practice that the Approval is based on the most current document, if several conflicting documents are submitted for review. Condition 1.6 is included to emphasize that the issuance of this Approval does not diminish any other statutory and regulatory obligations to which the Owner is subject in the construction, maintenance and operation of the Works. The Condition specifically highlights the need to obtain any necessary conservation authority approvals. The Condition also emphasizes the fact that this Approval doesn't limit the authority of the Ministry to require further information.
- 2. Condition 2 is included to ensure that, when the Works are constructed, the Works will meet the standards that apply at the time of construction to ensure the ongoing protection of the environment.
- 3. Condition 3 is included to ensure that the Ministry records are kept accurate and current with respect to approved Works and to ensure that subsequent owners of the Works are made aware of the Approval and continue to operate the Works in compliance with it.
- 4. Condition 4 is included to prevent the operation of stormwater pipes and other conveyance until such time that their required associated stormwater management Works are also constructed.

In accordance with Section 139 of the Environmental Protection Act, you may by written Notice served upon me and the Environmental Review Tribunal within 15 days after receipt of this Notice, require a hearing by the Tribunal. Section 142 of the Environmental Protection Act provides that the Notice requiring the hearing shall state:

- a. The portions of the environmental compliance approval or each term or condition in the environmental compliance approval in respect of which the hearing is required, and;
- b. The grounds on which you intend to rely at the hearing in relation to each portion appealed.

The Notice should also include:

- 1. The name of the appellant;
- 2. The address of the appellant;
- 3. The environmental compliance approval number;
- 4. The date of the environmental compliance approval;
- 5. The name of the Director, and;
- 6. The municipality or municipalities within which the project is to be engaged in.

And the Notice should be signed and dated by the appellant.

This Notice must be served upon:

The Secretary*
Environmental Review Tribunal
655 Bay Street, Suite 1500
Toronto, Ontario

<u>AND</u>

The Director appointed for the purposes of Part II.1 of the Environmental Protection Act Ministry of the Environment and Climate Change 135 St. Clair Avenue West, 1st Floor M5G 1E5 Toronto, Ontario M4V 1P5

* Further information on the Environmental Review Tribunal's requirements for an appeal can be obtained directly from the Tribunal at: Tel: (416) 212-6349, Fax: (416) 326-5370 or www.ert.gov.on.ca

The above noted activity is approved under s.20.3 of Part II.1 of the Environmental Protection Act.

DATED AT TORONTO this 12th day of July, 2017

Christina Labarge, P.Eng.

Director

appointed for the purposes of Part II.1 of the

C. Labaye

Environmental Protection Act

SW/

c: District Manager, MOECC Ottawa District Office
 City Clerk, City of Ottawa (File No. D07-16-15-0001)
 Justin Gauthier, Project Manager, Novatech Engineering
 Joshua White, P.Eng., Senior Engineer, Development Review, City of Ottawa
 Linda Carkner, Program Manager, ROW Unit, City of Ottawa



Document Author:

Created On:

C of A:

Ministry of the Environment and Climate Change Ministère de l'Environnement et de l'Action en matière de changement climatique

COMMENT / MEMORANDUM TO FILE

Shannon Williams

M&P Sewage CofA

2017/06/22

, UI A.	Mixing Dewage Colin			
lient:	Greystone Village Inc.			
Project Description:				************************
Reference Number:	5941-ANKJWM	***************************************	***************************************	IAARAAARAAARAAARAAARAAARAAARAAARAAARAAA
Subject:	Source Protection: Screened C)ut		
lotes:				
This application has	s been screened using the	Source Protection In	formation and Poli	cy Search
Γool and it was det	ermined that the activity i	s not considered a si	gnificant drinking w	ater threa
and no source prot	ection policies apply			
Source P	rotection Area Name	Latitude Longitude	UTM Zone Easting	Northing
Rideau Valley		45.409098 -75.675802		5028619.71
racea vancy		10.100000		0020010.71
Intake Protection Zonesi	(A)			~~~~~~~~~~~~~~~~~~~~~~~~~~~~~~~~~~~~~~~
make Froiestion Zonesi	(3).	No		
Wellhead Protection Are	ea (WHPA) zone(s):			
***************************************	a (11111) y 20110(0).	No		
Groundwater Under Dire	ect Influence of surface water (GUI	DI)/WHPA-E:		
		No		
Issues Contributing Area	as (ICA):	No		
Significant Groundwater	Recharge Area:			
		No		
Highly Vulnerable Aquife	er:			
		Yes	Score: 6	
Event Based Areas (EBA	4s):	No		
Quantity Protection Zone	e (WHPA Q1):			
		No		
SWPIA source water dat	ta version:	June 2,	2016	
Document Links and	Insert Comments Here			
Comments:			****	***************************************
Attachment Names:			000000000000000000000000000000000000000	

X Ex	



Ministry of the Environment and Climate Change Ministère de l'Environnement et de l'Action en matière de changement climatique

Application for Certificate of Approval of Municipal and Private Sewage Works

Approved

Client Information
Site Information
Project Technical Info Contact
Project Information

Instrument Information/Tracking Supporting Information Checklist Application Fees Fees Tracking EBR Requirements EBR Tracking EAA Requirements Signatures FA Document Approved Certificate Related Documents

APPLICATION SUMMARY

Work Unit: Application Assessment Unit

Status	Approved	Assigned	
IDS Reference #	5131-ANCLCR	File#	0769
C of A #	6075-AP5QFK		
Application Type	New Certificate of Approval		
Client Name	Greystone Village Inc.	Client#	7212-9XRKQB
Client Aliases	The Regional Group		
Site Name	Greystone Village	Site #	4473-A8LM2U
NAICS Code	23611 - Residential Building Co	nstruction	
Project Name	ToR-Sanitary and Stormwater Collection System within the Private Laneways and Blocks of the Greystone Village Phases 2 & 3 Development		
Technical Reviewer	Shannon Williams		
Assigned	2017/06/19		
Last Action	Approved	Ву	Christina Labarge
Document Links and Comments:	Insert Comments Here		
Attachment Names:			
Information Requests	Please click button>	Initiated by	Client
Supplementary Reviews	Please click button>		
Overall Ministry	18	Age	27

Turnaround Time [Business Days]	[Calendar Days]	
Approvals-only Turnaround Time [Business Days]	18	



Ministry of the Environment and Climate Change Ministère de l'Environnement et de l'Action en matière de changement climatique

ENVIRONMENTAL COMPLIANCE APPROVAL

NUMBER 6075-AP5QFK Issue Date: July 12, 2017

Greystone Village Inc. 1737 Woodward Drive, Unit 2 Ottawa, Ontario K2C 0P9

Site Location: Greystone Village, Phase 2 and 3

175 Main Street

City of Ottawa, Ontario

You have applied under section 20.2 of Part II.1 of the <u>Environmental Protection Act</u>, R.S.O. 1990, c. E. 19 (Environmental Protection Act) for approval of:

storm and sanitary sewers to be constructed in the City of Ottawa, on Parish Private (from Station 80+0073.77 to Station 80+175, and from Station 90+000 to Station 90+71.07), and Sanctuary Private (from Station 10+009.73 to Station 10+075.05, and from Station 80+175 to 80+237);

all in accordance with the submitted application and supporting documents listed in Schedule "A" forming part of this Approval.

For the purpose of this environmental compliance approval, the following definitions apply:

- 1. "Approval" means this entire document and any schedules attached to it, and the application;
- 2. "Director" means a person appointed by the Minister pursuant to section 5 of the EPA for the purposes of Part II.1 of the EPA;
- 3. "District Manager" means the District Manager of the appropriate local District Office of the Ministry, where the Works are geographically located;
- 4. "EPA" means the Environmental Protection Act, R.S.O. 1990, c.E.19, as amended;
- 5. "Ministry" means the ministry of the government of Ontario responsible for the EPA and OWRA and includes all officials, employees or other persons acting on its behalf;

- 6. "Owner" means Greystone Village Inc., and includes their successors and assignees;
- 7. "OWRA" means the Ontario Water Resources Act, R.S.O. 1990, c. O.40, as amended;
- 8. "Works" means the sewage works described in the Owner's application, and this Approval; and
- 9. "Professional Engineer" means a person entitled to practice as a Professional Engineer in the Province of Ontario under a licence issued under the Professional Engineers Act.

You are hereby notified that this environmental compliance approval is issued to you subject to the terms and conditions outlined below:

TERMS AND CONDITIONS

1. GENERAL CONDITIONS

- 1. The Owner shall ensure that any person authorized to carry out work on or operate any aspect of the Works is notified of this Approval and the conditions herein and shall take all reasonable measures to ensure any such person complies with the same.
- 2. Except as otherwise provided by these Conditions, the Owner shall design, build, install, operate and maintain the Works in accordance with the description given in this Approval, and the application for approval of the Works.
- 3. Where there is a conflict between a provision of any document in the schedule referred to in this Approval and the conditions of this Approval, the conditions in this Approval shall take precedence, and where there is a conflict between the documents in the schedule, the document bearing the most recent date shall prevail.
- 4. Where there is a conflict between the documents listed in Schedule 'A' and the application, the application shall take precedence unless it is clear that the purpose of the document was to amend the application.
- 5. The conditions of this Approval are severable. If any condition of this Approval, or the application of any requirement of this Approval to any circumstance, is held invalid or unenforceable, the application of such condition to other circumstances and the remainder of this Approval shall not be affected thereby
- 6. The issuance of, and compliance with the conditions of, this Approval does not:
 - a. relieve any person of any obligation to comply with any provision of any applicable statute, regulation or other legal requirement, including, but not limited to, the obligation to obtain approval from the local conservation authority/MNR necessary to construct or operate the

sewage works; or

b. limit in any way the authority of the Ministry to require certain steps be taken to require the Owner to furnish any further information related to compliance with this Approval.

2. EXPIRY OF APPROVAL

- 1. This Approval will cease to apply to those parts of the Work which have not been constructed within five (5) years of the date of this Approval.
- 2. In the event that completion and commissioning of any portion of the Works is anticipated to be delayed beyond the specified expiry period, the Owner shall submit an application of extension to the expiry period, at least twelve (12) months prior to the end of the period. The application for extension shall include the reason(s) for the delay, whether there is any design change(s) and a review of whether the standards applicable at the time of Approval of the Works are still applicable at the time of request for extension, to ensure the ongoing protection of the environment.

3. CHANGE OF OWNER

- 1. The Owner shall notify the District Manager and the Director, in writing, of any of the following changes within thirty (30) days of the change occurring:
 - a. change of Owner;
 - b. change of address of the Owner;
 - c. change of partners where the Owner is or at any time becomes a partnership, and a copy of the most recent declaration filed under the <u>Business Names Act</u>, R.S.O. 1990, c.B17 shall be included in the notification to the <u>District Manager</u>; or
 - d. change of name of the corporation where the Owner is or at any time becomes a corporation, and a copy of the most current information filed under the <u>Corporations Information Act</u>, R.S.O. 1990, c. C39 shall be included in the notification to the <u>District Manager</u>.
- 2. In the event of any change in ownership of the Works, other than a change to a successor municipality, the Owner shall notify in writing the succeeding owner of the existence of this Approval, and a copy of such notice shall be forwarded to the District Manager and the Director.
- 3. The Owner shall ensure that all communications made pursuant to this condition refer to the number at the top of this Approval.
- 4. Notwithstanding any other requirements in this Approval, upon transfer of the ownership or assumption of the Works to a municipality if applicable, any reference to the District Manager shall be replaced with the Water Supervisor.

4. OPERATION AND MAINTENANCE

1. If applicable, any proposed storm sewers or other stormwater conveyance in this Approval can be constructed but not operated until the proposed stormwater management facilities in this Approval or any other Approval that are designed to service the storm sewers or other stormwater conveyance are in operation.

Schedule "A"

1.	Application for Environmental Compliance Approval for Municipal and Private Sewage Works, dated May 17, 2017 and received on June 14, 2017, submitted by Greystone Village Inc.

The reasons for the imposition of these terms and conditions are as follows:

- 1. Condition 1 is imposed to ensure that the Works are constructed and operated in the manner in which they were described and upon which approval was granted. This condition is also included to emphasize the precedence of conditions in the Approval and the practice that the Approval is based on the most current document, if several conflicting documents are submitted for review. Condition 1.6 is included to emphasize that the issuance of this Approval does not diminish any other statutory and regulatory obligations to which the Owner is subject in the construction, maintenance and operation of the Works. The Condition specifically highlights the need to obtain any necessary conservation authority approvals. The Condition also emphasizes the fact that this Approval doesn't limit the authority of the Ministry to require further information.
- 2. Condition 2 is included to ensure that, when the Works are constructed, the Works will meet the standards that apply at the time of construction to ensure the ongoing protection of the environment.
- 3. Condition 3 is included to ensure that the Ministry records are kept accurate and current with respect to approved Works and to ensure that subsequent owners of the Works are made aware of the Approval and continue to operate the Works in compliance with it.
- 4. Condition 4 is included to prevent the operation of stormwater pipes and other conveyance until such time that their required associated stormwater management Works are also constructed.

In accordance with Section 139 of the Environmental Protection Act, you may by written Notice served upon me and the Environmental Review Tribunal within 15 days after receipt of this Notice, require a hearing by the Tribunal. Section 142 of the Environmental Protection Act provides that the Notice requiring the hearing shall state:

- a. The portions of the environmental compliance approval or each term or condition in the environmental compliance approval in respect of which the hearing is required, and;
- b. The grounds on which you intend to rely at the hearing in relation to each portion appealed.

The Notice should also include:

- 1. The name of the appellant;
- 2. The address of the appellant;
- 3. The environmental compliance approval number;
- 4. The date of the environmental compliance approval;
- 5. The name of the Director, and;
- 6. The municipality or municipalities within which the project is to be engaged in.

And the Notice should be signed and dated by the appellant.

This Notice must be served upon:

The Secretary*
Environmental Review Tribunal
655 Bay Street, Suite 1500
Toronto, Ontario

AND

The Director appointed for the purposes of Part II.1 of the Environmental Protection Act Ministry of the Environment and Climate Change 135 St. Clair Avenue West, 1st Floor M5G 1E5 Toronto, Ontario M4V 1P5

* Further information on the Environmental Review Tribunal's requirements for an appeal can be obtained directly from the Tribunal at: Tel: (416) 212-6349, Fax: (416) 326-5370 or www.ert.gov.on.ca

The above noted activity is approved under s.20.3 of Part II.1 of the Environmental Protection Act.

DATED AT TORONTO this 12th day of July, 2017

Christina Labarge, P.Eng.

Director

appointed for the purposes of Part II.1 of the Environmental Protection Act

C. Labaye

SW/

c: District Manager, MOECC Ottawa District Office City Clerk, City of Ottawa (File No. D07-16-15-0001) Justin Gauthier, Project Manager, Novatech Engineering Joshua White, P.Eng., Senior Engineer, Development Review, City of Ottawa Linda Carkner, Program Manager, ROW Unit, City of Ottawa



Ministry of the Environment and Climate Change Ministère de l'Environnement et de l'Action en matière de changement climatique

Application for Certificate of Approval of Municipal and Private Sewage Works

Approved

Client Information
Site Information
Project Technical Info Contact
Project Information

Instrument Information/Tracking Supporting Information Checklist Application Fees Fees Tracking

EBR Requirements
EBR Tracking
EAA Requirements
Signatures

FA Document Approved Certificate Related Documents

APPLICATION SUMMARY

Work Unit: Registration/Application Assessment

Status	Approved	Assigned	
IDS Reference #	8514-A8LM3F	File#	0354
C of A #	8946-ACUP7W	Existing C of A #s	4082-AAZQ6P
Application Type	Amended CofA		
Client Name	Greystone Village Inc.	Client#	7212-9XRKQB
Client Aliases			
Site Name	175 Main Street	Site #	5695-9XRKS9
NAICS Code			
Project Name	Storm Sewers and Vortech U	Init serving Greystone Villa	ge Inc.
Technical Reviewer	Toktam Nikfarjam		
Assigned	2016/07/20		
Last Action	Approved	Ву	Gregory Zimmer
Document Links and Comments:	Insert Comments Here		
Attachment Names:			
Information Requests	Please click button>	Initiated by	Client
Supplementary Reviews	Please click button>]		
Age	138 days		

From: <u>Justin Gauthier</u>

 To:
 Nikfariam, Toktam (MOECC)

 Subject:
 RE: Draft ECA, 8514- A8LM3F

 Date:
 August 16, 2016 3:46:24 PM

Importance: High

Hi Toktam,

Thanks for the draft of the proposed ECA for Greystone Village. We have reviewed it and have the following comments:

- This ECA should refer to Phase I only (occurrence in 1st paragraph and any other);
- For point 5 (Monitoring and Reporting), please replace with the following:
 - "(1) The Owner shall carry out a monitoring program for the inspection and maintenance of the Works as outline in this Approval and shall make the information available to the Ministry staff upon request. The monitoring program shall consist of annul maintenance logs listing the depth of sediment in the oil and grit separator and shall note the date of each inspection, maintenance and cleaning including an estimate of the quantity of materials removed, and maintenance operations undertaken.";
- For point 7 (Record Keeping), please add monitoring to the list of "operation and maintenance" to have "operation, maintenance and monitoring".

In response to the oil and grit separator issue, yes, the proposed V11000 unit for the Outlet#1 will provide Enhanced Level of treatment for the whole catchment areas discharging to it (refer to Contech backup info in Appendix A of the Site Servicing Brief).

Also, could you please give me an update on when we can expect it to be approved and please send me a PDF once it is.

Thanks in advance.

Regards,

Justin A. Gauthier | B.A.Sc., E.I.T.

NOVATECH Engineers, Planners & Landscape Architects

200-240 Michael Cowpland Drive, Ottawa, ON K2M 1P6 | **Tel** 613.254.9643 x217 | **Fax** 613.254.5867 The information contained in this email message is confidential and is for exclusive use of the addressee.

From: Nikfarjam, Toktam (MOECC) [mailto:Toktam.Nikfarjam@ontario.ca]

Sent: Monday, August 15, 2016 3:51 PM

To: Justin Gauthier < j.gauthier@novatech-eng.com>

Cc: Primeau, Charlie (MOECC) < Charlie. Primeau@ontario.ca>

Subject: Draft ECA, 8514- A8LM3F

Good afternoon Justin,

Please find attached a draft of the proposed ECA, review it carefully, provide missing information, if any, and let me know for any comments. Also, since our manual (MOECC SWMP Manual, 2003) suggests the oil and grit separator for the catchment areas less than 2 ha, please confirm that the proposed oil and grit separator for the Outlet#1 will provide **Enhanced Level** of treatment for the whole catchment areas discharging to it.

Thanks,

Toktam Nikfarjam

Review Engineer Assistant, Application Review Unit

Environmental Approvals Access and Service Integration Branch Ontario Ministry of Environment and Climate Change 135 St. Clair Avenue West, Floor 2 Toronto, ON

Email: toktam.nikfariam@ontario.ca

From: <u>Justin Gauthier</u>

To: Nikfarjam, Toktam (MOECC)

Cc: <u>Primeau, Charlie (MOECC); Bryan Orendorff</u>
Subject: RE: Information Request, 8514-A8LM3F

 Date:
 August 15, 2016 1:45:51 PM

 Attachments:
 0784-AASJDD CertIssue.pdf

 1676 AASJDD CertIssue.pdf

1676-AASJT3 CertIssue.pdf

Importance: High

Hi Toktam.

See below in <u>red</u> for responses in regards to the direct submission (MOE Ref.#8514-A8LM3F) for the STM Outlet #1. Could you please provide me with an estimated time for the issuance of this ECA, it would be greatly appreciated. Thanks in advance.

Don't hesitate to contact me if you have any additional questions or require anything further.

Regards,

Justin A. Gauthier | B.A.Sc., E.I.T.

NOVATECH Engineers, Planners & Landscape Architects

200-240 Michael Cowpland Drive, Ottawa, ON K2M 1P6 | **Tel** 613.254.9643 x217 | **Fax** 613.254.5867 The information contained in this email message is confidential and is for exclusive use of the addressee.

From: Nikfarjam, Toktam (MOECC) [mailto:Toktam.Nikfarjam@ontario.ca]

Sent: Monday, August 15, 2016 10:01 AM

To: Justin Gauthier < j.gauthier@novatech-eng.com>

Cc: Primeau, Charlie (MOECC) < Charlie. Primeau@ontario.ca>

Subject: Information Request, 8514-A8LM3F

Good morning Justin,

I have undertaken reviewing the above-noted application. Please provide the following information for the proposed Works:

- 1. Please provide ECA # for the storm sewer which was under Transfer of Review program for the subdivision development. T of R 1 --- 0784-AASJDD (approved: 4082-AAZQ6P; June 24^{th} , 2016) and T of R 2 --- 1676-AASJT3 (approved: 2447-AB4PHT; June 28^{th} , 2016).
- 2. Please explain whether or not the proposed Outlet#2 is part of this application. No.
- 3. Please provide contributing catchment area discharging to each outlet (Outlet #1 and Oulet#2). Refer to Storm Drainage Area Plan for Outlet #1 as well as, for an overall picture, Figure 5 from the Site Servicing Brief.
- 4. If the areas tributary to the Main Street and Outlet#2 are part of this application, please explain what is the quantity control criteria for that area (to be controlled to the allowable release rate or to pre-development flow rates) and also provide the required information in the following table: They are not part of this application, but here his data for information purposes only.

	Storm	Pre-Development	Post-Development
--	-------	-----------------	------------------

	Peak Discharge (1.0 ha @ C=0.37)	Peak Discharge (0.33 ha @ C=0.83)
5-year	(L/s) 91	(L/s) 67
10-year	105	84 (6)
25-year	135	112 (12)
50-year	164	136 (21)
100-year	187	160 (33)

Outlet 2 and the Main Street connection are not part of the current application. The quantity control requirement for drainage onto Main street has been identified as maintaining pre-development peak flows. However, as the Main Street connection is likely only to be a building service connection, it is unlikely to require an application. Therefore, the table has been completed above based on our best available information. Pre-development and post-development flows were determined using the rational method with a time of concentration of 15 minutes. The post-development flow results lists a number in brackets which represents major overland flow from the Phase 1 development that discharges onto Main St. It is worth noting that the post-development flows presented above do not include any storage. As the majority of the impervious area is expected to be a flat roof, the available storage is anticipated to be significant. The 55.09L/s 100-year release rate presented on Figure 5 of the design brief includes an estimate of the available storage. As shown in the above table, however, even without including storage, post-development peak flows are less than pre-development peak flows.

5. Please provide the name of Responsibility of Operation. City of Ottawa.

Thanks,

Toktam Nikfarjam

Review Engineer Assistant, Application Review Unit

Environmental Approvals Access and Service Integration Branch Ontario Ministry of Environment and Climate Change 135 St. Clair Avenue West, Floor 2 Toronto, ON

Email: toktam.nikfarjam@ontario.ca

CONTENT COPY OF ORIGINAL



Ministry of the Environment and Climate Change Ministère de l'Environnement et de l'Action en matière de changement climatique

ENVIRONMENTAL COMPLIANCE APPROVAL

NUMBER 4082-AAZQ6P Issue Date: June 24, 2016

Greystone Village Inc. 1737 Woodward Drive, 2nd Floor Ottawa, Ontario

K2C 0P9

Site Location: 175 Main Street

City of Ottawa, Ontario

You have applied under section 20.2 of Part II.1 of the <u>Environmental Protection Act</u>, R.S.O. 1990, c. E. 19 (Environmental Protection Act) for approval of:

sanitary and storm sewers to be constructed in the City of Ottawa, as follows:

- sanitary sewers on Hazel Street (from Station 50+0000 to Station 50+175), Deschatelets Avenue (from Station 70+125 to Station 70+335), Scholastic Drive (from Station 10+225 to Station 10+392), Jeremiah Kealey Street (from Station 30+000 to Station 30+108), De Mazenod Avenue (from Station 40+000 to Station 40+168), Telmon Street (from Station 20+000 to Station 20+189), Clegg Street (from Station 90+000 to Station 90+179), and Easement (Block 61) (from Station 10+392 to Station 10+435); and
- storm sewers on Hazel Street (from Station 50+0000 to Station 50+175), Deschatelets Avenue (from Station 70+125 to Station 70+335), Scholastic Drive (from Station 10+225 to Station 10+392), Jeremiah Kealey Street (from Station 30+000 to Station 30+108), De Mazenod Avenue (from Station 40+000 to Station 40+168), and Telmon Street (from Station 20+000 to Station 20+189);

all in accordance with the application from Greystone Village Inc., dated May 18, 2016, including final plans and specifications prepared by Novatech Engineering.

In accordance with Section 139 of the Environmental Protection Act, you may by written Notice served upon me and the Environmental Review Tribunal within 15 days after receipt of this Notice, require a hearing by the Tribunal. Section 142 of the Environmental Protection Act provides that the Notice requiring the hearing shall state:

- 1. The portions of the environmental compliance approval or each term or condition in the environmental compliance approval in respect of which the hearing is required, and;
- 2. The grounds on which you intend to rely at the hearing in relation to each portion appealed.

The Notice should also include:

- 3. The name of the appellant;
- 4. The address of the appellant;
- 5. The environmental compliance approval number;
- 6. The date of the environmental compliance approval;
- 7. The name of the Director, and;
- 8. The municipality or municipalities within which the project is to be engaged in.

And the Notice should be signed and dated by the appellant.

This Notice must be served upon:

CONTENT COPY OF ORIGINAL

The Secretary*
Environmental Review Tribunal
655 Bay Street, Suite 1500
Toronto, Ontario
M5G 1E5

<u>AND</u>

The Director appointed for the purposes of Part II.1 of the Environmental Protection Act Ministry of the Environment and Climate Change 135 St. Clair Avenue West, 1st Floor Toronto, Ontario M4V 1P5

* Further information on the Environmental Review Tribunal's requirements for an appeal can be obtained directly from the Tribunal at: Tel: (416) 212-6349, Fax: (416) 326-5370 or www.ert.gov.on.ca

The above noted activity is approved under s.20.3 of Part II.1 of the Environmental Protection Act.

DATED AT TORONTO this 24th day of June, 2016

Gregory Zimmer, P.Eng.
Director
appointed for the purposes of Part II.1 of the
Environmental Protection Act

YH/
c: District Manager, MOECC Ottawa District Office
M. Rick O'Connor, City Clerk, City of Ottawa
Joshua White, P.Eng., Project Manager, Development Review, City of Ottawa
Linda Carkner, Program Manager, Infrastructure, City of Ottawa
J.G. Riddell, P.Eng., Novatech Engineering

CONTENT COPY OF ORIGINAL



Ministry of the Environment and Climate Change Ministère de l'Environnement et de l'Action en matière de changement climatique

ENVIRONMENTAL COMPLIANCE APPROVAL

NUMBER 2447-AB4PHT Issue Date: June 28, 2016

Greystone Village Inc. 1737 Woodward Drive, 2nd Floor Ottawa, Ontario K2C 0P9

Site Location: 175 Main Street

City of Ottawa, Ontario

You have applied under section 20.2 of Part II.1 of the <u>Environmental Protection Act</u>, R.S.O. 1990, c. E. 19 (Environmental Protection Act) for approval of:

sanitary and storm sewers to be constructed in the City of Ottawa, as follows:

- sanitary sewers on Philospher Private (from Station 110+0000 to Station 110+047.71); and
- storm sewers on Philospher Private (from Station 110+0000 to Station 110+047.71), and in Blocks 46, 48, 49, 51, 53 and 56;

all in accordance with the application from Greystone Village Inc., dated June 3, 2016, including final plans and specifications prepared by Novatech Engineering.

In accordance with Section 139 of the Environmental Protection Act, you may by written Notice served upon me and the Environmental Review Tribunal within 15 days after receipt of this Notice, require a hearing by the Tribunal. Section 142 of the Environmental Protection Act provides that the Notice requiring the hearing shall state:

- 1. The portions of the environmental compliance approval or each term or condition in the environmental compliance approval in respect of which the hearing is required, and;
- 2. The grounds on which you intend to rely at the hearing in relation to each portion appealed.

The Notice should also include:

- 3. The name of the appellant;
- 4. The address of the appellant;
- 5. The environmental compliance approval number;
- 6. The date of the environmental compliance approval;
- 7. The name of the Director, and;
- 8. The municipality or municipalities within which the project is to be engaged in.

And the Notice should be signed and dated by the appellant.

This Notice must be served upon:

The Secretary*
Environmental Review Tribunal
655 Bay Street, Suite 1500
Toronto, Ontario
MSG 1E5

AND

The Director appointed for the purposes of Part II.1 of the Environmental Protection Act Ministry of the Environment and Climate Change 135 St. Clair Avenue West, 1st Floor Toronto, Ontario M4V 1P5

CONTENT COPY OF ORIGINAL

Tribunal at: Tel: (416) 212-6349, Fax: (416) 326-5370 or www.ert.gov.on.ca

The above noted activity is approved under s.20.3 of Part II.1 of the Environmental Protection Act.

DATED AT TORONTO this 28th day of June, 2016

Gregory Zimmer, P.Eng.
Director
appointed for the purposes of Part II.1 of the
Environmental Protection Act

YH/

c: District Manager, MOECC Ottawa District Office M. Rick O'Connor, City Clerk, City of Ottawa Joshua White, P.Eng., Project Manager, Development Review, City of Ottawa Linda Carkner, Program Manager, Infrastructure, City of Ottawa J.G. Riddell, P.Eng., Novatech Engineering Justin A. Gauthier, Novatech Engineering



Ministry of the Environment and Climate Change Ministère de l'Environnement et de l'Action en matière de changement climatique

AMENDED ENVIRONMENTAL COMPLIANCE APPROVAL

NUMBER 8946-ACUP7W Issue Date: August 17, 2016

Greystone Village Inc.

1737 Woodward Drive, Unit. 2

Ottawa, Ontario

K2C 0P9

Site Location: 175 Main Street

Lot H, Concession D City of Ottawa,

You have applied under section 20.2 of Part II.1 of the <u>Environmental Protection Act</u>, R.S.O. 1990, c. E. 19 (Environmental Protection Act) for approval of:

an amendment of stormwater management Works for the Phase I of Greystone Village subdivision development, located on the north side of Clegg Street, south side of Springhurst Avenue, between Main Street and Rideau River within the Rideau watershed, in the City of Ottawa, for the collection, treatment and disposal of stormwater run-off, to add stormwater management facilities, to service approximately 7.48 hectares, discharging to Rideau River, providing Enhanced Level of quality control and erosion protection, consisting of the following:

Proposed Works:

oil and grit separator (catchment area 7.48 hectares): - one (1) oil and grit separator (Vortechs 11000 or Equivalent), located at the intersection of Telmon Street and Scholastic Drive, west side of Rideau River, receiving inflows from the storm sewers of the subdivision development, identified below, having a sediment storage capacity of approximately 4.280 m³, an oil storage capacity of approximately 2,378 L, a total storage volume of approximately 13.592 m³, and a maximum treatment flow rate of approximately 495 L/s, discharging via a 600 mm diameter outflow pipe to the storm sewer outfall, identified below;

storm sewer outfall (Outlet#1-catchment area 7.48 hectares): - one (1) 825 mm diameter storm sewer outfall with a concrete headwall and rip-rap protection, receiving inflows from the oil and grit separator, identified above, discharging to the Rideau River;

Previous Works:

sanitary sewers on Hazel Street (from Station 50+0000 to Station 50+175), Deschatelets Avenue (from Station 70+125 to Station 70+335), Scholastic Drive (from Station 10+225 to Station 10+392), Jeremiah Kealey Street (from Station 30+000 to Station 30+108), De Mazenod Avenue (from Station 40+000 to Station 40+168), Telmon Street (from Station 20+000 to Station 20+189), Clegg Street (from Station 90+000 to Station 90+179), and Easement (Block 61) (from Station 10+392 to Station 10+435); and

storm sewers on Hazel Street (from Station 50+0000 to Station 50+175), Deschatelets Avenue (from Station 70+125 to Station 70+335), Scholastic Drive (from Station 10+225 to Station 10+392), Jeremiah Kealey Street (from Station 30+000 to Station 30+108), De Mazenod Avenue (from Station 40+000 to Station 40+168), and Telmon Street (from Station 20+000 to Station 20+189);

including erosion/sedimentation control measures during construction and all other controls and appurtenances essential for the proper operation of the aforementioned Works;

all in accordance with the submitted supporting documents listed in Schedule "A" forming part of this Approval.

For the purpose of this environmental compliance approval, the following definitions apply:

"Approval" means this entire document including the application and any supporting documents listed in any schedules in this Approval;

"Director" means a person appointed by the Minister pursuant to section 5 of the Environmental Protection Act for the purposes of Part II.1 of the Environmental Protection Act;

"Equivalent" means a substituted product that meets the required quality and performance standards of a named product;

"Ministry" means the ministry of the government of Ontario responsible for the Environmental Protection Act and the Ontario Water Resources Act and includes all officials, employees or other persons acting on its behalf:

"Owner" means the Greystone Village Inc., and includes their successors and assignees;

"Previous Works" means those portions of the sewage Works previously approved under an Approval;

"Works" means the sewage works described in the Owner's application(s) and this Approval.

You are hereby notified that this environmental compliance approval is issued to you subject to the terms and conditions outlined below:

TERMS AND CONDITIONS

1. GENERAL PROVISIONS

- (1) The Owner shall ensure that any person authorized to carry out work on or operate any aspect of the Works is notified of this Approval and the Conditions herein and shall take all reasonable measures to ensure any such person complies with the same.
- (2) The designation of the City of Ottawa as the operating authority of the site on the application for approval of the Works dose not relieve the owner from the responsibility of complying with any and all of the this approval.
- (3) Except as otherwise provided by these Conditions, the Owner shall design, build, install, operate and maintain the Works in accordance with the description given in this Approval, and the application for approval of the Works.
- (4) Where there is a conflict between a provision of any submitted document referred to in this Approval and the Conditions of this Approval, the Conditions in this Approval shall take precedence, and where there is a conflict between the listed submitted documents, the document bearing the most recent date shall prevail.
- (5) Where there is a conflict between the listed submitted documents, and the application, the application shall take precedence unless it is clear that the purpose of the document was to amend the application.
- (6) The Conditions of this Approval are severable. If any Condition of this Approval, or the application of any requirement of this Approval to any circumstance, is held invalid or unenforceable, the application of such Condition to other circumstances and the remainder of this Approval shall not be affected thereby.
- (7) The issuance of, and compliance with the Conditions of this Approval does not:
 - (a) relieve any person of any obligation to comply with any provision of any applicable statute, regulation or other legal requirement, including, but not limited to, the obligation to obtain approval from the local conservation authority necessary to construct or operate the sewage Works; or
 - (b) limit in any way the authority of the Ministry to require certain steps be taken to require the Owner to furnish any further information related to compliance with this Approval.

2. <u>EXPIRY OF APPROVAL</u>

(1) This Approval will cease to apply to those parts of the Works which have not been constructed within **five (5) years** of the date of this Approval.

3. CHANGE OF OWNER

- (1) The Owner shall notify the Director, in writing, of any of the following changes within **thirty (30)** days of the change occurring:
 - (a) change of Owner;
 - (b) change of address of the Owner;
 - (c) change of partners where the Owner is or at any time becomes a partnership, and a copy of the most recent declaration filed under the <u>Business Names Act</u>, R.S.O. 1990, c. B17 shall be included in the notification to the Director:
 - (d) change of name of the corporation where the Owner is or at any time becomes a corporation, and a copy of the most current information filed under the <u>Corporations Information Act</u>, R.S.O. 1990, c. C39 shall be included in the notification to the Director.

4. OPERATION AND MAINTENANCE

- (1) The Owner shall inspect the Works at least **once a year** and, if necessary, clean and maintain the Works to prevent the excessive build-up of sediments and/or vegetation.
- (2) The Owner shall maintain a record of the results of these inspections and any cleaning and maintenance operations undertaken, and shall make the record available for inspection by the Ministry. The record shall include the following:
 - (a) the name of the Works; and
 - (b) the date and results of each inspection, maintenance and cleaning, including an estimate of the quantity of any materials removed.

5. MONITORING AND REPORTING

(1) The Owner shall carry out a monitoring program for the inspection and maintenance of the Works as outline in this Approval and shall make the information available to the Ministry staff upon request. The monitoring program shall consist of annul maintenance logs listing the depth of sediment in the oil and grit separator and shall note the date of each inspection, maintenance and cleaning including an estimate of the quantity of materials removed, and maintenance operations undertaken.

6. TEMPORARY EROSION AND SEDIMENT CONTROL

(1) The Owner shall install and maintain temporary sediment and erosion control measures during construction and conduct inspections once every **two (2) weeks** and after each significant storm event (a significant storm event is defined as a minimum of 25 mm of rain in any 24 hours period). The inspections and maintenance of the temporary sediment and erosion control

measures shall continue until they are no longer required and at which time they shall be removed and all disturbed areas reinstated properly.

(2) The Owner shall maintain records of inspections and maintenance which shall be made available for inspection by the Ministry, upon request. The record shall include the name of the inspector, date of inspection, and the remedial measures, if any, undertaken to maintain the temporary sediment and erosion control measures.

7. <u>RECORD KEEPING</u>

The Owner shall retain for a minimum of **five (5) years** from the date of their creation, all records and information related to or resulting from the operation, maintenance and monitoring activities required by this Approval.

Schedule "A"

- 1. <u>Application for Environmental Compliance Approval</u>, dated March 9, 2016, received on March 31, 2016, submitted by Novatech;
- 2. <u>Site Servicing, Stormwater Management, Noise Erosion and Sediment Control Brief, for Greystone Village 175 Main Street, Ottawa, Ontario, dated December 18, 2015, prepared by Novatech;</u>
- 3. Pipe Data Form and Storm and Sanitary Sewer Design Sheets, prepared by Novatech;
- 4. Set of Engineering Drawings (8 drawings) for Greystone Village Phase 1A & 1B, City of Ottawa, dated December, 2015, prepared by Novatech;
- 5. E-mail from Justin Gauthier of Novatech to the Ministry, dated August 15, 2016; and
- 6. E-mail from Justin Gauthier of Novatech to the Ministry, dated August 16, 2016.

The reasons for the imposition of these terms and conditions are as follows:

- 1. Condition 1 is imposed to ensure that the Works are built and operated in the manner in which they were described for review and upon which approval was granted. This Condition is also included to emphasize the precedence of Conditions in the Approval and the practice that the Approval is based on the most current document, if several conflicting documents are submitted for review.
- 2. Condition 2 is included to ensure that, when the Works are constructed, the Works will meet the standards that apply at the time of construction to ensure the ongoing protection of the environment.
- 3. Condition 3 is included to ensure that the Ministry records are kept accurate and current with respect to approved Works and to ensure that any subsequent Owner of the Works is made aware of the Approval and continue to operate the Works in compliance with it.
- 4. Condition 4 is included to require that the Works be properly operated and maintained such that the environment is protected.
- 5. Condition 5 is included to enable the Owner to evaluate and demonstrate the performance of the Works on a continual basis, so that the Works are properly operated and maintained at a level which is consistent with the design objectives specified in the Approval and that the Works do not cause any impairment of the receiving watercourse.
- 6. Condition 6 is included as installation, regular inspection and maintenance of the temporary sediment and erosion control measures is required to mitigate the impact on the downstream receiving watercourse during construction, until they are no longer required.
- 7. Condition 7 is included to require that all records are retained for a sufficient time period to adequately evaluate the long-term operation and maintenance of the Works.

Upon issuance of the environmental compliance approval, I hereby revoke Approval No(s). 4082-AAZQ6P issued on June 24, 2016.

In accordance with Section 139 of the Environmental Protection Act, you may by written Notice served upon me, the Environmental Review Tribunal and in accordance with Section 47 of the Environmental Bill of Rights, 1993, S.O. 1993, c. 28 (Environmental Bill of Rights), the Environmental Commissioner, within 15 days after receipt of this Notice, require a hearing by the Tribunal. The Environmental Commissioner will place notice of your appeal on the Environmental Registry. Section 142 of the Environmental Protection Act provides that the Notice requiring the hearing shall state:

1. The portions of the environmental compliance approval or each term or condition in the environmental compliance approval in respect of which the hearing is required, and;

2. The grounds on which you intend to rely at the hearing in relation to each portion appealed.

Pursuant to subsection 139(3) of the Environmental Protection Act, a hearing may not be required with respect to any terms and conditions in this environmental compliance approval, if the terms and conditions are substantially the same as those contained in an approval that is amended or revoked by this environmental compliance approval.

The Notice should also include:

- 3. The name of the appellant;
- 4. The address of the appellant;
- 5. The environmental compliance approval number;
- 6. The date of the environmental compliance approval;
- 7. The name of the Director, and;
- 8. The municipality or municipalities within which the project is to be engaged in.

And the Notice should be signed and dated by the appellant.

This Notice must be served upon:

The Secretary*
Environmental Review Tribunal
655 Bay Street, Suite 1500
Toronto, Ontario
M5G 1E5

<u>and</u>

The Environmental Commissioner 1075 Bay Street, Suite 605 Toronto, Ontario M5S 2B1

<u>AND</u>

The Director appointed for the purposes of Part II.1 of the Environmental Protection Act Ministry of the Environment and Climate Change 135 St. Clair Avenue West, 1st Floor Toronto, Ontario M4V 1P5

* Further information on the Environmental Review Tribunal's requirements for an appeal can be obtained directly from the Tribunal at: Tel: (416) 212-6349, Fax: (416) 326-5370 or www.ert.gov.on.ca

This instrument is subject to Section 38 of the Environmental Bill of Rights, 1993, that allows residents of Ontario to seek leave to appeal the decision on this instrument. Residents of Ontario may seek leave to appeal within 15 days from the date this decision is placed on the Environmental Registry. By accessing the Environmental Registry at www.ebr.gov.on.ca, you can determine when the leave to appeal period ends.

The above noted activity is approved under s. 20.3 of Part II.1 of the Environmental Protection Act.

DATED AT TORONTO this 17th day of August, 2016

Gregory Zimmer, P.Eng.

Director

appointed for the purposes of Part II.1 of the Environmental Protection Act

TN/

c: District Manager, MOECC Ottawa Office
 M. Rick O'Connor, City Clerk, City of Ottawa
 Joshua White, P.Eng., Project Manager, Development Review, City of Ottawa
 Linda Carkner, Program Manager, Infrastructure, City of Ottawa
 J.G. Riddell, Novatech Engineering
 Justin Gauthier, Novatech Engineering



Ministry of the Environment and Climate Change Ministère de l'Environnement et de l'Action en matière de changement climatique

COMMENT / MEMORANDUM TO FILE

Document Author:	Toktam Nikfarjam
Created On:	2016/08/15
C of A:	M&P Sewage CofA
Client:	Greystone Village Inc.
Project Description:	
Reference Number:	8514-A8LM3F
Subject:	Statement of Environmental Values (SEV)

Notes:

(Optional) Letter Description: Statement of Environmental Values (SEV)

Ministry of the Environment and Climate Change

Operations Division Floor 12A 2 St Clair Ave W Toronto ON M4V 1L5 Fax: (416) 314-8452 Telephone: (416) 314-8207 Ministère de l'Environnement et de l'Action en matière de changement climatique

Division des Opérations Étage 12A 2 av St Clair O Toronto ON M4V 1L5 Télécopieur: (416) 314-8452 Téléphone: (416) 314-8207



August 15, 2016

MEMORANDUM

To: File

From: Toktam Nikfarjam

Internationally Trained Engineer

Environmental Approvals Access and Service Integration Branch

Municipal and Private Sewage Works Storm Sewers and Vortech Unit serving Greystone RE:

Village Inc., City of Ottawa

8514-A8LM3F

This review gives due consideration to the principles of environmental protection, as outlined in the Ministry of the Environment Statement of Environmental Values (SEV), listed below, taking into account the specific guiding principles directly related to the scope of the proposed project and the regulatory responsibility of the Ministry under section 20.2 of Part II.1 EPA and section 53 OWRA policies, requirements and best management practices.

Principles of Environmental Management

The Ministry of the Environment has developed its water quality programs with the goal of ensuring that the waters of the province are protected and are of a quality that sustains aquatic life, supports ongoing recreational activities and protects drinking water sources for current and future generations.

The amount and quality of surface water are closely related and both important to a healthy ecosystem. The amount of water and what's in it are important to the overall health of our water systems. Groundwater is not only an important source of drinking water for many communities; it also acts as an essential source of streamflow in our waterways.

The protection of our ecosystem is the overarching goal of the Provincial Water Quality Objectives (PWQO). These criteria describe what the water quality needs to be to support a healthy population of aquatic life and protect human uses of surface water in the province. These criteria are what the ministry considers when reviewing applications for discharge of effluent into the environment in Ontario.

The PWQO represent good water quality for surface water such as lakes, rivers and streams which are the bodies that receive effluent from wastewater facilities. The PWQO criteria are set to be protective of all of the aquatic life throughout their lives. The PWQO also considers other users of surface water bodies such as recreational uses and has criteria based on public health and aesthetic considerations.

Before the effluent requirements are specified in an Environmental Compliance Approval, ministry staff used a science-based approach to review the impact of the proposed treatment technology and the effluent that will result from the use of the proposed technology on the receiving water body.

This application provided information on the facility, treatment levels and the sewage quantity and quality which met ministry requirements. The impacts of the work described in this application on other ecosystem components not directly related to the discharge of effluent into the environment have not been identified as a concern.

Stormwater

Stormwater management is required to mitigate the effects of urbanization on the water system. Impacts from stormwater include increased run-off and decreased infiltration to groundwater of rain and snowmelt. Reduced baseflow for surface waters, degradation of water quality, increased flooding and erosion can occur if stormwater is not managed properly. These impacts can have a harmful effect on aquatic life; modify how we can use of waterways (e.g. as drinking water sources, recreational uses), and cause loss of property and human life.

There are a range of tools that can be used to maintain the water cycle, protect water quality, prevent erosion and prevent flooding from stormwater. Some of the tools or systems that may be used include lot level, conveyance, and end-of-pipe stormwater management practices.

The ministry review for stormwater management works includes a review of information in the application such as the range of flows expected from the site, target flow rates, land use restrictions, the infiltration rates and the general make-up of the site and its surrounding environment. The application will describe how the proponent proposes to mitigate stormwater impact. The ministry's

review considers how the resulting effluent after mitigation will impact the receiving waterbody including impacts to the waterbody's users and aquatic life.

The stormwater assessment provided in this application considered the impacts from storm events up to the 100-year or regional storm providing adequate assurance of the ability of these works to meet ministry performance requirements. Technologies have been put in place to meet the water quality objectives determined for the development to protect the environment in concert with the municipal authority and/or the conservation authority and others having responsibility for the development under the Planning Act.

Source Water Protection

Source Protection Plans include policies designed to minimize the impact that human and natural activities may have on the quality and quantity of drinking water. The Environmental Compliance Approval is part of a multi-barrier approach to protect drinking water sources.

A source protection prescribed instrument policy may prohibit an activity or require MOE to ensure that the instrument contains terms and conditions which would ensure that any threat activities would not become significant drinking water threats.

Conditions

The conditions imposed through the Environmental Compliance Approval will further safeguard Ontario's environment by requiring that the owner/operator maintain their operations, report any non-compliance and take immediate action to safeguard the environment should it be required. The conditions may also include testing, monitoring and reporting requirements to maintain transparency to members of the public, where warranted.

Principles of Pollution Reduction / Environmental Restoration

The terms and conditions of all Environmental Compliance Approvals are designed to prevent pollution and minimize the creation of pollutants that adversely affect the environment. Where spills or inadvertent release of contaminants occurs the ministry is committed to the polluter pays principle. The ministry has a number of tools in order to ensure the cost of clean-up and rehabilitation of the environment is borne by the perpetrator in these instances.

The ECA sets out legally enforceable rules of operation. These rules are designed to protect the environment from emissions of contaminants, discharges and wastes produced by operations in Ontario. The review of this application includes an assessment of how the proposed works and operations have been built to prevent spills and environmental harm.

The project, if completed as proposed in this application, has been assessed to adequately safeguard the environment and has a low risk of causing environmental harm.

The ministry's environmental compliance and abatement programs have a range of tools for the remediation of any adverse effects in the event of a spill.

Principles of Strategic Management

The facility and its operations are required to meet all the requirements of the ministry's regulations and the conditions of this approval. The conditions for this Environmental Compliance Approval were selected for this project based on site-specific impacts expected from these works. The Ministry of the Environment reviews its requirements to ensure they remain protective of the environment.

The ministry has used a range of tools to encourage environmental protection and sustainability through its many programs that are reflected in this Environmental Compliance Approval.

Municipalities

The Ministry of Municipal Affairs and Housing has a Statement of Environmental Values that it applies to decisions it makes that significantly affect the environment and as it develops acts, regulations and policies. The Ministry of Municipal Affairs and Housing's Statement of Environmental Values includes building safe and strong communities that protects greenspace. The planning framework that formed the decisions made at the local government were developed with consideration to these principles.

The process to develop new infrastructure also goes through municipal planning processes. During the planning phase, the municipality considers the impacts of proposed works to surrounding users against the needs of the community for increased capacity. The municipality also considers the location or siting of facilities that discharge into the natural environment during its processes.

Opportunities for Consultation

The ministry is committed to transparency and ongoing engagement with the public during its environmental decision-making process. The proposal for this project underwent public and agency consultation under the Environmental Assessment Act.

Conservation Authority

Due to the area of discharge, the applicant is required to consult with the local Conservation Authority and receive clearance for their works.

Toktam Nikfarjam Internationally Trained Engineer

×			
X	Document Links and	Insert Comments Here	
X	Comments:		
8			
X	Attachment Names:		
×			



Ministry of the Environment and Climate Change Ministère de l'Environnement et de l'Action en matière de changement climatique

ENGINEERING ASSESSMENT

Reference No.:	8514-A8LM3F
Company Name:	Greystone Village Inc.
Reviewer:	Toktam Nikfarjam

Technical Evaluation

Proponent: Greystone Village Inc.

Proposal: An amendment to Approval 4082-AAZQ6P, issued June 24, 2016, for the stormwater management Works reviewed under the Transfer of Review program by the City of Ottawa, located on the north side of Clegg Street, south side of Springhurst Avenue, between Main Street and Rideau River within the Rideau watershed, in the City of Ottawa, for the Phase I of Greystone Village subdivision development, to add one (1) oil and grit separator, including the construction of one (1) storm sewer outlet, discharging to the Rideau River. The purpose of the stormwater management facilities is to provide Enhanced Level water quality control and erosion protection for approximately 7.48 hectares.

The assessment was based on the following information:

- 1. <u>Application for Environmental Compliance Approval</u>, dated March 9, 2016, received on March 31, 2016, submitted by Novatech;
- 2. <u>Site Servicing, Stormwater Management, Noise Erosion and Sediment Control Brief, for Greystone Village 175 Main Street, Ottawa, Ontario, dated December 18, 2015, prepared by Novatech;</u>
- 3. Pipe Data Form and Storm and Sanitary Sewer Design Sheets, prepared by Novatech;
- 4. Set of Engineering Drawings (8 drawings) for Greystone Village Phase 1A & 1B, City of Ottawa, dated December, 2015, prepared by Novatech;
- 5. E-mail from Justin Gauthier of Novatech to the Ministry, dated August 15, 2016; and
- 6. E-mail from Justin Gauthier of Novatech to the Ministry, dated August 16, 2016.

MOE Local Office Comments:

Charlie Primeau from Ottawa Office had completed supplementary review for this application, and the following concerns were raised:"CP - met with proponent for Pre-Application Consultation. Ottawa District Office concerned with having rearyard catchbasins include in ECA that will be transfered to City

once completed. ECA conditions should be concidered for access to section of SWM constructed on private property of numerous property owners."

Engineering Assessment: Based on the application documents and the additional information submitted by the proponent, the following assessment and verification was completed:

- Fees: Application fees submitted for the works (\$ 3,100).
- EBR: According to the application, the proposal is for a prescribed instrument under the EBR.
- EAA: Municipal Class EA/Water and Wastewater Schedule A+.
- Priority File: Yes.
- Receiving Water Body: Rideau River.
- Municipality Sign-off: Joshua White, Project Manager, City of Ottawa.
 Conservation Authority Comments: Clearance has received from the Rideau Valley Conservation Authority.
- Engineering Design Responsibility: Novatech.
- **Responsibility for Operation:** City of Ottawa.
- Source Protection: This application has been screened using the Source Protection Information and Policy Search Tool and it was determined that the activity is not considered a significant drinking water threat and no source protection policies apply.
- Quality Control: The Consultant has confirmed that one (1) proposed hydrodynamics separators (HDS) located upstream of the storm outfalls will provide Enhanced Level water quality control for stormwater run-off of the proposed Works.
- Quantity Control: The Consultant has explained through stormwater management report that the quantity control is not required for the sewers discharging directly to the Rideau River and the quantity control for areas tributary to the Main Street, which is not part of this application, are to be controlled to pre-development levels for all storm events up to and including the 100-year storm event, as shown on the following table:

Storm Event	Pre-Development Peak Flows (1.0 ha) (L/s)	Post-Development Peak Flows (0.33 ha) (L/s)
5-Year	91	67
10-Year	105	84
25-Year	135	112
50-Year	164	136
100-Year	187	160

• Erosion and sedimentation Control: The standard Condition regarding temporary erosion and sediment control has been included in the Approval.

Recommendations

Based on the above assessment and the documentation submitted by the client, the proposed project is

recommended for approval.

The purpose of the preceding review is to provide advice to the Ministry of the Environment regarding section 20.2 of Part II.1 EPA and section 53 OWRA policies, requirements and best management practices for the proposed project based on the information provided in the above referenced documents. The conclusions, opinions and recommendations of the reviewer are based on information provided by others, except where otherwise specifically noted. The Ministry cannot guarantee that the information that has been provided by others is accurate or complete.

This review also gives due consideration to the principles of environmental protection, as outlined in the Ministry of the Environment Statement of Environmental Values (SEV), taking into account the specific guiding principles directly related to the scope of the proposed project and the regulatory responsibility of the Ministry under section 20.2 of Part II.1 EPA and section 53 OWRA policies, requirements and best management practices.

Since this is an amendment to a previous Approval, it is understood that any existing sewage works have already been reviewed and approved by another Engineer prior to this assessment. The objective of this assessment is on the amended works only and not on any existing sewage works that are not specifically modified under this amendment.

Document Links and	Insert Comments Here
Comments:	
Attachment Names:	

From: <u>Justin Gauthier</u>

To: Funakoshi, Didier (MOECC)
Cc: Mike Petepiece; Steve Zorgel

Subject: RE: Reference Number 8514-A8LM3F: Storm Sewers and Vortech Unit serving Greystone Village Inc.

Date: May 12, 2016 5:04:32 PM

Attachments: <u>image001.png</u>

Importance: High

Hi Didier,

Further to our discussion, this is to confirm that other than removing the word "private" from the first line, we are okay in general with the project description (abstract) provided on the letter of acknowledgement.

Please confirm receipt of this and let me know if you require anything further.

Regards,

Justin A. Gauthier | B.A.Sc., E.I.T.

NOVATECH Engineers, Planners & Landscape Architects

200-240 Michael Cowpland Drive, Ottawa, ON K2M 1P6 | **Tel** 613.254.9643 x217 | **Fax** 613.254.5867 The information contained in this email message is confidential and is for exclusive use of the addressee.

From: Funakoshi, Didier (MOECC) [mailto:Didier.Funakoshi@ontario.ca]

Sent: Tuesday, May 03, 2016 10:56 AM **To:** Justin Gauthier; Mike Petepiece

Subject: Reference Number 8514-A8LM3F: Storm Sewers and Vortech Unit serving Greystone Village

Inc.

Importance: High

Hi Justin.

I need your feedback about the missing item(s) listed in the attached. Please act quickly and help me move this file forward for engineering assessment.

Regards,

Didier Funakoshi | Application Assessment Officer | Environmental Approvals Access & Service Integration Branch | Operations Division: 135 St. Clair Ave W. 1st Floor Toronto, Ontario, M4V 1P5 | T. (416)314-7150 | F. (416)314-8452 | didier.funakoshi@ontario.ca; http://www.ontario.ca/environment-andenergy/environmental-approvals



| Ministry of the Environment & Climate Change

From: <u>Justin Gauthier</u>

To: Funakoshi, Didier (MOECC)
Cc: Mike Petepiece; Steve Zorgel

Subject: RE: Reference Number 8514-A8LM3F: Storm Sewers and Vortech Unit serving Greystone Village Inc.

Date: May 12, 2016 5:04:32 PM

Attachments: <u>image001.png</u>

Importance: High

Hi Didier,

Further to our discussion, this is to confirm that other than removing the word "private" from the first line, we are okay in general with the project description (abstract) provided on the letter of acknowledgement.

Please confirm receipt of this and let me know if you require anything further.

Regards,

Justin A. Gauthier | B.A.Sc., E.I.T.

NOVATECH Engineers, Planners & Landscape Architects

200-240 Michael Cowpland Drive, Ottawa, ON K2M 1P6 | **Tel** 613.254.9643 x217 | **Fax** 613.254.5867 The information contained in this email message is confidential and is for exclusive use of the addressee.

From: Funakoshi, Didier (MOECC) [mailto:Didier.Funakoshi@ontario.ca]

Sent: Tuesday, May 03, 2016 10:56 AM **To:** Justin Gauthier; Mike Petepiece

Subject: Reference Number 8514-A8LM3F: Storm Sewers and Vortech Unit serving Greystone Village

Inc.

Importance: High

Hi Justin.

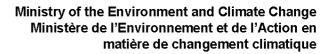
I need your feedback about the missing item(s) listed in the attached. Please act quickly and help me move this file forward for engineering assessment.

Regards,

Didier Funakoshi | Application Assessment Officer | Environmental Approvals Access & Service Integration Branch | Operations Division: 135 St. Clair Ave W. 1st Floor Toronto, Ontario, M4V 1P5 | T. (416)314-7150 | F. (416)314-8452 | didier.funakoshi@ontario.ca; http://www.ontario.ca/environment-and-energy/environmental-approvals



| Ministry of the Environment & Climate Change





SUPPLEMENTARY REVIEW

SWM constructed on private property of numerous property owners.

Requestor Comments

Project Details	
Proponent Name:	Stage:
Greystone Village Inc.	Supplementary Review Complete
Site Information:	Application Type:
175 Main Street	Municipal and Private Sewage Works
Lot H, Concession D	
Ottawa City,	
Project Desc:	CofA Application Reference Number:
This proposal is for a new Environmental Compliance	8514-A8LM3F
Approval for stormwater management works serving	
Greystone Village Inc., located at 175 Main Street, in the City	
of Ottawa. The stormwater management works involves the collection, transmission, treatment and disposal of	
stormwater run-off from the proposed development and	
captured by roadway and rearyard catchbasins within the	
development. Storm runoff is controlled using Inlet Control	
Devices in the road and rearyard catchbasins and rooftop	
controls, which are conveyed via storm sewers that outlet to a	
Vortech Unit before being discharged into the Rideau River.	
Task Link:	Reference Number:
	1174-A92HKN
Supplementary Review Details	
Reviewer Name:	Review Due Date:
Charlie Primeau	2016/05/03
Review Assigned Date:	Review Completion Date:
2016/04/18	2016/05/17
2016/04/18 Request Details:	2016/05/17
2016/04/18	2016/05/17
2016/04/18 Request Details: Supplementary review created for District/Area Office commen	2016/05/17 · · · · · · · · · · · · · · · · · · ·
2016/04/18 Request Details: Supplementary review created for District/Area Office commendation from the District on this application within two (2) weeks	2016/05/17 Its from the date of the acknowledgement letter is requested. If
2016/04/18 Request Details: Supplementary review created for District/Area Office comme Input from the District on this application within two (2) weeks you require more time to comment, please inform us how long	2016/05/17 Ints from the date of the acknowledgement letter is requested. If you will need. If there is no response within the two (2)
2016/04/18 Request Details: Supplementary review created for District/Area Office commendation from the District on this application within two (2) weeks	2016/05/17 Ints from the date of the acknowledgement letter is requested. If you will need. If there is no response within the two (2)
2016/04/18 Request Details: Supplementary review created for District/Area Office commel Input from the District on this application within two (2) weeks you require more time to comment, please inform us how long weeks, we will assume that there is no regional/district concer	2016/05/17 Ints from the date of the acknowledgement letter is requested. If you will need. If there is no response within the two (2)
2016/04/18 Request Details: Supplementary review created for District/Area Office commentary from the District on this application within two (2) weeks you require more time to comment, please inform us how long weeks, we will assume that there is no regional/district concers. Supplementary Review	2016/05/17 Ints from the date of the acknowledgement letter is requested. If you will need. If there is no response within the two (2) n.
2016/04/18 Request Details: Supplementary review created for District/Area Office commentary from the District on this application within two (2) weeks you require more time to comment, please inform us how long weeks, we will assume that there is no regional/district concers Supplementary Review Type of Supplementary Review:	2016/05/17 Ints from the date of the acknowledgement letter is requested. If you will need. If there is no response within the two (2)
2016/04/18 Request Details: Supplementary review created for District/Area Office comme Input from the District on this application within two (2) weeks you require more time to comment, please inform us how long weeks, we will assume that there is no regional/district concer Supplementary Review Type of Supplementary Review: District/Area Office Review	2016/05/17 Ints from the date of the acknowledgement letter is requested. If you will need. If there is no response within the two (2) n.
2016/04/18 Request Details: Supplementary review created for District/Area Office comme Input from the District on this application within two (2) weeks you require more time to comment, please inform us how long weeks, we will assume that there is no regional/district concer Supplementary Review Type of Supplementary Review: District/Area Office Review Supplementary Review Status:	2016/05/17 Ints from the date of the acknowledgement letter is requested. If you will need. If there is no response within the two (2) n.
2016/04/18 Request Details: Supplementary review created for District/Area Office comme Input from the District on this application within two (2) weeks you require more time to comment, please inform us how long weeks, we will assume that there is no regional/district concer Supplementary Review Type of Supplementary Review: District/Area Office Review	2016/05/17 Ints from the date of the acknowledgement letter is requested. If you will need. If there is no response within the two (2) n.
2016/04/18 Request Details: Supplementary review created for District/Area Office comme Input from the District on this application within two (2) weeks you require more time to comment, please inform us how long weeks, we will assume that there is no regional/district concer Supplementary Review Type of Supplementary Review: District/Area Office Review Supplementary Review Status: Complete	2016/05/17 Ints from the date of the acknowledgement letter is requested. If you will need. If there is no response within the two (2) n.
2016/04/18 Request Details: Supplementary review created for District/Area Office commercial Input from the District on this application within two (2) weeks you require more time to comment, please inform us how long weeks, we will assume that there is no regional/district concers. Supplementary Review Type of Supplementary Review: District/Area Office Review Supplementary Review Status: Complete Supplementary Reviewer Comments	2016/05/17 Ints from the date of the acknowledgement letter is requested. If you will need. If there is no response within the two (2) n. BF Supplementary Review Date:
2016/04/18 Request Details: Supplementary review created for District/Area Office comment of the District on this application within two (2) weeks you require more time to comment, please inform us how long weeks, we will assume that there is no regional/district concersions. Supplementary Review Type of Supplementary Review: District/Area Office Review Supplementary Review Status: Complete Supplementary Reviewer Comments CP - met with proponent for Pre-Application Consultation. Otto	2016/05/17 Ints from the date of the acknowledgement letter is requested. If you will need. If there is no response within the two (2) n.

A =	Document Links and Comments:	Insert Comments Here
	Attachments	
	Technical Support Lii	nks

Attachment Names:

Ministry of the Environment and Climate Change

Operations Division 1st Floor 135 St Clair Ave W Toronto ON M4V 1P5

Toronto ON M4V 1P5 Fax: (416) 314-8452 Telephone: (416) 314-7150 Ministère de l'Environnement et de l'Action en matière de changement climatique

Division des Opérations 1er étage 135 av St Clair O Toronto ON M4V 1P5 Télécopieur : (416) 314-8452

Téléphone : (416) 314-7150

April 15, 2016

David Kardish, Assistant Secretary Greystone Village Inc. 1737 Woodward Drive, No. 2 Ottawa, Ontario K2C 0P9

Dear David Kardish:

Re: Application for Approval of Municipal and Private Sewage Works Storm Sewers and Vortech Unit serving Greystone Village Inc. City of Ottawa, Ontario Reference Number 8514-A8LM3F

We acknowledge receipt of your application for approval dated March 9, 2016 and received on March 31, 2016, and an application fee in the amount of \$3100.00 for the following:

Approval Type: Municipal and Private Sewage Works

Project Description: This proposal is for a new Environmental Compliance Approval private

stormwater management works serving Greystone Village Inc., located at 175 Main Street, in the City of Ottawa. The stormwater management works involves the collection, transmission, treatment and disposal of stormwater run-off from the proposed development and captured by roadway and rearyard catchbasins within the development. Storm runoff is controlled using Inlet Control Devices in the road and rearyard catchbasins and rooftop controls, which are conveyed via storm sewers that outlet to a Vortech Unit before being discharged into the

Rideau River.

Site Location: 175 Main Street

Lot H, Concession D Ottawa City, Ontario

The Ministry's reference number for your application is 8514-A8LM3F. Please quote this number in any correspondence or enquiries regarding this application.

We have screened your submission for completeness and find that the following additional information/documentation is necessary for us to process your application:



Ontario

EBR posting: The above Project Description will be used as an abstract to be posted on the Environmental Registry. Please confirm within 2 weeks that the above abstract provides an accurate description of your proposal. If not please provide within 2 weeks a revised abstract in accordance with Environmental Bill of Rights (Please refer to Notice attached).

Please be advised that should we not receive the above information/documentation or a response with explanations within two weeks of the date of this letter, we will consider your application withdrawn, and close your file accordingly. The submitted fee would then be refunded in the amount reduced by any applicable non-refundable fee.

Please note that your submission has only been screened with respect to the presence of the supporting documentation normally required for this type of application, and did not include any technical analysis of the documentation, and therefore you may still be requested to provide some additional information during our detailed technical review of the application. In such a case, the Reviewer will contact you and/or your identified Project Technical Information Contact at that time.

Also, please note that a duplicate copy of the application and all supporting information should have been sent to the local District Office of the Ministry. If this has not been done, please do so as soon as possible including the missing information/documentation identified above.

Should you have any questions related to your application, please contact me at the above phone number.

Sincerely,

Didier Funakoshi Application Assessment Officer

c: District Manager, MOECC Ottawa Justin Gauthier, Novatech

Wastewater Section

Stage 1 Quality Score 243 out of 243

	Α	discent	Zoning: t Zoning:	
Type(s)	of Works (check all that apply)		ranch	_
	Stormwater Management (SWM) Yes Sewage Pumping Station Subsurface Sewage Disposal Works Treatment of Industrial Process Wastewater Sewer / Conveyance ditch / Forcemain Yes Sewage Treatment Plant or Lagoon Mining Groundwater Remediation Wastewater Stream Mobile Other			
	Required Documentation	Quality S	age 1 Yes, No, N/A	Comments
Has statem	ent of municipality in the application form been completed? (only for municipal applicants)	10	N/A	
Site Plan	/ Engineering Drawings			
1	Engineering drawings submitted?	40	Yes	
2	Are engineering drawings signed and stamped by P. Eng.?	20	Yes	
3	Boundary of the site of the activity	2	Yes	
4	North Arrow	2	Yes	
5	Drawing to Scale with Scale noted	2	Yes	
6	Drawing is big enough to read	10	Yes	
7	Legend	2	Yes	
8	Fully labelled, measurements/dimensions expressed in metric value	5	Yes	
Sewers /	conveyance ditches / forcemains			
			e of sewer.	
	Pipe Data Form	20	Yes	
Design Brie	f	10	Yes	
Sewer Desi	gn Sheets (table) as per MOE Guidelines	20	Yes	
Stormwa	ter Management (SWM)			
	Type of storms	vater ma	nagement	
SWM Rep		1		
1	is there a stormwater report?	40	Yes	
2	Is report signed and stamped by a Professional Engineer?	10	Yes	
1	Description of project area	10	Yes	
<u> </u>	A reference to quality & quantity controls and criteria	10	Yes	
2	Description of all industrial processes/activities (for industrial sewage applications only)	10	N/A	
Additiona	Information			
Conservatio	on Authority (CA) or Ministry of Natural Resources (MNR) or MOE clearance	20	N/A	
Oil / Grit 9	Separator anly			
Design Bri	ef, calculations and manufacturers specifications	40	Yes	

Sewage Pumping Station

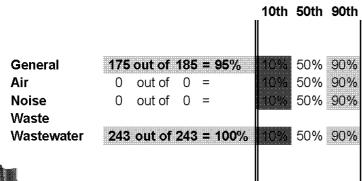
Subsurface Sewage Disposal Works

Sewage Treatment Plant / Lagoon



Dynamic Completeness Assessment Tool: Version 6.2b

Results

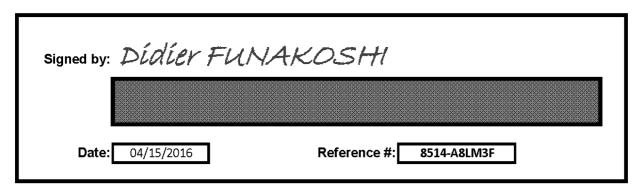


Please print this page and put it in the physical file.

RED: Return the application

YELLOW: Flag for reviewer, request additional info and pass the file

Sign-Off



COMMENTS:

General Section

175 out of 185 95%

ECA Reference Number:	E		8514-A8LM3F	382 175 185
Company:			Greystone Village Inc.	'
' ']
Date Received:			,	l -
Date Screening Started:			April 15, 2016	<u> </u>
Time for Screening:	×		2	l
Required Documentation Type of application:				
Media Types (check all that apply)				•
Air (Technical Information Part A) Noise and/or Vibration (Technical Information Part B) Yes Wastewater (Technical Information Part C) Waste Disposal Site (Technical Information Part D) Mobile Waste Processing (Technical Information Part E) Waste Management System (Technical Information Part F) Cleanup of Contaminated Sites (Technical Information Part G) Required Documentation	Quality	Yes, No, NA	Commerts	
Was an application form submitted?	40	Yes		40 40 40
Is the application form signed and dated?	10	Yes		10 10 10
Is the Technical contact identified and signed?	10	Yes		10 10 10
If this application relates to an Order, has it been attached?	10	N/A		10 0 0
Was an electronic copy of the submission received?	5	Yes		5 6 6
Proof of Legal Name and Type of Applicant				
Type of applicant				
Was the appropriate proof of legal name submitted?	10	Yes		10 16 10
Fee Yes Is a fee required?				
Was a fee submitted?	40	Yes		40 40 40
Is the submitted fee correct?	20	Yes		20 20 20
Project Information				
Executive Summary, as per Reg. 255	20	Yes		20 20 20
Detailed Project Description, as per Reg. 255 (General)			•	
A general description of the undertaking.	10	Yes		10 10 10
A description of all processes including any waste treatment, sewage treatment or emission control processes that the activity will be part of and a process flow diagram or schematic diagram showing those processes. (process flow/schematic diagram N/A for wastewater)	10	Yes		10 10 10
A description of the activity, including, in the case of an activity that is the use or operation of something. (N/A for wastewater)	5	N/A		5 0 0
a description of the days and hours that the activity will be engaged in, and	5	N/A		5 0 0
a description of operational parameters related to the activity, such ii as maximum rates of production, process limits, performance limits and parameters relating to equipment and infrastructure.	5	N/A		5 0 0

Enviro	nmental Assessment Act			
No	Is it subject to EA?			
EBR				
Yes	Is the proposal subject to EBR?			
	e EBR proposal abstract confirmed with the applicant / consultant? (N/A & Noise)		ives	
	proper Environmental Bill of Rights (EBR) / Environmental Registry ption been provided?	10	No	10 0 10
Consu	iltation / Notification			
No	Was there preconsultation with Ministry Staff?			
No	Was there consultation with the public? (NA for wastewater)			
No	Was there consultation with First Nations & Métis?			
Site In	formation			
No	Does the NEPDA or the ORMCA apply to the Site?			
Land C operati	owner, contact information and signed letter of consent to install and e	10	N/A	10 0 0
Operat	ing Authority name, contact information	10	N/A	10 0 0
Source	e Protection			
N/A	Is the proposed activity located in vulnerable area identified in the source protection interactive mapping tool?			
Financ	ial Assurance (FA) Calculation			
No	Is the application subject to Financial Assurance requirements? (N/A for air, noise & wastewater)			

Air Section

0 out of 0

	<u>د</u>		
Required Documentation	Quality	Yes, No, N/A	Comments
EASR Eligiability		31 331 331 331	
Is the activity or activities EASR eligible?	Π		
Regulation 419 Compliance Requirements	1		
Was a North American Industry Classification System (NAICS) code	20		
submitted?			
Enter NAICS code:			
Is this a schedul	e 4 or Sch	nedule 5?	
s same structure contamination applicable and addressed?			
Which Reg. 419 instruments have been identified in the application(as referred to in section 5.1.3 of the ECA application form)			
Speed up Request (section 20(4))	1		
Modelling Request 7(1) Met Data Request 13(1)	1		
Technical Standard for some contaminants	1		
Technical Standard for ALL Contaminants	-		
Site Specific Standard Section 4(2) adjacent property	┨		
Other			
Applicable Compliance Point	1		
This application is eligible for Schedule 3 Standards Only			
Applicable Dispersion Modelling Must use AERMOD v 14134 or Screen 3 to assess offsite POI impacts			
Must use standard modelling data set			
ESDM Report			
Was the ESDM report submitted?	40		
ESDM Checklist, signed & dated by applicant & technical contact	20		
Introduction and Facility Description			
The Facility Description should be provided in adequate detail to select and justify appropriate facility operating conditions	1		
Facility Production Limit, Limited Operational Flexibility approvals only	1		
Process flow diagram in accordance with facility description and process flow diagram	1		
Operating schedule provided	1		
Details of proposed air pollution control equipment:			
1 Pollution control equipment	4		
2 Description of emission sources controlled	4		
Executive Summary			
Overview of the ESDM report and Emissions Summary Table	2		

initial Identification of Sources and Contaminants & Assessment of the	Significa	nce of Sou	rces & Contaminants
Sources & Contaminants Identification Table			
1 Source Description or Title	4		
2 General Location	4		
3 Contaminants	4		
4 Significant (Yes or No)	4		
4a Was justification for non-significant sources provided (N/A for	4		
significant sources)?	4		
Operating Conditions, Emission rate estimating and Data Quality			
or each contaminant, description of the facility operating condition(s)	4		
Detailed sample calculations provided	4		
Source Summary Table			
Source summary table provided in accordance with section 26(1) of O. Reg. I19			
1 Source Identifier	2		
1 Source Description	2		
2 Stack Volumetric Flow Rate (m³/s)	2		
3 Stack Exit Gas Temperature (°C)	2		
4 Stack Inner Diameter (m)	2		
Stack Height Above Grade (m)	2		
1 Stack Height Above Roof (m)	2		
2 Source Coordinates (x,y) (m)	2	GARE ARE ARE SE	
3 Contaminant	2		
4 Contaminant CAS (Chemical Abstracts Service) #	2		
5 Maximum Emission Rate (g/s)	2		
6 Averaging Period (hours)	2		
7 Emission Estimating Technique	2		
8 Emissions Data Quality	2	gn meni meni meni Gn	
9 % of Overall Emissions	2		
Minimum Site Plan requirements provided in accordance with section 2	3(1) of O.	Reg. 419	and as per Reg. 255:
Was the Site Plan submitted?	40		
ocation of all air sources	20		
Property boundary of the site of the activity, including geographic coordinates	2		
ocations of buildings, structures, roads, railway tracks, paved areas, site encing and pollution control devices (roof plan)	2		
Boundary of Lake Simcoe watershed, Niagara Escarpment Planning Area, Dak Ridges Moraine Area or Protected Countryside that is within 125 metres of the site	2		
Site zoning (for type of activity)	2		
North Arrow	2		
Drawing is big enough to read	10		
Legend	2		
Fully labelled, measurements/dimensions expressed in metric value	5		

	ssion Summary Table application is eligible for Schedule 3 Standards Only		
Was	the correct POI limit schedule used for assessment?	40	
1	Contaminant Name	2	
2	Contaminant CAS#	2	
3	Total Facility Emission Rate (g/s)	2	
4	Air Dispersion Model Used	2	
5	Maximum POI Concentration (μg/m³)	2	
6	Averaging Period (hours)	2	
7	MOE POI Limit (µg/m³)	2	
8	Limiting Effect Percentage of MOE POI Limit	2	an in in in
	, in the second		
10	Do all the POI concentrations meet MOE criterion? Do all of the contaminants listed have a MOE POI Limit?	40	
12	Has the applicant completed Supporting Information for a Maximum Ground Level Concentration Acceptability Request for Compounds	30	
hak.	with no Ministry POI Limit: 2016 Phased-in Contaminants		
	Does the emission summary table include any of the following contaminants? Benzene; 1, 3-Butadiene; Chromium (0,II,III); Chromium (VI); Dioxins, furans and dioxin-like PCBs; Manganese & manganese compounds; Nickel and nickel compounds; Benzo-a-pyrene; Uranium and uranium compounds (PM10 fraction) (Applies only for Schedule 3 standards)		
1	Was the annual average provided?	2	
2	Was the annual assessment value (AAV) provided?	2	
3	Was the URT provided?	2	
4	Do these contaminants meet the AAV, annual average, and URT criteria?	20	
Des	cription of the way the approved model was used		
Musi Has	use AERMOD v 14134 or Screen 3 to assess offsite POI impacts use standard modelling data set the correct version of dispersion modelling been used for	40	
ass e	ssment? Is the Dispersion Modelling Input Summary Table provided	2	
	Dispersion Modelling printout of input/output sheet	2	
	Digital input/output files for dispersion modelling	2	
Othe	Digital input/output files for dispersion modelling or Ministry Air Compliance Requirements		

******	or Ministry Air Compilance Requirements		
******	or Ministry Air Compliance Requirements any of the following included in the application? Emission Limits for Internal Combustion Engines used for Non-		
******	ary Ministry Air Compliance Requirements any of the following included in the application? Emission Limits for Internal Combustion Engines used for Non- Emergency Power Generation		
*******	ary Ministry Air Compliance Requirements any of the following included in the application? Emission Limits for Internal Combustion Engines used for Non- Emergency Power Generation Guideline A-1 Biomedical Waste Incinerators		
*******	ary Ministry Air Compliance Requirements any of the following included in the application? Emission Limits for Internal Combustion Engines used for Non- Emergency Power Generation Guideline A-1 Biomedical Waste Incinerators Guideline A-5 Stationary Combustion Turbines		
*******	ary of the following included in the application? Emission Limits for Internal Combustion Engines used for Non- Emergency Power Generation Guideline A-1 Biomedical Waste Incinerators Guideline A-5 Stationary Combustion Turbines Guideline A-7 New Municipal Waste Incinerators		
********	ary Ministry Air Compliance Requirements any of the following included in the application? Emission Limits for Internal Combustion Engines used for Non-Emergency Power Generation Guideline A-1 Biomedical Waste Incinerators Guideline A-5 Stationary Combustion Turbines Guideline A-7 New Municipal Waste Incinerators Guideline A-8 CWS for Hg & D/F (HazWaste Incinerators, iron & steel)		
********	ary of the following included in the application? Emission Limits for Internal Combustion Engines used for Non-Emergency Power Generation Guideline A-1 Biomedical Waste Incinerators Guideline A-5 Stationary Combustion Turbines Guideline A-7 New Municipal Waste Incinerators Guideline A-8 CWS for Hg & D/F (HazWaste Incinerators, iron & steel) Guideline A-9 NOx Emissions from Boilers and Heaters		
	any of the following included in the application? Emission Limits for Internal Combustion Engines used for Non- Emergency Power Generation Guideline A-1 Biomedical Waste Incinerators Guideline A-5 Stationary Combustion Turbines Guideline A-7 New Municipal Waste Incinerators Guideline A-8 CWS for Hg & D/F (HazWaste Incinerators, iron & steel) Guideline A-9 NOx Emissions from Boilers and Heaters CEMS		
********	any of the following included in the application? Emission Limits for Internal Combustion Engines used for Non-Emergency Power Generation Guideline A-1 Biomedical Waste Incinerators Guideline A-5 Stationary Combustion Turbines Guideline A-7 New Municipal Waste Incinerators Guideline A-8 CWS for Hg & D/F (HazWaste Incinerators, iron & steel) Guideline A-9 NOx Emissions from Boilers and Heaters CEMS Opacity, Source testing		
********	any of the following included in the application? Emission Limits for Internal Combustion Engines used for Non-Emergency Power Generation Guideline A-1 Biomedical Waste Incinerators Guideline A-5 Stationary Combustion Turbines Guideline A-7 New Municipal Waste Incinerators Guideline A-8 CWS for Hg & D/F (HazWaste Incinerators, iron & steel) Guideline A-9 NOx Emissions from Boilers and Heaters CEMS Opacity, Source testing Tire Burning		
Was	ary of the following included in the application? Emission Limits for Internal Combustion Engines used for Non-Emergency Power Generation Guideline A-1 Biomedical Waste Incinerators Guideline A-5 Stationary Combustion Turbines Guideline A-7 New Municipal Waste Incinerators Guideline A-8 CWS for Hg & D/F (HazWaste Incinerators, iron & steel) Guideline A-9 NOx Emissions from Boilers and Heaters CEMS Opacity, Source testing Tire Burning Waste Derived Fuel Heaters Guideline A-13 (Control of air emissions from large wood fire		

Copy of dynamic completeness assessment tool version 6 2b March 22

Noise Section

Required Documentation	Quality So 7 N 8	Comments	13% 8
Stationary or mobile?			
Is the activity or activities EASR eligible?			
Are they more than 1 km from a receptor?			
What kind of noise documentation was provided?			
Did they provide Vibration Documentation?			
Is there any information to suggest that vibration is an issue (ex. complaints have been logged for this site) or are there significant vibration sources, such as stamping presses or forging hammers present at the facility?			

															_
	'	HZS C	ľ	Ë	Ė	6	7	÷	ŕ	·	Ė		Ť	0	Ė
	Car's dealway mobilityes	HUGHE													
	W/A Yes	Yes	ICA Audit folion		resc o tracer		susa u y	Dark (+a							
19, k 130	us	-			o base	-0 -0-x		40							
	This arridance is a cliquit for to broad in 2.2 and and. This arridance is a cliquit for to broad in 2.2 and and. This arridance is a cliquit for the broad in 5.2 and and. Only														
	Y may weal y magnify to grap you go wood, is a mark with a mark with a mark with a con- of in 170m, color. It is not specific to grap to grap you grap and the colors of discussive states con- of in 170m, color.														
	A sectivated surface to sulface in running to efercian 15 PM took ones, estimated, "backet And wyoffeet,														
	MPy out to reduce receiver an exercit car out together - 500 reductor AT 840 for Sector's secure of 5-se 701-m ato														
	Mean Code 2 M PMOD CALLESS AND														
	the country that is a part of the country that is a second of														
	Max constant and languages														
	Time.comb.clase4000 (wOmtwo.b.s.m.var.take.co														
	Hearnikwe referensite werg own larensetedub Hearnikwe rease te werg danse er redelling														
4	Was an of a read of regions, and a sould! Was a read of the 2010 just read.					Fymicea	04, 200	g gg of ing	a . o . u y	Mary Money St.	bertund at	d tave sev	en v • de •	A24.166+	an = 1 co
	Degrand as solom as Alabamen About 18 - When have had the Gallaning shall; Alignadia to Ahazmen About 18 - ended	De van casasa. Alaksement Alakse villar i Sanski vilki engres i ur Anna anna mar manda wardinga anna dalah dalah menjakan.	to owed chang	ralica.											
	Pd-variously/framings like of the environment of ARAMOD ?														
	de translars readabar en sez quando) Bea tre anticare - relabit te MD sa resido robito de la regolas y sivas) Treco a relabiment tre en regolas y sina -		Cease 13.7 Referressessor	Zaí kv.	ha.4121	Vehralu F.N	a de sus les) b form		herd a sto	100.e+)				
1)g =	44.E2 C00s												
	kratik 4 kratik 4 kratik 3	2	21 22 Mecalitre 22 11 12 June 134 32 21 Polit, Faire	eltione	Parise Core	y.e.									
	2:10년 4 2:10년 3	5 2	2410 tools 24120 0.15 15	n left er s	o Goalfei	Nes Hars	201-1								
	Araduk 3 Seratuk 4 Seratuk 4	4	Ditte of the Color	cal Man,	201.										
	Zerauk3 Zerauk3	3	12 bi 30 dies lan 12 fil Ocher lan 13 i Francy de	uoule u	real had	lve (cers	n kyye.	c) war-var							
	Sensivis 3	6 19	2511 to 1 and 20	and Malian	o reveal	ov Manufac	COLUMN TO SERVICE								
	Remarks Remarks Senatuks) N	55 (4) (5 %) (5) 55 20 (6 Cap. + 2 55 20 20 A 110, 4 a 55 6 (+ 2 %) (10 Cap.	an esul tguag euxab	eneralis desiren en labe	na veul	DANA MA	u ps u ps	ut:						E
=	Seratrics Seratrics	9	356 Franciscus. 36.22 Waster Feb. (No con this List	er house	Distant		E					Ħ			
			m mit lå i		E		E					E			
$\vdash =$	Very sow Opskry Assilization is be extended. Tagget Oss. In give suskry assilization of sustaid to leptoned between Tagget Oss. In give suskry assilization of sustaid to leptoned between Tagget Oss. In give suskry assilization of sustaid to leptoned between the suskry assilization of suskry ass			E	E	E	Amedica.	icc+-cal 4	EV DW A CE	mortax mike and Airle	and lee's	eal tovew			Ē
	Com de crede un such y un lavor, un sal se Opera. Sanat se COSe Suga 2				E							É			
raer ecoek de	2004 to as - stack upp 2 Hear organ halts			F	Ħ	E			F			E		Ē	Ē
DATE: 406.90	This are an allower for all to a revolutionary AUC.														
	High bifur Farmary Rose Sectioning			Ē	Ē										E
	High lefer Securdary Word Sector of Wall High Is for Securdary Wood Sector of														
	As Alase resultant visit of case of														
	The Naise Series in grides and demonstrate as in larger. Diest a tile region of an architect described in larger for the region of an architect described in larger for the series and the region of an architect described in larger for the region of an architect described in larger for the region of an architect described in larger for the region of an architect described in larger for the region of an architect described in larger for the region of the region of an architect described in larger for the region of th														
ter is los e	Yes land			Е	E				Е			E			Е
															E
140,000,00	Caracal to a city and to the faces, a sector from a so.			=											
	Concessed - Day Consessed Day Consessed - Day Consessed Day Consessed - Da														E
	Out of sea super-lates the replace resident resident of sea super-lates the replace to the reference of the resident of the re														
	Antices - tem pand and and trate tops lich value (s) Carryst town all Office is Order at Instead or Essent - vis														
raerector fo	Egities Checkwis small@fice allow A residence														
19014100.90	Van van die vers														
	New FCA. Are offers a conseq FCA. Consolinate of conseq FCA. Are subject to the conseq FCA. Are subject to the conseq FCA.														
	Min not the desired residence of a control of ICA Management of control of ICA														
Participation:	year freez descriptions of			 	=										
	Printy Row Section 19 See that these Sections Associations on the sections														
	Amove had a ferrary						_	_	_		_	-	_		-
a	Manage Ma														
	th rc														
	No re														
Pare access for	th rc														
Per acusa Sir	The second section of the section of the second section of the section of the second section of the sectio														
200 A SOL 40	Note: The state of														
	The second section of the section of the second section of the section of the second section of the sectio														
Contraction (in)	The second section of the section of the second section of the section of the second section of the sectio														
Participa for	The second of th														
Page 1 Cap Cap	The second of th														
/****************************	Service in the Bay of														
*******	Service in the Bay of														
Promise Code Co	The second of th														
7	The second of th														
	The second of th														
> + + + + + + + + + + + + + + + + + + +	Service of the state of the sta														
7 (200 A 100	The second of th														
2 (200 A 100	Service of the state of the sta														
7000 a (1000 ft)	Serval and 11 the depth of the Comment of the Comme														
New York	Service and the service and th	Chistus Control to Market Control Cont	Specific test												
	The state of the s	Commercial / Institutional Industrial Recreational	Specify ten												
>	Service to the state of the sta	Commercial / institutional	Specify team												
Narraen.	Service and the state of the st	Commendat if institutional Industrial Recreational Residential	Becdy ten												
Nervice (Service in the Service	Commendat if institutional Industrial Recreational Residential	Tipedit Nes												
	Service to the state of the sta	Commendat if institutional Industrial Recreational Residential	Specify text												
	Service of the servic	Commendat if institutional Industrial Recreational Residential	Tips of Lines												
	Service for the service of the servi	Commendat if institutional Industrial Recreational Residential	Specify term												
Section 1	Service to the state of the sta	Commendat if institutional Industrial Recreational Residential	Special tes												
Part Carte	Service to the state of the sta	Commendat if institutional Industrial Recreational Residential	Specificen												
	Service of the servic	Commendat if institutional Industrial Recreational Residential	Specify tex												
2000	Service and the state of the st	Commendat if institutional Industrial Recreational Residential	Decidy less												
Paris Garage	Service of the servic	Commendat if institutional Industrial Recreational Residential	Specific here.												
	Service of the servic	Commendat if institutional Industrial Recreational Residential	Special less												
The second secon	Service to the base of the Common Com	Commendat if institutional Industrial Recreational Residential	Special New												
	Service of the state of the sta	Commendat if institutional Industrial Recreational Residential	Specify test												
	Service and the state of the st	Connective Treatment Reserved Over Over													
	Service and the state of the st	Codin code / Fred Motors Research Research ORE 10 10 10 10 10 10 10 10 10 10 10 10 10 1	Size - 1 ended												
	Service of the state of the sta	Connective Treatment Reserved Over Over	Size - 1 ended												
	Service of the servic	Codin code / Fred Motors Research Research ORE 10 10 10 10 10 10 10 10 10 10 10 10 10 1	Size - 1 ended												
	Service of the state of the sta	Codin code / Fred Motors Research Research ORE	Size - 1 ended												

		,			-	-	-	-	_	-		м	u	-	
210	hours.	,	_	_	_	_	_		1	_			1	_	-
719	No.es			-		_	_	-	-	-	-	_	_	-	-
7.2	16-15		_	-			_	-	-		-	_	_	-	-
************									_	-	-			_	-
Z/I //www.iruma.ler	Carical de Spaint Amilianus	-		-					_	-	-			-	-
777				-					_					-	-
77.5	New .			-		_		-	_	-	-			_	-
77*	Are direct			$\overline{}$						$\overline{}$				_	
773	Cervolde a ·													_	
707	Reguler													_	
220	provide and use of the bidge								_					_	_
777	Reviewals I investigate uses as Physically														
777.	l .														
20 the factor is															
20	Na charan-comy of the systems on														
20	Resty edification on learness broked														
	Susse surgue for these thanks to the second subsection of the second su														
7.0	No assistance of a many brought	The state of the s													
7.0															
22 (06/09/00)															
24															
7:7	Assistance of the MAR of galacters are to the first														
2.0	France on A-D respectively and become number also for the reconstruction of the second								$\overline{}$					-	
20	Prosperie de directo de la major de la major de la facto de la constanta del constanta de la c													-	
21	Secret on Persons (server - 20(4))								$\overline{}$						
2-2	Matellina Resign (81)								-					-	-
24	Mer. Data Newton (201)														
21	Son on 4(2) abase in a reserve, tak se Arresamovas reservas r.														
202	No Paper of the Colombia														-
26	to See the sed month (e. 6.)														
2-1	Auly 2016 a Nacodin non regionaria de regiones. Altres como A Plane ser A region cosar.														
20	lebitorensia i less farenciadomisses provo sual farenciar en como en concerciones														
22	Probatics Switching A-1 , Plante see A-1 systems on .														
270	Includes Suideline A-B. Plane see A-reservoir .														
23.0	Problem Coldeline A-7 - Plante see A-1 - see control								$\overline{}$					$\overline{}$	
252	February Sanderine Artif. Planer see A respectively.								-						
750	Peludes Suidel et Adi, Plane see A rougeway.													-	
724	Problem CPMS, Place section overviews.														
233	Problems story power way 1g.7 backer & 700 server.														
774	Sephides we have eg. I have see A recommon.														
25.6	Includes wante de veel foel teases. I have see Ansare was .														
77	Indutes Guideline A-13. Plane see A-154 persons.														
720	Pedides actor in court in encountries. Plane see to successor.														
70															
25.1 Supplier Serve															
262		· ·													
	We Make a come in greater and fair mate in if Make does increase in was so broken, see Make dury office in			Ī											
76	No No se data ver was a viso vidad					ĺ	ĺ								
200	Assistance to the city big for Permany Resources														
70	May usua date und the faring Responser Harnes so have defended														
25.0	No Scaled Accuracy or Plansy browned for Nose														
700	Arabana	The state of the s													
700	Re See No sea weed for Rose			Ī											
200	Proto rein doct not de moneta accompliance for News														
	Alaborom Abian Flan reconstructed for Years														
217	We read control read to the several and cold are a control														
21.0	to mediantics of engines separe 2018 covers of mod														



Ministry of the Environment and Climate Change Ministère de l'Environnement et de l'Action en matière de changement climatique

COMMENT / MEMORANDUM TO FILE

Document Author:	Didier Funakoshi
Created On:	2016/04/04
C of A:	M&P Sewage CofA
Client:	175 Main Street Regional Inc.
Project Description:	
Reference Number:	8514-A8LM3F
Subject:	Source Protection Assessment
Nata	

Notes:

This application has been screened using the Source Protection Information and Policy Search Tool and it was determined that the activity is not considered a significant drinking water threat and no source protection policies apply.

source protection@ontario.ca.

You may search by address, city name, postal code or see help for advanced options.

175 Main Street, Ottawa Search | Clear

The map has been navigated to, or near 175 Main Street, Ottawa. Please verify the location for accuracy. If you want to change the location, drag the red pin to that location.



NINCHARING MARKET AND		1	Legend		
	Source Protection Areas (SPA)		Lots and Concessions		Municipal Boundaries
	Issue Contributing Areas (ICA)		Event Based Areas (EBA)		Assessment Parcels
Intake	Protection Zones (IPZ)				
	IPZ 1	6 3	IPZ 2	Ø	IPZ 3
Weilhe	ead Protection Areas (WHPA)				
Ø	·WHPA A:		WHPA B	Ø	WHPA C and C1
Ø	WHPA D		WHPAE-GUDI		
Yulner	rable Scoring Areas (VSA)				
C3	0 to 3.9	α	4 to 7.9		
C3	8 to 8.9	CS	9 to 10		

Search Results

Location Information

Latitude: 45,409513 Longitude: 75,678129

UTM Zone: 18 Easting: 446935 Northing: 5028667

Upper Tier Municipality Name: N/A

Single and/or Lower Tier Municipality Name: CITY OF OTTAWA

Township. Concession and Lot: NEPEAN

Assessment Roll Number: N/A

MPAC Street Address: N/A

Source Water Protection Details for Location

Source Protection Area: Rideau Valley

intake Protection Zone: No

Wellnead Protection Area: No

WHPAE (GUDI): No

Issue Contributing Area: No

Significant Groundwater Recharge Area: No.

Highly Vulnerable Aquifer: Yes; score is 6

Event Based Area: No

To see if any land activities are restricted, check the policies in the source protection plan (link to external website).

information is current as of: 2016-02-08.

XIIX	Document Links and	Insert Comments Here	
X	Comments:		
×	***************************************		
CIX IX	Attachment Names:		



Record of Site Condition Under Part XV.1 of the Environment Protection Act

Summary

Record of Site Condition Number	222542
Date Filed to Environmental Site Registry	2016/10/24
Certification Date	2016/08/16
Current Property Use	Residential
Intended Property Use	Residential
Certificate of Property Use Number	No CPU
Applicable Site Condition Standards	Full Depth Generic Site Conditions Standard, with Non-potable Ground Water, Coarse Textured Soil, for Residential property use
Property Municipal Address	175 MAIN STREET, OTTAWA, ON, K1S 1C3

Notice to Readers Concerning Due Diligence

This record of site condition (RSC) has been filed in the Environmental Site Registry to which the public has access and which contains a notice advising users of the Environmental Site Registry who have dealings with any property to consider conducting their own due diligence with respect to the environmental condition of the property, in addition to reviewing information in the Environmental Site Registry.

Contents of this Record of Site Condition

This RSC consists of this document which is available to be printed directly from the Environmental Site Registry as well as all supporting documentation indicated in this RSC to have been submitted in electronic format to the Ministry of the Environment and Climate Change.

Part 1: Property Ownership, Property Information and Owner's Certifications

Information about the owner who is submitting or authorizing the submission of the record of site condition

Owner name	GREYSTONE VILLAGE INC.
Authorized person	DAVID KARDISH
Mailing address	1737 WOODWARD DRIVE, 2ND FLOOR, OTTAWA Ontario, Canada
Postal Code	K2C 0P9
Phone	(613) 230-2100
Fax	
Email address	dkardish@regionalgroup.com

Information about the agent

Agent name	PAUL A HURST
Mailing address	1931 ROBERTSON ROAD, OTTAWA Ontario, Canada
Postal Code	K2H 5B7
Phone	(613) 592-9600
Fax	(613) 592-9601
Email address	phurst@golder.com

Record of site condition property location information

Municipal address(es)	175 MAIN STREET, OTTAWA, ON K1S 1C3
Municipality	Ottawa
Legal description	See attached Lawyer's letter
Assessment roll number(s)	06-14-031-601-61900
Property identifier number(s)	04203-0761 (LT)

Record of site condition property geographical references

Coordinate system	UTM
Datum	NAD 83
Zone	18
Easting	447,195.26
Northing	5,028,625.84

Record of site condition property use information

The following types of property uses are defined by the Regulation: Agricultural or other use, Commercial use, Community use, Industrial use, Institutional use, Parkland use, and Residential use.

Current property use	Residential
Intended property use	Residential
Certificate of property use has been issued under section 168.6 of the Environmental Protection Act	No

<u>Please see the signed statements of property owner, or agent, or receiver at the end of this record of site condition</u>

The rest of this page has been left intentionally blank

Part 2: List of reports, summary of site conditions and qualified person's statements and certifications

Qualified person's information

Name	PAUL A HURST
Type of licence under Professional Engineers Act	Licence
Licence number	100103139
Quallified person's employer name	GOLDER ASSOCIATES LTD.
Mailing address	1931 ROBERTSON ROAD, OTTAWA Ontario, K2H 5B7 Canada
Phone	(613) 592-9600
Fax	(613) 592-9601
Email address	phurst@golder.com

Municipal information

Local or single-tier	Ottawa
municipality	

Ministry of the Environment and Climate Change District Office

District office	Ottawa District Office
District office address	2430 Don Reid Drive, Ottawa ON K1H 1E1

Phase one environmental site assessment report

Document used as the phase one environmental site assessment report and updates in submitting the record of site condition for filing

The date the last work on all of the records review, interviews and site reconnaissance	(yyyy/mm/dd)
components of the phase one environmental site assessment was done (refer to clause 28(1) (a) of O. Reg. 153/04)	2016-08-03

Type of report	Report title	Date of report (yyyy/mm/dd)		Name of consulting company
Phase one environmental site assessment	Phase I Environmental Site Assessment, Oblates Property, 175 Main Street, Ottawa, Ontario. Project Number 14 1122 0005 (1100)	2016-05-01	Tim Robertson, P.Eng., QP (ESA)	GOLDER ASSOCIATES LTD.
Update to phase one environmental site assessment	Phase One Environmental Site Assessment Update, RSC #2 - 175 Main Street, Ottawa, Ontario, Project Number 1525113/1000/2	2016-09-08	Paul Hurst, P.Eng., QP (ESA)	GOLDER ASSOCIATES LTD.

Reports and other documents related to the phase one environmental site assessment

Reports and other documents relied upon in certifying the information set out in section 10 of Schedule A or otherwise used in conducting the phase one environmental site assessment

Report title	Date of report (yyyy/mm/dd)	_	Name of consulting company
N/A			

Phase two environmental site assessment report

Document used as the phase two environmental site assessment report and updates in submitting the record of site condition for filing

The date the last work on all of the planning of the site investigation and conducting the site (yy	/yyy/mm/dd)
investigation components of the phase two environmental site assessment was done (refer to clause 33.5(1)(a) of O. Reg. 153/04)	016-08-16

Type of report	Report title	Date of report (yyyy/mm/dd)	_	Name of consulting company
Phase two environmental site assessment	Phase Two Environmental Site Assessment, Oblates Property, RSC #2, 175 Main Street, Ottawa, Ontario. Project Number 1525113/1000/2		,	GOLDER ASSOCIATES LTD.

Reports and other documents related to the phase two environmental site assessment

Reports and other documents relied upon in making any certifications in the record of site condition for the purposes of Part IV of Schedule A or otherwise used in conducting the phase two environmental site assessment

Report title	Date of report (yyyy/mm/dd)	_	Name of consulting company
N/A			

Environmental condition

Section 41 applies?	No
Section 43.1 applies?	No

Site condition information

Certification date (yyyy/mm/dd)	2016/08/16
Total area of record of site condition property (in hectares)	3.56823
Number of any previously filed record of site condition that applies to any part of the record of site condition property	
Number of any previously filed transition notice that applies to any part of the record of site condition property	
Soil texture	Coarse
Assessment/restoration approach	Full depth generic
Site investigation includes the investigation, sampling and analysis of ground water?	Yes
Is there soil present that is sufficient to investigate, sample and analyze soil on, in or under the property in accordance with s. 6, Schedule E of O.Reg. 153/04?	Yes
Site investigation includes the investigation, sampling and analysis of soil on, in or under the property which is used in the record of site condition?	Yes
Name of the laboratory used to analyze any samples collected of soil, ground water or sediment	MAXXAM ANALYTICS
Ground water condition (potable, non-potable)	Non-potable
Applicable site condition standard	TABLE 3
Local or single-tier municipality non-potable written notification date	2016/05/03

Table 1 – Maximum contaminant concentrations compared to applicable site condition standards Measured concentration for contaminants in soil

Cont	aminant e		kimum centration	Applicable site condition	
1	Chromium VI		1.4	8	μg/g
2	Mercury	<	0.05	0.27	μg/g
3	Acenaphthene	<	0.005	7.9	μg/g
4	Acenaphthylene		0.0077	0.15	μg/g
5	Anthracene		0.0055	0.67	μg/g
6	Benz[a]anthracene		0.048	0.5	μg/g
7	Benzo[a]pyrene		0.042	0.3	μg/g
8	Benzo[b]fluoranthene		0.068	0.78	μg/g
9	Benzo[ghi]perylene		0.027	6.6	μg/g
10	Benzo[k]fluoranthene		0.028	0.78	μg/g
11	Chrysene		0.052	7	μg/g
12	Dibenz[a h]anthracene		0.0099	0.1	μg/g
13	Fluoranthene		0.094	0.69	μg/g
14	Fluorene	<	0.005	62	μg/g
15	Indeno[1 2 3-cd]pyrene		0.028	0.38	μg/g
16	Methlynaphthalene, 2-(1-) ***		0.032	0.99	μg/g
17	Naphthalene		0.017	0.6	μg/g
18	Phenanthrene		0.034	6.2	μg/g
19	Pyrene		0.074	78	μg/g
20	Barium		390	390	μg/g
21	Beryllium		1.3	4	μg/g
22	Boron (total)		7	120	μg/g
23	Cadmium		0.2	1.2	μg/g
24	Chromium Total		130	160	μg/g
25	Cobalt		22	22	μg/g
26	Copper		72	140	μg/g
27	Lead		9	120	μg/g
28	Molybdenum		0.71	6.9	μg/g
29	Nickel		76	100	μg/g
30	Silver	<	0.2	20	μg/g
31	Thallium		0.52	1	μg/g
32	Uranium		2.5	23	μg/g
33	Vanadium		86	86	μg/g
34	Zinc		150	340	μg/g

Table 1 – Maximum contaminant concentrations compared to applicable site condition standards (Continued) Ground water

Cont	taminant e		kimum centration	Applicable site condition	Unit of measure
1	Acetone	<	10	130000	μg/L
2	Bromomethane	<	0.5	5.6	μg/L
3	Carbon Tetrachloride	<	0.2	0.79	μg/L
4	Chlorobenzene	<	0.2	630	μg/L
5	Chloroform	<	0.2	2.4	μg/L
6	Dichlorobenzene, 1,2-	<	0.5	4600	μg/L
7	Dichlorobenzene, 1,3-	<	0.5	9600	μg/L
8	Dichlorobenzene, 1,4-	<	0.5	8	μg/L
9	Dichlorodifluoromethane	<	1	4400	μg/L
10	Dichloroethane, 1,1-	<	0.2	320	μg/L
11	Dichloroethane, 1,2-	<	0.5	1.6	μg/L
12	Dichloroethylene, 1,1-	<	0.2	1.6	μg/L
13	Dichloroethylene, 1,2-cis-	<	0.5	1.6	μg/L
14	Dichloroethylene, 1,2-trans-	<	0.5	1.6	μg/L
15	Dichloropropane, 1,2-	<	0.2	16	μg/L
16	Dichloropropene,1,3-	<	0.5	5.2	μg/L
17	Ethylene dibromide	<	0.2	0.25	μg/L
18	Hexane (n)	<	1	51	μg/L
19	Methyl Ethyl Ketone	<	10	470000	μg/L
20	Methyl Isobutyl Ketone	<	5	140000	μg/L
21	Methyl tert-Butyl Ether (MTBE)	<	0.5	190	μg/L
22	Methylene Chloride	<	2	610	μg/L
23	Styrene	<	0.5	1300	μg/L
24	Tetrachloroethane, 1,1,1,2-	<	0.5	3.3	μg/L
25	Tetrachloroethane, 1,1,2,2-	<	0.5	3.2	μg/L
26	Tetrachloroethylene	<	0.2	1.6	μg/L
27	Trichloroethane, 1,1,1-	<	0.2	640	μg/L
28	Trichloroethane, 1,1,2-	<	0.5	4.7	μg/L
29	Trichloroethylene	<	0.2	1.6	μg/L
30	Trichlorofluoromethane	<	0.5	2500	μg/L
31	Vinyl Chloride	<	0.2	0.5	μg/L
32	Acenaphthene	<	0.05	600	μg/L
33	Acenaphthylene	<	0.05	1.8	μg/L
34	Anthracene	<	0.05	2.4	μg/L
35	Benz[a]anthracene	<	0.05	4.7	μg/L

...Continued on next page

Table 1 – Maximum contaminant concentrations compared to applicable site condition standards (Continued) Ground water

Continued from previous page....

Cont	aminant e			imum centration	Applicable site condition	Unit of measure
36	Benzo[a]pyrene			0.029	0.81	μg/L
37	Benzo[b]fluoranthene	<	<	0.05	0.75	μg/L
38	Benzo[ghi]perylene	<	<	0.05	0.2	μg/L
39	Benzo[k]fluoranthene	<	<	0.05	0.4	μg/L
40	Chrysene	<	<	0.05	1	μg/L
41	Dibenz[a h]anthracene	<	<	0.05	0.52	μg/L
42	Fluoranthene	<	<	0.11	130	μg/L
43	Fluorene	<	<	0.05	400	μg/L
44	Indeno[1 2 3-cd]pyrene	<	<	0.05	0.2	μg/L
45	Methlynaphthalene, 2-(1-) ***			0.075	1800	μg/L
46	Naphthalene			0.075	1400	μg/L
47	Phenanthrene			0.12	580	μg/L
48	Pyrene			0.11	68	μg/L
49	Barium			230	29000	μg/L
50	Beryllium	<	<	0.5	67	μg/L
51	Boron (total)			62	45000	μg/L
52	Cadmium	<	<	0.1	2.7	μg/L
53	Chromium Total	<	<	5	810	μg/L
54	Cobalt			1.8	66	μg/L
55	Copper			2.1	87	μg/L
56	Lead	<	<	0.5	25	μg/L
57	Molybdenum			31	9200	μg/L
58	Nickel			4.8	490	μg/L
59	Silver	<	<	0.1	1.5	μg/L
60	Thallium			0.089	510	μg/L
61	Uranium			5.1	420	μg/L
62	Vanadium			1.6	250	μg/L
63	Zinc			8	1100	μg/L
64	Benzene	<	<	0.2	44	μg/L
65	Ethylbenzene	<	<	0.2	2300	μg/L
66	Toluene	<	<	0.2	18000	μg/L
67	Xylene Mixture	<	<	0.4	4200	μg/L

Remedial action and mitigation

Remediated soils

Estimated quantities of the soil, if any, originating at and remaining on the record of site condition property that have been remediated, at a location either on or off the property, to reduce the concentration of contaminants in the soil. Indicate the remediation process or processes used and the estimated amount of soil remediated by each identified process.

Soil remediation process	Estimated quantity of soil (in ground-volume in cubic metres)

Description of remediation

Description of any action taken to reduce the concentration of contaminants (including soil removals) on, in or under the record of site condition property.

Impacted soil was removed from the property and disposed of at a licensed waste disposal site.

Soil or sediment removed and not returned

Estimated quantities of soil or sediment, if any, removed from and not returned to the record of site condition property.

Estimated quantity of soil (in ground-volume in cubic metres)	25,572.6
Estimated quantity of sediment (in ground-volume in cubic me	etres)

Soil brought to the property

Estimated quantity of the soil, if any, being brought from another property to and deposited at the record of site condition property, not including any soil that may have originated at but been remediated off the record of site condition property and that is identified in section 28 of Schedule A.

Estimated quantity of soil brought to the property	
(in ground-volume in cubic metres)	

Ground water control or treatment measures

Ground water control or treatment measures the certification date for the purpose of submitting t	hat were required for the record of site condition property prior to the the record of site condition for filing.
None required.	
Ground water control or treatment measures the certification date.	hat are required for the record of site condition property after the
None required.	
Estimated volume of ground water, if any, remo	oved from and not returned to the record of site condition property.

Other activities including risk management measures

Constructed works that prior to the certification date for the purpose of submitting the record of site condition for filing, were required to control or otherwise mitigate the release or movement of known existing contaminants at the record of site condition property.

None required.

Constructed works that after the certification date, are required to control or otherwise mitigate the release or movement of known existing contaminants at the record of site condition property.

None required.

Monitoring or Maintenance

Soil Management Measures

Soil monitoring requirements or any requirements for care, maintenance or replacement or any monitoring or control works for known existing contaminants, if any, on the record of site condition property, after the certification date.

None required.

Ground water management measures

Ground water monitoring requirements or requirements for care, maintenance or replacement of any monitoring or control works or known existing contaminants, if any, on the record of site condition property, after the certification date.

None required.

Remediated or removed soil, sediment or ground water from near property boundary

Has any soil, sediment or ground water at the record of site condition property that is or was
located within 3 metres of the record of site condition property boundary been remediated or
removed for the purpose of remediation?

Yes

D Qualified person's statements and certifications

As the qualified person, I certify that: A phase one environmental site assessment of the record of site condition property, which includes the evaluation of the information gathered from a records review, site reconnaissance, interviews, a report and any updates required, has been conducted in accordance with the regulation by or under the supervision of a qualified person as required by the regulation. A phase two environmental site assessment of the record of site condition property, which includes the evaluation of the information gathered from planning and conducting a site investigation, a report, and any updates required, has been conducted in accordance with the regulation by or under the supervision of a qualified person as required by the regulation. The information represents the site conditions at the sampling points at the time of sampling only and the conditions between and beyond the sampling points may vary. As of 2016/08/16, in my opinion, based on the phase one environmental site assessment and the phase two environmental site assessment, and any confirmatory sampling, there is no evidence of any ✓ contaminants in the soil, ground water or sediment on, in or under the record of site condition property that would interfere with the type of property use to which the record of site condition property will be put, as specified in the record of site condition. Ground water sampling has been conducted in accordance with the regulation by or under the supervision of a qualified person as required by the regulation. I have, within the six months immediately before the submission of this record of site condition, given written notice of intention to apply non-potable ground water site condition standards to the clerk of the local municipality in which the property is located and the clerk of any upper-tier municipality in which the property is located. As of 2016/08/16, in my opinion, based on the phase one and phase two environmental site assessments and any confirmatory sampling, the record of site condition property meets the applicable full depth generic site condition standards prescribed by section 37 of the regulation for all contaminants prescribed by the regulation in relation to the type of property use for which this record of site condition is filed, except for those contaminants (if any) specified in this record of site condition at Table 2, maximum contaminant concentrations compared to standards specified in a risk assessment. As of 2016/08/16, the maximum known concentration of each contaminant in soil, sediment and ground water at the record of site condition property for which sampling and analysis has been performed is specified in this record of site condition at Table 1, maximum contaminant concentrations compared to applicable full depth generic site condition standards. ✓ I am a qualified person and have the qualifications required by section 5 of the regulation. ☑ I have in place an insurance policy that satisfies the requirements of section 7 of the regulation. I acknowledge that the record of site condition will be submitted for filing in the Environmental Site Registry, that records of site condition that are filed in the Registry are available for examination by the public and that the Registry contains a notice advising users of the Registry who have dealings with any property to consider conducting their own due diligence with respect to the environmental condition of the property, in addition to reviewing information in the Registry. The opinions expressed in this record of site condition are engineering or scientific opinions made in accordance ✓ with generally accepted principles and practices as recognized by members of the environmental engineering or science profession or discipline practising at the same time and in the same or similar location. I do not hold and have not held and my employer GOLDER ASSOCIATES LTD. does not hold and has not held a direct or indirect interest in the record of site condition property or any property which includes the record of site condition property and was the subject of a phase one or environmental site assessment or risk assessment upon which this record of site condition is based. To the best of my knowledge, the certifications and statements in this part of the record of site

✓ By signing this record of site condition, I make no express or implied warranties or guarantees.

condition are true as of 2016/08/16.

By checking the boxes above, and entering my membership/licence number in this submission, I, PAUL A HURST, a qualified person as defined in section 5 of O. Reg. 153/04 am, on 2016/09/16:

- a) signing this record of site condition submission as a qualified person; and
- b) making all certifications required as a qualified person for this record of site condition.

✓ I agree

Additional documentation provided by property owner or agent

The following documents have been submitted to the Ministry of the Environment and Climate Change as part of the record of site condition

Certificate of status or equivalent for the owner

Authorization for agent to submit record of site condition for filing

Lawyer's letter consisting of a legal description of the property

Copy of any deed(s), transfer(s) or other document(s) by which the record of site condition property was acquired

A Current plan of survey

Area(s) of potential environmental concern

Table of current and past uses of the phase one property

Phase 2 conceptual site model

Owner or agent certification statements

As an agent acting on behalf of the owner of the record of site condition property:

- 1. I acknowledge that the record of site condition will be submitted for filing in the Environmental Site Registry, that records of site condition that are filed in the Registry are available for examination by the public and that the Registry contains a notice advising users of the Registry who have dealings with any property to consider conducting their own due diligence with respect to the environmental condition of the property, in addition to reviewing information in the Registry.
- 2. I have conducted reasonable inquiries to obtain all information relevant to this record of site condition, including information from the other current owners of the record of site condition property named in this part of the record of site condition and I have obtained all information relevant to this record of site condition of which I am aware.
- 3. I have disclosed all information referred to in paragraph 2 to any qualified person named in this record of site condition.
- 4. To my knowledge, the statements made in this part of the record of site condition are true as of September 9, 2016.
- 5. I have ensured that access to the entire property, including the phase one property, any phase two property and the record of site condition property, has been afforded to the qualified person and to persons supervised by the qualified person, for purposes of conducting the site reconnaissance.

I certify that I have been authorized by the owner of the record of site condition property to make the statements prescribed by this section on their behalf and that the owner of the record of site condition property has read and understands the statements being made on their behalf.

Name of the agent: Paul Hurst, P.Eng.

Signature

and Thurst

Date signed: September 9, 2016

Ministry of the Environment and Climate Change

Environmental Approvals Access and Service Integration Branch

135 St. Clair Avenue West

1st Floor

Toronto ON M4V 1P5 Tel.: 416 314-8001 Fax: 416 314-8452

Ministère de l'Environnement et de l'Action en matière de changement climatique

Direction de l'accès aux autorisations environnementales et de l'intégration des services

135, avenue St. Clair Ouest Rez-de-chaussée Toronto ON M4V 1P5

Tél: 416 314-8001 Téléc.: 416 314-8452



Via Email

November 3, 2017

DAVID KARDISH GREYSTONE VILLAGE INC. 1737 WOODWARD DRIVE, 2ND FLOOR OTTAWA ON K2C 0P9

Dear DAVID KARDISH:

Record of Site Condition Number 224044 Has Been Filed in the Environmental Site Registry for 175 MAIN STREET, OTTAWA

Pursuant to paragraph 3 of subsection 168.4(3.1) of the Environmental Protection Act, this is a written acknowledgment that Record of Site Condition (RSC) number 224044 has been filed in the Environmental Site Registry on November 3, 2017.

An electronic copy of this RSC can be viewed and downloaded from the Environmental Site Registry located here:

https://www.lrcsde.lrc.gov.on.ca/BFISWebPublic/pub/searchFiledRsc_search?request_locale=en

If you have any questions or require additional information, please contact Colin Lacey, Brownfields Filing and Review, at 416-326-2945.

Regards,

Colin Lacey Director

C-717 (-~)

Subsection 168.4(3), Environmental Protection Act

Attachment

Paul A. Hurst, Golder Associates Ltd. C:

District Manager, Ottawa District Office, MOECC

File No.: 18-206

Grant Paterson

From: Public Information Services <publicinformationservices@tssa.org>

Sent: August 21, 2024 2:37 PM

To: **Grant Paterson**

Subject: RE: Search Records Request - PE6680

External Email: Do not click on links or open attachments unless you trust the sender.

NO RECORD FOUND IN CURRENT DATABASE

Hello,

Thank you for your request for confirmation of public information. TSSA has performed a preliminary search of TSSA's current database.

We confirm that there are no records in our current database of any fuel storage tanks at the subject address(es).

This is not a confirmation that there are no records in the archives. For a further search in our archives, please go to the TSSA Client Portal to complete an Application for Release of Public Information.

Please refer to How to Submit a Public Information Request (tssa.org) for instructions.

The associated fee must be paid via credit card (Visa or MasterCard).

Once all steps have been successfully completed you will receive your payment receipt via email.

TSSA does not make any representations or warranties with respect to the accuracy or completeness of any records released. The requestor assumes all risk in using or relying on the information provided.

If you have any questions or concerns, please do not hesitate to contact our Public Information Release team at publicinformationservices@tssa.org.

Kind regards,



Kimberly Gage | Public Information & Records Agent

Public Information 345 Carlingview Drive Toronto, Ontario M9W 6N9

Tel: +1 416-734-3581 | Fax: +1 416-734-3568 | E-Mail: kgage@tssa.org

www.tssa.org









Winner of 2024 5-Star Safety Cultures Award

From: Grant Paterson < GPaterson@patersongroup.ca>

Sent: Wednesday, August 21, 2024 1:28 PM

To: Public Information Services <publicinformationservices@tssa.org>

Subject: Search Records Request - PE6680

[CAUTION]: This email originated outside the organisation.

Please do not click links or open attachments unless you recognise the source of this email and know the content is safe.

Good Afternoon,

Could you please complete a search of your record for underground/aboveground storage tanks, historical spills, or other incidents/infractions for the following address in Ottawa, Ontario:

Main Street: 155, 175, 185

Deschatelets Avenue: 295, 325, 355, 360

Des Oblats Avenue: 15

Thanks, Grant Paterson



Grant Paterson

Junior Environmental Inspector TEL: (613) 226-7381 ext. 344 CELL: (343) 961-5549 DIRECT: (613) 800-5584 9 AURIGA DRIVE OTTAWA ON K2E 7T9 patersongroup.ca

This electronic message and any attached documents are intended only for the named recipients. This communication from the Technical Standards and Safety Authority may contain information that is privileged, confidential or otherwise protected from disclosure and it must not be disclosed, copied, forwarded or distributed without authorization. If you have received this message in error, please notify the sender immediately and delete the original message.



File Number: D06-03-24-0097

November 1, 2024

Grant Paterson Paterson Group Inc.

Sent via email GPaterson@patersongroup.ca

Dear Grant Paterson,

Re: Information Request

Ottawa, Ontario ("Subject Property")

Internal Department Circulation:

The Planning, Infrastructure and Economic Development Department has the following information in response to your request for information regarding the Subject Property:

- Environmental Remediation Unit: The City's Environmental Remediation Unit
 (ERU) has Phase One and Two Environmental Site Assessments that include
 these properties (Golder, 2016). Please contact ERU-UAE@ottawa.ca to obtain
 a copy of the report if required.
- Ottawa Public Health Environmental Health: all public inspection results are publicly available on the Ottawa Public Health website: https://www.ottawapublichealth.ca/en/public-health-services/public-health-inspections.aspx
- Sewer Use Program: No records were found for this property.
- Solid Waste Services: No records were found for this property.

Documents Provided:

HLUI Summary Report and HLUI Map

The HLUI Summary Report Excel spreadsheet identifies HLUI area, point and line features within 250 metres of the Subject Property, as shown on the provided HLUI Map PDF. Within 500 metres of the Subject Property, landfills and Environmental Risk Management Area (ERMA) are also identified if applicable.

For more information on how to interpret the HLUI data identified in the attached excel sheet ('ADDRESS – HLUI Summary report.xlsx'), please refer to the <u>Overview and User Guide</u>."

Additional information may be obtained by contacting:

Ontario's Environmental Registry

The Environmental Registry found at https://ero.ontario.ca/ contains "public notices" about environmental matters being proposed by all government ministries covered by the Environmental Bill of Rights. The public notices may contain information about proposed new laws, regulations, policies and programs or about proposals to change or eliminate existing ones. By using keys words i.e. name of proponent/owner and the address one can ascertain if there is any information on the proponent and address under the following categories: Ministry, keywords, notice types, Notice Status, Acts, Instruments and published date (all years).

The Ontario Land Registry Office

Registration of real property is recorded in the Ontario Land Registry Office through the Land Titles Act or the Registry Act. Documents relating to title and other agreements that may affect your property are available to the public for a fee. It is recommended that a property search at the Land Registry Office be included in any investigation as to the historic use of your property. The City of Ottawa cannot comment on any documents to which it is not a party.

Court House 161 Elgin Street 4th Floor Ottawa ON K2P 2K1 Tel: (613) 239-1230 Fax: (613) 239-1422

Ottawa Public Health

Ottawa Public Health inspects many different types of establishments. To view inspection results, please visit the Ottawa Public Health website: Public Health Public Health

Please note that Ottawa Public Health is not the lead agency on land use contamination in the City of Ottawa – contact the Ministry of Environment Conservation and Parks (MECP) for further information.

Please note, as per the HLUI Disclaimer, that the information contained in the HLUI database has been compiled from publicly available records and other sources of information. The HLUI may contain erroneous information given that the records used as sources of information may be flawed. For instance, changes in municipal addresses over time may introduce error. Accordingly, all information from the HLUI database is provided on an "as is" basis with no representation or warranty by the City with respect to the information's accuracy or exhaustiveness in responding to the request.

Furthermore, the HLUI database and the results of this search in no way confirm the presence or absence of contamination or pollution of any kind. This information is provided on the assumption that it will not be relied upon by any person for any purpose whatsoever. The City of Ottawa denies all liability to any persons attempting to rely on any information provided from the HLUI database.

Please note that in responding to your request, the City of Ottawa does not guarantee or comment on the environmental condition of the Subject Property. You may wish to contact the Ontario Ministry of Environment and Climate Change for additional information.

If you have any further questions or comments, please contact HLUI@ottawa.ca.

Sincerely,

Anna Liu

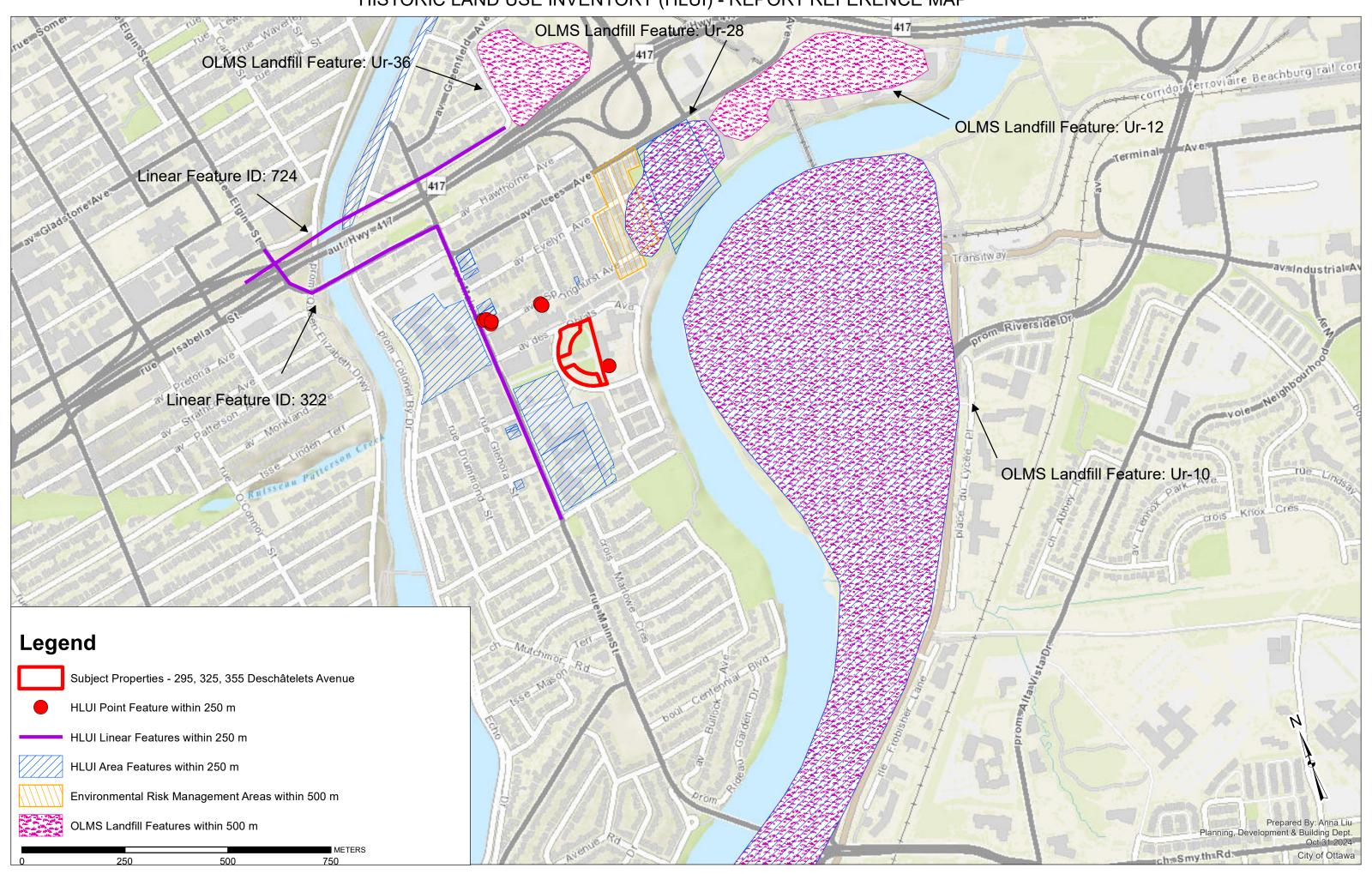
Student Planner
Development Review
Planning, Development and Building Services Department

Enclosures: (2) 1. HLUI Map

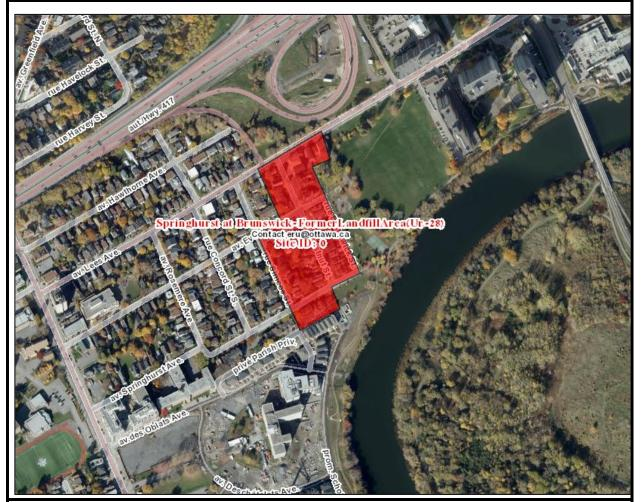
2. HLUI Summary Report

cc: File no. D06-03-24-0097

HISTORIC LAND USE INVENTORY (HLUI) - REPORT REFERENCE MAP



Environmental Risk Management Area (ERMA) Site ID: null SPRINGHURST AVENUE AT BRUNSWICK STREET FORMER LANDFILL AREA (Ur-28)



This area is located within the footprint of a former landfill site (known as Ur-28, Lees Avenue) which was reportedly operational from the early 1900s to the mid-1930s and was used for disposal of garbage, cinders and ash. Soil testing in the area has identified elevated levels of metals and polycyclic aromatic hydrocarbons (PAHs). The City provides an annual notice to residents living within this area, including information about the environmental conditions and recommended precautions for minimizing exposure to contaminants.

For more information please contact the City's Environmental Remediation Unit (ERU) at ERU-UAE@ottawa.ca



Project Property: Phase 1 ESA - PE6680 - Deschalets

Avenue

n/a

Ottawa ON

Project No: 60941

Report Type: Standard Report Order No: 24080700671

Requested by: Paterson Group Inc.

Date Completed: August 12, 2024

Table of Contents

Table of Contents	2
Executive Summary	
Executive Summary: Report Summary	4
Executive Summary: Site Report Summary - Project Property	7
Executive Summary: Site Report Summary - Surrounding Properties	8
Executive Summary: Summary By Data Source	
Map	27
Aerial	
Topographic Map	29
Detail Report	30
Unplottable Summary	92
Unplottable Report	93
Appendix: Database Descriptions	98
Definitions	108

Notice: IMPORTANT LIMITATIONS and YOUR LIABILITY

Reliance on information in Report: This report DOES NOT replace a full Phase I Environmental Site Assessment but is solely intended to be used as a database review of environmental records.

License for use of information in Report: No page of this report can be used without this cover page, this notice and the project property identifier. The information in Report(s) may not be modified or re-sold.

Your Liability for misuse: Using this Service and/or its reports in a manner contrary to this Notice or your agreement will be in breach of copyright and contract and ERIS may obtain damages for such mis-use, including damages caused to third parties, and gives ERIS the right to terminate your account, rescind your license to any previous reports and to bar you from future use of the Service.

No warranty of Accuracy or Liability for ERIS: The information contained in this report has been produced by ERIS Information Limited Partnership ("ERIS") using various sources of information, including information provided by Federal and Provincial government departments. The report applies only to the address and up to the date specified on the cover of this report, and any alterations or deviation from this description will require a new report. This report and the data contained herein does not purport to be and does not constitute a guarantee of the accuracy of the information contained herein and does not constitute a legal opinion nor medical advice. Although ERIS has endeavored to present you with information that is accurate, ERIS disclaims, any and all liability for any errors, omissions, or inaccuracies in such information and data, whether attributable to inadvertence, negligence or otherwise, and for any consequences arising therefrom. Liability on the part of ERIS is limited to the monetary value paid for this report.

Trademark and Copyright: You may not use the ERIS trademarks or attribute any work to ERIS other than as outlined above. This Service and Report (s) are protected by copyright owned by ERIS Information Limited Partnership. Copyright in data used in the Service or Report(s) (the "Data") is owned by ERIS or its licensors. The Service, Report(s) and Data may not be copied or reproduced in whole or in any substantial part without prior written consent of ERIS.

Executive Summary

Property	Information.	•

Project Property: Phase 1 ESA - PE6680 - Deschalets Avenue

n/a Ottawa ON

Project No: 60941

Coordinates:

 Latitude:
 45.4097948

 Longitude:
 -75.675961

 UTM Northing:
 5,028,697.26

 UTM Easting:
 447,105.08

UTM Zone: 18T

Elevation: 206 FT

62.94 M

Order Information:

Order No: 24080700671

Date Requested: August 7, 2024

Requested by: Paterson Group Inc.

Report Type: Standard Report

Historical/Products:

Executive Summary: Report Summary

Database	Name	Searched	Project Property	Within 0.25 km	Total
AAGR	Abandoned Aggregate Inventory	Υ	0	0	0
AGR	Aggregate Inventory	Υ	0	0	0
AMIS	Abandoned Mine Information System	Υ	0	0	0
ANDR	Anderson's Waste Disposal Sites	Υ	0	1	1
AST	Aboveground Storage Tanks	Υ	0	0	0
AUWR	Automobile Wrecking & Supplies	Υ	0	0	0
BORE	Borehole	Υ	0	0	0
CA	Certificates of Approval	Υ	0	1	1
CDRY	Dry Cleaning Facilities	Υ	0	0	0
CFOT	Commercial Fuel Oil Tanks	Υ	0	0	0
CHEM	Chemical Manufacturers and Distributors	Υ	0	0	0
CHM	Chemical Register	Υ	0	0	0
CNG	Compressed Natural Gas Stations	Υ	0	0	0
COAL	Inventory of Coal Gasification Plants and Coal Tar Sites	Υ	0	0	0
CONV	Compliance and Convictions	Υ	0	0	0
CPU	Certificates of Property Use	Υ	0	0	0
DRL	Drill Hole Database	Υ	0	0	0
DTNK	Delisted Fuel Tanks	Y	0	3	3
EASR	Environmental Activity and Sector Registry	Υ	0	3	3
EBR	Environmental Registry	Y	0	0	0
ECA	Environmental Compliance Approval	Υ	0	6	6
EEM	Environmental Effects Monitoring	Y	0	0	0
EHS	ERIS Historical Searches	Y	0	9	9
EIIS	Environmental Issues Inventory System	Y	0	0	0
EMHE	Emergency Management Historical Event	Υ	0	0	0
EPAR	Environmental Penalty Annual Report	Υ	0	0	0
EXP	List of Expired Fuels Safety Facilities	Υ	0	6	6
FCON	Federal Convictions	Υ	0	0	0
FCS	Contaminated Sites on Federal Land	Υ	0	0	0
FOFT	Fisheries & Oceans Fuel Tanks	Υ	0	0	0
FRST	Federal Identification Registry for Storage Tank Systems (FIRSTS)	Y	0	0	0
FST	Fuel Storage Tank	Y	0	0	0
FSTH	Fuel Storage Tank - Historic	Y	0	0	0
GEN	Ontario Regulation 347 Waste Generators Summary	Y	0	31	31
GHG	Greenhouse Gas Emissions from Large Facilities	Y	0	0	0
HINC	TSSA Historic Incidents	Y	0	1	1
IAFT	Indian & Northern Affairs Fuel Tanks	Υ	0	0	0

Database	Name	Searched	Project Property	Within 0.25 km	Total
INC	Fuel Oil Spills and Leaks	Υ	0	0	0
LIMO	Landfill Inventory Management Ontario	Υ	0	0	0
MINE	Canadian Mine Locations	Υ	0	0	0
MNR	Mineral Occurrences	Υ	0	0	0
NATE	National Analysis of Trends in Emergencies System (NATES)	Υ	0	0	0
NCPL	Non-Compliance Reports	Υ	0	0	0
NDFT	National Defense & Canadian Forces Fuel Tanks	Υ	0	0	0
NDSP	National Defense & Canadian Forces Spills	Υ	0	0	0
NDWD	National Defence & Canadian Forces Waste Disposal Sites	Y	0	0	0
NEBI	National Energy Board Pipeline Incidents	Υ	0	0	0
NEBP	National Energy Board Wells	Υ	0	0	0
NEES	National Environmental Emergencies System (NEES)	Υ	0	0	0
NPCB	National PCB Inventory	Υ	0	0	0
NPR2	National Pollutant Release Inventory 1993-2020	Υ	0	0	0
NPRI	National Pollutant Release Inventory - Historic	Υ	0	0	0
OGWE	Oil and Gas Wells	Υ	0	0	0
OOGW	Ontario Oil and Gas Wells	Υ	0	0	0
OPCB	Inventory of PCB Storage Sites	Υ	0	0	0
ORD	Orders	Υ	0	0	0
PAP	Canadian Pulp and Paper	Υ	0	0	0
PCFT	Parks Canada Fuel Storage Tanks	Υ	0	0	0
PES	Pesticide Register	Υ	0	0	0
PFCH	NPRI Reporters - PFAS Substances	Υ	0	0	0
PFHA	Potential PFAS Handlers from NPRI	Υ	0	0	0
PINC	Pipeline Incidents	Υ	0	2	2
PRT	Private and Retail Fuel Storage Tanks	Υ	0	1	1
PTTW	Permit to Take Water	Υ	0	1	1
REC	Ontario Regulation 347 Waste Receivers Summary	Υ	0	0	0
RSC	Record of Site Condition	Υ	0	4	4
RST	Retail Fuel Storage Tanks	Υ	0	1	1
SCT	Scott's Manufacturing Directory	Υ	0	0	0
SPL	Ontario Spills	Υ	0	6	6
SRDS	Wastewater Discharger Registration Database	Υ	0	0	0
TANK	Anderson's Storage Tanks	Υ	0	0	0
TCFT	Transport Canada Fuel Storage Tanks	Υ	0	0	0
VAR	Variances for Abandonment of Underground Storage Tanks	Y	0	0	0
WDS	Waste Disposal Sites - MOE CA Inventory	Υ	0	0	0
WDSH	Waste Disposal Sites - MOE 1991 Historical Approval	Υ	0	0	0
WWIS	Inventory Water Well Information System	Υ	0	14	14

Database Name Searched Project Within 0.25 km Total Property

Total: 0 90

90

Executive Summary: Site Report Summary - Project Property

MapDBCompany/Site NameAddressDir/Dist (m)Elev diffPageKey(m)Number

No records found in the selected databases for the project property.

Executive Summary: Site Report Summary - Surrounding Properties

Map Key	DB	Company/Site Name	Address	Dir/Dist (m)	Elev Diff (m)	Page Number
1	EHS		175 Main St Ottawa ON K1S	E/18.5	-1.14	<u>30</u>
<u>2</u>	ECA	Greystone Village Inc.	Ottawa ON K2C 0P9	SE/62.1	-1.14	<u>30</u>
<u>2</u>	ECA	Greystone Village Inc.	Ottawa ON K2C 0P9	SE/62.1	-1.14	<u>30</u>
<u>2</u>	ECA	City of Ottawa	Clegg St , (340 metres east of Main Street) Ottawa ON K1S 5K2	SE/62.1	-1.14	<u>30</u>
<u>3</u>	RSC	GREYSTONE VILLAGE INC.	175 MAIN STREET ON Ottawa ON	E/74.4	-1.82	<u>31</u>
<u>3</u>	RSC	GREYSTONE VILLAGE INC.	175 MAIN STREET ON Ottawa ON	E/74.4	-1.82	<u>31</u>
<u>3</u>	RSC	GREYSTONE VILLAGE INC.	175 MAIN STREET ON Ottawa ON	E/74.4	-1.82	<u>32</u>
<u>4</u>	EHS		Deschalets Drive Ottawa ON K1S 1C3	NE/81.2	-1.75	<u>32</u>
<u>5</u> *	ANDR	St Paul Univ Dump (alt)	Ottawa ON K1S 1C5	SE/102.9	-0.98	<u>33</u>
<u>6</u> .	wwis		175 MAIN STREET Ottawa ON Well ID: 7281513	ENE/109.0	-2.37	<u>33</u>
<u>7</u> *	SPL		41 Oblats Ave, Ottawa, ON OTTAWA ON	NNE/111.6	-1.06	<u>35</u>
<u>8</u>	wwis		175 MAIN ST OTTAWA ON	N/111.9	0.03	<u>36</u>

Map Key	DB	Company/Site Name	Address	Dir/Dist (m)	Elev Diff (m)	Page Number
			Well ID: 7260373			
<u>9</u>	WWIS		15 Oblats Ottawa ON	NW/129.5	1.25	<u>39</u>
			Well ID: 7382686			
<u>10</u>	SPL	PETRO-CANADA	15 OBLATT AVE. BEHIND SACRED HEART CONVENT TANK TRUCK (CARGO) OTTAWA CITY ON	NW/129.8	1.25	43
<u>10</u>	EHS		15 Oblats Ave Ottawa ON K1S 0E6	NW/129.8	1.25	<u>44</u>
<u>11</u>	EHS		15 Oblate Ave Ottawa ON K1S 0E6	NW/130.2	1.25	<u>44</u>
<u>12</u>	EASR	GREYSTONE VILLAGE RETIREMENT RESIDENCE INC.	225 Scholastic DR Ottawa ON K1S 5H3	E/134.1	-3.09	<u>44</u>
<u>12</u>	GEN	Bayshore Bayshore	225 Scholastic Drive Ottawa ON K1S 5W2	E/134.1	-3.09	<u>44</u>
<u>12</u>	GEN	Bayshore Bayshore	225 Scholastic Drive Ottawa ON K1S 5W2	E/134.1	-3.09	<u>45</u>
<u>13</u>	wwis		175 MAIN STREET Ottawa ON	E/135.6	-3.09	<u>45</u>
			Well ID: 7281515			
<u>14</u>	GEN	LES MISSIONNAIRES OBLATS DE M.1.	175 RUE MAIN, EDIFICE DESCHATELETS OTTAWA ON K1S 1C3	W/137.3	3.02	<u>47</u>
<u>14</u>	GEN	LES MISSIONNAIRES OBLATS DE M.1.	175 RUE MAIN OTTAWA ON K1S 1C3	W/137.3	3.02	<u>47</u>
<u>14</u>	GEN	LES MISSIONNAIRES OBLATS DE M.1. 24-413	175 RUE MAIN, EDIFICE DESCHATELETS OTTAWA ON K1S 1C3	W/137.3	3.02	<u>48</u>
<u>14</u>	GEN	LES MISSIONNAIRES OBLATS DE M. I.	175 RUE MAIN OTTAWA ON K1S 1C3	W/137.3	3.02	<u>48</u>

Map Key	DB	Company/Site Name	Address	Dir/Dist (m)	Elev Diff (m)	Page Number
<u>14</u>	GEN	LES MISSIONNAIRES OBLATS DE M. I.	EDIFICE DESCHATELETS 175 RUE MAIN OTTAWA ON K1S 1C3	W/137.3	3.02	<u>49</u>
<u>14</u>	EHS		175 Main St Ottawa ON K1S1C3	W/137.3	3.02	<u>49</u>
14	PTTW	175 Main Street Regional Inc.	175 Main Street Address: Lot: 28, Concession: 1, Geographic Township: OTTAWAY, Ottawa, City District Office: Ottawa GeoReference: Zone: 18, UTM Easting: 447255, UTM Northing: 5028510, , Site #: 5695-9XRKS9 CITY OF OTTAWA ON	W/137.3	3.02	<u>49</u>
<u>14</u>	EASR	GREYSTONE VILLAGE INC.	175 MAIN ST OTTAWA ON K1S 1C3	W/137.3	3.02	<u>50</u>
<u>14</u> ·	GEN	EQ Homes Development	175 Main Street Ottawa ON K1S 1C3	W/137.3	3.02	<u>50</u>
<u>14</u>	GEN	EQ Homes Development	175 Main Street Ottawa ON K1S 1C3	W/137.3	3.02	<u>50</u>
<u>14</u>	ECA	Greystone Village Inc.	175 Main St Ottawa ON K2C 0P9	W/137.3	3.02	<u>51</u>
<u>14</u>	ECA	Greystone Village Inc.	175 Main St Ottawa ON K2C 0P9	W/137.3	3.02	<u>51</u>
<u>14</u> ·	ECA	Greystone Village Inc.	175 Main St Ottawa ON K2C 0P9	W/137.3	3.02	<u>51</u>
<u>14</u>	GEN	Elite Environmental Group Inc	175 Main Street Ottawa ON K1S 1C4	W/137.3	3.02	<u>52</u>
<u>15</u>	WWIS		ON <i>Well ID:</i> 7378022	SE/137.6	-0.98	<u>52</u>
<u>16</u>	WWIS		15 Oblats Ottawa ON <i>Well ID:</i> 7382684	WNW/139.3	1.94	<u>53</u>

Map Key	DB	Company/Site Name	Address	Dir/Dist (m)	Elev Diff (m)	Page Number
<u>17</u>	WWIS		15 Oblats Ottawa ON	NW/140.2	1.25	<u>56</u>
			Well ID: 7382685			
<u>18</u>	wwis		175 MAIN ST OTTAWA ON <i>Well ID:</i> 7260372	S/146.3	-0.06	<u>59</u>
<u>19</u>	wwis		175 MAIN STREET Ottawa ON	E/156.2	-3.06	<u>61</u>
			Well ID: 7281514			
<u>20</u>	WWIS		ON <i>Well ID:</i> 7335410	SSE/156.4	-0.98	<u>64</u>
<u>21</u>	WWIS		175 MAIN ST OTTAWA ON <i>Well ID:</i> 7260318	ESE/168.7	-9.05	<u>64</u>
<u>22</u>	EASR	STRATA CONSTRUCTION CORP.	ON	WNW/172.5	3.94	<u>68</u>
<u>23</u>	SPL	City of Ottawa	117 Springhurst Ave Ottawa ON K1S 0E3	N/192.3	-1.09	<u>68</u>
<u>24</u>	GEN	CYBERMEDIX HEALTH (SEE & USE ON0246132)	194 MAIN STREET OTTAWA ON K1S 1C2	WSW/195.3	1.97	<u>69</u>
<u>24</u>	GEN	CANADIAN MEDICAL LABORATORIES LIMITED	194 MAIN STREET, SUITE B2 OTTAWA ON K1S 1C3	WSW/195.3	1.97	<u>69</u>
<u>24</u>	GEN	CANADIAN MEDICAL LABORATORIES LIMITED	194 MAIN STREET, STE. B2 OTTAWA ON K1S 1C2	WSW/195.3	1.97	<u>70</u>
<u>24</u>	GEN	CANADIAN MEDICAL LABORATORIES LIMITED	194 MAIN STREET SUITE B-2 OTTAWA ON K1S 1C2	WSW/195.3	1.97	<u>70</u>
<u>24</u>	GEN	CANADIAN (SEE & USE ON0245132)LIMITED	194 MAIN STREET SUITE B-2 OTTAWA ON K1S 1C2	WSW/195.3	1.97	<u>70</u>
<u>24</u>	GEN	CML HEALTHCARE INC.	194 MAIN STREET, SUITE B2 OTTAWA ON	WSW/195.3	1.97	<u>71</u>

Map Key	DB	Company/Site Name	Address	Dir/Dist (m)	Elev Diff (m)	Page Number
<u>24</u>	GEN	CML HEALTHCARE INC.	194 MAIN STREET, SUITE B2 OTTAWA ON	WSW/195.3	1.97	<u>71</u>
<u>24</u>	GEN	CML HEALTHCARE INC.	194 MAIN STREET, SUITE B2 OTTAWA ON	WSW/195.3	1.97	<u>71</u>
<u>24</u>	GEN	CML HEALTHCARE INC.	194 MAIN STREET, SUITE B2 OTTAWA ON	WSW/195.3	1.97	<u>72</u>
<u>25</u>	EHS		164 Main Street Ottawa ON K1S 1C2	W/196.2	4.02	<u>72</u>
<u>26</u>	EHS		172 Main Street Ottawa ON K1S 1C2	W/196.4	2.85	<u>72</u>
<u>27</u>	GEN	UPI INC. 39-455	192 MAIN STREET PARKHILL ON K1S 1C2	WSW/198.2	1.97	<u>72</u>
<u>27</u>	GEN	PICTON CLEANERS & TAILORS	192 MAIN STREET PICTON ON K1S 1C2	WSW/198.2	1.97	<u>73</u>
<u>27</u>	GEN	NELSON MEDICAL PHARMACY	192 MAIN STREET OTTAWA ON K1S 1C2	WSW/198.2	1.97	<u>73</u>
<u>27</u>	GEN	NELSON ME(SEE & USE ON2373707)	192 MAIN STREET OTTAWA ON K1S 1C2	WSW/198.2	1.97	<u>74</u>
<u>27</u>	GEN	GUARDIAN MEDICAL PHARMACY	192 MAIN STREET OTTAWA ON K1S 1C2	WSW/198.2	1.97	<u>74</u>
<u>27</u>	GEN	PICTON CLEANERS	192 MAIN STREET PICTON ON K1S 1C2	WSW/198.2	1.97	<u>74</u>
<u>27</u>	GEN	PICTON CLEANERS	192 MAIN STREET PICTON ON	WSW/198.2	1.97	<u>75</u>
<u>27</u>	GEN	PICTON CLEANERS	192 MAIN STREET PICTON ON	WSW/198.2	1.97	<u>75</u>

Map Key	DB	Company/Site Name	Address	Dir/Dist (m)	Elev Diff (m)	Page Number
<u>27</u>	GEN	PICTON CLEANERS	192 MAIN STREET PICTON ON	WSW/198.2	1.97	<u>75</u>
<u>28</u>	PINC	OUTDOOR LIVING	87 SPRINGHURST AVE,,OTTAWA,ON, K1S 0E2,CA ON	NW/199.2	1.97	<u>76</u>
<u>28</u>	SPL		87 Springhurst Ave Ottawa ON	NW/199.2	1.97	<u>76</u>
<u>29</u>	EHS		180 Main Street Ottawa ON K1S 1C2	WSW/199.8	2.25	<u>77</u>
<u>30</u>	HINC		202 MAIN STREET OTTAWA ON K1S 1C6	SW/222.5	0.49	<u>77</u>
<u>31</u>	RSC	129 Main Street Properties Ltd.	129 MAIN ST ON OTTAWA ON	WNW/226.5	4.25	<u>78</u>
<u>32</u>	PRT	MIKE GALAZKA SERVICE CENTRE LTD	129 MAIN ST OTTAWA ON K1S1B9	WNW/227.4	4.25	<u>78</u>
<u>32</u>	RST	MIKE GALAZKA SERVICE CENTRE LTD	129 MAIN ST OTTAWA ON K1S1B9	WNW/227.4	4.25	<u>78</u>
<u>32</u>	GEN	petro canada	129 Main Street Ottawa ON K1S 1B9	WNW/227.4	4.25	<u>78</u>
<u>32</u>	DTNK	MIKE GALAZKA SERVICE CENTRE LTD	129 MAIN ST OTTAWA ON K1S 1B9	WNW/227.4	4.25	<u>79</u>
<u>32</u>	DTNK	MIKE GALAZKA SERVICE CENTRE LTD	129 MAIN ST OTTAWA ON	WNW/227.4	4.25	<u>79</u>
<u>32</u>	DTNK	MIKE GALAZKA SERVICE CENTRE LTD	129 MAIN ST OTTAWA ON	WNW/227.4	4.25	<u>80</u>
<u>32</u>	EXP	MIKE GALAZKA SERVICE CENTRE LTD	129 MAIN ST OTTAWA ON	WNW/227.4	4.25	<u>81</u>

Map Key	DB	Company/Site Name	Address	Dir/Dist (m)	Elev Diff (m)	Page Number
<u>32</u>	EXP	MIKE GALAZKA SERVICE CENTRE LTD	129 MAIN ST OTTAWA ON	WNW/227.4	4.25	<u>81</u>
<u>32</u>	EXP	MIKE GALAZKA SERVICE CENTRE LTD	129 MAIN ST OTTAWA ON	WNW/227.4	4.25	<u>81</u>
<u>32</u>	EXP	MIKE GALAZKA SERVICE CENTRE LTD	129 MAIN ST OTTAWA ON	WNW/227.4	4.25	<u>81</u>
<u>32</u>	EXP	MIKE GALAZKA SERVICE CENTRE LTD	129 MAIN ST OTTAWA ON	WNW/227.4	4.25	<u>82</u>
<u>32</u>	EXP	MIKE GALAZKA SERVICE CENTRE LTD	129 MAIN ST OTTAWA ON	WNW/227.4	4.25	<u>82</u>
<u>33</u>	GEN	Corporation of the City of Ottawa	Main Street at Springhurst Ave Ottawa ON K1S 1B9	WNW/227.7	4.97	<u>82</u>
<u>33</u>	GEN	Corporation of the City of Ottawa	Main Street at Springhurst Ave Ottawa ON K1S 1B9	WNW/227.7	4.97	<u>83</u>
<u>34</u>	WWIS		129 MAIN STREET OTTAWA ON Well ID: 7045388	WNW/230.3	4.97	<u>83</u>
<u>34</u>	WWIS		lot G con C ON Well ID: 7050784	WNW/230.3	4.97	<u>86</u>
<u>35</u>	SPL		198 Rosemere Avenue <unofficial> Ottawa ON K1S 1A8</unofficial>	NNW/231.2	1.79	<u>87</u>
<u>36</u>	WWIS		ON <i>Well ID:</i> 7243668	ENE/231.9	-6.69	<u>88</u>
<u>37</u>	EHS		140 Springhurst Ave Ottawa ON K1S0E5	NE/236.2	-3.78	<u>89</u>
<u>38</u>	PINC	PIPELINE HIT 4"	27 PHILOSOPHER PVT,,OTTAWA,ON, K1S 5P7,CA ON	SE/246.2	-2.06	<u>89</u>

Map Key	DB	Company/Site Name	Address	Dir/Dist (m)	Elev Diff (m)	Page Number
<u>39</u>	CA	MICHAEL G. GALLAZKA	123 MAIN STREET (SWM) OTTAWA ON K1S 1B9	WNW/249.7	4.91	<u>90</u>
<u>39</u>	SPL	City of Ottawa	123 Main St, SB lane Ottawa ON	WNW/249.7	4.91	<u>90</u>

Executive Summary: Summary By Data Source

ANDR - Anderson's Waste Disposal Sites

A search of the ANDR database, dated 1860s-Present has found that there are 1 ANDR site(s) within approximately 0.25 kilometers of the project property.

Lower Elevation	<u>Address</u>	Direction	Distance (m)	Map Key
St Paul Univ Dump (alt)	Ottawa ON K1S 1C5	SE	102.86	<u>5</u>

CA - Certificates of Approval

A search of the CA database, dated 1985-Oct 30, 2011* has found that there are 1 CA site(s) within approximately 0.25 kilometers of the project property.

Equal/Higher Elevation	<u>Address</u>	Direction	Distance (m)	<u>Map Key</u>
MICHAEL G. GALLAZKA	123 MAIN STREET (SWM) OTTAWA ON K1S 1B9	WNW	249.67	<u>39</u>

DTNK - Delisted Fuel Tanks

A search of the DTNK database, dated Oct 2023 has found that there are 3 DTNK site(s) within approximately 0.25 kilometers of the project property.

Equal/Higher Elevation MIKE GALAZKA SERVICE CENTRE LTD	Address 129 MAIN ST OTTAWA ON K1S 1B9	<u>Direction</u> WNW	<u>Distance (m)</u> 227.40	<u>Map Key</u> <u>32</u>
MIKE GALAZKA SERVICE CENTRE LTD	129 MAIN ST OTTAWA ON	WNW	227.40	<u>32</u>
MIKE GALAZKA SERVICE CENTRE LTD	129 MAIN ST OTTAWA ON	WNW	227.40	<u>32</u>

EASR - Environmental Activity and Sector Registry

A search of the EASR database, dated Oct 2011-Jun 30, 2024 has found that there are 3 EASR site(s) within approximately 0.25 kilometers of the project property.

Equal/Higher Elevation GREYSTONE VILLAGE INC.	Address 175 MAIN ST OTTAWA ON K1S 1C3	<u>Direction</u> W	<u>Distance (m)</u> 137.34	<u>Map Key</u> <u>14</u>
STRATA CONSTRUCTION CORP.	ON	WNW	172.47	22
Lower Elevation GREYSTONE VILLAGE RETIREMENT RESIDENCE INC.	Address 225 Scholastic DR Ottawa ON K1S 5H3	<u>Direction</u>	<u>Distance (m)</u> 134.09	<u>Map Key</u>

ECA - Environmental Compliance Approval

A search of the ECA database, dated Oct 2011-Jun 30, 2024 has found that there are 6 ECA site(s) within approximately 0.25 kilometers of the project property.

Equal/Higher Elevation Greystone Village Inc.	Address 175 Main St Ottawa ON K2C 0P9	<u>Direction</u> W	<u>Distance (m)</u> 137.34	<u>Map Key</u> <u>14</u>
Greystone Village Inc.	175 Main St Ottawa ON K2C 0P9	W	137.34	<u>14</u>
Greystone Village Inc.	175 Main St Ottawa ON K2C 0P9	W	137.34	<u>14</u>

Lower Elevation	<u>Address</u>	<u>Direction</u>	Distance (m)	Map Key
City of Ottawa	Clegg St , (340 metres east of Main Street) Ottawa ON K1S 5K2	SE	62.06	2
Greystone Village Inc.	Ottawa ON K2C 0P9	SE	62.06	<u>2</u>
Greystone Village Inc.	Ottawa ON K2C 0P9	SE	62.06	<u>2</u>

EHS - ERIS Historical Searches

A search of the EHS database, dated 1999-Mar 31, 2024 has found that there are 9 EHS site(s) within approximately 0.25 kilometers of the project property.

Equal/Higher Elevation	Address 15 Oblats Ave Ottawa ON K1S 0E6	<u>Direction</u> NW	<u>Distance (m)</u> 129.77	Map Key 10
	15 Oblate Ave Ottawa ON K1S 0E6	NW	130.22	<u>11</u>
	175 Main St Ottawa ON K1S1C3	W	137.34	<u>14</u>
	164 Main Street Ottawa ON K1S 1C2	W	196.20	<u>25</u>
	172 Main Street Ottawa ON K1S 1C2	W	196.40	<u>26</u>
	180 Main Street Ottawa ON K1S 1C2	WSW	199.80	<u>29</u>
Lower Elevation	<u>Address</u>	<u>Direction</u>	Distance (m)	Map Key
	175 Main St Ottawa ON K1S	E	18.54	1
	Deschalets Drive Ottawa ON K1S 1C3	NE	81.23	4
	140 Springhurst Ave Ottawa ON K1S0E5	NE	236.17	<u>37</u>

EXP - List of Expired Fuels Safety Facilities

A search of the EXP database, dated Oct 2023 has found that there are 6 EXP site(s) within approximately 0.25 kilometers of the project property.

Equal/Higher Elevation MIKE GALAZKA SERVICE CENTRE LTD	Address 129 MAIN ST OTTAWA ON	<u>Direction</u> WNW	Distance (m) 227.40	<u>Map Key</u> <u>32</u>
MIKE GALAZKA SERVICE CENTRE LTD	129 MAIN ST OTTAWA ON	WNW	227.40	<u>32</u>
MIKE GALAZKA SERVICE CENTRE LTD	129 MAIN ST OTTAWA ON	WNW	227.40	<u>32</u>
MIKE GALAZKA SERVICE CENTRE LTD	129 MAIN ST OTTAWA ON	WNW	227.40	<u>32</u>
MIKE GALAZKA SERVICE CENTRE LTD	129 MAIN ST OTTAWA ON	WNW	227.40	<u>32</u>
MIKE GALAZKA SERVICE CENTRE LTD	129 MAIN ST OTTAWA ON	WNW	227.40	<u>32</u>

GEN - Ontario Regulation 347 Waste Generators Summary

A search of the GEN database, dated 1986-Oct 31, 2022 has found that there are 31 GEN site(s) within approximately 0.25 kilometers of the project property.

Equal/Higher Elevation LES MISSIONNAIRES OBLATS DE M.1.	Address 175 RUE MAIN, EDIFICE DESCHATELETS OTTAWA ON K1S 1C3	<u>Direction</u> W	<u>Distance (m)</u> 137.34	<u>Map Key</u> <u>14</u>
LES MISSIONNAIRES OBLATS DE M.1.	175 RUE MAIN OTTAWA ON K1S 1C3	W	137.34	<u>14</u>
LES MISSIONNAIRES OBLATS DE M.1. 24-413	175 RUE MAIN, EDIFICE DESCHATELETS OTTAWA ON K1S 1C3	W	137.34	<u>14</u>

Equal/Higher Elevation	<u>Address</u>	Direction	Distance (m)	Map Key
LES MISSIONNAIRES OBLATS DE M. I.	175 RUE MAIN OTTAWA ON K1S 1C3	W	137.34	<u>14</u>
LES MISSIONNAIRES OBLATS DE M. I.	EDIFICE DESCHATELETS 175 RUE MAIN OTTAWA ON K1S 1C3	W	137.34	<u>14</u>
EQ Homes Development	175 Main Street Ottawa ON K1S 1C3	W	137.34	<u>14</u>
EQ Homes Development	175 Main Street Ottawa ON K1S 1C3	W	137.34	<u>14</u>
Elite Environmental Group Inc	175 Main Street Ottawa ON K1S 1C4	W	137.34	<u>14</u>
CYBERMEDIX HEALTH (SEE & USE ON0246132)	194 MAIN STREET OTTAWA ON K1S 1C2	WSW	195.26	<u>24</u>
CANADIAN MEDICAL LABORATORIES LIMITED	194 MAIN STREET, SUITE B2 OTTAWA ON K1S 1C3	WSW	195.26	<u>24</u>
CANADIAN MEDICAL LABORATORIES LIMITED	194 MAIN STREET, STE. B2 OTTAWA ON K1S 1C2	WSW	195.26	<u>24</u>
CANADIAN MEDICAL LABORATORIES LIMITED	194 MAIN STREET SUITE B-2 OTTAWA ON K1S 1C2	WSW	195.26	<u>24</u>
CANADIAN (SEE & USE ON0245132)LIMITED	194 MAIN STREET SUITE B-2 OTTAWA ON K1S 1C2	WSW	195.26	<u>24</u>
CML HEALTHCARE INC.	194 MAIN STREET, SUITE B2 OTTAWA ON	WSW	195.26	<u>24</u>
CML HEALTHCARE INC.	194 MAIN STREET, SUITE B2 OTTAWA ON	WSW	195.26	<u>24</u>

Equal/Higher Elevation	<u>Address</u>	Direction	Distance (m)	Map Key
CML HEALTHCARE INC.	194 MAIN STREET, SUITE B2 OTTAWA ON	wsw	195.26	<u>24</u>
CML HEALTHCARE INC.	194 MAIN STREET, SUITE B2 OTTAWA ON	wsw	195.26	<u>24</u>
UPI INC. 39-455	192 MAIN STREET PARKHILL ON K1S 1C2	wsw	198.24	<u>27</u>
PICTON CLEANERS & TAILORS	192 MAIN STREET PICTON ON K1S 1C2	wsw	198.24	<u>27</u>
NELSON MEDICAL PHARMACY	192 MAIN STREET OTTAWA ON K1S 1C2	wsw	198.24	<u>27</u>
NELSON ME(SEE & USE ON2373707)	192 MAIN STREET OTTAWA ON K1S 1C2	wsw	198.24	<u>27</u>
GUARDIAN MEDICAL PHARMACY	192 MAIN STREET OTTAWA ON K1S 1C2	wsw	198.24	<u>27</u>
PICTON CLEANERS	192 MAIN STREET PICTON ON K1S 1C2	wsw	198.24	<u>27</u>
PICTON CLEANERS	192 MAIN STREET PICTON ON	wsw	198.24	<u>27</u>
PICTON CLEANERS	192 MAIN STREET PICTON ON	wsw	198.24	<u>27</u>
PICTON CLEANERS	192 MAIN STREET PICTON ON	wsw	198.24	<u>27</u>

Equal/Higher Elevation	<u>Address</u>	Direction	Distance (m)	Map Key
petro canada	129 Main Street Ottawa ON K1S 1B9	WNW	227.40	<u>32</u>
Corporation of the City of Ottawa	Main Street at Springhurst Ave Ottawa ON K1S 1B9	WNW	227.70	<u>33</u>
Corporation of the City of Ottawa	Main Street at Springhurst Ave Ottawa ON K1S 1B9	WNW	227.70	<u>33</u>

Lower Elevation	<u>Address</u>	<u>Direction</u>	Distance (m)	Map Key
Bayshore Bayshore	225 Scholastic Drive Ottawa ON K1S 5W2	Е	134.09	<u>12</u>
Bayshore Bayshore	225 Scholastic Drive Ottawa ON K1S 5W2	E	134.09	<u>12</u>

HINC - TSSA Historic Incidents

A search of the HINC database, dated 2006-June 2009* has found that there are 1 HINC site(s) within approximately 0.25 kilometers of the project property.

Equal/Higher Elevation	<u>Address</u>	<u>Direction</u>	Distance (m)	<u>Map Key</u>
	202 MAIN STREET OTTAWA ON K1S 1C6	SW	222.55	<u>30</u>

PINC - Pipeline Incidents

A search of the PINC database, dated Feb 28, 2021 has found that there are 2 PINC site(s) within approximately 0.25 kilometers of the project property.

Equal/Higher Elevation	<u>Address</u>	<u>Direction</u>	Distance (m)	Map Key
OUTDOOR LIVING	87 SPRINGHURST AVE,,OTTAWA, ON,K1S 0E2,CA ON	NW	199.16	<u>28</u>

Lower Elevation	<u>Address</u>	Direction	Distance (m)	<u>Map Key</u>

PRT - Private and Retail Fuel Storage Tanks

ON

A search of the PRT database, dated 1989-1996* has found that there are 1 PRT site(s) within approximately 0.25 kilometers of the project property.

Equal/Higher Elevation	<u>Address</u>	Direction	Distance (m)	<u>Map Key</u>
MIKE GALAZKA SERVICE	129 MAIN ST	WNW	227.40	<u>32</u>
CENTRE LTD	OTTAWA ON K1S1B9			

PTTW - Permit to Take Water

A search of the PTTW database, dated 1994 - Jun 30, 2024 has found that there are 1 PTTW site(s) within approximately 0.25 kilometers of the project property.

Equal/Higher Elevation	<u>Address</u>	<u>Direction</u>	Distance (m)	Map Key
175 Main Street Regional Inc.	175 Main Street Address: Lot: 28, Concession: 1, Geographic Township: OTTAWAY, Ottawa, City District Office: Ottawa GeoReference: Zone: 18, UTM Easting: 447255, UTM Northing: 5028510, , Site #: 5695-9XRKS9 CITY OF OTTAWA ON	W	137.34	<u>14</u>

RSC - Record of Site Condition

A search of the RSC database, dated 1997-Sept 2001, Oct 2004-Jun 2024 has found that there are 4 RSC site(s) within approximately 0.25 kilometers of the project property.

Equal/Higher Elevation	<u>Address</u>	<u>Direction</u>	Distance (m)	<u>Map Key</u>	
129 Main Street Properties Ltd.	129 MAIN ST ON OTTAWA ON	WNW	226.54	<u>31</u>	
Lower Elevation	<u>Address</u>	Direction	Distance (m)	Map Key	
GREYSTONE VILLAGE INC.	175 MAIN STREET ON	Е	74.42	•	
ONE TOTONE VILLETOE INC.	Ottawa ON	E	74.42	<u>3</u>	

RST - Retail Fuel Storage Tanks

A search of the RST database, dated 1999-Apr 30, 2024 has found that there are 1 RST site(s) within approximately 0.25 kilometers of the project property.

Equal/Higher Elevation Address		<u>Direction</u> <u>Distance (m)</u>		<u>Map Key</u>	
MIKE GALAZKA SERVICE CENTRE LTD	129 MAIN ST OTTAWA ON K1S1B9	WNW	227.40	<u>32</u>	

SPL - Ontario Spills

A search of the SPL database, dated 1988-Jan 2023; see description has found that there are 6 SPL site(s) within approximately 0.25 kilometers of the project property.

Equal/Higher Elevation PETRO-CANADA	Address 15 OBLATT AVE. BEHIND SACRED HEART CONVENT TANK TRUCK (CARGO) OTTAWA CITY ON	<u>Direction</u> NW	<u>Distance (m)</u> 129.77	<u>Map Key</u> <u>10</u>
	87 Springhurst Ave Ottawa ON	NW	199.16	<u>28</u>
	198 Rosemere Avenue <unofficial> Ottawa ON K1S 1A8</unofficial>	NNW	231.16	<u>35</u>
City of Ottawa	123 Main St, SB lane Ottawa ON	WNW	249.67	<u>39</u>
Lower Elevation	<u>Address</u>	<u>Direction</u>	Distance (m)	<u>Map Key</u>
	41 Oblats Ave, Ottawa, ON OTTAWA ON	NNE	111.58	7
City of Ottawa	117 Springhurst Ave Ottawa ON K1S 0E3	N	192.26	<u>23</u>


WWIS - Water Well Information System

A search of the WWIS database, dated Dec 31 2023 has found that there are 14 WWIS site(s) within approximately 0.25 kilometers of the project property.

Equal/Higher Elevation	<u>Address</u>	<u>Direction</u>	Distance (m)	Map Key
	175 MAIN ST OTTAWA ON	N	111.90	<u>8</u>
	Well ID: 7260373			
	Well 12. 1200010			
	15 Oblats	NW	129.51	<u>9</u>
	Ottawa ON			
	Well ID: 7382686			
	15 Oblats	WNW	139.27	16
	Ottawa ON			_
	Well ID: 7382684			
	15 Oblats	NW	140.23	<u>17</u>
	Ottawa ON			<u></u>
	Well ID: 7382685			
	129 MAIN STREET	WNW	230.32	34
	OTTAWA ON			<u>=-</u>
	Well ID: 7045388			
	lot G con C	WNW	230.32	34
	ON			<u> </u>
	Well ID: 7050784			
Lower Elevation	<u>Address</u>	<u>Direction</u>	Distance (m)	<u>Map Key</u>
	175 MAIN STREET Ottawa ON	ENE	108.95	<u>6</u>
	Well ID: 7281513			
	175 MAIN STREET	E	135.58	<u>13</u>
	Ottawa ON			
	Well ID: 7281515			
		SE	137.56	<u>15</u>
	ON			
	Well ID: 7378022			

175 MAIN ST OTTAWA ON	S	146.29	<u>18</u>
Well ID: 7260372			
175 MAIN STREET Ottawa ON	Е	156.16	<u>19</u>
Well ID: 7281514			
ON	SSE	156.38	<u>20</u>
Well ID: 7335410			
175 MAIN ST OTTAWA ON	ESE	168.67	<u>21</u>
Well ID: 7260318			
ON	ENE	231.85	<u>36</u>
Well ID: 7243668			





Aerial Year: 2023

Address: n/a, Ottawa, ON

Source: ESRI World Imagery

Order Number: 24080700671



Topographic Map

Address: n/a, ON

Source: ESRI World Topographic Map

Order Number: 24080700671







Detail Report

Map Key	Number Records		Elev/Diff (m)	Site		DB
1	1 of 1	E/18.5	61.8 / -1.14	175 Main St Ottawa ON K1S		EHS
Order No: Status: Report Type Report Date Date Receiv Previous Sit Lot/Building	e: /ed: fte Name: g Size:	22092205162 C Custom Report 27-SEP-22 22-SEP-22		Nearest Intersection: Municipality: Client Prov/State: Search Radius (km): X: Y:	ON .15 -75.67572529 45.40981142	
Additional I	nfo Ordered:	Fire Insur. Maps a	and/or Site Plans			
<u>2</u>	1 of 3	SE/62.1	61.8/-1.14	Greystone Village Inc	. .	ECA
				Ottawa ON K2C 0P9		
Approval No		4082-AAZQ6P 2016-06-24		MOE District: City:	Ottawa	
Status: Record Type Link Source	e: e:	Revoked and/or Replaced ECA IDS		Longitude: Latitude: Geometry X:	-75.6754 45.4094	
SWP Area N Approval Ty Project Type Business Na Address:	/pe: e: ame:		AND PRIVATE SE PRIVATE SEWAG Inc.			
Full Addres Full PDF Lir PDF Site Lo	nk:	https://www.acces	ssenvironment.ene.	gov.on.ca/instruments/0784-	-AASJDD-14.pdf	
<u>2</u>	2 of 3	SE/62.1	61.8/-1.14	Greystone Village Inc).	ECA
				Ottawa ON K2C 0P9		
Approval No Approval Da		2447-AB4PHT 2016-06-28		MOE District: City:	Ottawa	
Status: Record Typ Link Source	e:	Approved ECA IDS		Longitude: Latitude: Geometry X:	-75.6754 45.4094	
SWP Area N Approval Ty Project Type Business Na Address:	lame: /pe: e: ame:	Rideau Valley ECA-MUNICIPAL	AND PRIVATE SE PRIVATE SEWAG Inc.	Geometry Y: WAGE WORKS		
Full Addres Full PDF Lir PDF Site Lo	nk:	https://www.acces	ssenvironment.ene.	gov.on.ca/instruments/1676-	-AASJT3-14.pdf	
<u>2</u>	3 of 3	SE/62.1	61.8/-1.14	City of Ottawa Clegg St , (340 metre Ottawa ON K1S 5K2	es east of Main Street)	ECA

Number of Direction/ Elev/Diff Site DΒ Map Key

Records Distance (m) (m)

Approval No: 7853-5SJFMS **MOE District:** Ottawa 2003-11-17 City:

Approval Date: Status: Approved Longitude: -75.6754 Record Type: **ECA** Latitude: 45.4094

Link Source: IDS Geometry X: SWP Area Name: Rideau Valley Geometry Y: ECA-MUNICIPAL AND PRIVATE SEWAGE WORKS Approval Type: MUNICIPAL AND PRIVATE SEWAGE WORKS Project Type:

Business Name: City of Ottawa

Address: Clegg St, (340 metres east of Main Street)

Full Address:

Full PDF Link: https://www.accessenvironment.ene.gov.on.ca/instruments/5550-5RHLKR-14.pdf

PDF Site Location:

3 1 of 3 E/74.4 61.1 / -1.82 GREYSTONE VILLAGE INC. **RSC** 175 MAIN STREET ON

Ottawa ON

Consultant:

Order No: 24080700671

222542 -75.6748010206405 RSC No: X:

RA No: Y: 45.40915880643852

Status: **FILED** Latitude: 45.40915881 -75.67480102 Filing Date: Longitude:

UTM Coordinates: Date Ack: Date Returned: Latitude Longitude: Approval Date: October 24, 2016 Accuracy Estimate:

Cert Date: Measurement Method: Cert Prop Use No: Mailing Address: Curr Property Use: Telephone: Intended Prop Use: Fax: Restoration Type: Email:

Soil Type: Postal Code: K1S 1C3

Criteria: Ministry District:

Stratified (Y/N): **MOE District:** Ottawa Audit (Y/N): SWP Area Name: Rideau Valley PAUL HURST Entire Leg Prop. **Qual Person Name:** (Y/N):

CPU Issu Sect 1686:

Business Name: GREYSTONE VILLAGE INC.

Address: 175 MAIN STREET ON

Legal Desc:

04203-0761 (LT) Site Pin:

Asmt Roll No: Project Type: POST2011

Approval Type: RSC based on Phase One and Two ESAs

Applicable Standards:

Pdf Link: https://www.accessenvironment.ene.gov.on.ca/AEWeb/ae/ViewDocument.action?documentRefID=222542

GREYSTONE VILLAGE INC. 3 2 of 3 E/74.4 61.1 / -1.82 RSC 175 MAIN STREET ON

Ottawa ON

RSC No: 222394 X: -75.67400335260082 RA No: Y: 45.408235483803445

Status: **FILED** Latitude: 45.40823548

Filing Date: Longitude: -75.67400335 Date Ack: **UTM** Coordinates:

Date Returned: Latitude Longitude: Approval Date: August 16, 2016 Accuracy Estimate: Cert Date: Measurement Method: Cert Prop Use No: Mailing Address:

Curr Property Use: Telephone: Intended Prop Use: Fax:

Number of Direction/ Elev/Diff Site DΒ Map Key Records Distance (m) (m)

Email:

Consultant:

Restoration Type:

Soil Type: Postal Code: K1S 1C3

Criteria: Ministry District: Stratified (Y/N): **MOE District:** Ottawa Audit (Y/N): SWP Area Name: Rideau Valley PAUL HURST Entire Leg Prop. **Qual Person Name:**

(Y/N):

CPU Issu Sect 1686:

Business Name: GREYSTONE VILLAGE INC. Address: 175 MAIN STREET ON Legal Desc:

Site Pin: 04203-0761 (LT)

Asmt Roll No:

POST2011 Project Type:

Approval Type: RSC based on Phase One and Two ESAs

Applicable Standards:

Pdf Link: https://www.accessenvironment.ene.gov.on.ca/AEWeb/ae/ViewDocument.action?documentRefID=222394

3 3 of 3 E/74.4 61.1/-1.82 GREYSTONE VILLAGE INC.

175 MAIN STREET ON

K1S 1C3

RSC

EHS

Order No: 24080700671

Ottawa ON

Consultant:

Deschalets Drive

-75.67433370984318 RSC No: 224044 X:

RA No: Y: 45.4108575892602 **FILED** Status: Latitude: 45.41085759

Longitude: -75.67433371 Filing Date: Date Ack: **UTM** Coordinates: Latitude Longitude: Date Returned:

November 3, 2017 Approval Date: Accuracy Estimate: Cert Date: Measurement Method: Cert Prop Use No: Mailing Address: Curr Property Use: Telephone: Fax:

Intended Prop Use: Restoration Type: Email: Soil Type: Postal Code: **Ministry District:**

Stratified (Y/N): **MOE District:** Ottawa Rideau Valley Audit (Y/N): SWP Area Name: Entire Leg Prop. Qual Person Name: PAUL HURST

(Y/N):

Criteria:

CPU Issu Sect 1686: **Business Name:** GREYSTONE VILLAGE INC.

Address: 175 MAIN STREET ON

Legal Desc: Site Pin: 04203-0846 (LT)

Asmt Roll No:

POST2011 Project Type:

Approval Type: RSC based on Phase One and Two ESAs

NE/81.2

Applicable Standards:

1 of 1

Pdf Link: https://www.accessenvironment.ene.gov.on.ca/AEWeb/ae/ViewDocument.action?documentRefID=224044

4 Ottawa ON K1S 1C3

61.2 / -1.75

20200403061 Order No: Nearest Intersection: С Municipality: Status:

Report Type: Standard Report Client Prov/State: ON 08-APR-20 Report Date: Search Radius (km): .25

Date Received: 03-APR-20 X: -75.6752177 Y: Previous Site Name: 45.4103052

Lot/Building Size: Additional Info Ordered:

Number of Elev/Diff Site DΒ Map Key Direction/ Records Distance (m) (m)

62.0 / -0.98

Ottawa ON K1S 1C5

St Paul Univ Dump (alt)

ANDR

Order No: 24080700671

Legal Description: Gloucester

Location Description: St Paul University, W of Main St*, S of Springhurst Ave*, N of Clegg*

SE/102.9

Municipality: Ottawa City **Current Municipality:** Ottawa City

Ottawa-Carleton Region RM:

Facility: Dump

Date Active: 1938

1 of 1

Date Begun:

5

Date Complete: 1938

Area (Ha): Landfill Type:

Group Name: Rideau River St Paul University Operated By: Serial: MOEE 1108 (alt)

NTS: 31G05

Diameter (m):

Historical Summary:

St Paul Univ Dump (alt) This datapoint created to express a plausible alternate position for MOEE 1108 (St Paul Univ) whose UTM coordinates seem incorrect. This datapoint takes a centroid on St Paul University. 1965 Military Town Plan ASE 306 Not marked, High School [1965 Military Town Plan Ottawa-Hull ASE 306 Edition 1 (produced 1965)]. 1968 NTS Map 31G05 Not marked, High School [1968 NTS Map Ottawa-Hull Sheet 31G05 edition 7 (air photos 1967, publication 1968)]. 1973 Military Town Plan MCE 306 Not marked, High School [1973 Military Town Plan Ottawa-Hull MCE 306 Edition 2 (information 1972, produced 1973)]. 1976 NTS Map 31G05 Not marked, Schools [1976 NTS Map Ottawa-Hull Sheet 31G05 edition 8 (air photos 1975, culture check 1975, information 1975, publication 1976)]. 1982 Military Town Plan MCE 306 Not marked, St Paul University [1982 Military Town Plan Ottawa-Hull MCE 306 Edition 5 (information 1980, produced 1982)]. *[1992] MapArt Corporation Ontario, Towns and Cities [Street Atlas].

Waste Type:

UTM X Nad 27: 447150 UTM Y Nad 27: 5028400 UTM Zone: 18

1 of 1 ENE/109.0 60.6 / -2.37 175 MAIN STREET 6 **WWIS** Ottawa ON

7281513 Well ID:

Flowing (Y/N): **Construction Date:** Flow Rate:

Use 1st: Monitoring Data Entry Status:

Use 2nd: Data Src:

Final Well Status: Abandoned-Other Date Received: 02/22/2017 Selected Flag: TRUE Water Type: Casing Material:

Abandonment Rec: Yes Audit No: 7217437 Contractor: 7148 Form Version: Tag:

Constructn Method: Owner: OTTAWA-CARLETON Elevation (m): County:

Elevatn Reliabilty: Lot: Depth to Bedrock: Concession:

Well Depth: Concession Name: Overburden/Bedrock: Easting NAD83: Pump Rate: Northing NAD83:

Static Water Level: Zone: UTM Reliability:

Clear/Cloudy: Municipality: **OTTAWA CITY**

Site Info:

PDF URL (Map): https://d2khazk8e83rdv.cloudfront.net/moe mapping/downloads/2Water/Wells pdfs/728\7281513.pdf Map Key Number of Direction/ Elev/Diff Site DB
Records Distance (m) (m)

Additional Detail(s) (Map)

Well Completed Date: 12/06/2016 Year Completed: 2016

Depth (m):

 Latitude:
 45.4100973529254

 Longitude:
 -75.6746366081921

 X:
 -75.6746364462559

 Y:
 45.41009734609577

 Path:
 728\7281513.pdf

Bore Hole Information

Bore Hole ID: 1006355792

DP2BR: Spatial Status: Code OB: Code OB Desc: Open Hole: Cluster Kind:

Date Completed: 12/06/2016

Remarks:

Location Method Desc: on Water Well Record

Elevrc Desc:

Location Source Date:

Improvement Location Source: Improvement Location Method: Source Revision Comment: Supplier Comment:

Overburden and Bedrock

Materials Interval

Formation ID: 1006594099

Layer:
Color:
General Color:
Material 1:
Material 1 Desc:
Material 2:
Material 2 Desc:
Material 3:
Material 3 Desc:

Material 3 Desc: Formation Top Depth: Formation End Depth:

Formation End Depth UOM: m

Method of Construction & Well

<u>Use</u>

Method Construction ID: 1006594105

Method Construction Code: Method Construction: Other Method Construction:

Pipe Information

Pipe ID: 1006594098

Casing No: 0

Comment: Alt Name: Elevation:

Elevrc: Zone: 18

East83: 447209.00
North83: 5028730.00
Org CS: UTM83
UTMRC: 4

UTMRC Desc: margin of error : 30 m - 100 m

Order No: 24080700671

Location Method: ww

Map Key Number of Direction/ Elev/Diff Site DB
Records Distance (m) (m)

Construction Record - Casing

Casing ID: 1006594102

Layer: Material:

Open Hole or Material:

Depth From: Depth To:

Casing Diameter:
Casing Diameter UOM: cm
Casing Depth UOM: m

Construction Record - Screen

Screen ID: 1006594103

Layer: Slot:

Screen Top Depth: Screen End Depth: Screen Material:

Screen Depth UOM: m
Screen Diameter UOM: cm
Screen Diameter:

Water Details

Water ID: 1006594101

Layer: Kind Code: Kind:

Water Found Depth:
Water Found Depth UOM:

Hole Diameter

Hole ID: 1006594100

Diameter: Depth From: Depth To:

Hole Depth UOM: m
Hole Diameter UOM: cm

Ref No: 1-1L6WLD

1 of 1

Year: Incident Dt:

Dt MOE Arvl on Scn:

 MOE Reported Dt:
 2/3/2022 6:40:17 PM

 Dt Document Closed:
 3/22/2022 12:21:31 PM

Site No:

7

MOE Response: Desktop Response

Site County/District: Site Geo Ref Meth:

Site District Office: Ottawa District Office

Nearest Watercourse: Rideau River

Site Name:

Site Address: 41 Oblats Ave, Ottawa, ON

Site Region:

Site Municipality: OTTAWA

Site Lot:

41 Oblats Ave, Ottawa, ON OTTAWA ON

Municipality No: Nature of Damage: Discharger Report: Material Group:

Impact to Health: 0 No Impact

Agency Involved:

erisinfo.com | Environmental Risk Information Services

NNE/111.6

61.9 / -1.06

Order No: 24080700671

SPL

35

Direction/ Elev/Diff Site DΒ Map Key Number of Records Distance (m) (m)

Site Conc:

Site Geo Ref Accu: Site Map Datum: Northing: Easting:

Incident Cause:

Incident Preceding Spill: Leak/Break **Environment Impact:** 1 Minor Impact

Health Env Consequence:

Nature of Impact:

Contaminant Qty: 0 other - see notes

System Facility Address:

Client Name: Client Type:

Source Type: Sewer (Private or Municipal)

Contaminant Code:

Contaminant Name: SEWAGE, RAW UNCHLORINATED

Contaminant Limit 1: Contam Limit Freg 1: Contaminant UN No 1:

Surface Water Receiving Medium: Incident Reason: Improper design

Incident Summary: City of Ottawa: Cross connection sewage at storm, to rideau river

Activity Preceding Spill: Normal operations Property 2nd Watershed: Lower Ottawa 02LA-Rideau Property Tertiary Watershed:

Sector Type:

SAC Action Class:

{"integration_ids":["PR00003788501"],"wkts":["POINT (-75.6756605000 45.4107820000)"],"creation_date":"2022-Call Report Locatn Geodata:

1 of 1 N/111.9 63.0 / 0.03 175 MAIN ST 8 **WWIS** OTTAWA ON

Well ID: 7260373 Flowing (Y/N): Construction Date: Flow Rate:

Monitoring and Test Hole Data Entry Status: Use 1st: Use 2nd: Data Src:

03/31/2016 Final Well Status: Monitoring and Test Hole Date Received: TRUE

Water Type: Selected Flag: Casing Material:

Abandonment Rec: Audit No: Z222391 Contractor: 7241

A169680 Form Version: Tag: Constructn Method: Owner:

Elevation (m): County: OTTAWA-CARLETON

Elevatn Reliabilty: Lot: Depth to Bedrock: Concession: Well Depth: Concession Name:

Overburden/Bedrock: Easting NAD83: Northing NAD83: Pump Rate: Static Water Level: Zone: UTM Reliability:

Clear/Cloudy: **OTTAWA CITY** Municipality:

Site Info:

PDF URL (Map): https://d2khazk8e83rdv.cloudfront.net/moe_mapping/downloads/2Water/Wells_pdfs/726\7260373.pdf

Order No: 24080700671

Additional Detail(s) (Map)

Well Completed Date: 02/17/2016 Year Completed: 2016 Depth (m): 7.62

45.4108010007042 Latitude:

Map Key Number of Direction/ Elev/Diff Site DB Records Distance (m) (m)

 Longitude:
 -75.6758973817624

 X:
 -75.67589721960132

 Y:
 45.410800994315885

 Path:
 726\7260373.pdf

Bore Hole Information

 Bore Hole ID:
 1005918539
 Elevation:

 DP2BR:
 Elevrc:

 Spatial Status:
 Zone:
 18

 Code OB:
 East83:
 447111.00

 Code OB Desc:
 North83:
 5028809.00

 Open Hole:
 Org CS:
 UTM83

 Cluster Kind:
 UTMRC:
 4

Date Completed: 02/17/2016 UTMRC Desc: margin of error: 30 m - 100 m

Remarks: Location Method: Vacation Method Desc: on Water Well Record

Location Source Date: Improvement Location Source: Improvement Location Method: Source Revision Comment: Supplier Comment:

Overburden and Bedrock

Materials Interval

Elevrc Desc:

Formation ID: 1006048941

 Layer:
 1

 Color:
 6

 General Color:
 BROWN

 Material 1:
 02

 Material 1 Desc:
 TOPSOIL

Material 2: Material 2 Desc:

Material 3:85Material 3 Desc:SOFTFormation Top Depth:0.0

Formation End Depth: 0.6100000143051147

Formation End Depth UOM: m

Overburden and Bedrock

Materials Interval

Formation ID: 1006048943

Layer: 3 Color: 2 General Color: **GREY** 28 Material 1: SAND Material 1 Desc: Material 2: 05 Material 2 Desc: CLAY Material 3: 85 Material 3 Desc: SOFT

 Formation Top Depth:
 3.6600000858306885

 Formation End Depth:
 5.489999771118164

Formation End Depth UOM: m

Overburden and Bedrock

Materials Interval

Formation ID: 1006048942

Map Key Number of Direction/ Elev/Diff Site DB Records Distance (m) (m)

Layer: 2 Color: 6 **BROWN** General Color: 28 Material 1: Material 1 Desc: SAND 05 Material 2: Material 2 Desc: CLAY Material 3: 85 Material 3 Desc: SOFT

 Formation Top Depth:
 0.6100000143051147

 Formation End Depth:
 3.6600000858306885

Formation End Depth UOM: m

Overburden and Bedrock

Materials Interval

Formation ID: 1006048944

Layer: Color: 2 General Color: **GREY** Material 1: 28 Material 1 Desc: SAND Material 2: 06 Material 2 Desc: SILT Material 3: 85 Material 3 Desc: SOFT

 Formation Top Depth:
 5.489999771118164

 Formation End Depth:
 7.619999885559082

Formation End Depth UOM:

Annular Space/Abandonment

Sealing Record

Plug ID: 1006048953

Layer:

 Plug From:
 0.3100000023841858

 Plug To:
 3.9600000381469727

Plug Depth UOM:

Annular Space/Abandonment

Sealing Record

Plug ID: 1006048952

Layer: 1 0.0

Plug To: 0.3100000023841858

Plug Depth UOM:

Annular Space/Abandonment

Sealing Record

Plug ID: 1006048954

Layer: 3

 Plug From:
 3.9600000381469727

 Plug To:
 7.619999885559082

Plug Depth UOM:

Method of Construction & Well

Use

Method Construction ID: 1006048951

Method Construction Code: 2

DB Map Key Number of Direction/ Elev/Diff Site Records Distance (m) (m)

Method Construction:

Rotary (Convent.)

Other Method Construction:

Pipe Information

Pipe ID: 1006048940

Casing No:

Comment: Alt Name:

Construction Record - Casing

Casing ID: 1006048947

Layer: Material: 5

PLASTIC Open Hole or Material:

Depth From: 0.0

4.570000171661377 Depth To: Casing Diameter: 5.199999809265137

Casing Diameter UOM: Casing Depth UOM: m

Construction Record - Screen

Screen ID: 1006048948

Layer: Slot: 10

Screen Top Depth: 4.570000171661377 7.619999885559082 Screen End Depth:

Screen Material: 5 Screen Depth UOM: m Screen Diameter UOM: cm

6.03000020980835 Screen Diameter:

Water Details

Water ID: 1006048946

Layer: Kind Code: Kind:

Water Found Depth:

Water Found Depth UOM: m

Hole Diameter

1006048945 Hole ID:

16.84000015258789 Diameter:

Depth From: 0.0

7.619999885559082 Depth To:

Hole Depth UOM: m Hole Diameter UOM: cm

NW/129.5 15 Oblats 9 1 of 1 64.2 / 1.25 **WWIS** Ottawa ON

Order No: 24080700671

Well ID: 7382686 Flowing (Y/N): **Construction Date:**

Flow Rate:

Use 1st: Monitoring and Test Hole Data Entry Status: Use 2nd: Data Src:

Final Well Status: Monitoring and Test Hole Date Received: 03/18/2021 TRUE Water Type: Selected Flag:

Number of Direction/ Elev/Diff Site DΒ Map Key Records Distance (m) (m)

Casing Material:

Abandonment Rec: Audit No: Z338250 Contractor: 7241 A302936 Tag: Form Version: 7

Constructn Method:

Owner: Elevation (m): County: OTTAWA-CARLETON Elevatn Reliabilty: Lot:

Depth to Bedrock: Well Depth: Overburden/Bedrock: Pump Rate:

Concession Name: Easting NAD83: Northing NAD83: Zone: UTM Reliability:

> 18 447049.00

5028814.00

Order No: 24080700671

Concession:

Static Water Level: Clear/Cloudy:

OTTAWA CITY Municipality:

Site Info:

PDF URL (Map): https://d2khazk8e83rdv.cloudfront.net/moe_mapping/downloads/2Water/Wells_pdfs/738\7382686.pdf

Additional Detail(s) (Map)

Well Completed Date: 01/28/2021 Year Completed: 2021

Depth (m):

45.4108413128415 Latitude: -75.6766901954582 Longitude: X: -75.6766900328789 Y: 45.4108413063534 Path: 738\7382686.pdf

Bore Hole Information

1008639046 Bore Hole ID: Elevation:

DP2BR: Elevrc: Spatial Status: Zone: Code OB: East83: Code OB Desc: North83:

Open Hole: Org CS: UTM83 Cluster Kind: **UTMRC**: 4 Date Completed: 01/28/2021 **UTMRC Desc:** margin of error: 30 m - 100 m

Remarks: Location Method: wwr

Location Method Desc: on Water Well Record

Elevrc Desc: Location Source Date:

Improvement Location Source: Improvement Location Method: **Source Revision Comment:**

Supplier Comment:

Overburden and Bedrock

Materials Interval

Formation ID: 1009823184

Layer: Color: General Color: **BLACK** Material 1: 27 Material 1 Desc: OTHER Material 2: 11 Material 2 Desc: **GRAVEL** Material 3: 66 Material 3 Desc: **DENSE**

Formation Top Depth: 0.0 0.3100000023841858 Formation End Depth:

Formation End Depth UOM:

Map Key Number of Direction/ Elev/Diff Site DB Records Distance (m) (m)

Overburden and Bedrock

Materials Interval

Material 3 Desc:

Formation ID: 1009823186

 Layer:
 3

 Color:
 2

 General Color:
 GREY

 Material 1:
 05

 Material 1 Desc:
 CLAY

 Material 2:
 06

 Material 2 Desc:
 SILT

 Material 3:
 85

 Formation Top Depth:
 3.0999999046325684

 Formation End Depth:
 6.099999904632568

SOFT

Formation End Depth UOM: m

Overburden and Bedrock Materials Interval

Formation ID: 1009823185

 Layer:
 2

 Color:
 6

 General Color:
 BROWN

 Material 1:
 28

 Material 1 Desc:
 SAND

 Material 2:
 05

 Material 2 Desc:
 CLAY

 Material 3:
 66

 Material 3 Desc:
 DENSE

 Formation Top Depth:
 0.3100000023841858

 Formation End Depth:
 3.0999999046325684

Formation End Depth UOM: m

Annular Space/Abandonment

Sealing Record

Plug ID: 1009824364

Layer:

 Plug From:
 0.3100000023841858

 Plug To:
 2.740000009536743

Plug Depth UOM:

Annular Space/Abandonment

Sealing Record

Plug ID: 1009824365

Layer:

 Plug From:
 2.74000009536743

 Plug To:
 6.099999904632568

Plug Depth UOM: m

Annular Space/Abandonment

Sealing Record

Plug ID: 1009824363

Layer: 1 0.0

Plug To: 0.3100000023841858

Plug Depth UOM:

DB Map Key Number of Direction/ Elev/Diff Site Records Distance (m) (m)

Method of Construction & Well

<u>Use</u>

Method Construction ID: 1009825973 **Method Construction Code:**

Method Construction: Direct Push

Other Method Construction:

Pipe Information

Pipe ID: 1009718268

Casing No: Comment: Alt Name:

Construction Record - Casing

1009826400 Casing ID:

Layer: Material: 5

Open Hole or Material: **PLASTIC**

Depth From: 0.0

Depth To: 3.0999999046325684 4.03000020980835 Casing Diameter:

Casing Diameter UOM: Casing Depth UOM: m

Construction Record - Casing

Casing ID: 1009826401

2 Layer:

Material:

Open Hole or Material:

Depth From: Depth To: Casing Diameter: Casing Diameter UOM:

Casing Depth UOM:

Construction Record - Screen

Screen ID: 1009826819

Layer: 1

Slot: 10 Screen Top Depth: 3.0999999046325684

6.099999904632568 Screen End Depth:

cm

Screen Material: 5 Screen Depth UOM: m Screen Diameter UOM: cm

Screen Diameter: 4.820000171661377

Results of Well Yield Testing

Pumping Test Method Desc:

Pump Test ID: 1009827226

Pump Set At: Static Level:

Final Level After Pumping:

Recommended Pump Depth:

Pumping Rate: Flowing Rate:

Map Key Number of Direction/ Elev/Diff Site DB
Records Distance (m) (m)

Recommended Pump Rate:

Levels UOM: m
Rate UOM: LPM

Water State After Test Code:
Water State After Test:
Pumping Test Method:
Pumping Duration HR:
Pumping Duration MIN:

Flowing:

Hole Diameter

 Hole ID:
 1009825526

 Diameter:
 8.25

 Depth From:
 0.0

Depth To: 6.099999904632568

Hole Depth UOM: m
Hole Diameter UOM: cm

10 1 of 2 NW/129.8 64.2 / 1.25 PETRO-CANADA

15 OBLATT AVE. BEHIND SACRED HEART CONVENT TANK TRUCK (CARGO)

FD

SPL

Order No: 24080700671

OTTAWA CITY ON

Impact to Health:

Agency Involved:

 Ref No:
 81005
 Municipality No:
 20101

Year:
Incident Dt: 1/18/1993
Discharger Report:
Dt MOE Arvl on Scn: Material Group:

MOE Reported Dt: 1/18/1993

Dt Document Closed:

Site No:

MOE Response: Site County/District: Site Geo Ref Meth: Site District Office: Nearest Watercourse: Site Name:

Site Address: Site Region: Site Municipality:

Site Municipality: OTTAWA CITY Site Lot:

Site Conc: Site Geo Ref Accu: Site Map Datum:

Site Map Datum: Northing: Easting:

Incident Cause: PIPE/HOSE LEAK

Incident Preceding Spill:

Environment Impact: POSSIBLE

Health Env Consequence:

Nature of Impact: Soil contamination Contaminant Qty:

System Facility Address:

Client Name:
Client Type:
Source Type:
Contaminant Code:
Contaminant Name:
Contaminant Limit 1:
Contam Limit Freq 1:
Contaminant UN No 1:

Receiving Medium: LAND Incident Reason: ERROR

Incident Summary: PETRO-CANADA-<15L FURNACEOIL ONTO GROUND, NOZZLE FELL OFF DRIVER'S HAND.

Number of Direction/ Elev/Diff Site DΒ Map Key Records Distance (m) (m)

Activity Preceding Spill: Property 2nd Watershed: Property Tertiary Watershed:

Sector Type: SAC Action Class:

Call Report Locatn Geodata:

NW/129.8 64.2 / 1.25 2 of 2 15 Oblats Ave 10 **EHS** Ottawa ON K1S 0E6

20200403016 Order No:

Status: С

Report Type: Standard Report 08-APR-20 Report Date: 03-APR-20 Date Received:

Previous Site Name: Lot/Building Size: Additional Info Ordered: Municipality: Client Prov/State: ON

Nearest Intersection:

Nearest Intersection: Municipality:

Client Prov/State:

Search Radius (km):

Search Radius (km): .25 X:

-75.6769151 Y: 45.4107502

ON

.25

Ottawa

Ottawa 45.41055556

-75.6744444

-75.67687041

45.41077639

EASR

GEN

Order No: 24080700671

1 of 1 NW/130.2 64.2 / 1.25 15 Oblate Ave 11 **EHS** Ottawa ON K1S 0E6

X:

Y:

Order No: 20312400386

Status: С

Report Type: **Custom Report** Report Date: 27-NOV-20 Date Received: 24-NOV-20

Previous Site Name: Lot/Building Size:

Fire Insur. Maps and/or Site Plans; Topographic Maps Additional Info Ordered:

1 of 3 E/134.1 59.8 / -3.09 **GREYSTONE VILLAGE RETIREMENT** 12

> RESIDENCE INC. 225 Scholastic DR Ottawa ON K1S 5H3

MOE District:

Municipality:

Latitude:

Longitude:

Geometry X:

Geometry Y:

Approval No: R-009-2110402398 Status: REGISTERED 2018-04-19 Date: Record Type: **EASR**

Link Source: **MOFA** Water Taking - Construction Dewatering Project Type:

Full Address:

Approval Type:

SWP Area Name:

PDF NAICS Code: PDF URL:

PDF Site Location:

EASR-Water Taking - Construction Dewatering

Rideau Valley

2 of 3 12

E/134.1 59.8 / -3.09 Bayshore Bayshore 225 Scholastic Drive

Ottawa ON K1S 5W2

Generator No: ON6339452

SIC Code: SIC Description:

As of Nov 2021 Approval Years:

PO Box No:

Country: Canada

erisinfo.com | Environmental Risk Information Services

DB Map Key Number of Direction/ Elev/Diff Site Records Distance (m) (m) Registered Status: Co Admin: Choice of Contact: Phone No Admin: Contaminated Facility: MHSW Facility: Detail(s) Waste Class: 312 P Waste Class Name: Pathological wastes 3 of 3 E/134.1 59.8 / -3.09 Bayshore Bayshore 12 **GEN** 225 Scholastic Drive Ottawa ON K1S 5W2 ON6339452 Generator No: SIC Code: SIC Description: As of Oct 2022 Approval Years: PO Box No: Country: Canada Registered Status: Co Admin: Choice of Contact: Phone No Admin: Contaminated Facility: MHSW Facility: Detail(s) Waste Class: 312 P Waste Class Name: PATHOLOGICAL WASTES 175 MAIN STREET 1 of 1 E/135.6 59.8 / -3.09 13 **WWIS** Ottawa ON 7281515 Well ID: Flowing (Y/N): **Construction Date:** Flow Rate: Use 1st: Monitoring Data Entry Status: Use 2nd: Data Src: Final Well Status: Abandoned-Other Date Received: 02/22/2017 Water Type: Selected Flag: **TRUE** Casing Material: Abandonment Rec: Yes Contractor: Audit No: Z217439 7148 Form Version: Tag: Constructn Method: Owner: OTTAWA-CARLETON Elevation (m): County: Elevatn Reliabilty: Lot: Depth to Bedrock: Concession: Well Depth: Concession Name: Overburden/Bedrock: Easting NAD83: Pump Rate: Northing NAD83: Static Water Level: Zone: Clear/Cloudy: UTM Reliability: **OTTAWA CITY** Municipality:

Additional Detail(s) (Map)

Bore Hole ID: 1006355798 **Tag No:**

Depth M: Contractor: 7148

Order No: 24080700671

Site Info:

DB Map Key Number of Direction/ Elev/Diff Site Records Distance (m) (m)

Year Completed: 2016 45.4094873457954 Latitude: Well Completed Dt: 12/06/2016 Longitude: -75.67428430599 45.409487339294486 Audit No: Z217439 Y: X: -75.67428414423802 Path:

Bore Hole Information

Bore Hole ID: 1006355798 Elevation: DP2BR: Elevrc:

Spatial Status: Zone: 18 447236.00 Code OB: East83: Code OB Desc: North83: 5028662.00 UTM83 Open Hole: Org CS: Cluster Kind: **UTMRC**:

Date Completed: 12/06/2016 **UTMRC Desc:** margin of error: 30 m - 100 m

Location Method: Location Method Desc: on Water Well Record

Remarks:

Elevrc Desc: Location Source Date:

Improvement Location Source: Improvement Location Method: Source Revision Comment:

Supplier Comment:

Overburden and Bedrock

Materials Interval

1006594126 Formation ID:

m

Layer: Color:

General Color: Material 1: Material 1 Desc: Material 2: Material 2 Desc: Material 3: Material 3 Desc: Formation Top Depth: Formation End Depth: Formation End Depth UOM:

Method of Construction & Well Use

Method Construction ID: 1006594132 **Method Construction Code:** Method Construction:

Other Method Construction:

Pipe Information

1006594125 Pipe ID:

Casing No:

Comment: Alt Name:

Construction Record - Casing

Casing ID: 1006594129

Layer: Material:

Open Hole or Material:

DB Map Key Number of Direction/ Elev/Diff Site Records Distance (m) (m)

LES MISSIONNAIRES OBLATS DE M.1.

OTTAWA ON K1S 1C3

175 RUE MAIN, EDIFICE DESCHATELETS

Depth From: Depth To: Casing Diameter:

Casing Diameter UOM: cm Casing Depth UOM: m

Construction Record - Screen

Screen ID: 1006594130

Layer: Slot:

Screen Top Depth: Screen End Depth: Screen Material: Screen Depth UOM:

m Screen Diameter UOM: cm

Screen Diameter:

Water Details

Water ID: 1006594128

Layer: Kind Code: Kind:

Water Found Depth: Water Found Depth UOM: m

Hole Diameter

Hole ID: 1006594127

Diameter: Depth From: Depth To:

Hole Depth UOM: m Hole Diameter UOM: cm

14 1 of 14 W/137.3

Generator No: ON0926100

SIC Code:

*** NOT DEFINED *** SIC Description: Approval Years: 86,87,88,89,90

PO Box No: Country: Status: Co Admin: Choice of Contact: Phone No Admin: Contaminated Facility:

MHSW Facility: Detail(s)

Waste Class: 252

2 of 14

Waste Class Name: WASTE OILS & LUBRICANTS

W/137.3 66.0 / 3.02 LES MISSIONNAIRES OBLATS DE M.1. 175 RUE MAIN OTTAWA ON K1S 1C3

66.0 / 3.02

14

GEN

GEN

DB Map Key Number of Direction/ Elev/Diff Site Records Distance (m) (m) Generator No: ON0926100 SIC Code: 9811 SIC Description: RELIGOUS ORGAN. Approval Years: 92,93,97,98 PO Box No: Country: Status: Co Admin: Choice of Contact: Phone No Admin: Contaminated Facility: MHSW Facility: Detail(s) Waste Class: 252 Waste Class Name: WASTE OILS & LUBRICANTS LES MISSIONNAIRES OBLATS DE M.1. 24-413 14 3 of 14 W/137.3 66.0 / 3.02 **GEN** 175 RUE MAIN, EDIFICE DESCHATELETS OTTAWA ON K1S 1C3 Generator No: ON0926100 SIC Code: 9811 SIC Description: RELIGOUS ORGAN. Approval Years: 94,95,96 PO Box No: Country: Status: Co Admin: Choice of Contact: Phone No Admin: Contaminated Facility: MHSW Facility: Detail(s) Waste Class: 252 Waste Class Name: WASTE OILS & LUBRICANTS 14 4 of 14 W/137.3 66.0 / 3.02 LES MISSIONNAIRES OBLATS DE M. I. **GEN** 175 RUE MAIN OTTAWA ON K1S 1C3 Generator No: ON0926100 SIC Code: 9811 RELIGOUS ORGAN. SIC Description: Approval Years: 99,00,01 PO Box No: Country: Status: Co Admin: Choice of Contact: Phone No Admin: Contaminated Facility: MHSW Facility: Detail(s)

Order No: 24080700671

WASTE OILS & LUBRICANTS

252

Waste Class:

Waste Class Name:

Number of Direction/ Elev/Diff Site DΒ Map Key Records Distance (m) (m) 5 of 14 W/137.3 66.0 / 3.02 LES MISSIONNAIRES OBLATS DE M. I. 14 **GEN EDIFICE DESCHATELETS 175 RUE MAIN OTTAWA ON K1S 1C3** ON0926100 Generator No: SIC Code: SIC Description: Approval Years: 02,03,04,05 PO Box No: Country: Status: Co Admin: Choice of Contact: Phone No Admin: Contaminated Facility: MHSW Facility: Detail(s) Waste Class: 252 Waste Class Name: WASTE OILS & LUBRICANTS 6 of 14 W/137.3 66.0 / 3.02 14 175 Main St **EHS** Ottawa ON K1S1C3 20140228022 Order No: Nearest Intersection: Municipality: Status: С Report Type: Standard Report Client Prov/State: ON 11-MAR-14 Report Date: Search Radius (km): .25 Date Received: 28-FEB-14 X: -75.675053 Y: 45.409969 Previous Site Name: Lot/Building Size: 17.7 acres Additional Info Ordered: City Directory 14 7 of 14 W/137.3 66.0 / 3.02 175 Main Street Regional Inc. **PTTW** 175 Main Street Address: Lot: 28, Concession: 1, Geographic Township: OTTAWAY, Ottawa, City District Office: Ottawa GeoReference: Zone: 18, **UTM Easting:** 447255, UTM Northing: 5028510, , Site #: 5695-9XRKS9 CITY OF OTTAWA ON 012-4460 Decision Posted: EBR Registry No: Ministry Ref No: 3415-9XRKV4 Exception Posted: Notice Type: Instrument Decision Section: Notice Stage: Act 1: Notice Date: October 20, 2015 Act 2: Proposal Date: June 24, 2015 Site Location Map: Year: 2015 Instrument Type: (OWRA s. 34) - Permit to Take Water Off Instrument Name: Posted By: Company Name: 175 Main Street Regional Inc. Site Address: Location Other: Proponent Name: Proponent Address: 1737 Woodard Drive, 2nd FL, Ottawa Ontario, Canada K2C 0P9 Comment Period:

Order No: 24080700671

Site Location Details:

URL:

Number of Direction/ Elev/Diff Site DΒ Map Key Records Distance (m) (m)

175 Main Street Address: Lot: 28, Concession: 1, Geographic Township: OTTAWAY, Ottawa, City District Office: Ottawa GeoReference: Zone: 18, UTM Easting: 447255, UTM Northing: 5028510, , Site #: 5695-9XRKS9 CITY OF OTTAWA

8 of 14 W/137.3 66.0 / 3.02 GREYSTONE VILLAGE INC. 14

175 MAIN ST

OTTAWA ON K1S 1C3

Approval No: R-009-5110086669 **MOE District:** Ottawa **REGISTERED OTTAWA** Status: Municipality: Date: 2017-02-27 Latitude: 45.40972222 Record Type: **EASR** Longitude: -75.67472222

MOFA Link Source: Geometry X: Project Type: Water Taking - Construction Dewatering Geometry Y: Full Address:

Approval Type: SWP Area Name:

PDF NAICS Code:

PDF URL:

PDF Site Location:

EASR-Water Taking - Construction Dewatering

Rideau Valley

14 9 of 14 W/137.3 66.0 / 3.02 **EQ Homes Development** 175 Main Street

Ottawa ON K1S 1C3

Generator No: ON3155991 SIC Code: 236210

INDUSTRIAL BUILDING AND STRUCTURE CONSTRUCTION SIC Description:

Approval Years: 2016

PO Box No:

Country: Canada

Status:

Co Admin:

Choice of Contact: CO_OFFICIAL Phone No Admin:

Contaminated Facility: No MHSW Facility: No

Detail(s)

Waste Class: 146

Waste Class Name: OTHER SPECIFIED INORGANICS

10 of 14 W/137.3 66.0 / 3.02 **EQ Homes Development** 14

175 Main Street Ottawa ON K1S 1C3

ON3155991 Generator No: SIC Code:

SIC Description:

As of Jun 2017 Approval Years: PO Box No: Canada Country: Registered Status:

Co Admin: Choice of Contact: Phone No Admin: Contaminated Facility:

MHSW Facility:

EASR

GEN

GEN

Map Key Number of Direction/ Elev/Diff Site DB

Records Distance (m) (m)

Detail(s)

Waste Class: 146 T

Waste Class Name: Other specified inorganic sludges, slurries or solids

14 11 of 14 W/137.3 66.0 / 3.02 Greystone Village Inc.

175 Main St Ottawa ON K2C 0P9

 Approval No:
 6075-AP5QFK
 MOE District:

 Approval Date:
 2017-07-12
 City:

 Status:
 Approved
 Longitude:

 Record Type:
 ECA
 Latitude:

 Link Source:
 IDS
 Geometry X:

SWP Area Name:Geometry Y:Approval Type:ECA-MUNICIPAL AND PRIVATE SEWAGE WORKSProject Type:MUNICIPAL AND PRIVATE SEWAGE WORKS

Business Name: Greystone Village Inc.

Address: 175 Main St

Full Address:

Full PDF Link: https://www.accessenvironment.ene.gov.on.ca/instruments/5131-ANCLCR-14.pdf

PDF Site Location:

14 12 of 14 W/137.3 66.0 / 3.02 Greystone Village Inc.
175 Main St

Ottawa ON K2C 0P9

0292-AP6PWR Approval No: **MOE District:** 2017-07-12 Approval Date: City: Approved Status: Longitude: **ECA** Record Type: Latitude: Link Source: IDS Geometry X: Geometry Y:

SWP Area Name:

Approval Type:

Project Type:

Geometry Y.

ECA-MUNICIPAL AND PRIVATE SEWAGE WORKS

MUNICIPAL AND PRIVATE SEWAGE WORKS

Business Name: Greystone Village Inc.

Address: 175 Main St

Full Address:
Full PDF Link: https://www.accessenvironment.ene.gov.on.ca/instruments/5941-ANKJWM-14.pdf

PDF Site Location:

14 13 of 14 W/137.3 66.0 / 3.02 Greystone Village Inc.

175 Main St Ottawa ON K2C 0P9

Order No: 24080700671

Approval No: 3454-APEHFQ **MOE District:** 2017-07-31 Approval Date: City: Approved Longitude: Status: Record Type: **ECA** Latitude: **IDS** Geometry X: Link Source: SWP Area Name: Geometry Y:

Approval Type:ECA-MUNICIPAL AND PRIVATE SEWAGE WORKSProject Type:MUNICIPAL AND PRIVATE SEWAGE WORKS

Business Name: Greystone Village Inc.

Address: 175 Main St

Full Address:

Full PDF Link: https://www.accessenvironment.ene.gov.on.ca/instruments/5071-ANXLCQ-14.pdf

PDF Site Location:

Map Key Number of Direction/ Elev/Diff Site DΒ Records Distance (m) (m) Elite Environmental Group Inc 14 14 of 14 W/137.3 66.0 / 3.02 **GEN** 175 Main Street Ottawa ON K1S 1C4

Generator No: ON8879120

SIC Code:

SIC Description:

Approval Years: As of Nov 2021 PO Box No:

Country: Canada
Status: Registered
Co Admin:

Co Admin: Choice of Contact: Phone No Admin: Contaminated Facility: MHSW Facility:

Detail(s)

Waste Class: 252 L

Waste Class Name: Waste crankcase oils and lubricants

Waste Class: 263 l

Waste Class Name: Misc. waste organic chemicals

15 1 of 1 SE/137.6 62.0/-0.98 WWIS

Well ID: 7378022 Flowing (Y/N):
Construction Date: Flow Rate:

Use 1st:

Use 2nd:

Data Entry Status: Yes

Data Src:

Final Well Status:Date Received:01/19/2021Water Type:Selected Flag:TRUECasing Material:Abandonment Rec:

 Audit No:
 C35532
 Contractor:
 1844

 Tag:
 A251389
 Form Version:
 8

 Constructn Method:
 Owner:

Elevation (m): County: OTTAWA-CARLETON Elevatn Reliability: Lot:

Depth to Bedrock:

Well Depth:

Overburden/Bedrock:

Pump Rate:

Concession:

Concession Name:

Easting NAD83:

Northing NAD83:

Static Water Level: Zone:
Clear/Cloudy: UTM Reliability:

Municipality: OTTAWA CITY
Site Info:

Additional Detail(s) (Map)

 Bore Hole ID:
 1008598053
 Tag No:
 A251389

 Depth M:
 Contractor:
 1844

 Year Completed:
 2019
 Latitude:
 45.4087448389431

 Well Completed Dt:
 02/26/2019
 Longitude:
 -75.6750294373838

 Audit No:
 C35532
 Y:
 45.40874483201244

 Path:
 X:
 -75.67502927502252

18

Order No: 24080700671

Bore Hole Information

Bore Hole ID: 1008598053 Elevation:

DP2BR: Elevrc: Spatial Status: Zone:

Map Key Number of Direction/ Elev/Diff Site DB

Location Method:

Records Distance (m) (m)

 Code OB:
 East83:
 447177.00

 Code OB Desc:
 North83:
 5028580.00

 Open Hole:
 Org CS:
 UTM83

 Cluster Kind:
 UTMRC:
 4

 Cluster Kind:
 UTMRC:
 4

 Date Completed:
 02/26/2019
 UTMRC Desc:
 margin of error: 30 m - 100 m

Remarks:
Location Method Desc: on Water Well Record

Elevrc Desc:

Location Source Date:

Improvement Location Source: Improvement Location Method: Source Revision Comment:

Supplier Comment:

16 1 of 1 WNW/139.3 64.9 / 1.94 15 Oblats
Ottawa ON WWIS

Well ID: 7382684 Flowing (Y/N):
Construction Date: Flow Rate:

Use 1st: Monitoring and Test Hole Data Entry Status:
Use 2nd: Data Src:

Final Well Status:Monitoring and Test HoleDate Received:03/18/2021Water Type:Selected Flag:TRUE

Casing Material: Abandonment Rec:

 Audit No:
 Z338252
 Contractor:
 7241

 Tag:
 A302934
 Form Version:
 7

Tag: A302934 Form Version: 7
Constructn Method: Owner:

Elevation (m): County: OTTAWA-CARLETON

Elevatn Reliability:

Depth to Bedrock:

Well Depth:

Concession Name:

Overburden/Redrock:

Esting NAD82:

Overburden/Bedrock:Easting NAD83:Pump Rate:Northing NAD83:Static Water Level:Zone:

Clear/Cloudy: UTM Reliability:

Municipality: OTTAWA CITY

Site Info:

PDF URL (Map): https://d2khazk8e83rdv.cloudfront.net/moe_mapping/downloads/2Water/Wells_pdfs/738\7382684.pdf

Additional Detail(s) (Map)

Well Completed Date: 01/28/2021 Year Completed: 2021

Depth (m):

 Latitude:
 45.4106398145541

 Longitude:
 -75.6772756469545

 X:
 -75.67727548543378

 Y:
 45.41063980787167

 Path:
 738\7382684.pdf

Bore Hole Information

 Bore Hole ID:
 1008639040
 Elevation:

 DP2BR:
 Elevrc:

Spatial Status: Zone: 18

 Code OB:
 East83:
 447003.00

 Code OB Desc:
 North83:
 5028792.00

 Open Hole:
 Org CS:
 UTM83

 Cluster Kind:
 UTMRC:
 4

Date Completed: 01/28/2021 UTMRC Desc: margin of error : 30 m - 100 m

Order No: 24080700671

Remarks: Location Method: www

Location Method Desc: on Water Well Record

DB Map Key Number of Direction/ Elev/Diff Site Records Distance (m) (m)

Elevrc Desc:

Location Source Date:

Improvement Location Source: Improvement Location Method: Source Revision Comment:

Supplier Comment:

Overburden and Bedrock

Materials Interval

1009823180 Formation ID:

Layer: 2 Color: General Color: **GREY** Material 1: 05 Material 1 Desc: CLAY Material 2: 06 Material 2 Desc: SILT Material 3: 85 Material 3 Desc: SOFT

3.3499999046325684 Formation Top Depth: Formation End Depth: 6.099999904632568

Formation End Depth UOM:

Overburden and Bedrock

Materials Interval

1009823179 Formation ID:

Layer: 2 Color: **BROWN** General Color: Material 1: 28 SAND Material 1 Desc: Material 2: 05 Material 2 Desc: CLAY Material 3: 85 Material 3 Desc: SOFT

Formation Top Depth: 0.3100000023841858 Formation End Depth: 3.3499999046325684

Formation End Depth UOM:

Overburden and Bedrock

Materials Interval

1009823178 Formation ID:

Layer: Color: 8 General Color: **BLACK** Material 1: 27 OTHER Material 1 Desc: Material 2: Material 2 Desc: **GRAVEL** Material 3: 66 Material 3 Desc: **DENSE**

Formation Top Depth: 0.3100000023841858 Formation End Depth:

0.0

Formation End Depth UOM:

Annular Space/Abandonment

Sealing Record

1009824357 Plug ID:

Map Key Number of Direction/ Elev/Diff Site DB
Records Distance (m) (m)

Layer: 1
Plug From: 0.0

Plug To: 0.3100000023841858

Plug Depth UOM: m

Annular Space/Abandonment

Sealing Record

Plug ID: 1009824359

Layer:

 Plug From:
 2.740000009536743

 Plug To:
 6.099999904632568

Plug Depth UOM: m

Annular Space/Abandonment

Sealing Record

Plug ID: 1009824358

Layer: 2

 Plug From:
 0.3100000023841858

 Plug To:
 2.740000009536743

Plug Depth UOM:

Method of Construction & Well

<u>Use</u>

Method Construction ID: 1009825971

Method Construction Code:

Method Construction:Other MethodOther Method Construction:Direct Push

Pipe Information

Pipe ID: 1009718266

Casing No: 0

Comment: Alt Name:

Construction Record - Casing

Casing ID: 1009826398

Layer:

Material: 5

Open Hole or Material: PLASTIC

Depth From: 0.0

 Depth To:
 3.0999999046325684

 Casing Diameter:
 4.0300020980835

Casing Diameter UOM: cm
Casing Depth UOM: m

Construction Record - Screen

Screen ID: 1009826817

Layer: 1 **Slot:** 10

 Screen Top Depth:
 3.0999999046325684

 Screen End Depth:
 6.099999904632568

Screen Material: 5
Screen Depth UOM: m
Screen Diameter UOM: cm

Screen Diameter: 4.820000171661377

Number of Direction/ Elev/Diff Site DΒ Map Key Records Distance (m) (m)

Results of Well Yield Testing

Pumping Test Method Desc:

Pump Test ID: 1009827224

Pump Set At: Static Level:

Final Level After Pumping: Recommended Pump Depth:

Pumping Rate: Flowing Rate:

Recommended Pump Rate:

Levels UOM: Rate UOM: LPM

Water State After Test Code: Water State After Test: Pumping Test Method: Pumping Duration HR: **Pumping Duration MIN:**

Flowing:

Hole Diameter

1009825524 Hole ID: Diameter: 8.25

0.0 Depth From:

Depth To: 6.099999904632568

0

Hole Depth UOM: Hole Diameter UOM: cm

1 of 1 NW/140.2 64.2 / 1.25 15 Oblats 17 **WWIS** Ottawa ON

Well ID: 7382685

Flowing (Y/N): **Construction Date:** Flow Rate: Use 1st: Monitoring and Test Hole Data Entry Status: Use 2nd: Data Src:

Final Well Status: Monitoring and Test Hole Date Received: 03/18/2021 Selected Flag: TRUE

Water Type:

Casing Material:

Abandonment Rec: Audit No: Z338251 Contractor: 7241 A302935 Form Version:

Tag: Constructn Method: Owner:

County: **OTTAWA-CARLETON** Elevation (m): Elevatn Reliabilty: Lot: Depth to Bedrock: Concession:

Well Depth: Concession Name: Overburden/Bedrock: Easting NAD83: Pump Rate: Northing NAD83:

Static Water Level: Zone: Clear/Cloudy: UTM Reliability:

OTTAWA CITY Municipality:

Site Info:

PDF URL (Map): https://d2khazk8e83rdv.cloudfront.net/moe_mapping/downloads/2Water/Wells_pdfs/738\7382685.pdf

Order No: 24080700671

Additional Detail(s) (Map)

Well Completed Date: 01/28/2021 Year Completed: 2021

Depth (m):

Latitude: 45.4109218644016 Map Key Number of Direction/ Elev/Diff Site DB Records Distance (m) (m)

Elevation:

18 447043.00

5028823.00 UTM83

margin of error: 30 m - 100 m

Order No: 24080700671

Elevrc:

East83:

North83:

Org CS: UTMRC:

UTMRC Desc:

Location Method:

Zone:

 Longitude:
 -75.6767678348865

 X:
 -75.6767676333803

 Y:
 45.41092185712536

 Path:
 738\7382685.pdf

Bore Hole Information

Bore Hole ID: 1008639043 **DP2BR:**

Spatial Status:
Code OB:
Code OB Desc:
Open Hole:
Cluster Kind:

Date Completed: 01/28/2021

Remarks:

Location Method Desc: on Water Well Record

Elevrc Desc:

Location Source Date:

Improvement Location Source: Improvement Location Method: Source Revision Comment:

Supplier Comment:

Overburden and Bedrock

Materials Interval

Formation ID: 1009823181

Layer: Color: **BLACK** General Color: Material 1: 27 OTHER Material 1 Desc: Material 2: 11 Material 2 Desc: **GRAVEL** Material 3: 66 Material 3 Desc: **DENSE**

Formation Top Depth: 0.0

Formation End Depth: 0.3100000023841858

Formation End Depth UOM:

Overburden and Bedrock

Materials Interval

Formation ID: 1009823182

Layer: 2 **Color:** 6

 General Color:
 BROWN

 Material 1:
 28

 Material 1 Desc:
 SAND

 Material 2:
 05

 Material 2 Desc:
 CLAY

 Material 3:
 66

 Material 3 Desc:
 DENSE

 Formation Top Depth:
 0.310000023841858

 Formation End Depth:
 3.0999999046325684

Formation End Depth UOM: m

Overburden and Bedrock

Materials Interval

Formation ID: 1009823183

Map Key Number of Direction/ Elev/Diff Site DB Records Distance (m) (m)

Layer: 3 Color: **GREY** General Color: Material 1: 05 Material 1 Desc: CLAY 06 Material 2: Material 2 Desc: SILT Material 3: 85 Material 3 Desc: SOFT

 Formation Top Depth:
 3.0999999046325684

 Formation End Depth:
 6.099999904632568

Formation End Depth UOM:

Annular Space/Abandonment

Sealing Record

Plug ID: 1009824362

Layer: 3

 Plug From:
 2.74000009536743

 Plug To:
 6.099999904632568

Plug Depth UOM: m

Annular Space/Abandonment

Sealing Record

Plug ID: 1009824361

Layer: 2

 Plug From:
 0.3100000023841858

 Plug To:
 2.740000009536743

Plug Depth UOM: m

Annular Space/Abandonment

Sealing Record

Plug ID: 1009824360

Layer: 1

Plug From: 0.0

Plug To: 0.3100000023841858

Plug Depth UOM: m

Method of Construction & Well

<u>Use</u>

Method Construction ID: 1009825972

Method Construction Code: D

Method Construction: Direct Push

Other Method Construction:

Pipe Information

Pipe ID: 1009718267

Casing No: 0

Comment: Alt Name:

Construction Record - Casing

Casing ID: 1009826399

Layer: 1 Material: 5

Open Hole or Material: PLASTIC

Map Key Number of Direction/ Elev/Diff Site DB
Records Distance (m) (m)

Depth From: 0.0

 Depth To:
 3.0999999046325684

 Casing Diameter:
 4.03000020980835

Casing Diameter UOM: cm
Casing Depth UOM: m

Construction Record - Screen

Screen ID: 1009826818

Layer: 1 **Slot:** 10

 Screen Top Depth:
 3.0999999046325684

 Screen End Depth:
 6.099999904632568

Screen Material: 5
Screen Depth UOM: m
Screen Diameter UOM: cm

Screen Diameter: 4.820000171661377

Results of Well Yield Testing

Pumping Test Method Desc:

Pump Test ID: 1009827225

Pump Set At: Static Level:

Final Level After Pumping: Recommended Pump Depth:

Pumping Rate: Flowing Rate:

Recommended Pump Rate:

Levels UOM: m
Rate UOM: LPM

Water State After Test Code: Water State After Test: Pumping Test Method: Pumping Duration HR:

Pumping Duration MIN: Flowing:

Hole Diameter

 Hole ID:
 1009825525

 Diameter:
 8.25

 Depth From:
 0.0

Depth To: 6.099999904632568

0

Hole Depth UOM: m
Hole Diameter UOM: cm

18 1 of 1 S/146.3 62.9 / -0.06 175 MAIN ST OTTAWA ON WWIS

Well ID: 7260372 Flowing (Y/N): Construction Date: Flow Rate:

Construction Date: Flow Rate:
Use 1st: Data Entry Status:
Use 2nd: Data Src:

Final Well Status: Abandoned-Other Date Received: 03/31/2016
Water Type: Selected Flag: TRUE

Casing Material:Abandonment Rec:YesAudit No:Z222382Contractor:7241Tag:Form Version:7

 Constructn Method:
 Owner:

 Elevation (m):
 County:
 OTTAWA-CARLETON

Elevatn Reliabilty: Lot:

DB Number of Direction/ Elev/Diff Site Map Key Records Distance (m) (m)

Depth to Bedrock:

Concession: Well Depth: Concession Name: Overburden/Bedrock: Easting NAD83: Pump Rate: Northing NAD83: Static Water Level: Zone:

UTM Reliability:

Clear/Cloudy: Municipality:

Site Info:

OTTAWA CITY

PDF URL (Map): https://d2khazk8e83rdv.cloudfront.net/moe_mapping/downloads/2Water/Wells_pdfs/726\7260372.pdf

Additional Detail(s) (Map)

Well Completed Date: 02/17/2016 Year Completed: 2016

Depth (m):

Latitude: 45.4084786058007 Longitude: -75.6759080191134 X: -75.67590785674606 Y: 45.40847859894725 726\7260372.pdf Path:

Bore Hole Information

Bore Hole ID: 1005918536

Elevation: DP2BR: Elevrc: Spatial Status: Zone:

18 Code OB: East83: 447108.00 Code OB Desc: North83: 5028551.00 Open Hole: Org CS: UTM83 Cluster Kind: UTMRC:

Date Completed: 02/17/2016 UTMRC Desc: margin of error: 30 m - 100 m

Order No: 24080700671

Remarks: Location Method:

Location Method Desc: on Water Well Record

Elevrc Desc:

Location Source Date:

Improvement Location Source: Improvement Location Method: Source Revision Comment: Supplier Comment:

Annular Space/Abandonment

Sealing Record

1006048927 Plug ID:

Layer:

Plug From: 1.2200000286102295 10.670000076293945 Plug To:

Plug Depth UOM: m

Annular Space/Abandonment

Sealing Record

Plug ID: 1006048926 Layer: 1

Plug From: 0.0

1.2200000286102295 Plug To:

Plug Depth UOM:

Method of Construction & Well

<u>Use</u>

Map Key Number of Direction/ Elev/Diff Site DB
Records Distance (m) (m)

Method Construction ID:

Method Construction Code: Method Construction: Other Method Construction: 1006048925

Pipe Information

Pipe ID: 1006048916

Casing No:

Comment: Alt Name:

Construction Record - Casing

Casing ID: 1006048920

Layer:

Material: 5

Open Hole or Material: PLASTIC

Depth From: Depth To:

Casing Diameter: 5.199999809265137

Casing Diameter UOM: cm
Casing Depth UOM: m

Construction Record - Screen

Screen ID: 1006048924

Layer: Slot:

Screen Top Depth: Screen End Depth: Screen Material: Screen Depth UOM

Screen Depth UOM: m
Screen Diameter UOM: cm

Screen Diameter:

Water Details

Water ID: 1006048919

Layer: Kind Code: Kind:

Water Found Depth:

Water Found Depth UOM:

Hole Diameter

 Hole ID:
 1006048918

 Diameter:
 5.69999809265137

Depth From: 0.0

Depth To: 10.670000076293945

Hole Depth UOM: m
Hole Diameter UOM: cm

19 1 of 1 E/156.2 59.9 / -3.06 175 MAIN STREET WWIS

Order No: 24080700671

Well ID: 7281514 Flowing (Y/N):

m

Construction Date: Flow Rate:
Use 1st: Monitoring Data Entry Status:

Use 2nd: Data Src:

DΒ Number of Direction/ Elev/Diff Site Map Key Records Distance (m) (m)

Final Well Status:

Water Type:

Casing Material:

Audit No: Z217440

Tag: Constructn Method:

Elevation (m): Elevatn Reliabilty: Depth to Bedrock: Well Depth:

Overburden/Bedrock: Pump Rate: Static Water Level:

Clear/Cloudy:

Municipality:

Site Info:

Abandoned-Other

02/22/2017 Date Received: Selected Flag: TRUE Abandonment Rec: Yes 7148 Contractor: Form Version: 7

Owner:

County: **OTTAWA-CARLETON**

18

447261.00

UTM83

wwr

5028706.00

margin of error: 30 m - 100 m

Order No: 24080700671

Lot: Concession: Concession Name: Easting NAD83: Northing NAD83:

Zone:

Elevation:

Elevro:

East83:

North83:

Org CS:

UTMRC:

UTMRC Desc:

Location Method:

Zone:

UTM Reliability:

PDF URL (Map): $https://d2khazk8e83rdv.cloudfront.net/moe_mapping/downloads/2Water/Wells_pdfs/7281514.pdf$

NEPEAN TOWNSHIP

Additional Detail(s) (Map)

Well Completed Date: 12/06/2016 Year Completed: 2016

Depth (m):

Latitude: 45.4098852600751 Longitude: -75.6739695571372 X: -75.67396939529434 Y: 45.409885253238 Path: 728\7281514.pdf

Bore Hole Information

Bore Hole ID: 1006355795

DP2BR: Spatial Status: Code OB: Code OB Desc: Open Hole:

Cluster Kind: Date Completed:

12/06/2016

Remarks:

Location Method Desc: on Water Well Record

Elevrc Desc:

Location Source Date:

Improvement Location Source: Improvement Location Method: Source Revision Comment:

Supplier Comment:

Overburden and Bedrock

Materials Interval

Formation ID: 1006594107

Layer: Color:

General Color: Material 1: Material 1 Desc: Material 2: Material 2 Desc: Material 3: Material 3 Desc:

Formation Top Depth:

erisinfo.com | Environmental Risk Information Services

62

Map Key Number of Direction/ Elev/Diff Site DB Records Distance (m) (m)

Formation End Depth:

Formation End Depth UOM: ft

Method of Construction & Well

<u>Use</u>

Method Construction ID: 1006594113

Method Construction Code: Method Construction: Other Method Construction:

Pipe Information

Pipe ID: 1006594106

Casing No:

Comment: Alt Name:

Construction Record - Casing

Casing ID: 1006594110

Layer: Material:

Open Hole or Material:

Depth From:
Depth To:
Casing Diameter:

Casing Diameter UOM: inch Casing Depth UOM: ft

Construction Record - Screen

Screen ID: 1006594111

Layer: Slot:

Screen Top Depth: Screen End Depth: Screen Material:

Screen Material:
Screen Depth UOM: ft
Screen Diameter UOM: inch

Screen Diameter:

Water Details

Water ID: 1006594109

Layer: Kind Code: Kind:

Water Found Depth:

Water Found Depth UOM: ft

Hole Diameter

Hole ID: 1006594108

Diameter: Depth From: Depth To:

Hole Depth UOM: ft
Hole Diameter UOM: inch

Map Key Number of Direction/ Elev/Diff Site DB
Records Distance (m) (m)

20 1 of 1 SSE/156.4 62.0 / -0.98 WWIS

Yes

-75.67520516691495

Order No: 24080700671

Well ID: 7335410 Flowing (Y/N):

Construction Date: Flow Rate:
Use 1st: Data Entry Status:
Use 2nd: Data Src:

Final Well Status:Date Received:06/21/2019Water Type:Selected Flag:TRUECasing Material:Abandonment Rec:

 Audit No:
 C40400
 Contractor:
 1844

 Tag:
 A215096
 Form Version:
 8

Tag: A215096 Form Version: 8
Constructn Method: Owner:

 Elevation (m):
 County:
 OTTAWA-CARLETON

 Elevatn Reliabilty:
 Lot:

 Depth to Bedrock:
 Concession:

Well Depth: Concession Name:
Overburden/Bedrock: Easting NAD83:
Pump Rate: Northing NAD83:
Static Water Level: Zone:
Clear/Cloudy: UTM Reliability:

Municipality: OTTAWA CITY

Site Info:

Additional Detail(s) (Map)

Bore Hole ID: 1007486168 **Tag No**: A215096

 Depth M:
 Contractor:
 1844

 Year Completed:
 2018
 Latitude:
 45.4084917632191

 Well Completed Dt:
 01/08/2018
 Longitude:
 -75.6752053292719

 Audit No:
 C40400
 Y:
 45.40849175637471

Bore Hole Information

Cluster Kind:

Path:

Bore Hole ID: 1007486168 Elevation:

| DP2BR: | Elevre: | Spatial Status: | Zone: | 18 | Code OB: | East83: | 447163.00 | Code OB Desc: | North83: | 5028552.00 | Open Hole: | Org CS: | UTM83

 Date Completed:
 01/08/2018
 UTMRC Desc:
 margin of error: 30 m - 100 m

Remarks: Location Method: wwr

Location Method Desc: on Water Well Record

Cocation Method Desc: On Water Well Record

Elevrc Desc: Location Source Date:

Improvement Location Source:
Improvement Location Method:
Source Revision Comment:
Supplier Comment:

21 1 of 1 ESE/168.7 53.9 / -9.05 175 MAIN ST OTTAWA ON WWIS

X:

UTMRC:

Well ID: 7260318 *Flowing (Y/N)*:

Construction Date:Flow Rate:Use 1st:Monitoring and Test HoleData Entry Status:Use 2nd:0Data Src:

Final Well Status: Monitoring and Test Hole Date Received: 03/31/2016
Water Type: Selected Floa: TRUE

Water Type: Selected Flag: TRUE
Casing Material: Abandonment Rec:

Audit No: Z222390 **Contractor:** 7241

DΒ Map Key Number of Direction/ Elev/Diff Site Records Distance (m) (m)

7

Order No: 24080700671

A169679 Tag: Form Version:

Constructn Method: Owner: **OTTAWA-CARLETON** Elevation (m): County:

Elevatn Reliabilty: Lot: Depth to Bedrock: Concession:

Well Depth: Concession Name: Overburden/Bedrock: Easting NAD83: Pump Rate: Northing NAD83: Static Water Level: Zone:

Clear/Cloudy: UTM Reliability:

NEPEAN TOWNSHIP Municipality:

Site Info:

PDF URL (Map): $https://d2khazk8e83rdv.cloudfront.net/moe_mapping/downloads/2Water/Wells_pdfs/726\318.pdf$

Additional Detail(s) (Map)

02/17/2016 Well Completed Date: Year Completed: 2016 Depth (m): 7.62

45.4093816757746 Latitude: Longitude: -75.6738868924129 -75.67388672969706 X: 45.409381668945784 Y: Path: 726\7260318.pdf

Bore Hole Information

Bore Hole ID: 1005918226 Elevation: DP2BR: Elevrc:

Spatial Status: 18 Zone: Code OB: East83: 447267.00 Code OB Desc: North83: 5028650.00 Open Hole: Org CS: UTM83 Cluster Kind: UTMRC:

02/17/2016 margin of error: 30 m - 100 m Date Completed: UTMRC Desc:

Location Method: Remarks:

Location Method Desc: on Water Well Record

Elevrc Desc: Location Source Date:

Improvement Location Source: Improvement Location Method: Source Revision Comment:

Supplier Comment:

Overburden and Bedrock

Materials Interval

Formation ID: 1006047229

Layer: Color: **GREY** General Color: Material 1: 28 Material 1 Desc: SAND Material 2: 05 Material 2 Desc: CLAY Material 3: 85 Material 3 Desc: SOFT

Formation Top Depth: 3.6600000858306885 Formation End Depth: 5.489999771118164

Formation End Depth UOM:

Map Key Number of Direction/ Elev/Diff Site DB Records Distance (m) (m)

Overburden and Bedrock

Materials Interval

Formation ID: 1006047230

Layer: Color: 2 General Color: **GREY** Material 1: 28 Material 1 Desc: SAND Material 2: 06 Material 2 Desc: SILT Material 3: 85 **SOFT** Material 3 Desc:

 Formation Top Depth:
 5.489999771118164

 Formation End Depth:
 7.619999885559082

Formation End Depth UOM: m

Overburden and Bedrock

Materials Interval

Formation ID: 1006047227

 Layer:
 1

 Color:
 2

 General Color:
 GREY

 Material 1:
 11

 Material 1 Desc:
 GRAVEL

Material 2: Material 2 Desc:

Material 3: 85
Material 3 Desc: SOFT

Formation Top Depth: 0.0

Formation End Depth: 0.6100000143051147

Formation End Depth UOM: m

Overburden and Bedrock

Materials Interval

Formation ID: 1006047228

Layer: 2 Color: General Color: **BROWN** Material 1: 28 Material 1 Desc: SAND 05 Material 2: Material 2 Desc: CLAY Material 3: 85 Material 3 Desc: SOFT

 Formation Top Depth:
 0.6100000143051147

 Formation End Depth:
 3.6600000858306885

Formation End Depth UOM: m

Annular Space/Abandonment

Sealing Record

Plug ID: 1006047238

Layer: 1 0.0

Plug To: 0.3100000023841858

Plug Depth UOM: m

Annular Space/Abandonment

Sealing Record

Map Key Number of Direction/ Elev/Diff Site DB Records Distance (m) (m)

Plug ID: 1006047239

Layer: 2

 Plug From:
 0.3100000023841858

 Plug To:
 3.9600000381469727

Plug Depth UOM:

Annular Space/Abandonment

Sealing Record

Plug ID: 1006047240

Layer:

 Plug From:
 3.9600000381469727

 Plug To:
 7.619999885559082

Plug Depth UOM:

Method of Construction & Well

Use

Method Construction ID: 1006047237

Method Construction Code: 2

Method Construction: Rotary (Convent.)

Other Method Construction:

Pipe Information

Pipe ID: 1006047226

Casing No:

Comment: Alt Name:

Construction Record - Casing

Casing ID: 1006047233

 Layer:
 1

 Material:
 5

 Open Hole or Material:
 PLASTIC

 Depth From:
 0.0

 Depth To:
 4.570000171661377

 Casing Diameter:
 5.199999809265137

Casing Diameter UOM: cm
Casing Depth UOM: m

Construction Record - Screen

Screen ID: 1006047234

Layer: 1 **Slot**: 10

 Screen Top Depth:
 4.570000171661377

 Screen End Depth:
 7.619999885559082

Screen Material: 5
Screen Depth UOM: m
Screen Diameter UOM: cm

Screen Diameter: 6.03000020980835

Water Details

Water ID: 1006047232

Layer: Kind Code: Kind: Map Key Number of Direction/ Elev/Diff Site DB
Records Distance (m) (m)

Water Found Depth:

Water Found Depth UOM: m

Hole Diameter

Hole ID: 1006047231

Diameter: 16.84000015258789

Depth From: 0.0

Depth To: 7.619999885559082

Hole Depth UOM: m Hole Diameter UOM: cm

22 1 of 1 WNW/172.5 66.9 / 3.94 STRATA CONSTRUCTION CORP.

ON

Approval No:R-009-2591758016MOE District:OttawaStatus:REGISTEREDMunicipality:

 Date:
 2016-05-02
 Latitude:
 45.41027778

 Record Type:
 EASR
 Longitude:
 -75.67805556

Link Source: MOFA Geometry X:

Project Type: Water Taking - Construction Dewatering Geometry Y:

Full Address:

Approval Type: EASR-Water Taking - Construction Dewatering

SWP Area Name: Rideau Valley

PDF NAICS Code: PDF URL:

PDF Site Location:

23 1 of 1 N/192.3 61.8/-1.09 City of Ottawa SPL

117 Springhurst Ave Ottawa ON K1S 0E3

Municipality No:

Material Group:

Impact to Health:

Agency Involved:

Order No: 24080700671

Nature of Damage:

Discharger Report:

Ref No: 1680-865M2B

Year: Incident Dt:

Dt MOE Arvl on Scn:
MOE Reported Dt: 6/5/2010

Dt Document Closed: 6/10/2010
Site No:

Site No:

MOE Response: No Field Response

Site County/District: Site Geo Ref Meth: Site District Office: Nearest Watercourse:

Site Name: sewer<UNOFFICIAL>

Site Address:
Site Region:
Site Municipality:
Site Lot:
Site Conc:
Site Geo Ref Accu

Site Geo Ref Accu: Site Map Datum: Northing:

Easting:

Incident Cause: Incident Preceding Spill:

Discharge Or Bypass To A Watercourse

Not Anticipated

Environment Impact:

Health Env Consequence: Nature of Impact:

Contaminant Qty: 0 other - see incident description

System Facility Address:

DB Map Key Number of Direction/ Elev/Diff Site Records Distance (m) (m) Client Name: City of Ottawa Client Type: Source Type: Contaminant Code: 12 Contaminant Name: **GASOLINE** Contaminant Limit 1: Contam Limit Freq 1: Contaminant UN No 1: Receiving Medium: Incident Reason: Spill Incident Summary: Ottawa: gasoline leaking on manhole **Activity Preceding Spill:** Property 2nd Watershed: Property Tertiary Watershed: Sector Type: Sewer SAC Action Class: Land Spills Call Report Locatn Geodata: 1 of 9 WSW/195.3 64.9 / 1.97 CYBERMEDIX HEALTH (SEE & USE ON0246132) 24 GEN 194 MAIN STREET OTTAWA ON K1S 1C2 Generator No: ON0064837 8681 SIC Code: SIC Description: MEDICAL LABORATORIES Approval Years: PO Box No: Country: Status: Co Admin: Choice of Contact: Phone No Admin: Contaminated Facility: MHSW Facility: Detail(s) Waste Class: 312 PATHOLOGICAL WASTES Waste Class Name: 2 of 9 WSW/195.3 64.9 / 1.97 CANADIAN MEDICAL LABORATORIES LIMITED 24 GEN 194 MAIN STREET, SUITE B2 OTTAWA ON K1S 1C3 Generator No: ON0245132 SIC Code: 8681 MEDICAL LABORATORIES SIC Description: Approval Years: 98,99,00,01,02 PO Box No: Country: Status: Co Admin: Choice of Contact: Phone No Admin: Contaminated Facility: MHSW Facility:

Order No: 24080700671

Detail(s)

Waste Class: 312

Waste Class Name: PATHOLOGICAL WASTES

Мар Кеу	Number of Records	Direction/ Distance (m)	Elev/Diff (m)	Site	DB
<u>24</u>	3 of 9	WSW/195.3	64.9 / 1.97	CANADIAN MEDICAL LABORATORIES LIMITED 194 MAIN STREET, STE. B2 OTTAWA ON K1S 1C2	GEN
Generator No: SIC Code: SIC Description: Approval Years: PO Box No: Country: Status: Co Admin: Choice of Contact: Phone No Admin: Contaminated Facility: MHSW Facility:		ON0246132 8681 MEDICAL LABORATORIES 95,96,97			
Detail(s)					
Waste Class: Waste Class Name:		312 PATHOLOGICAL WASTES			
<u>24</u>	4 of 9	WSW/195.3	64.9 / 1.97	CANADIAN MEDICAL LABORATORIES LIMITED 194 MAIN STREET SUITE B-2 OTTAWA ON K1S 1C2	GEN
Generator N SIC Code: SIC Descrip Approval Ye PO Box No: Country: Status: Co Admin: Choice of Co Phone No A Contaminate MHSW Facil	tion: ears: ontact: dmin: ed Facility:	ON0246132 8681 MEDICAL LABOR/ 98	ATORIES		
<u>Detail(s)</u>					
Waste Class: Waste Class Name:		312 PATHOLOGICAL WASTES			
<u>24</u>	5 of 9	WSW/195.3	64.9 / 1.97	CANADIAN (SEE & USE ON0245132)LIMITED 194 MAIN STREET SUITE B-2 OTTAWA ON K1S 1C2	GEN
Generator N SIC Code: SIC Descrip Approval Ye PO Box No: Country: Status: Co Admin: Choice of Co Phone No A Contaminate MHSW Facil	tion: ears: ontact: dmin: ed Facility:	ON0246132 8681 MEDICAL LABORA 99	ATORIES		

DB Map Key Number of Direction/ Elev/Diff Site Records Distance (m) (m) Detail(s) Waste Class: Waste Class Name: PATHOLOGICAL WASTES CML HEALTHCARE INC. 24 6 of 9 WSW/195.3 64.9 / 1.97 **GEN** 194 MAIN STREET, SUITE B2 OTTAWA ON ON0245132 Generator No: SIC Code: 621510 SIC Description: Medical & Diagnostic Laboratories Approval Years: 03,04,05,07,08 PO Box No: Country: Status: Co Admin: Choice of Contact: Phone No Admin: Contaminated Facility: MHSW Facility: Detail(s) Waste Class: 312 Waste Class Name: PATHOLOGICAL WASTES **24** 7 of 9 WSW/195.3 64.9 / 1.97 CML HEALTHCARE INC. **GEN** 194 MAIN STREET, SUITE B2 OTTAWA ON ON0245132 Generator No: SIC Code: 621510 SIC Description: Medical and Diagnostic Laboratories Approval Years: 2009 PO Box No: Country: Status: Co Admin: Choice of Contact: Phone No Admin: Contaminated Facility: MHSW Facility: Detail(s) Waste Class: 312 Waste Class Name: PATHOLOGICAL WASTES **24** 8 of 9 WSW/195.3 64.9 / 1.97 CML HEALTHCARE INC. **GEN** 194 MAIN STREET, SUITE B2 OTTAWA ON ON0245132 Generator No: SIC Code: 621510 SIC Description: Medical and Diagnostic Laboratories Approval Years: 2010 PO Box No: Country: Status: Co Admin:

Order No: 24080700671

Choice of Contact:

Map Key Number of Direction/ Elev/Diff Site DB
Records Distance (m) (m)

Phone No Admin: Contaminated Facility: MHSW Facility:

Detail(s)

Waste Class: 312

Waste Class Name: PATHOLOGICAL WASTES

24 9 of 9 WSW/195.3 64.9 / 1.97 CML HEALTHCARE INC. 194 MAIN STREET, SUITE B2

OTTAWA ON

 Generator No:
 ON0245132

 SIC Code:
 621510

SIC Description: Medical and Diagnostic Laboratories

Approval Years: 20
PO Box No:

Country: Status: Co Admin: Choice of Contact: Phone No Admin: Contaminated Facility: MHSW Facility:

Detail(s)

Waste Class: 312

Waste Class Name: PATHOLOGICAL WASTES

25 1 of 1 W/196.2 67.0 / 4.02 164 Main Street Ottawa ON K1S 1C2

Order No: 20071027002

Status: C

Report Type: CAN - Complete Report

Report Date: 11/6/2007 **Date Received:** 10/27/2007

Previous Site Name: Lot/Building Size: Additional Info Ordered: Nearest Intersection: Municipality:

Client Prov/State:

Nearest Intersection:

 Search Radius (km):
 0.25

 X:
 -75.67845

 Y:
 45.409582

26 1 of 1 W/196.4 65.8 / 2.85 172 Main Street Ottawa ON K1S 1C2

 Order No:
 20200204041

 Status:
 C

Status:CMunicipality:Report Type:Standard ReportClient Prov/State:ONReport Date:07-FEB-20Search Radius (km):.25

 Date Received:
 04-FEB-20
 X:
 -75.6783925

 Previous Site Name:
 Y:
 45.4093568

Lot/Building Size:

72

Additional Info Ordered: Fire Insur. Maps and/or Site Plans; City Directory

27 1 of 9 WSW/198.2 64.9 / 1.97 UPI INC. 39-455
192 MAIN STREET

PARKHILL ON K1S 1C2

DB Map Key Number of Direction/ Elev/Diff Site Records Distance (m) (m) Generator No: ON1446983 SIC Code: 5111 PETROLEUM PROD., WH. SIC Description: Approval Years: 92,93,96,97,98 PO Box No: Country: Status: Co Admin: Choice of Contact: Phone No Admin: Contaminated Facility: MHSW Facility: Detail(s) Waste Class: 221 Waste Class Name: LIGHT FUELS **27** 2 of 9 WSW/198.2 64.9 / 1.97 **PICTON CLEANERS & TAILORS GEN** 192 MAIN STREET PICTON ON K1S 1C2 ON1613900 Generator No: SIC Code: 9721 SIC Description: POWER LAUND./CLEANER Approval Years: 92,93,97,98,99,00,01 PO Box No: Country: Status: Co Admin: Choice of Contact: Phone No Admin: Contaminated Facility: MHSW Facility: Detail(s) Waste Class: HALOGENATED SOLVENTS Waste Class Name: **27** 3 of 9 WSW/198.2 64.9 / 1.97 **NELSON MEDICAL PHARMACY GEN** 192 MAIN STREET OTTAWA ON K1S 1C2 Generator No: ON1874201 SIC Code: 6031 **PHARMACIES** SIC Description: Approval Years: 99 PO Box No: Country: Status: Co Admin: Choice of Contact: Phone No Admin: Contaminated Facility: MHSW Facility: Detail(s) Waste Class: Waste Class Name: **PHARMACEUTICALS**

Map Key	Number of Records	Direction/ Distance (m)	Elev/Diff (m)	Site	DB
<u>27</u>	4 of 9	WSW/198.2	64.9 / 1.97	NELSON ME(SEE & USE ON2373707) 192 MAIN STREET OTTAWA ON K1S 1C2	GEN
Generator No: SIC Code: SIC Description: Approval Years: PO Box No: Country: Status: Co Admin: Choice of Contact: Phone No Admin:		ON1874201 6031 PHARMACIES 00			
Contaminate MHSW Facil					
Detail(s)					
Waste Class: Waste Class Name:		261 PHARMACEUTICALS			
<u>27</u>	5 of 9	WSW/198.2	64.9 / 1.97	GUARDIAN MEDICAL PHARMACY 192 MAIN STREET OTTAWA ON K1S 1C2	GEN
Generator N SIC Code: SIC Descript Approval Ye PO Box No: Country: Status: Co Admin: Choice of Co Phone No Ad Contaminate MHSW Facili	tion: ars: ontact: dmin: ed Facility:	ON2373707 6031 PHARMACIES 00,01			
<u>Detail(s)</u>					
Waste Class: Waste Class Name:		261 PHARMACEUTICALS			
<u>27</u>	6 of 9	WSW/198.2	64.9 / 1.97	PICTON CLEANERS 192 MAIN STREET PICTON ON K1S 1C2	GEN
Generator N SIC Code: SIC Descript Approval Ye PO Box No: Country: Status: Co Admin:	tion: ars:	ON1613900 02,03,04,07,08			
Choice of Co Phone No Ad Contaminate MHSW Facil	dmin: ed Facility:				

Map Key	Number of Records	Direction/ Distance (m)	Elev/Diff (m)	Site	DB
Detail(s)					
Waste Class: Waste Class Name:		241 HALOGENATED SOLVENTS			
<u>27</u>	7 of 9	WSW/198.2	64.9 / 1.97	PICTON CLEANERS 192 MAIN STREET PICTON ON	GEN
Generator No SIC Code: SIC Descript Approval Ye. PO Box No: Country: Status: Co Admin: Choice of Co	tion: ars:	ON1613900 256894 2009			
Phone No Ad Contaminate MHSW Facili	ed Facility:				
Detail(s)					
Waste Class Waste Class	-	241 HALOGENATED S	OLVENTS		
<u>27</u>	8 of 9	WSW/198.2	64.9 / 1.97	PICTON CLEANERS 192 MAIN STREET PICTON ON	GEN
Generator No SIC Code: SIC Descript Approval Yea PO Box No: Country: Status: Co Admin: Choice of Co Phone No Ad Contaminate MHSW Facili	tion: ars: ontact: dmin: ed Facility:	ON1613900 256894 2010			
Detail(s)					
Waste Class: Waste Class Name:		241 HALOGENATED SOLVENTS			
<u>27</u>	9 of 9	WSW/198.2	64.9 / 1.97	PICTON CLEANERS 192 MAIN STREET PICTON ON	GEN
Generator No SIC Code: SIC Descript Approval Ye PO Box No: Country: Status: Co Admin: Choice of Co	tion: ars:	ON1613900 256894 2011			

Number of Direction/ Elev/Diff Site DΒ Map Key Records Distance (m) (m)

Phone No Admin: Contaminated Facility: MHSW Facility:

Detail(s)

Waste Class: 241

HALOGENATED SOLVENTS Waste Class Name:

28 1 of 2 NW/199.2 64.9 / 1.97

CA ON

Incident Id: Incident No: 1411138

Incident Reported Dt: 6/6/2014 FS-Pipeline Incident

Type: Status Code: Tank Status:

Pipeline Damage Reason Est

Task No: Spills Action Centre:

Fuel Type: Fuel Occurrence Tp:

Date of Occurrence:

Occurrence Start Dt: Depth:

Customer Acct Name:

Incident Address:

Operation Type: Pipeline Type: Regulator Type: Summary: Reported By: Affiliation:

Occurrence Desc: Damage Reason:

Notes:

OUTDOOR LIVING

87 SPRINGHURST AVE,,OTTAWA,ON,K1S 0E2,

Pipe Material: Fuel Category: Health Impact: Environment Impact:

Property Damage: Service Interrupt: Enforce Policy: Public Relation: Pipeline System:

PSIG:

Attribute Category: Regulator Location: Method Details:

OUTDOOR LIVING

87 SPRINGHURST AVE,,OTTAWA,ON,K1S 0E2,CA

28 2 of 2 NW/199.2

64.9 / 1.97

87 Springhurst Ave Ottawa ON

SPL

Order No: 24080700671

PINC

Ref No: 8372-9KTJPJ Year: Incident Dt: 2014/06/06

Dt MOE Arvl on Scn: 2014/06/06 MOE Reported Dt: Dt Document Closed: 2014/07/15 Site No: NA

MOE Response: Referral to others

Site County/District: Site Geo Ref Meth: Site District Office: Nearest Watercourse:

tssa<UNOFFICIAL> Site Name: Site Address: 87 Springhurst Ave

Site Region: Site Municipality: Ottawa

Site Lot: Site Conc:

Site Geo Ref Accu: Site Map Datum:

Municipality No: Nature of Damage: Discharger Report: Material Group: Impact to Health: Agency Involved:

Number of Elev/Diff Site DΒ Map Key Direction/ Records Distance (m) (m)

Northing: Easting:

Incident Cause: Leak/Break

Incident Preceding Spill:

Environment Impact: Not Anticipated

Health Env Consequence:

Nature of Impact: Air Pollution

Contaminant Qty: 1 other - see incident description

System Facility Address:

Client Name: Client Type: Source Type:

Contaminant Code: 35

Contaminant Name: METHANE GAS, COMPRESSED (NATURAL GAS)

Contaminant Limit 1: Contam Limit Freq 1: Contaminant UN No 1: Receiving Medium:

Incident Reason: Operator/Human Error

Incident Summary: TSSA: line strike 1/2" plastic 87 Springhurst

Activity Preceding Spill: Property 2nd Watershed:

Property Tertiary Watershed: Sector Type:

Pipeline/Components SAC Action Class: Air Spills - Gases and Vapours

Call Report Locatn Geodata:

29 1 of 1 WSW/199.8 65.2 / 2.25 180 Main Street **EHS** Ottawa ON K1S 1C2

Order No: 22041500024 Nearest Intersection:

Status: С

Report Type: Standard Report Report Date: 20-APR-22 15-APR-22 Date Received:

Previous Site Name: Lot/Building Size: Additional Info Ordered: Municipality: Client Prov/State: ON

Search Radius (km): .25 -75.6782947 X:

Y: 45.4090653

Order No: 24080700671

30 1 of 1 SW/222.5 63.4 / 0.49 202 MAIN STREET HINC OTTAWA ON K1S 1C6

FS INC 0803-00974 External File Num:

Fuel Occurrence Type: Fire 3/4/2008 Date of Occurrence: Fuel Type Involved: Natural Gas

Status Desc: Completed - Causal Analysis(End) Incident/Near-Miss Occurrence (FS) Job Type Desc:

Oper. Type Involved: Commercial (e.g. restaurant, business unit, etc)

Service Interruptions: Yes Yes Property Damage: Fuel Life Cycle Stage:

Root Cause: Equipment/Material/Component:Yes Procedures:Yes Root Cause: Maintenance:No Design:No Training:

No Management: Yes Human Factors: Yes

Reported Details: Facility type not specified.

Fuel Category: Unknown Occurrence Type: Incident

Industry Stakeholder (Licensee/Registration/Certificate Holder, Facility Owner, etc.) Affiliation:

County Name: Ottawa

Approx. Quant. Rel: Nearby body of water: Enter Drainage Syst.:

Number of Direction/ Elev/Diff Site DΒ Map Key Records Distance (m) (m)

Approx. Quant. Unit: **Environmental Impact:**

> 31 1 of 1 WNW/226.5 67.2 / 4.25 129 Main Street Properties Ltd. **RSC** 129 MAIN ST ON

OTTAWA ON

UTM Coordinates:

Latitude Longitude:

PRT

GEN

Order No: 24080700671

RSC No: 36502 X: -75.67861319672015 RA No: Y: 45.41028082459166

Status: **FILED** Latitude: 45.41028083 Longitude: -75.6786132

Filing Date: Date Ack: Date Returned:

November 7, 2007 Approval Date: Accuracy Estimate: Cert Date: Measurement Method: Cert Prop Use No: Mailing Address: **Curr Property Use:** Telephone: Intended Prop Use: Fax:

Restoration Type: Email: K1S 1B9 Soil Type: Postal Code: Criteria: Ministry District:

Stratified (Y/N): **MOE District:** Ottawa Audit (Y/N): SWP Area Name: Rideau Valley Entire Leg Prop. **Qual Person Name:** Mark S D'Arcy

(Y/N): CPU Issu Sect 1686: Consultant:

129 Main Street Properties Ltd. **Business Name:**

129 MAIN ST ON Address:

Legal Desc: Site Pin: 04203-0021 LT

Asmt Roll No:

PRE2011 Project Type:

RSC based on Phase One and Two ESAs Approval Type:

Applicable Standards:

Pdf Link: https://www.accessenvironment.ene.gov.on.ca/AEWeb/ae/ViewDocument.action?documentRefID=36502

32 1 of 12 WNW/227.4 67.2 / 4.25 MIKE GALAZKA SERVICE CENTRE LTD

129 MAIN ST

OTTAWA ON K1S1B9

Location ID: 10994 retail Type: Expiry Date: 1996-03-31 Capacity (L): 18000 0014823001 Licence #:

32 2 of 12 WNW/227.4 67.2 / 4.25 MIKE GALAZKA SERVICE CENTRE LTD RST

129 MAIN ST **OTTAWA ON K1S1B9**

1186800 Headcode Desc: Service Stations-Gasoline, Oil & Natural Gas

6132326659 Phone:

List Name: Description:

32 3 of 12 WNW/227.4 67.2 / 4.25 petro canada 129 Main Street

Ottawa ON K1S 1B9

Headcode:

Number of Direction/ Elev/Diff Site DΒ Map Key Records Distance (m) (m)

ON7180594 Generator No: SIC Code: 447110

Gasoline Stations with Convenience Stores SIC Description:

Approval Years: 07,08

Status: Co Admin: Choice of Contact: Phone No Admin: Contaminated Facility: MHSW Facility:

Detail(s)

PO Box No: Country:

251 Waste Class:

Waste Class Name: **OIL SKIMMINGS & SLUDGES**

Waste Class:

Waste Class Name: LIGHT FUELS

4 of 12 WNW/227.4 MIKE GALAZKA SERVICE CENTRE LTD **32** 67.2 / 4.25 **DTNK** 129 MAIN ST

OTTAWA ON K1S 1B9

Facility Location: Facility Type:

Fuel Type 2:

Fuel Type 3:

Piping Steel: Piping Galvanized:

Item:

Panam Related:

Panam Venue Nm:

External Identifier:

Tank Single Wall St:

Delisted Expired Fuel Safety

Facilities

9488765 Instance No: Expired Date: 3/16/2002 Max Hazard Rank:

EXPIRED Status: Instance ID:

Instance Type: FS Facility

Instance Creation Dt: Instance Install Dt: Item Description: Manufacturer: Model: Serial No: **ULC Standard:** Quantity: Unit of Measure: Overfill Prot Type: Creation Date: Next Periodic Str DT: TSSA Base Sched Cycle 2:

Piping Underground: Tank Underground: Source:

TSSAMax Hazard Rank 1: TSSA Risk Based Periodic Yn:

TSSA Volume of Directives: TSSA Periodic Exempt:

TSSA Statutory Interval:

TSSA Recd Insp Interva: TSSA Recd Tolerance:

TSSA Program Area: TSSA Program Area 2:

Description:

Original Source:

5 of 12

Up to May 2013 Record Date:

MIKE GALAZKA SERVICE CENTRE LTD

129 MAIN ST OTTAWA ON

WNW/227.4

67.2 / 4.25

DTNK

Order No: 24080700671

32

Records

Distance (m)

(m)

Delisted Expired Fuel Safety

Facilities

Instance No: 11328764 **EXPIRED** Status: Instance ID: 79035 FS Piping Instance Type:

Instance Creation Dt: Instance Install Dt: Item Description: Manufacturer: Model: Serial No: **ULC Standard:**

Quantity: Unit of Measure: Overfill Prot Type: Creation Date: Next Periodic Str DT: TSSA Base Sched Cycle 2: TSSAMax Hazard Rank 1: TSSA Risk Based Periodic Yn: TSSA Volume of Directives: TSSA Periodic Exempt: TSSA Statutory Interval:

TSSA Recd Tolerance: TSSA Program Area: TSSA Program Area 2: Description:

TSSA Recd Insp Interva:

Original Source:

FS Piping EXP

Record Date: Up to Mar 2012 Expired Date: Max Hazard Rank: Facility Location: Facility Type: Fuel Type 2: Fuel Type 3: Panam Related: Panam Venue Nm: External Identifier:

Item: Piping Steel: Piping Galvanized: Tank Single Wall St: Piping Underground: Tank Underground: Source:

6 of 12 67.2 / 4.25 **32** WNW/227.4

MIKE GALAZKA SERVICE CENTRE LTD 129 MAIN ST

DTNK

Order No: 24080700671

OTTAWA ON

Delisted Expired Fuel Safety

Facilities

Instance No: 11602479 **EXPIRED** Status: Instance ID: 93618 Instance Type: FS Piping

Instance Creation Dt: Instance Install Dt: Item Description: Manufacturer: Model: Serial No: ULC Standard: Quantity: Unit of Measure: Overfill Prot Type: Creation Date: Next Periodic Str DT: TSSA Base Sched Cycle 2: TSSAMax Hazard Rank 1:

TSSA Risk Based Periodic Yn: TSSA Volume of Directives: TSSA Periodic Exempt:

Expired Date: Max Hazard Rank: Facility Location: Facility Type: Fuel Type 2: Fuel Type 3: Panam Related: Panam Venue Nm: External Identifier:

Item: Piping Steel: Piping Galvanized: Tank Single Wall St: Piping Underground: Tank Underground:

Source:

Мар Кеу	Numbe Record		Elev/Diff (m)	Site		DB
TSSA Rec TSSA Rec TSSA Prog	ource:					
<u>32</u>	7 of 12	WNW/227.4	67.2 / 4.25	MIKE GALAZKA SE 129 MAIN ST OTTAWA ON	RVICE CENTRE LTD	EXP
Inventory Inventory Installation Capacity: Capacity UTank Type Manufactu Model: Descriptio	Status: n Year: Jnit: n: urer: n:	11328741 EXPIRED 1979 5000		Tank Material: Corrosion Protect: Overfill Protection: Inventory Context: Inventory Item:	Fiberglass (FRP) Fiberglass FS Liquid Fuel Tank FS LIQUID FUEL TANK	
Previous F	Fuel Type:	Gasoline				
32	8 of 12	WNW/227.4	67.2 / 4.25	MIKE GALAZKA SE 129 MAIN ST OTTAWA ON	RVICE CENTRE LTD	EXP
Inventory Inventory Installation Capacity: Capacity UTank Type Manufactu Model: Descriptio Previous F	Status: n Year: Jnit: n: urer: n:	11602474 EXPIRED 1979 5000 Gasoline		Tank Material: Corrosion Protect: Overfill Protection: Inventory Context: Inventory Item:	Fiberglass (FRP) Fiberglass FS Liquid Fuel Tank FS LIQUID FUEL TANK	
32	9 of 12	WNW/227.4	67.2 / 4.25	MIKE GALAZKA SE 129 MAIN ST OTTAWA ON	RVICE CENTRE LTD	EXP
Inventory Inventory Installation Capacity: Capacity U Tank Type Manufactu Model:	Status: n Year: Jnit: :: ırer:	11602471 EXPIRED 1979 5000		Tank Material: Corrosion Protect: Overfill Protection: Inventory Context: Inventory Item:	Fiberglass (FRP) Fiberglass FS Liquid Fuel Tank FS LIQUID FUEL TANK	
Descriptio Previous F		Gasoline				
32	10 of 12	WNW/227.4	67.2 / 4.25	MIKE GALAZKA SE 129 MAIN ST OTTAWA ON	RVICE CENTRE LTD	EXP
Inventory Inventory		11328719 EXPIRED		Tank Material: Corrosion Protect:	Fiberglass (FRP) Fiberglass	

Order No: 24080700671

Number of Direction/ Elev/Diff Site DΒ Map Key Records Distance (m) (m) Overfill Protection: Installation Year: 1979 5000 **Inventory Context:** FS Liquid Fuel Tank Capacity: FS LIQUID FUEL TANK Capacity Unit: Inventory Item: Tank Type: Manufacturer: Model: Description: Previous Fuel Type: Gasoline **32** 11 of 12 WNW/227.4 67.2 / 4.25 MIKE GALAZKA SERVICE CENTRE LTD **EXP** 129 MAIN ST OTTAWA ON 11602459 Fiberglass (FRP) Inventory No: Tank Material: **EXPIRED** Inventory Status: Corrosion Protect: Fiberglass Installation Year: 1979 Overfill Protection: FS Liquid Fuel Tank Capacity: 8000 **Inventory Context:** Capacity Unit: Inventory Item: FS LIQUID FUEL TANK Tank Type: Manufacturer: Model: Description: Previous Fuel Type: Gasoline 12 of 12 WNW/227.4 67.2 / 4.25 MIKE GALAZKA SERVICE CENTRE LTD **32 EXP** 129 MAIN ST OTTAWA ON Inventory No: 10904357 Tank Material: Fiberglass (FRP) **EXPIRED** Inventory Status: **Corrosion Protect: Fiberglass** Installation Year: 1979 Overfill Protection: Capacity: 8000 **Inventory Context:** FS Liquid Fuel Tank FS LIQUID FUEL TANK Capacity Unit: Inventory Item: Tank Type: Manufacturer: Model: Description: Gasoline Previous Fuel Type: **33** 1 of 2 WNW/227.7 67.9 / 4.97 Corporation of the City of Ottawa **GEN** Main Street at Springhurst Ave Ottawa ON K1S 1B9 ON7432160 Generator No: SIC Code: 237310 HIGHWAY, STREET AND BRIDGE CONSTRUCTION SIC Description: Approval Years: 2015 PO Box No: Canada Country: Status: Co Admin: Eric Leveque Choice of Contact: CO_OFFICIAL Phone No Admin: 613-226-7381 Ext.212 Contaminated Facility: No MHSW Facility: No

Order No: 24080700671

Detail(s)

Waste Class: 221

Waste Class Name: LIGHT FUELS

Number of Direction/ Elev/Diff Site DΒ Map Key Records Distance (m) (m)

WNW/227.7 67.9 / 4.97 Corporation of the City of Ottawa 33 2 of 2

Main Street at Springhurst Ave

GEN

Ottawa ON K1S 1B9

Generator No: ON7432160 SIC Code: 237310

HIGHWAY, STREET AND BRIDGE CONSTRUCTION SIC Description:

Approval Years:

PO Box No:

Country: Canada

Status:

Co Admin: Eric Leveque Choice of Contact: CO OFFICIAL 613-226-7381 Ext.212 Phone No Admin:

Contaminated Facility: No MHSW Facility: No

Detail(s)

Waste Class: 221

Waste Class Name: LIGHT FUELS

1 of 2 WNW/230.3 67.9 / 4.97 129 MAIN STREET 34 **WWIS** OTTAWA ON

Flowing (Y/N):

Selected Flag:

Form Version:

Concession:

Contractor:

Owner:

County:

Lot:

Zone:

Abandonment Rec:

Concession Name:

Easting NAD83:

Northing NAD83:

UTM Reliability:

06/25/2007 TRUE

OTTAWA-CARLETON

Order No: 24080700671

6964

3

7045388 Well ID:

Construction Date: Flow Rate: Use 1st: Data Entry Status: Use 2nd: Data Src: Date Received:

Final Well Status: Test Hole

Water Type: Casing Material:

Audit No: Z34853

A032147 Tag: Constructn Method: Elevation (m):

Elevatn Reliabilty: Depth to Bedrock: Well Depth:

Overburden/Bedrock: Pump Rate: Static Water Level:

Clear/Cloudy: Municipality:

Site Info:

OTTAWA CITY

https://d2khazk8e83rdv.cloudfront.net/moe_mapping/downloads/2Water/Wells_pdfs/704\7045388.pdf PDF URL (Map):

Additional Detail(s) (Map)

Well Completed Date: 05/22/2007 Year Completed: 2007 Depth (m): 4.55

Latitude: 45.4106677772045 Longitude: -75.6786306106161 -75.67863044895947 X: Y: 45.410667770314106 704\7045388.pdf Path:

Bore Hole Information

Map Key Number of Direction/ Elev/Diff Site DB
Records Distance (m) (m)

Elevation:

18

wwr

446897.00

5028796.00 UTM83

margin of error: 10 - 30 m

Order No: 24080700671

Elevrc:

East83:

North83:

Org CS:

UTMRC:

UTMRC Desc:

Location Method:

Zone:

Bore Hole ID: 11767806

DP2BR: Spatial Status: Code OB: Code OB Desc: Open Hole: Cluster Kind:

Date Completed: 05/22/2007

Remarks:

Location Method Desc: on Water Well Record

Elevrc Desc:

Location Source Date:

Improvement Location Source: Improvement Location Method: Source Revision Comment:

Supplier Comment:

Overburden and Bedrock

Materials Interval

Formation ID: 933105646

 Layer:
 3

 Color:
 2

 General Color:
 GREY

 Material 1:
 05

 Material 1 Desc:
 CLAY

Material 2: Material 2 Desc: Material 3: Material 3 Desc:

 Formation Top Depth:
 3.8499999046325684

 Formation End Depth:
 4.550000190734863

Formation End Depth UOM: m

Overburden and Bedrock

Materials Interval

Formation ID: 933105644

Layer: 1

Color:

General Color:

 Material 1:
 11

 Material 1 Desc:
 GRAVEL

 Material 2:
 28

 Material 2 Desc:
 SAND

Material 3:

Material 3 Desc:

Formation Top Depth: 0.0

Formation End Depth: 0.10000000149011612

Formation End Depth UOM: m

Overburden and Bedrock

Materials Interval

Formation ID: 933105645

 Layer:
 2

 Color:
 6

General Color: BROWN
Material 1: 28
Material 1 Desc: SAND

Material 2: Material 2 Desc: Material 3: Map Key Number of Direction/ Elev/Diff Site DB
Records Distance (m) (m)

Material 3 Desc:

 Formation Top Depth:
 0.10000000149011612

 Formation End Depth:
 3.8499999046325684

Formation End Depth UOM: m

Annular Space/Abandonment

Sealing Record

Plug ID: 933321754

Layer: 3

 Plug From:
 1.2000000476837158

 Plug To:
 4.550000190734863

Plug Depth UOM: m

Annular Space/Abandonment

Sealing Record

Plug ID: 933321752

Layer: 1
Plug From: 0.0

Plug To: 0.30000001192092896

Plug Depth UOM:

Annular Space/Abandonment

Sealing Record

Plug ID: 933321753

Layer:

 Plug From:
 0.30000001192092896

 Plug To:
 1.2000000476837158

Plug Depth UOM: m

Method of Construction & Well

<u>Use</u>

Method Construction ID: 967045388

Method Construction Code: B

Method Construction: Other Method

Other Method Construction:

Pipe Information

Pipe ID: 11775496

Casing No:

Comment: Alt Name:

Construction Record - Casing

Casing ID: 930901432

Layer:

Material: 5

Open Hole or Material:PLASTICDepth From:0.0Depth To:1.5

Casing Diameter: 5.199999809265137

Casing Diameter UOM: cm
Casing Depth UOM: m

Construction Record - Screen

Order No: 24080700671

Map Key Number of Direction/ Elev/Diff Site DB
Records Distance (m) (m)

Screen ID: 933425098

 Layer:
 1

 Slot:
 10

 Screen Top Depth:
 1.5

Screen End Depth: 4.550000190734863

Screen Material: 5
Screen Depth UOM: m
Screen Diameter UOM: cm
Screen Diameter: 6.0

Hole Diameter

Hole ID: 11854568

Diameter: 20.299999237060547

Depth From: 0.0

Depth To: 4.550000190734863

Hole Depth UOM: m
Hole Diameter UOM: cm

34 2 of 2 WNW/230.3 67.9 / 4.97 lot G con C WWIS

Well ID: 7050784 Flowing (Y/N):
Construction Date: Flow Rate:

Construction Date: Flow Rate:
Use 1st: Data Entry Status:
Use 2nd: Data Src:

Final Well Status: Abandoned-Other Date Received: 10/15/2007
Water Type: Selected Flag: TRUE
Casing Material: Abandonment Rec: Yes

Audit No: Z34867 Contractor: 6964
Tag: A032147 Form Version: 3
Constructn Method: Owner:

Elevation (m): County: OTTAWA-CARLETON

Elevatn Reliabilty:Lot:GDepth to Bedrock:Concession:CWell Depth:Concession Name:

Overburden/Bedrock:Easting NAD83:Pump Rate:Northing NAD83:Static Water Level:Zone:

Clear/Cloudy:

Municipality: NEPEAN TOWNSHIP

PDF URL (Map): https://d2khazk8e83rdv.cloudfront.net/moe_mapping/downloads/2Water/Wells_pdfs/705\7050784.pdf

UTM Reliability:

Order No: 24080700671

Additional Detail(s) (Map)

Site Info:

 Well Completed Date:
 09/24/2007

 Year Completed:
 2007

 Depth (m):
 4.57

 Latitude:
 45.4106677772045

 Longitude:
 -75.6786306106161

 X:
 -75.67863044895947

 Y:
 45.410667770314106

 Path:
 705\7050784.pdf

Bore Hole Information

Bore Hole ID: 23050784 Elevation:

DP2BR: Elevrc:

Spatial Status: Zone: 18

DΒ Map Key Number of Direction/ Elev/Diff Site Records Distance (m) (m)

Code OB: Code OB Desc: Open Hole: . Cluster Kind:

Date Completed: 09/24/2007

Remarks:

Location Method Desc: on Water Well Record

Elevrc Desc:

Location Source Date:

Improvement Location Source: Improvement Location Method: Source Revision Comment: Supplier Comment:

Overburden and Bedrock

Materials Interval

30150784 Formation ID:

Layer: Color:

General Color: Material 1: Material 1 Desc: Material 2: Material 2 Desc: Material 3: Material 3 Desc:

Formation Top Depth: 0.0

Formation End Depth: 4.570000171661377

Formation End Depth UOM:

Annular Space/Abandonment

Sealing Record

Plug ID: 44006371 Layer: 0.0 Plug From:

Plug To: 4.570000171661377

Plug Depth UOM:

Pipe Information

Pipe ID: 29050784

Casing No: 0

Comment: Alt Name:

Hole Diameter

Hole ID: 46004896

20.299999237060547 Diameter:

Depth From: 0.0

Depth To: 4.570000171661377

Hole Depth UOM: m Hole Diameter UOM: cm

1 of 1

1870-6GUT7T

Municipality No: Nature of Damage:

64.7 / 1.79

Year: Incident Dt: 10/4/2005 Discharger Report:

NNW/231.2

446897.00 East83: North83: 5028796.00 UTM83 Org CS: UTMRC:

UTMRC Desc: margin of error: 10 - 30 m

198 Rosemere Avenue<UNOFFICIAL>

0

Ottawa ON K1S 1A8

Location Method:

SPL

35

Ref No:

Number of Direction/ Elev/Diff Site DΒ Map Key Records Distance (m) (m)

Material Group:

Impact to Health:

Agency Involved:

Oil

Dt MOE Arvl on Scn:

MOE Reported Dt: 10/4/2005

Dt Document Closed:

Site No:

MOE Response: Site County/District: Site Geo Ref Meth:

Ottawa Site District Office:

Nearest Watercourse:

Site Name: 198 Rosemere Avenue<UNOFFICIAL>

Site Address: Site Region: Site Municipality:

Ottawa

Site Lot: Site Conc:

Site Geo Ref Accu: Site Map Datum: Northing: Easting:

Incident Cause: Pipe Or Hose Leak Incident Preceding Spill:

Environment Impact:

Not Anticipated

Health Env Consequence:

Nature of Impact: Contaminant Qty:

31.8 L

System Facility Address:

Client Name: Client Type: Source Type: Contaminant Code:

Contaminant Name: **DIESEL FUEL**

Contaminant Limit 1: Contam Limit Freq 1: Contaminant UN No 1:

Receiving Medium: Land

Incident Reason: Unknown - Reason not determined Incident Summary: Sewer-Matic: 7 gallons diesel to roadway

Activity Preceding Spill: Property 2nd Watershed: **Property Tertiary Watershed:**

Other Motor Vehicle Sector Type: SAC Action Class: Spills to Land

Call Report Locatn Geodata:

1 of 1 ENE/231.9 56.2 / -6.69 **36 WWIS** ON

7243668 Well ID:

Construction Date: Use 1st:

Use 2nd: Final Well Status: Water Type: Casing Material:

Audit No: C28582

A149799 Tag: Constructn Method:

Elevation (m): Elevatn Reliabilty: Depth to Bedrock: Well Depth:

Overburden/Bedrock: Pump Rate:

Static Water Level:

Flowing (Y/N): Flow Rate:

Data Entry Status: Yes Data Src:

06/26/2015 Date Received: Selected Flag: TRUE

Abandonment Rec:

6964 Contractor: Form Version:

Owner:

County: **OTTAWA-CARLETON** Lot:

Concession: Concession Name: Easting NAD83: Northing NAD83:

Zone:

Number of Direction/ Elev/Diff Site DΒ Map Key Records Distance (m) (m)

UTM Reliability: Clear/Cloudy:

Municipality: **OTTAWA CITY**

Site Info:

Additional Detail(s) (Map)

Bore Hole ID: 1005444605 A149799 Tag No: Depth M: Contractor: 6964

Year Completed: 2015 Latitude: 45.4111023083539 Well Completed Dt: 05/15/2015 Longitude: -75.6736517624848 45.41110230089384 C28582 Audit No: Y: -75.67365160009504 Path: X:

Bore Hole Information

Bore Hole ID: 1005444605 Elevation:

DP2BR: Elevrc: Spatial Status: Zone: 18 Code OB: East83: 447287.00 Code OB Desc: North83: 5028841.00 MTM09 Open Hole: Org CS: Cluster Kind: UTMRC:

margin of error: 100 m - 300 m Date Completed: 05/15/2015 **UTMRC Desc:**

Remarks: Location Method:

Location Method Desc: on Water Well Record

Elevrc Desc:

Location Source Date: Improvement Location Source: Improvement Location Method:

Source Revision Comment: Supplier Comment:

Additional Info Ordered:

89

37 1 of 1 NE/236.2 59.2 / -3.78 140 Springhurst Ave **EHS** Ottawa ON K1S0E5

20130715040 Order No: Nearest Intersection: Status: Municipality:

Report Type: Custom Report Client Prov/State: ON 24-JUL-13 Report Date: Search Radius (km): .25

Date Received: 15-JUL-13 X: -75.674365 Y: Previous Site Name: 45.411599

Lot/Building Size:

1 of 1 SE/246.2 60.9 / -2.06 PIPELINE HIT 4" 38 **PINC**

27 PHILOSOPHER PVT,,OTTAWA,ON,K1S 5P7, CA

ON Pipe Material: Incident Id:

2132954

City Directory

Incident No: Fuel Category: Incident Reported Dt: 8/9/2017 Health Impact:

FS-Pipeline Incident Type: **Environment Impact:** Status Code: Property Damage: Non Mandated Tank Status:

Service Interrupt: Task No: Enforce Policy: Spills Action Centre: Public Relation: Fuel Type: Pipeline System:

Fuel Occurrence Tp: PSIG: Date of Occurrence: Attribute Category: Occurrence Start Dt: Regulator Location: Depth: Method Details:

Order No: 24080700671 erisinfo.com | Environmental Risk Information Services

DΒ Number of Direction/ Elev/Diff Site Map Key Records Distance (m)

Customer Acct Name: PIPELINE HIT 4"

Incident Address: Operation Type: Pipeline Type: Regulator Type: Summary: Reported By:

27 PHILOSOPHER PVT,,OTTAWA,ON,K1S 5P7,CA

67.9 / 4.91

Affiliation: Occurrence Desc: Damage Reason:

Notes:

WNW/249.7 67.9 / 4.91 39 1 of 2

MICHAEL G. GALLAZKA 123 MAIN STREET (SWM) OTTAWA ON K1S 1B9

CA

SPL

Order No: 24080700671

3-0129-98-Certificate #: Application Year: 98 Issue Date: 3/10/1998 Municipal sewage Approval Type: Status: Approved

Application Type: Client Name: Client Address: Client City: Client Postal Code: Project Description:

Contaminants: **Emission Control:**

39

WNW/249.7

City of Ottawa 123 Main St, SB lane Ottawa ON

Ref No: 8067-AHSSSY Year: Incident Dt: 1/20/2017

Dt MOE Arvl on Scn:

2 of 2

MOE Reported Dt: 1/20/2017

Dt Document Closed: Site No: NA

MOE Response: No Site County/District: Site Geo Ref Meth:

Site District Office: Nearest Watercourse:

Site Name: site<UNOFFICIAL> 123 Main St, SB lane Site Address: Site Region:

Site Municipality: Ottawa

Site Lot: Site Conc:

Site Geo Ref Accu: Site Map Datum:

Northing: 5028822 446881 Easting:

Incident Cause: Incident Preceding Spill:

Environment Impact: Health Env Consequence: Nature of Impact:

Contaminant Qty: 6 L Municipality No: Nature of Damage:

Discharger Report: Material Group: Impact to Health: Agency Involved:

Leak/Break

Map Key Number of Direction/ Elev/Diff Site DB Records Distance (m) (m)

System Facility Address:

Client Name: City of Ottawa

Client Type: Source Type:

Contaminant Code: 27

Contaminant Name: COOLANT N.O.S.

Contaminant Limit 1: Contam Limit Freq 1: Contaminant UN No 1:

Receiving Medium: Land; Surface Water Incident Reason: Equipment Failure

Incident Summary: OC Transpo: 6 L coolant to road, cb, cntd & clng Activity Preceding Spill:

Property 2nd Watershed:
Property Tertiary Watershed:

Sector Type: Miscellaneous Communal

SAC Action Class: Land Spills

Call Report Locatn Geodata:

Unplottable Summary

Total: 9 Unplottable sites

DB	Company Name/Site Name	Address	City	Postal
CA	FALCONCREST HOMES INC.	EVELYN AVE.	OTTAWA ON	
ECA	City of Ottawa	Main Street Greenfield Avenue, Echo Drive, Harvey Street, Concord Avenue, Montcalm Avenue, Colonel By Drive	Ottawa ON	K2G 6J8
ECA	City of Ottawa	Main St	Ottawa ON	K2G 6J8
LIMO		Lot G BROKEN FRONT C NEPEAN Ottawa	ON	
LIMO	Algonquin College Dump	Lot G BROKEN FRONT D NEPEAN Ottawa	ON	
LIMO		Lot G BROKEN FRONT C NEPEAN Ottawa	ON	
LIMO		Lot G BROKEN FRONT D NEPEAN Ottawa	ON	
NDFT		MAIN STREET	ON	
SPL	Enbridge Gas Distribution Inc.	Main St	Ottawa ON	

Order No: 24080700671

Unplottable Report

FALCONCREST HOMES INC. Database: Site: EVELYN AVE. OTTAWA ON CA

Certificate #: 7-0005-85-006

Application Year: 1/22/85 Issue Date: Municipal water Approval Type: Status: Approved

Application Type: Client Name: Client Address: Client City: Client Postal Code: **Project Description:** Contaminants: **Emission Control:**

Site: City of Ottawa Database: **ECA**

Main Street Greenfield Avenue, Echo Drive, Harvey Street, Concord Avenue, Montcalm Avenue, Colonel By Drive

Ottawa ON K2G 6J8

Approval No: 1272-C4UJRC **MOE District:** Ottawa

Approval Date: 2021-07-15 City: Approved Longitude: Status: Record Type: **ECA** Latitude:

IDS Link Source: Geometry X: -8434101.1824 SWP Area Name: Rideau Valley Geometry Y: 5676579.689400002

ECA-MUNICIPAL AND PRIVATE SEWAGE WORKS Approval Type: Project Type: MUNICIPAL AND PRIVATE SEWAGE WORKS

Business Name: City of Ottawa

Address: Main Street Greenfield Avenue, Echo Drive, Harvey Street, Concord Avenue, Montcalm Avenue, Colonel By Drive

Full Address:

Full PDF Link: https://www.accessenvironment.ene.gov.on.ca/instruments/6216-C4EN9J-14.pdf

PDF Site Location:

City of Ottawa Site: Database: Main St Ottawa ON K2G 6J8 **ECA**

Approval No: 7237-9TLVP8 **MOE District:** Approval Date: 2015-04-02 City: Status: Approved Lonaitude: **ECA** Record Type: Latitude: Link Source: IDS Geometry X: SWP Area Name: Geometry Y:

ECA-MUNICIPAL AND PRIVATE SEWAGE WORKS Approval Type: MUNICIPAL AND PRIVATE SEWAGE WORKS Project Type:

City of Ottawa **Business Name:** Address: Main St

Full Address:

Full PDF Link: https://www.accessenvironment.ene.gov.on.ca/instruments/3884-9SJT8A-14.pdf

PDF Site Location:

93

Site: Database: **LIMO** Lot G BROKEN FRONT C NEPEAN Ottawa ON

ECA/Instrument No: X1102 Natural Attenuation:

> Order No: 24080700671 erisinfo.com | Environmental Risk Information Services

Operation Status: Historic

C of A Issue Date:
C of A Issued to:
Lndfl Gas Mgmt (P):
Lndfl Gas Mgmt (E):
Lndfl Gas Mgmt (E):
Lndfl Gas Mgmt Sys:
Landfill Gas Mntr:
Leachate Coll Sys:

ERC Est Vol (m3): ERC Volume Unit: ERC Dt Last Det: Landfill Type:

Source File Type: Historic and Closed Landfills **Fill Rate:**

Fill Rate Unit: Tot Fill Area (ha): Tot Site Area (ha):

Footprint:
Tot Apprv Cap (m3):
Contam Atten Zone:
Grndwtr Mntr:

Surf Wtr Mntr:
Air Emis Monitor:
Approved Waste Type:
Client Site Name:
ERC Methodology:
Site Name:

Site Location Details: Lot G BROKEN FRONT C NEPEAN

Ottawa

Service Area: Page URL:

Site: Algonquin College Dump

Lot G BROKEN FRONT D NEPEAN Ottawa ON

ECA/Instrument No: X1017 **Operation Status:** Historic

C of A Issue Date: C of A Issued to: Lndfl Gas Mgmt (P): Lndfl Gas Mgmt (E): Lndfl Gas Mgmt Sys: Landfill Gas Mntr: Leachate Coll Sys:

ERC Est Vol (m3): ERC Volume Unit: ERC Dt Last Det: Landfill Type:

Source File Type: Historic and Closed Landfills Fill Rate:

Fill Rate Unit: Tot Fill Area (ha):

Tot Site Area (ha): Footprint: Tot Apprv Cap (m3): Contam Atten Zone:

Grndwtr Mntr: Surf Wtr Mntr: Air Emis Monitor:

Approved Waste Type:

Client Site Name:

ERC Methodology: Site Name:

Site Location Details:

Liners:

Cover Material: Leachate Off-Site: Leachate On Site: Req Coll Lndfll Gas: Lndfll Gas Coll: Total Waste Rec: TWR Methodology:

TWR Unit:

Tot Aprv Cap Unit: Financial Assurance: Last Report Year: Region:

District Office: Site County:

Lot:

Concession:
Latitude:
Longitude:
Easting:
Northing:
UTM Zone:
Data Source:

Database: LIMO

Order No: 24080700671

Natural Attenuation:

Liners:
Cover Material:
Leachate Off-Site:
Leachate On Site:
Req Coll Lndfll Gas:
Lndfll Gas Coll:
Total Waste Rec:
TWR Methodology:

TWR Unit:

Tot Aprv Cap Unit: Financial Assurance: Last Report Year: Region: District Office: Site County:

Lot:
Concession:
Latitude:
Longitude:
Easting:
Northing:
UTM Zone:

Data Source:

Lot G BROKEN FRONT D NEPEAN

Algonquin College Dump

Service Area: Page URL:

Site:

Lot G BROKEN FRONT C NEPEAN Ottawa ON

Database:
LIMO

ECA/Instrument No: X1097 Natural Attenuation:

Operation Status: Historic Liners:

C of A Issue Date: Cover Material: C of A Issued to: Leachate Off-Site: Lndfl Gas Mgmt (P): Leachate On Site: Lndfl Gas Mgmt (F): Req Coll Lndfll Gas: Lndfl Gas Mgmt (E): Lndfll Gas Coll: Lndfl Gas Mgmt Sys: Total Waste Rec: Landfill Gas Mntr: TWR Methodology: Leachate Coll Sys: TWR Unit: Tot Aprv Cap Unit: ERC Est Vol (m3): **ERC Volume Unit:**

ERC Volume Unit: Financial Assurance:
ERC Dt Last Det: Last Report Year:
Landfill Type: Region:

Source File Type: Historic and Closed Landfills District Office: Site County:

Fill Rate Unit:

Fill Rate Unit:

Lot:

Concession:

Tot Site Area (ha):

Footprint:

Longitude:

Tot Apprv Cap (m3):

Contam Atten Zone:

Grndwtr Mntr:

Latitude:

Longitude:

Easting:

Northing:

UTM Zone:

Contam Atten Zone:
Grndwtr Mntr:
Surf Wtr Mntr:
Air Emis Monitor:
Approved Waste Type:
Client Site Name:
ERC Methodology:

Site Location Details: Lot G BROKEN FRONT C NEPEAN

Ottawa

Service Area: Page URL:

Site Name:

Site:

Lot G BROKEN FRONT D NEPEAN Ottawa ON LIMO

Data Source:

Order No: 24080700671

ECA/Instrument No: X1108 Natural Attenuation:

Operation Status: Historic Liners:

C of A Issue Date: Cover Material: C of A Issued to: Leachate Off-Site: Leachate On Site: Lndfl Gas Mamt (P): Lndfl Gas Mgmt (F): Req Coll Lndfll Gas: Lndfl Gas Mgmt (E): Lndfll Gas Coll: Lndfl Gas Mgmt Sys: Total Waste Rec: Landfill Gas Mntr: TWR Methodology: Leachate Coll Sys: TWR Unit:

ERC Est Vol (m3):Tot Aprv Cap Unit:ERC Volume Unit:Financial Assurance:ERC Dt Last Det:Last Report Year:

Landfill Type:Region:Source File Type:Historic and Closed LandfillsDistrict Office:Fill Rate:Site County:

Fill Rate Unit:

Tot Fill Area (ha):

Concession:

Latitude:
Footprint:

Lot:

Concession:

Latitude:

Longitude:

Tot Apprv Cap (m3): Easting: Contam Atten Zone: Northing:

Grndwtr Mntr: Surf Wtr Mntr: Air Emis Monitor: Approved Waste Type: Client Site Name: ERC Methodology:

UTM Zone: Data Source:

Site Name:

Site Location Details: Lot G BROKEN FRONT D NEPEAN

Ottawa

Service Area: Page URL:

Site: MAIN STREET ON

Property Id: K6208 Base Name: **CFB OTTAWA**

Status: Tank no longer in service and removed

Status As Of: May 25, 2001

Tank Class: Bulk Storage (i.e. >45 000 litres)

Install Year: 1960

Tank Type: Aboveground Field-erected

Last Year Used: 1999 Tank Contents: Diesel 30 Capacity (L):

Site: Enbridge Gas Distribution Inc. Database: Main St Ottawa ON

> Municipality No: Nature of Damage:

Impact to Health:

Agency Involved:

Discharger Report: Material Group:

Ref No: 2717-A3VHU6 Year: Incident Dt: 10/30/2015

Dt MOE Arvl on Scn: 11/2/2015 MOE Reported Dt: **Dt Document Closed:**

NA Site No: MOE Response: No

Site County/District: Site Geo Ref Meth: Site District Office: Nearest Watercourse:

Site Name: 83 Main Street<UNOFFICIAL>

Ottawa

Site Address: Main St Site Region:

Site Municipality: Site Lot: Site Conc:

Site Geo Ref Accu: Site Map Datum: Northing: Easting: Incident Cause:

Incident Preceding Spill: **Environment Impact:**

Health Env Consequence: Nature of Impact:

Contaminant Qty: 1 other - see incident description System Facility Address:

Client Name: Enbridge Gas Distribution Inc.

Client Type: Source Type:

Contaminant Code:

NATURAL GAS (METHANE) Contaminant Name:

Contaminant Limit 1: Contam Limit Freq 1: Contaminant UN No 1:

Order No: 24080700671

Database:

NDFT

Receiving Medium: Operator/Human Error

Incident Reason: Incident Summary: TSSA FSB: 1 in IP pl service dmgd, made safe

Activity Preceding Spill: Property 2nd Watershed: Property Tertiary Watershed:

Sector Type: Miscellaneous Industrial

TSSA - Fuel Safety Branch - Hydrocarbon Fuel Release/Spill SAC Action Class:

Call Report Locatn Geodata:

Order No: 24080700671

Appendix: Database Descriptions

Environmental Risk Information Services (ERIS) can search the following databases. The extent of historical information varies with each database and current information is determined by what is publicly available to ERIS at the time of update. **Note:** Databases denoted with " * " indicates that the database will no longer be updated. See the individual database description for more information.

Abandoned Aggregate Inventory:

Provincial

AGR

The MAAP Program maintains a database of abandoned pits and quarries. Please note that the database is only referenced by lot and concession and city/town location. The database provides information regarding the location, type, size, land use, status and general comments.*

Government Publication Date: Sept 2002*

Aggregate Inventory:

Provincial AGR

This database of licensed and permitted pits and quarries is maintained by the Ontario Ministry of Natural Resources and Forestry (MNRF), as regulated under the Aggregate Resources Act, R.S.O. 1990. Aggregate site data has been divided into active and inactive sites. Active sites may be further subdivided into partial surrenders. In partial surrenders, defined areas of a site are inactive while the rest of the site remains active.

Government Publication Date: Up to Nov 2023

Abandoned Mine Information System:

Provincial

AMIS

The Abandoned Mines Information System contains data on known abandoned and inactive mines located on both Crown and privately held lands. The information was provided by the Ministry of Northern Development and Mines (MNDM), with the following disclaimer: "the database provided has been compiled from various sources, and the Ministry of Northern Development and Mines makes no representation and takes no responsibility that such information is accurate, current or complete". Reported information includes official mine name, status, background information, mine start/end date, primary commodity, mine features, hazards and remediation.

Government Publication Date: 1800-Apr 2024

Anderson's Waste Disposal Sites:

Private

ANDR

The information provided in this database was collected by examining various historical documents which aimed to characterize the likely position of former waste disposal sites from 1860 to present. The research initiative behind the creation of this database was to identify those sites that are missing from the Ontario MOE Waste Disposal Site Inventory, as well as to provide revisions and corrections to the positions and descriptions of sites currently listed in the MOE inventory. In addition to historic waste disposal facilities, the database also identifies certain auto wreckers and scrap yards that have been extrapolated from documentary sources. Please note that the data is not warranted to be complete, exhaustive or authoritative. The information was collected for research purposes only.

Government Publication Date: 1860s-Present

Aboveground Storage Tanks:

Provincial

AST

Historical listing of aboveground storage tanks made available by the Department of Natural Resources and Forestry. Includes tanks used to hold water or petroleum. This dataset has been retired as of September 25, 2014 and will no longer be updated.

Government Publication Date: May 31, 2014

Automobile Wrecking & Supplies:

Private

AUWR

Order No: 24080700671

This database provides an inventory of known locations that are involved in the scrap metal, automobile wrecking/recycling, and automobile parts & supplies industry. Information is provided on the company name, location and business type.

Government Publication Date: 1999-Apr 30, 2024

Borehole: Provincial BORE

A borehole is the generalized term for any narrow shaft drilled in the ground, either vertically or horizontally. The information here includes geotechnical investigations or environmental site assessments, mineral exploration, or as a pilot hole for installing piers or underground utilities. Information is from many sources such as the Ministry of Transportation (MTO) boreholes from engineering reports and projects from the 1950 to 1990's in Southern Ontario. Boreholes from the Ontario Geological Survey (OGS) including The Urban Geology Analysis Information System (UGAIS) and the York Peel Durham Toronto (YPDT) database of the Conservation Authority Moraine Coalition. This database will include fields such as location, stratigraphy, depth, elevation, year drilled, etc. For all water well data or oil and gas well data for Ontario please refer to WWIS and OOGW.

Government Publication Date: 1875-Jul 2018

Certificates of Approval:

Provincial CA

This database contains the following types of approvals: Air & Noise, Industrial Sewage, Municipal & Private Sewage, Waste Management Systems and Renewable Energy Approvals. The MOE in Ontario states that any facility that releases emissions to the atmosphere, discharges contaminants to ground or surface water, provides potable water supplies, or stores, transports or disposes of waste, must have a Certificate of Approval before it can operate lawfully. Fields include approval number, business name, address, approval date, approval type and status. This database will no longer be updated, as CofA's have been replaced by either Environmental Activity and Sector Registry (EASR) or Environmental Compliance Approval (ECA). Please refer to those individual databases for any information after Oct.31, 2011.

Government Publication Date: 1985-Oct 30, 2011*

Dry Cleaning Facilities: Federal CDRY

List of dry cleaning facilities made available by Environment and Climate Change Canada. Environment and Climate Change Canada's Tetrachloroethylene (Use in Dry Cleaning and Reporting Requirements) Regulations (SOR/2003-79) are intended to reduce releases of tetrachloroethylene to the environment from dry cleaning facilities.

Government Publication Date: Jan 2004-Dec 2022

Commercial Fuel Oil Tanks:

Provincial CFOT

Locations of commercial underground fuel oil tanks. This is not a comprehensive or complete inventory of commercial fuel tanks in the province; this listing is a copy of records of registered commercial underground fuel oil tanks obtained under Access to Public Information.

Note that the following types of tanks do not require registration: waste oil tanks in apartments, office buildings, residences, etc.; aboveground gas or diesel tanks. Records are not verified for accuracy or completeness.

Government Publication Date: Oct 2023

Chemical Manufacturers and Distributors:

Private CHEM

This database includes information from both a one time study conducted in 1992 and private source and is a listing of facilities that manufacture or distribute chemicals. The production of these chemical substances may involve one or more chemical reactions and/or chemical separation processes (i.e. fractionation, solvent extraction, crystallization, etc.).

Government Publication Date: 1999-Jan 31, 2020

<u>Chemical Register:</u> Private CHM

This database includes a listing of locations of facilities within the Province or Territory that either manufacture and/or distributes chemicals.

Government Publication Date: 1999-Apr 30, 2024

Compressed Natural Gas Stations:

Private CNC

Canada has a network of public access compressed natural gas (CNG) refuelling stations. These stations dispense natural gas in compressed form at 3,000 pounds per square inch (psi), the pressure which is allowed within the current Canadian codes and standards. The majority of natural gas refuelling is located at existing retail gasoline that have a separate refuelling island for natural gas. This list of stations is made available by the Canadian Natural Gas Vehicle Alliance.

Government Publication Date: Dec 2012 -May 2024

Inventory of Coal Gasification Plants and Coal Tar Sites:

Provincial COAL

Order No: 24080700671

This inventory includes both the "Inventory of Coal Gasification Plant Waste Sites in Ontario-April 1987" and the Inventory of Industrial Sites Producing or Using Coal Tar and Related Tars in Ontario-November 1988) collected by the MOE. It identifies industrial sites that produced and continue to produce or use coal tar and other related tars. Detailed information is available and includes: facility type, size, land use, information on adjoining properties, soil condition, site operators/occupants, site description, potential environmental impacts and historic maps available. This was a one-time inventory.*

Government Publication Date: Apr 1987 and Nov 1988*

Compliance and Convictions:

Provincial

CONV

This database summarizes the fines and convictions handed down by the Ontario courts beginning in 1989. Companies and individuals named here have been found guilty of environmental offenses in Ontario courts of law.

Government Publication Date: 1989-May 2024

Certificates of Property Use: Provincial CPU

This is a subset taken from Ontario's Environmental Registry (EBR) database. It will include CPU's on the registry such as (EPA s. 168.6) - Certificate of Property Use.

Government Publication Date: 1994 - Jun 30, 2024

<u>Drill Hole Database:</u> Provincial DRL

The Ontario Drill Hole Database contains information on more than 113,000 percussion, overburden, sonic and diamond drill holes from assessment files on record with the department of Mines and Minerals. Please note that limited data is available for southern Ontario, as it was the last area to be completed. The database was created when surveys submitted to the Ministry were converted in the Assessment File Research Image Database (AFRI) project. However, the degree of accuracy (coordinates) as to the exact location of drill holes is dependent upon the source document submitted to the MNDM. Levels of accuracy used to locate holes are: centering on the mining claim; a sketch of the mining claim; a 1:50,000 map; a detailed company map; or from submitted a "Report of Work".

Government Publication Date: 1886 - Aug 2023

Delisted Fuel Tanks:

Provincial DTNK

List of fuel storage tank sites that were once found in - and have since been removed from - the list of fuel storage tanks made available by the regulatory agency under Access to Public Information.

Government Publication Date: Oct 2023

Environmental Activity and Sector Registry:

Provincial EASR

On October 31, 2011, a smarter, faster environmental approvals system came into effect in Ontario. The EASR allows businesses to register certain activities with the ministry, rather than apply for an approval. The registry is available for common systems and processes, to which preset rules of operation can be applied. The EASR is currently available for: heating systems, standby power systems and automotive refinishing. Businesses whose activities aren't subject to the EASR may apply for an ECA (Environmental Compliance Approval), Please see our ECA database.

Government Publication Date: Oct 2011-Jun 30, 2024

Environmental Registry:

Provincial EBR

The Environmental Registry lists proposals, decisions and exceptions regarding policies, Acts, instruments, or regulations that could significantly affect the environment. Through the Registry, thirteen provincial ministries notify the public of upcoming proposals and invite their comments. For example, if a local business is requesting a permit, license, or certificate of approval to release substances into the air or water; these are notified on the registry. Data includes: Approval for discharge into the natural environment other than water (i.e. Air) - EPA s. 9, Approval for sewage works - OWRA s. 53(1), and EPA s. 27 - Approval for a waste disposal site. For information regarding Permit to Take Water (PTTW), Certificate of Property Use (CPU) and (ORD) Orders please refer to those individual databases.

Government Publication Date: 1994 - Jun 30, 2024

Environmental Compliance Approval:

Provincial FCA

On October 31, 2011, a smarter, faster environmental approvals system came into effect in Ontario. In the past, a business had to apply for multiple approvals (known as certificates of approval) for individual processes and pieces of equipment. Today, a business either registers itself, or applies for a single approval, depending on the types of activities it conducts. Businesses whose activities aren't subject to the EASR may apply for an ECA. A single ECA addresses all of a business's emissions, discharges and wastes. Separate approvals for air, noise and waste are no longer required. This database will also include Renewable Energy Approvals. For certificates of approval prior to Nov 1st, 2011, please refer to the CA database. For all Waste Disposal Sites please refer to the WDS database.

Government Publication Date: Oct 2011-Jun 30, 2024

Environmental Effects Monitoring:

Federal

EEM

The Environmental Effects Monitoring program assesses the effects of effluent from industrial or other sources on fish, fish habitat and human usage of fisheries resources. Since 1992, pulp and paper mills have been required to conduct EEM studies under the Pulp and Paper Effluent Regulations. This database provides information on the mill name, geographical location and sub-lethal toxicity data.

Government Publication Date: 1992-2007*

ERIS Historical Searches:

Private EHS

ERIS has compiled a database of all environmental risk reports completed since March 1999. Available fields for this database include: site location, date of report, type of report, and search radius. As per all other databases, the ERIS database can be referenced on both the map and "Statistical Profile" page.

Government Publication Date: 1999-Mar 31, 2024

Environmental Issues Inventory System:

Federal

EIIS

Order No: 24080700671

The Environmental Issues Inventory System was developed through the implementation of the Environmental Issues and Remediation Plan. This plan was established to determine the location and severity of contaminated sites on inhabited First Nation reserves, and where necessary, to remediate those that posed a risk to health and safety; and to prevent future environmental problems. The EIIS provides information on the reserve under investigation, inventory number, name of site, environmental issue, site action (Remediation, Site Assessment), and date investigation completed.

Government Publication Date: 1992-2001*

Emergency Management Historical Event:

Provincial

List of locations of historical occurrences of emergency events, including those assigned to the Ministry of Natural Resources by Order-In-Council (OIC) under the Emergency Management and Civil Protection Act, as well as events where MNR provided requested emergency response assistance. Many of these events will have involved community evacuations, significant structural loss, and/or involvement of MNR emergency response staff. These events fall into one of ten (10) type categories: Dam Failure; Drought / Low Water; Erosion; Flood; Forest Fire; Soil and Bedrock Instability; Petroleum Resource Center Event, EMO Requested Assistance, Continuity of Operations Event, Other Requested Assistance. EMHE record details are reproduced by ERIS under License with the Ontario Ministry of Natural Resources © Queen's Printer for Ontario, 2017.

Government Publication Date: Apr 30, 2022

Environmental Penalty Annual Report:

Provincial

EPAR

This database contains data from Ontario's annual environmental penalty report published by the Ministry of the Environment and Climate Change. These reports provide information on environmental penalties for land or water violations issued to companies in one of the nine industrial sectors covered by the Municipal Industrial Strategy for Abatement (MISA) regulations.

Government Publication Date: Jan 1, 2011 - Dec 31, 2023

List of Expired Fuels Safety Facilities:

Provincial

EXP

List of facilities and tanks for which there was once a fuel registration. This is not a comprehensive or complete inventory of expired tanks/tank facilities in the province; this listing is a copy of previously registered tanks and facilities obtained under Access to Public Information. Includes private fuel outlets, bulk plants, fuel oil tanks, gasoline stations, marinas, propane filling stations, liquid fuel tanks, piping systems, etc; includes tanks which have been removed from the ground.

Notes: registration was not required for private fuel underground/aboveground storage tanks prior to January 1990, nor for furnace oil tanks prior to May 1, 2002; registration is not required for waste oil tanks in apartments, office buildings, residences, etc., or aboveground gas or diesel tanks. Records are not verified for accuracy or completeness.

Government Publication Date: Oct 2023

Federal Convictions: Federal **FCON**

Environment Canada maintains a database referred to as the "Environmental Registry" that details prosecutions under the Canadian Environmental Protection Act (CEPA) and the Fisheries Act (FA). Information is provided on the company name, location, charge date, offence and penalty.

Government Publication Date: 1988-Jun 2007*

Contaminated Sites on Federal Land:

Federal

The Federal Contaminated Sites Inventory includes information on known federal contaminated sites under the custodianship of departments, agencies and consolidated Crown corporations as well as those that are being or have been investigated to determine whether they have contamination arising from past use that could pose a risk to human health or the environment. The inventory also includes non-federal contaminated sites for which the Government of Canada has accepted some or all financial responsibility. It does not include sites where contamination has been caused by, and which are under the control of, enterprise Crown corporations, private individuals, firms or other levels of government. Includes fire training sites and sites at which Per- and Polyfluoroalkyl Substances (PFAS) are a concern.

Government Publication Date: Jun 2000-Jun 2024

Fisheries & Oceans Fuel Tanks:

Federal

FOFT

Fisheries & Oceans Canada maintains an inventory of aboveground & underground fuel storage tanks located on Fisheries & Oceans property or controlled by DFO. Our inventory provides information on the site name, location, tank owner, tank operator, facility type, storage tank location, tank contents & capacity, and date of tank installation.

Government Publication Date: 1964-Sep 2019

Federal Identification Registry for Storage Tank Systems (FIRSTS):

Federal

FRST

Order No: 24080700671

A list of federally regulated Storage tanks from the Federal Identification Registry for Storage Tank Systems (FIRSTS). FIRSTS is Environment and Climate Change Canada's database of storage tank systems subject to the Storage Tank for Petroleum Products and Allied Petroleum Products Regulations. The main objective of the Regulations is to prevent soil and groundwater contamination from storage tank systems located on federal and aboriginal lands. Storage tank systems that do not have a valid identification number displayed in a readily visible location on or near the storage tank system may be refused product delivery.

Government Publication Date: Oct 31, 2021

Fuel Storage Tank: Provincial **FST**

List of registered private and retail fuel storage tanks. This is not a comprehensive or complete inventory of private and retail fuel storage tanks in the province; this listing is a copy of registered private and retail fuel storage tanks, obtained under Access to Public Information. Notes: registration was not required for private fuel underground/aboveground storage tanks prior to January 1990, nor for furnace oil tanks prior to May 1, 2002; registration is not required for waste oil tanks in apartments, office buildings, residences, etc., or aboveground gas or diesel tanks. Records are not verified for accuracy or completeness.

Government Publication Date: Oct 2023

Fuel Storage Tank - Historic:

Provincial FSTH

The Fuels Safety Branch of the Ontario Ministry of Consumer and Commercial Relations maintained a database of all registered private fuel storage tanks. Public records of private fuel storage tanks are only available since the registration became effective in September 1989. This information is now collected by the Technical Standards and Safety Authority.

Government Publication Date: Pre-Jan 2010*

Ontario Regulation 347 Waste Generators Summary:

Provincial

GEN

Regulation 347 of the Ontario EPA defines a waste generation site as any site, equipment and/or operation involved in the production, collection, handling and/or storage of regulated wastes. A generator of regulated waste is required to register the waste generation site and each waste produced, collected, handled, or stored at the site. This database contains the registration number, company name and address of registered generators including the types of hazardous wastes generated. It includes data on waste generating facilities such as: drycleaners, waste treatment and disposal facilities, machine shops, electric power distribution etc. This information is a summary of all years from 1986 including the most currently available data. Some records may contain, within the company name, the phrase "See & Use..." followed by a series of letters and numbers. This occurs when one company is amalgamated with or taken over by another registered company. The number listed as "See & Use", refers to the new ownership and the other identification number refers to the original ownership. This phrase serves as a link between the 2 companies until operations have been fully transferred.

Government Publication Date: 1986-Oct 31, 2022

Greenhouse Gas Emissions from Large Facilities:

Federal

GHG

List of greenhouse gas emissions from large facilities made available by Environment Canada. Greenhouse gas emissions in kilotonnes of carbon dioxide equivalents (kt CO2 eq).

Government Publication Date: 2013-Dec 2022

TSSA Historic Incidents:

Provincial HINC

List of historic incidences of spills and leaks of diesel, fuel oil, gasoline, natural gas, propane, and hydrogen recorded by the TSSA in their previous incident tracking system. The TSSA's Fuels Safety Program administers the Technical Standards & Safety Act 2000, providing fuel-related safety services associated with the safe transportation, storage, handling and use of fuels such as gasoline, diesel, propane, natural gas and hydrogen. Under this Act, the TSSA regulates fuel suppliers, storage facilities, transport trucks, pipelines, contractors and equipment or appliances that use fuels. Records are not verified for accuracy or completeness. This is not a comprehensive or complete inventory of historical fuel spills and leaks in the province. This listing is a copy of the data captured at one moment in time and is hence limited by the record date provided here.

Government Publication Date: 2006-June 2009*

Indian & Northern Affairs Fuel Tanks:

Federal

IAFT

The Department of Indian & Northern Affairs Canada (INAC) maintains an inventory of aboveground & underground fuel storage tanks located on both federal and crown land. Our inventory provides information on the reserve name, location, facility type, site/facility name, tank type, material & ID number, tank contents & capacity, and date of tank installation.

Government Publication Date: 1950-Aug 2003*

Fuel Oil Spills and Leaks:

Provincial

NC

Listing of spills and leaks of diesel, fuel oil, gasoline, natural gas, propane, and hydrogen reported to the Spills Action Centre (SAC). This is not a comprehensive or complete inventory of fuel-related leaks, spills, and incidents in the province; this listing in a copy of incidents reported to the SAC, obtained under Access to Public Information. Includes incidents from fuel-related hazards such as spills, fires, and explosions. Records are not verified for accuracy or completeness.

Government Publication Date: 31 Oct, 2023

Landfill Inventory Management Ontario:

Provincial

LIMO

The Landfill Inventory Management Ontario (LIMO) database is updated every year, as the Ministry of the Environment, Conservation and Parks compiles new and updated information. Includes small and large landfills currently operating as well as those which are closed and historic. Operators of larger landfills provide landfill information for the previous operating year to the ministry for LIMO including: estimated amount of total waste received, landfill capacity, estimated total remaining landfill capacity, fill rates, engineering designs, reporting and monitoring details, size of location, service area, approved waste types, leachate of site treatment, contaminant attenuation zone and more. The small landfills include information such as site owner, site location and certificate of approval # and status.

Government Publication Date: Mar 31, 2022

Canadian Mine Locations:

Private

MINE

Order No: 24080700671

This information is collected from the Canadian & American Mines Handbook. The Mines database is a national database that provides over 290 listings on mines (listed as public companies) dealing primarily with precious metals and hard rocks. Listed are mines that are currently in operation, closed, suspended, or are still being developed (advanced projects). Their locations are provided as geographic coordinates (x, y and/or longitude, latitude). As of 2002, data pertaining to Canadian smelters and refineries has been appended to this database.

Government Publication Date: 1998-2009*

Mineral Occurrences:

Provincial MNR

In the early 70's, the Ministry of Northern Development and Mines created an inventory of approximately 19,000 mineral occurrences in Ontario, in regard to metallic and industrial minerals, as well as some information on building stones and aggregate deposits. Please note that the "Horizontal Positional Accuracy" is approximately +/- 200 m. Many reference elements for each record were derived from field sketches using pace or chain/tape measurements against claim posts or topographic features in the area. The primary limiting factor for the level of positional accuracy is the scale of the source material. The testing of horizontal accuracy of the source materials was accomplished by comparing the plan metric (X and Y) coordinates of that point with the coordinates of the same point as defined from a source of higher accuracy.

Government Publication Date: 1846-Feb 2024

National Analysis of Trends in Emergencies System (NATES):

Federal

NATE

In 1974 Environment Canada established the National Analysis of Trends in Emergencies System (NATES) database, for the voluntary reporting of significant spill incidents. The data was to be used to assist in directing the work of the emergencies program. NATES ran from 1974 to 1994. Extensive information is available within this database including company names, place where the spill occurred, date of spill, cause, reason and source of spill, damage incurred, and amount, concentration, and volume of materials released.

Government Publication Date: 1974-1994*

Non-Compliance Reports:

Provincial

NCPL

The Ministry of the Environment provides information about non-compliant discharges of contaminants to air and water that exceed legal allowable limits, from regulated industrial and municipal facilities. A reported non-compliance failure may be in regard to a Control Order, Certificate of Approval, Sectoral Regulation or specific regulation/act.

Government Publication Date: Dec 31, 2022

National Defense & Canadian Forces Fuel Tanks:

Federal

NDFT

The Department of National Defense and the Canadian Forces maintains an inventory of all aboveground & underground fuel storage tanks located on DND lands. Our inventory provides information on the base name, location, tank type & capacity, tank contents, tank class, date of tank installation, date tank last used, and status of tank as of May 2001. This database will no longer be updated due to the new National Security protocols which have prohibited any release of this database.

Government Publication Date: Up to May 2001*

National Defense & Canadian Forces Spills:

Federal

NDSP

The Department of National Defense and the Canadian Forces maintains an inventory of spills to land and water. All spill sites have been classified under the "Transportation of Dangerous Goods Act - 1992". Our inventory provides information on the facility name, location, spill ID #, spill date, type of spill, as well as the quantity of substance spilled & recovered.

Government Publication Date: Mar 1999-Nov 2023

National Defence & Canadian Forces Waste Disposal Sites:

Federal

NDWD

The Department of National Defence and the Canadian Forces maintains an inventory of waste disposal sites located on DND lands. Where available, our inventory provides information on the base name, location, type of waste received, area of site, depth of site, year site opened/closed and status.

Government Publication Date: 2001-Apr 2007*

National Energy Board Pipeline Incidents:

Federal

NEBI

Locations of pipeline incidents from 2008 to present, made available by the Canada Energy Regulator (CER) - previously the National Energy Board (NEB). Includes incidents reported under the Onshore Pipeline Regulations and the Processing Plant Regulations related to pipelines under federal jurisdiction, does not include incident data related to pipelines under provincial or territorial jurisdiction.

Government Publication Date: 2008-Jun 30, 2021

National Energy Board Wells:

Federal

NEBP

Order No: 24080700671

The NEBW database contains information on onshore & offshore oil and gas wells that are outside provincial jurisdiction(s) and are thereby regulated by the National Energy Board. Data is provided regarding the operator, well name, well ID No./UWI, status, classification, well depth, spud and release

Government Publication Date: 1920-Feb 2003*

National Environmental Emergencies System (NEES):

Federal

JFFS.

In 2000, the Emergencies program implemented NEES, a reporting system for spills of hazardous substances. For the most part, this system only captured data from the Atlantic Provinces, some from Quebec and Ontario and a portion from British Columbia. Data for Alberta, Saskatchewan, Manitoba and the Territories was not captured. However, NEES is also a repository for previous Environment Canada spill datasets. NEES is composed of the historic datasets 'or Trends' which dates from approximately 1974 to present. NEES Trends is a compilation of historic databases, which were merged and includes data from NATES (National Analysis of Trends in Emergencies System), ARTS (Atlantic Regional Trends System), and NEES. In 2001, the Emergencies Program determined that variations in reporting regimes and requirements between federal and provincial agencies made national spill reporting and trend analysis difficult to achieve. As a consequence, the department has focused efforts on capturing data on spills of substances which fall under its legislative authority only (CEPA and FA). As such, the NEES database will be decommissioned in December 2004.

Government Publication Date: 1974-2003*

National PCB Inventory: Federal NPCB

Environment Canada's National PCB inventory includes information on in-use PCB containing equipment in Canada including federal, provincial and private facilities. Federal out-of-service PCB containing equipment and PCB waste owned by the federal government or by federally regulated industries such as airlines, railway companies, broadcasting companies, telephone and telecommunications companies, pipeline companies, etc. are also listed. Although it is not Environment Canada's mandate to collect data on non-federal PCB waste, the National PCB inventory includes some information on provincial and private PCB waste and storage sites. Some addresses provided may be Head Office addresses and are not necessarily the location of where the waste is being used or stored.

Government Publication Date: 1988-2008*

National Pollutant Release Inventory 1993-2020:

Federal

The National Pollutant Release Inventory (NPRI) is Canada's public inventory of pollutant releases (to air, water and land), disposals, and transfers for recycling. The inventory, managed by Environment and Climate Change Canada, tracks over 300 substances. Under the authority of the Canadian Environmental Protection Act (CEPA), owners or operators of facilities that meet published reporting requirements are required to report to the NPRI.

Government Publication Date: Sep 2020

National Pollutant Release Inventory - Historic:

Federal

NPRI

NPR2

Environment Canada has defined the National Pollutant Release Inventory ("NPRI") as a federal government initiative designed to collect comprehensive national data regarding releases to air, water, or land, and waste transfers for recycling for more than 300 listed substances. This data holds historic records; current records are found in NPR2.

Government Publication Date: 1993-May 2017

Oil and Gas Wells:

Private OGWE

The Nickle's Energy Group (publisher of the Daily Oil Bulletin) collects information on drilling activity including operator and well statistics. The well information database includes name, location, class, status and depth. The main Nickle's database is updated on a daily basis, however, this database is updated on a monthly basis. More information is available at www.nickles.com.

Government Publication Date: 1988-May 31, 2024

Ontario Oil and Gas Wells:

Provincial OOGW

In 1998, the MNR handed over to the Ontario Oil, Gas and Salt Resources Corporation, the responsibility of maintaining a database of oil and gas wells drilled in Ontario. The OGSR Library has over 20,000+ wells in their database. Information available for all wells in the ERIS database include well owner/operator, location, permit issue date, and well cap date, license No., status, depth and the primary target (rock unit) of the well being drilled. All geology/stratigraphy table information, plus all water table information is also provide for each well record.

Government Publication Date: 1800-Aug 2023

Inventory of PCB Storage Sites:

Provincial

OPCB

Order No: 24080700671

The Ontario Ministry of Environment, Waste Management Branch, maintains an inventory of PCB storage sites within the province. Ontario Regulation 11/82 (Waste Management - PCB) and Regulation 347 (Generator Waste Management) under the Ontario EPA requires the registration of inactive PCB storage equipment and/or disposal sites of PCB waste with the Ontario Ministry of Environment. This database contains information on: 1) waste quantities; 2) major and minor sites storing liquid or solid waste; and 3) a waste storage inventory.

Government Publication Date: 1987-Oct 2004; 2012-Dec 2013

Orders:

Provincial ORD

This is a subset taken from Ontario's Environmental Registry (EBR) database. It will include Orders on the registry such as (EPA s. 17) - Order for remedial work, (EPA s. 18) - Order for preventative measures, (EPA s. 43) - Order for removal of waste and restoration of site, (EPA s. 44) - Order for conformity with Act for waste disposal sites, (EPA s. 136) - Order for performance of environmental measures.

Government Publication Date: 1994 - Jun 30, 2024

Canadian Pulp and Paper:

Private PAP

This information is part of the Pulp and Paper Canada Directory. The Directory provides a comprehensive listing of the locations of pulp and paper mills and the products that they produce.

Government Publication Date: 1999, 2002, 2004, 2005, 2009-2014

Parks Canada Fuel Storage Tanks:

Federal

PCFT

Canadian Heritage maintains an inventory of known fuel storage tanks operated by Parks Canada, in both National Parks and at National Historic Sites. The database details information on site name, location, tank install/removal date, capacity, fuel type, facility type, tank design and owner/operator.

Government Publication Date: 1920-Jan 2005*

Pesticide Register: Provincial PES

The Ontario Ministry of the Environment and Climate Change maintains a database of licensed operators and vendors of registered pesticides.

Government Publication Date: Oct 2011-Jun 30, 2024

NPRI Reporters - PFAS Substances:

Federal

PFCH

The National Pollutant Release Inventory (NPRI) is Canada's public inventory of releases, disposals, and transfers, tracking over 320 pollutants. Per - and polyfluoroalkyl substances (PFAS) are a group of over 4,700 human-made substances for which adverse environmental and health effects have been observed. This listing of PFAS substance reporters includes those NPRI facilities that reported substances that are found in either: a) the Comprehensive Global Database of PFASs compiled by the Organisation for Economic Co-operation and Development (OECD), b) the US Environmental Protection Agency (US EPA) Master List of PFAS Substances, c) the US EPA list of PFAS chemicals without explicit structures, or d) the US EPA list of PFAS structures (encompassing the largest set of structures having sufficient levels of fluorination to potentially impart PFAS-type properties).

Government Publication Date: Sep 2020

Potential PFAS Handlers from NPRI:

Federal

PFHA

The National Pollutant Release Inventory (NPRI) is Canada's public inventory of releases, disposals, and transfers, tracking over 320 pollutants. Perand polyfluoroalkyl substances (PFAS) are a group of over 4,700 human-made substances for which adverse environmental and health effects have been observed. This list of potential PFAS handlers includes those NPRI facilities that reported business activity (NAICS code) included in the US Environmental Protection Agency (US EPA) list of Potential PFAS-Handling Industry Sectors, further described as operating in industry sectors where literature reviews indicate that PFAS may be handled and/or released. Inclusion of a facility in this listing does not indicate that PFAS are being manufactured, processed, used, or released by the facility - these are facilities that potentially handle PFAS based on their industrial profile.

Government Publication Date: Sep 2020

Pipeline Incidents: Provincial PINC

List of pipeline incidents (strikes, leaks, spills). This is not a comprehensive or complete inventory of pipeline incidents in the province; this listing in an historical copy of records previously obtained under Access to Public Information. Records are not verified for accuracy or completeness.

Government Publication Date: Feb 28, 2021

Private and Retail Fuel Storage Tanks:

Provincial

PRT

The Fuels Safety Branch of the Ontario Ministry of Consumer and Commercial Relations maintained a database of all registered private fuel storage tanks and licensed retail fuel outlets. This database includes an inventory of locations that have gasoline, oil, waste oil, natural gas and/or propane storage tanks on their property. The MCCR no longer collects this information. This information is now collected by the Technical Standards and Safety Authority (TSSA).

Government Publication Date: 1989-1996*

Permit to Take Water:

Provincial PTTW

This is a subset taken from Ontario's Environmental Registry (EBR) database. It will include PTTW's on the registry such as OWRA s. 34 - Permit to take water.

Government Publication Date: 1994 - Jun 30, 2024

Ontario Regulation 347 Waste Receivers Summary:

Provincial

REC

Order No: 24080700671

Part V of the Ontario Environmental Protection Act ("EPA") regulates the disposal of regulated waste through an operating waste management system or a waste disposal site operated or used pursuant to the terms and conditions of a Certificate of Approval or a Provisional Certificate of Approval. Regulation 347 of the Ontario EPA defines a waste receiving site as any site or facility to which waste is transferred by a waste carrier. A receiver of regulated waste is required to register the waste receiving facility. This database represents registered receivers of regulated wastes, identified by registration number, company name and address, and includes receivers of waste such as: landfills, incinerators, transfer stations, PCB storage sites, sludge farms and water pollution control plants. This information is a summary of all years from 1986 including the most currently available data.

Government Publication Date: 1986-1990, 1992-2021

Record of Site Condition:

Provincial RSC

The Record of Site Condition (RSC) is part of the Ministry of the Environment's Brownfields Environmental Site Registry. Protection from environmental cleanup orders for property owners is contingent upon documentation known as a record of site condition (RSC) being filed in the Environmental Site Registry. In order to file an RSC, the property must have been properly assessed and shown to meet the soil, sediment and groundwater standards appropriate for the use (such as residential) proposed to take place on the property. The Record of Site Condition Regulation (O. Reg. 153/04) details requirements related to site assessment and clean up. RSCs filed after July 1, 2011 will also be included as part of the new (O.Reg. 511/09). The Government of Ontario states that it is not responsible for the accuracy of the information in this Registry.

Government Publication Date: 1997-Sept 2001, Oct 2004-Jun 2024

Retail Fuel Storage Tanks:

Private RST

This database includes an inventory of retail fuel outlet locations (including marinas) that have on their property gasoline, oil, waste oil, natural gas and / or propane storage tanks.

Government Publication Date: 1999-Apr 30, 2024

Scott's Manufacturing Directory:

Private

SCT

Scott's Directories is a data bank containing information on over 200,000 manufacturers across Canada. Even though Scott's listings are voluntary, it is the most comprehensive database of Canadian manufacturers available. Information concerning a company's address, plant size, and main products are included in this database.

Government Publication Date: 1992-Mar 2011*

Ontario Spills:

Provincial SPI

List of spills and incidents made available by the Ministry of the Environment, Conservation and Parks. This database identifies information such as location (approximate), type and quantity of contaminant, date of spill, environmental impact, cause, nature of impact, etc. Information from 1988-2002 was part of the ORIS (Occurrence Reporting Information System). The SAC (Spills Action Centre) handles all spills reported in Ontario. Regulations for spills in Ontario are part of the MOE's Environmental Protection Act, Part X. The Ministry of the Environment, Conservation and Parks cites the coronavirus pandemic as an explanation for delays in releasing data pursuant to requests. This database includes spill incidents that occurred in Mar 2023-Mar 2024, May 2024 in addition to those listed in the Government Publication Date.

Government Publication Date: 1988-Jan 2023; see description

Wastewater Discharger Registration Database:

Provincial

SRDS

Facilities that report either municipal treated wastewater effluent or industrial wastewater discharges under the Effluent Monitoring and Effluent Limits (EMEL) and Municipal/Industrial Strategy for Abatement (MISA) division of the Ontario Ministry of Environment keeps record of direct dischargers of toxic pollutants within nine sectors including: Electric Power Generation, Mining, Petroleum Refining, Organic Chemicals, Inorganic Chemicals, Pulp & Paper, Metal Casting, Iron & Steel, and Quarries.

Government Publication Date: 1990-Dec 31, 2021

Anderson's Storage Tanks:

Private

TANK

The information provided in this database was collected by examining various historical documents, which identified the location of former storage tanks, containing substances such as fuel, water, gas, oil, and other various types of miscellaneous products. Information is available in regard to business operating at tank site, tank location, permit year, permit & installation type, no. of tanks installed & configuration and tank capacity. Data contained within this database pertains only to the city of Toronto and is not warranted to be complete, exhaustive or authoritative. The information was collected for research purposes only.

Government Publication Date: 1915-1953*

Transport Canada Fuel Storage Tanks:

Federal

CFT

List of fuel storage tanks currently or previously owned or operated by Transport Canada. This inventory also includes tanks on The Pickering Lands, which refers to 7,530 hectares (18,600 acres) of land in Pickering, Markham, and Uxbridge owned by the Government of Canada since 1972; properties on this land has been leased by the government since 1975, and falls under the Site Management Policy of Transport Canada, but is administered by Public Works and Government Services Canada. This inventory provides information on the site name, location, tank age, capacity and fuel type.

Government Publication Date: 1970 - Apr 2023

Variances for Abandonment of Underground Storage Tanks:

Provincial

VAR

Order No: 24080700671

Listing of variances granted for storage tank abandonment. This is not a comprehensive or complete inventory of tank abandonment variances in the province; this listing is a copy of tank abandonment variance records previously obtained under Access to Public Information. In Ontario, registered underground storage tanks must be removed within two years of disuse; if removal of a tank is not feasible, an application may be sought for a variance from this code requirement.

Records are not verified for accuracy or completeness.

Government Publication Date: Feb 28, 2022

Waste Disposal Sites - MOE CA Inventory:

Provincial

WDS

The Ontario Ministry of Environment, Waste Management Branch, maintains an inventory of known open (active or inactive) and closed disposal sites in the Province of Ontario. Active sites maintain a Certificate of Approval, are approved to receive and are receiving waste. Inactive sites maintain Certificate(s) of Approval but are not receiving waste. Closed sites are not receiving waste. The data contained within this database was compiled from the MOE's Certificate of Approval database. Locations of these sites may be cross-referenced to the Anderson database described under ERIS's Private Source Database section, by the CA number. All new Environmental Compliance Approvals handed out after Oct 31, 2011 for Waste Disposal Sites will still be found in this database.

Government Publication Date: Oct 2011-Jun 30, 2024

Waste Disposal Sites - MOE 1991 Historical Approval Inventory:

Provincial

WDSH

In June 1991, the Ontario Ministry of Environment, Waste Management Branch, published the "June 1991 Waste Disposal Site Inventory", of all known active and closed waste disposal sites as of October 30st, 1990. For each "active" site as of October 31st 1990, information is provided on site location, site/CA number, waste type, site status and site classification. For each "closed" site as of October 31st 1990, information is provided on site location, site/CA number, closure date and site classification. Locations of these sites may be cross-referenced to the Anderson database described under ERIS's Private Source Database section, by the CA number.

Government Publication Date: Up to Oct 1990*

Water Well Information System:

Provincial

WWIS

Order No: 24080700671

This database describes locations and characteristics of water wells found within Ontario in accordance with Regulation 903. It includes such information as coordinates, construction date, well depth, primary and secondary use, pump rate, static water level, well status, etc. Also included are detailed stratigraphy information, approximate depth to bedrock and the approximate depth to the water table.

Government Publication Date: Dec 31 2023

Definitions

<u>Database Descriptions:</u> This section provides a detailed explanation for each database including: source, information available, time coverage, and acronyms used. They are listed in alphabetic order.

<u>Detail Report</u>: This is the section of the report which provides the most detail for each individual record. Records are summarized by location, starting with the project property followed by records in closest proximity.

<u>Distance:</u> The distance value is the distance between plotted points, not necessarily the distance between the sites' boundaries. All values are an approximation.

<u>Direction</u>: The direction value is the compass direction of the site in respect to the project property and/or center point of the report.

<u>Elevation:</u> The elevation value is taken from the location at which the records for the site address have been plotted. All values are an approximation. Source: Google Elevation API.

Executive Summary: This portion of the report is divided into 3 sections:

'Report Summary'- Displays a chart indicating how many records fall on the project property and, within the report search radii.

'Site Report Summary'-Project Property'- This section lists all the records which fall on the project property. For more details, see the 'Detail Report' section.

'Site Report Summary-Surrounding Properties'- This section summarizes all records on adjacent properties, listing them in order of proximity from the project property. For more details, see the 'Detail Report' section.

<u>Map Key:</u> The map key number is assigned according to closest proximity from the project property. Map Key numbers always start at #1. The project property will always have a map key of '1' if records are available. If there is a number in brackets beside the main number, this will indicate the number of records on that specific property. If there is no number in brackets, there is only one record for that property.

The symbol and colour used indicates 'elevation': the red inverted triangle will dictate 'ERIS Sites with Lower Elevation', the yellow triangle will dictate 'ERIS Sites with Higher Elevation' and the orange square will dictate 'ERIS Sites with Same Elevation.'

<u>Unplottables:</u> These are records that could not be mapped due to various reasons, including limited geographic information. These records may or may not be in your study area, and are included as reference.

Order No: 24080700671