

TREES ARE TO BE INSTALLED AS PER CITY

NOTES AND MATRIX ON SHEET L-01.

USED TO CALCULATE SOIL VOLUMES.

DEPTH REQUIRED.

STANDARD DETAILS; SOIL VOLUME AS PER BELOW

STANDARD TREE SOIL VOLUMES QUANTITIES

INCLUDE THE TOP 900-1000mm OF SOIL/EXISTING

VOLUMES REQUIRED BY THE CITY OF OTTAWA FOR

SUSTAINABLE TREE GROWTH. WHERE LARGER SOFT

AREAS ARE AVAILABLE, THE TOP 400-500mm LAYER IS

SUBSOIL LAYER TO CALCULATE TOTAL SOIL

WHERE EXISTING MATERIAL BELOW THE

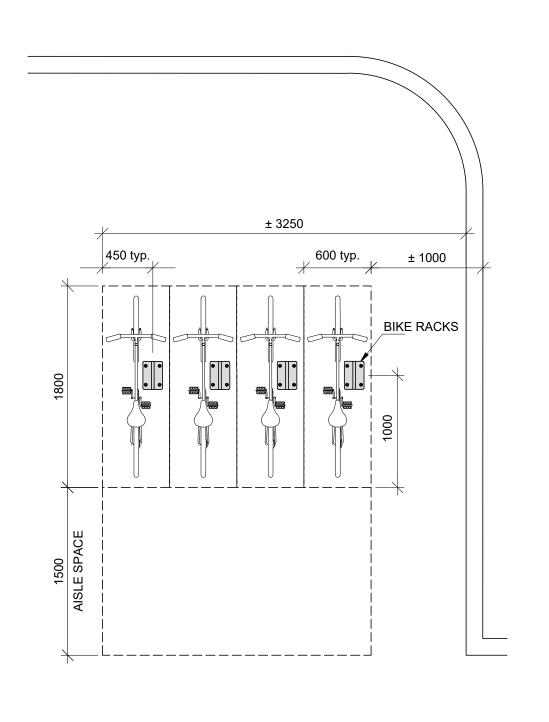
SPECIFIED TOPSOIL IS NOT CONDUCIVE TO TREE

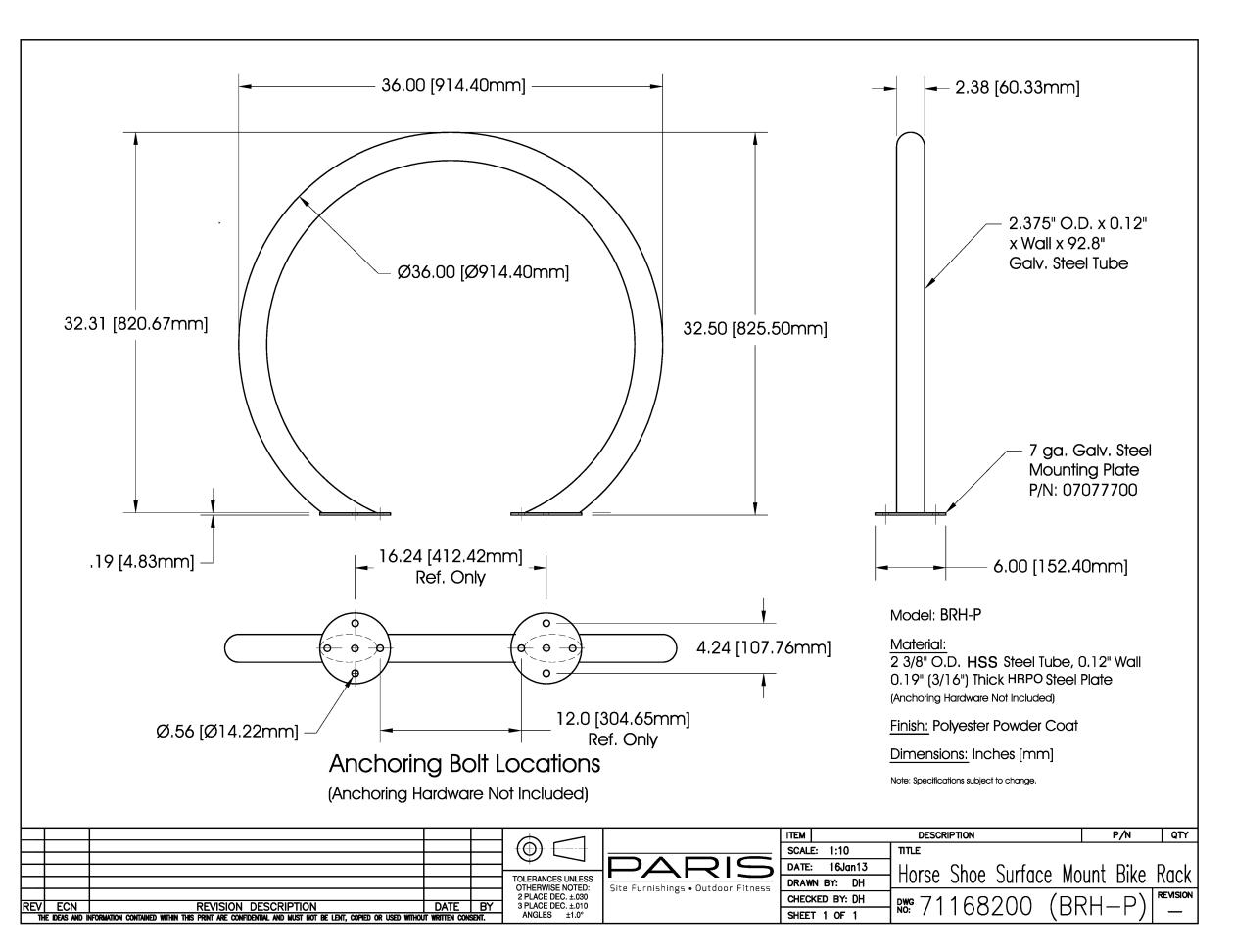
GROWTH, AN ADDITIONAL LAYER OF PLANTING

MEDIUM IS TO BE INSTALLED BELOW SPECIFIED

- REFER TO SOIL VOLUME MATRIX AND PLANS
FOR AREA WHERE TREE SOIL VOLUMES ARE REQUIRED.

TOPSOIL DEPTH TO OBTAIN THE SOIL VOLUME







OWNER:

TRIM WORKS DEVELOPMENT LTD.

110 Place d'Orleans Drive Orleans, ON K1C 2L9

Q9 PLANNING + DESIGN

C-43 Eccles Street
OTTAWA, ON K1R 6S3

CIVIL ENGINEER:
LRL ENGINEERING

5430 Canotek Road Ottawa, ON K1J 9G2

LANDSCAPE ARCHITECTS:

RUHLAND & ASSOCIATES LTD.

200-1750 Courtwood Crescent

Ottawa, ON K2C 2B5

TRAFFIC ENGINEERING

J.L.RICHARDS & ASSOCIATES LTD.

1000-343 Preston Street Ottawa, ON K13 1N4

 7
 Issued for final review
 2024/12/16

 6
 Re-Issued for Site Plan Control
 2024/09/10

 5
 Re-Issued for Site Plan Control
 2024/07/25

 4
 Re-Issued for Site Plan Control
 2024/06/27


 3
 Re-Issued for Site Plan Control
 2024/01/18

 2
 Issued for Site Plan Control
 2023/10/26

 1
 Issued for Site Plan Control
 2023/10/16

North

no.



Ruhland & Associates Ltd

200-1750 Courtwood Crescent, Ottawa, Ontario K2C 2B5 P (613) 224-4744 x 222 F (613) 224-1131 info@rala.ca www.rala.ca

projec

PLAZA TRIM WORKS
DEVELOPMENT

LEGAL DESCRIPTION:
PART OF LOT 30 CONCESSION 1
TOWNSHIP OF CUMBERLAND

scale drawn by designed by
NTS M. Malkov R. Ruhland

date checked by plot date
Sep. 2023 R. Ruhland .

project number L - 03

23-1713 Landscape Details

Contractor to check and verify all dimensions on the job