

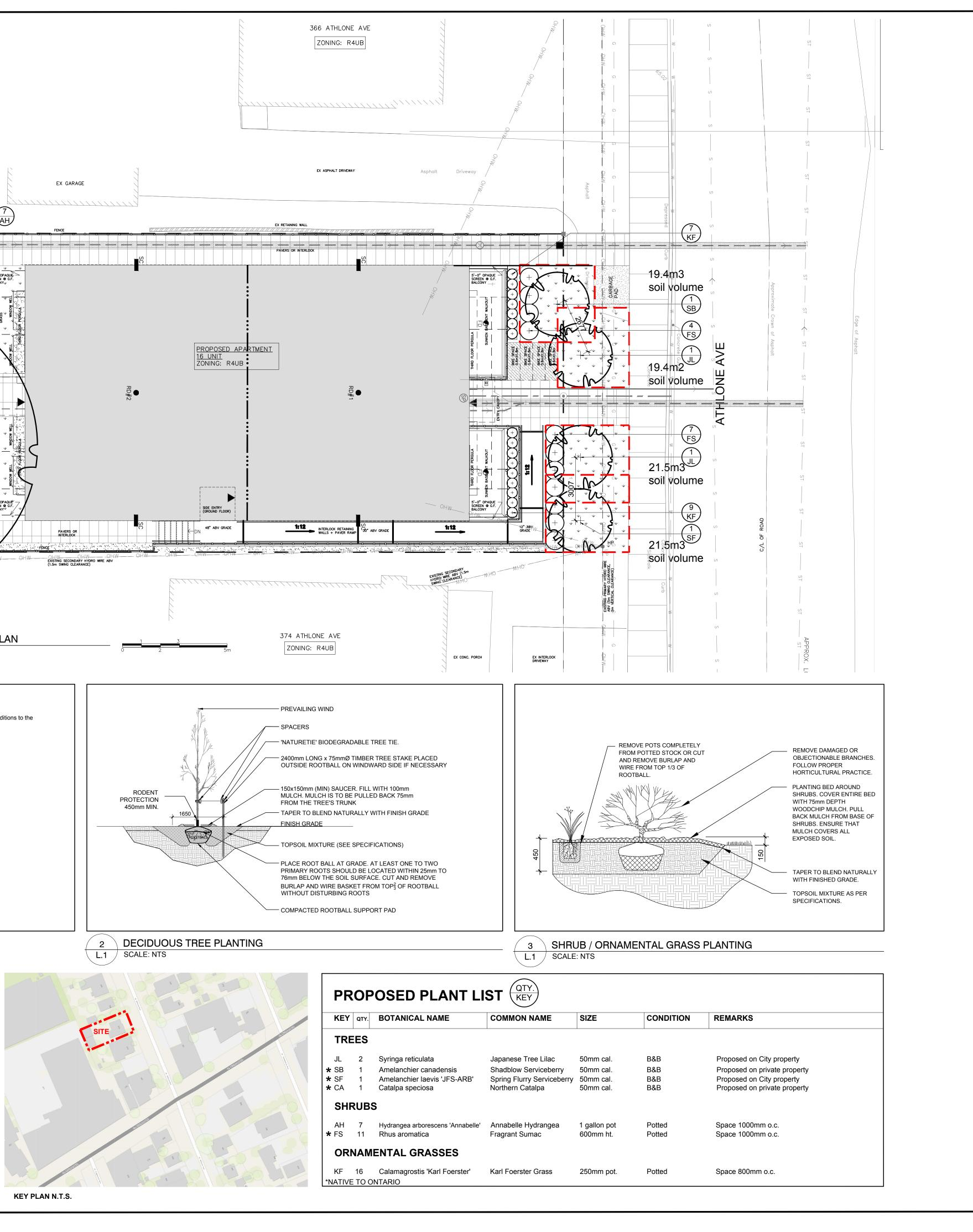
### GENERAL NOTES:

1. It is the responsibility of the appropriate contractor or official to report any errors, omissions or discrepancies on this plan with actual site conditions to the Landscape Architect before proceeding with construction.

- 2. The contractor is to notify all utility companies and authorities prior to any excavation and ascertain locations of underground services.
- 3. The contractor is to reinstate all areas and items damaged as a result of construction activity.

- Sidewalks 1.5m Public Streets 2.5m
- Underground Infrastructure 2.0m
- 10. All trees within 1m of underground utility trenches are to be excavated by hand.

- 13. Ensure that mulch is pulled back a min. distance of 75mm from base of tree trunk.



## CLIENT

# JERSEY DEVELOPMENTS INC.

## CONSULTANTS

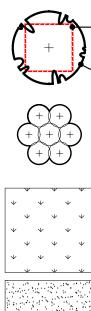
ARCHITECTS:

GRANT+HENLEY Design Group Tel: 613-291-0252

### CIVIL ENGINEERS:

T.L. Mak Engineering Consultants Ltd. 1455 Youville Drive, Suite 218 Ottawa, ON. K1C 6Z7 Tel. 613-837-5516

## LEGEND



- 40 YEAR CANOPY PROJECTION

PROPOSED DECIDUOUS TREE

- SOIL VOLUME AREA

PROPOSED SHRUBS / ORNAMENTAL GRASSES



PROPOSED SOD

PROPOSED RIVERSTONE


PROPOSED PAVERS

PROPOSED CONCRETE

REVISED PER CIVIL DRAWING 06/20/2024 ML SSUED FOR DISCUSSION AND REVIEW 03/07/2024 ML J Date DR CH lo. Issue JAMES B. LENNOX & ASSOCIATES INC. ARCHITECTS LANDSCAPE 3332 CARLING AVE. OTTAWA, ONTARIO K2H 5A8 Tel. (613) 722-5168 Fax. 1(866) 343-3942 PROJECT PROPOSED 16 UNIT APARTMENT

370 ATHLONE AVENUE, OTTAWA ON DRAWING

LANDSCAPE PLAN



PROJECT NORTH

DRAWING NO.

LOT SIZE ARCH-D