

Soil Volume Area, Tree Quantity and Size		Tree Quantity	OTTAWA Target Soil Volume (m³)	Design Soil Volume	Soil Adequacy percentage
AREA A -	3 Small trees				
plant bed (36.4 sq m x 0.9 ave metre deep)		3	36.0	32.8	91%
AREA B -	1 Ornamental tree				
plant bed (18.	5 sq m x 0.9 ave metre deep)	1	15.0	16.7	111%

Qty	Botanical Name	Common Name	Scheduled Size	Remarks
4	DECIDUOUS TREES			
1	Amelanchier canadensis 'Ballerina'	Ballerina Serviceberry (tree form)	40mm caliper	WB, Staked
3	Crataegus crus-galli inermis 'Cruzam'	Thornless Crusader Cockspur Hawthorn	45mm caliper	WB, Staked
	Shrub			
1	Hamamelis virginiana	Witch Hazel	45mm caliper	WB Staked
	4	4 DECIDUOUS TREES 1 Amelanchier canadensis 'Ballerina' 3 Crataegus crus-galli inermis 'Cruzam' Shrub	4 DECIDUOUS TREES 1 Amelanchier canadensis 'Ballerina' Ballerina Serviceberry (tree form) 3 Crataegus crus-galli inermis 'Cruzam' Thornless Crusader Cockspur Hawthorn Shrub	4 DECIDUOUS TREES 1 Amelanchier canadensis 'Ballerina' Ballerina Serviceberry (tree form) 40mm caliper 3 Crataegus crus-galli inermis 'Cruzam' Thornless Crusader Cockspur Hawthorn 45mm caliper Shrub

THIS PLAN IS ISSUED FOR SITE PLAN CONTROL ONLY.
ADDITIONAL DETAILING AND SPECIFICATIONS ARE
REQUIRED PRIOR TO TENDERING AND CONSTRUCTION.

PLAN TO BE READ IN CONJUNCTION WITH 'PRELIMINARY TREE CONSERVATION REPORT 2506 Innes Road OTTAWA ON' May, 2024
BY Kevin Myers, MFC ISA Certified Arborist ®, ON-2907A Dendron Forestry Services

PROPERTY LINE

SOD LINE

EXISTING TREES

PROPOSED TREES

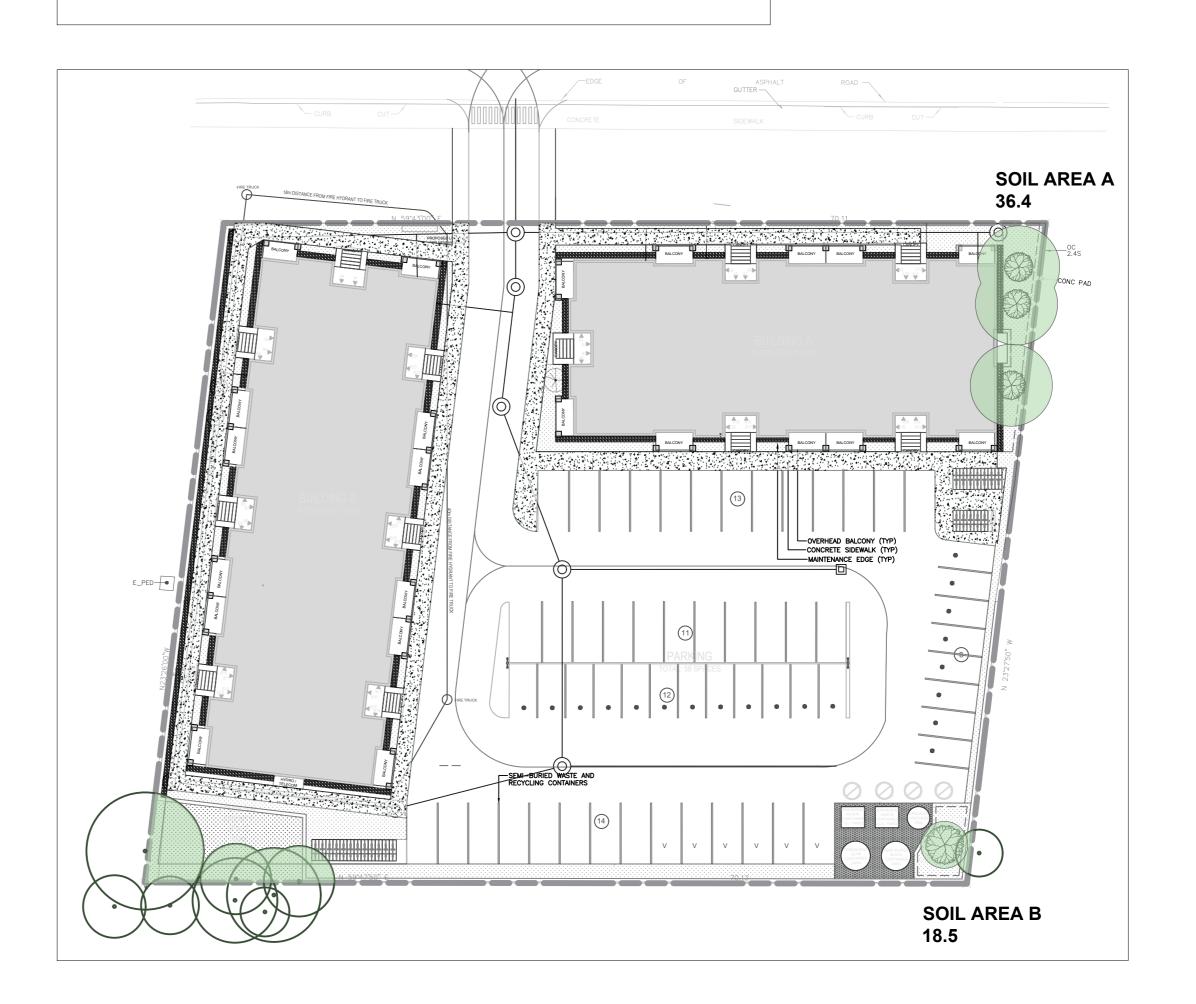
PROPOSED SHRUBS

PROPOSED CONCRETE PATHWAY

PROPOSED SOD

PROPOSED PEASTONE

PROPOSE RIVERSTONE



TREE CANOPY COVERAGE

TOTAL CANOPY AREA 173 m2

TOTAL SITE AREA 3948 m2

PERCENT COVERAGE 4.38%



Developer: Concorde Properties
Architect: Project 1 Studio
Civil Engineer: D.B. Gray Engineering

Note: the tree layer has been added to the original grading plan supplied by the client in pdf format. This layer refers to the trees only, and the original plan has not been altered in the process. Refer to the original document for details as quality is lost when importing the plan into the mapping software used to create the tree layer.

GENERAL NOTES

.1 All general site information and conditions compiled from existing plans, surveys and consultant's field notes. Report all discrepancies prior to any work. No responsibility is born by the Consultant for unknown subsurface conditions.

.2 The location of the utilities is approximate only, and the exact location should be determined by consulting the municipal authorities and utility companies concerned. The Contractor shall prove the location of utilities and shall be responsible for adequate protection from damage.

.3 All dimensions shown are to be verified on site prior to any construction. No deviations are to be made from the layouts as shown on this plan without prior consultation with the Landscape Architect and Owner.

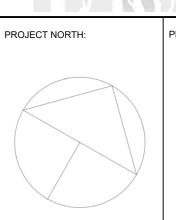
.4 No other trees to be removed without prior approval by Landscape Architect.


2 REISSUED FOR SPC MAY 14/23
1 ISSUED FOR SITE PLAN CONTROL DEC 01/23
No. ISSUE DATE

Ruhland & Associates Ltd

200-1750 Courtwood Crescent, Ottawa, Ontario K2C 2B5
P(613) 224-4744 x 222 F(613) 224-1131 info@rala.ca www.rala.ca

1:125





PROFESSIONAL STAMP:

PROFESSIONAL STAMP:

2506 Innes OTTAWA ON

LANDSCAPE PLAN

DESIGN: M.R.

DRAWN: M.M. / D.A.

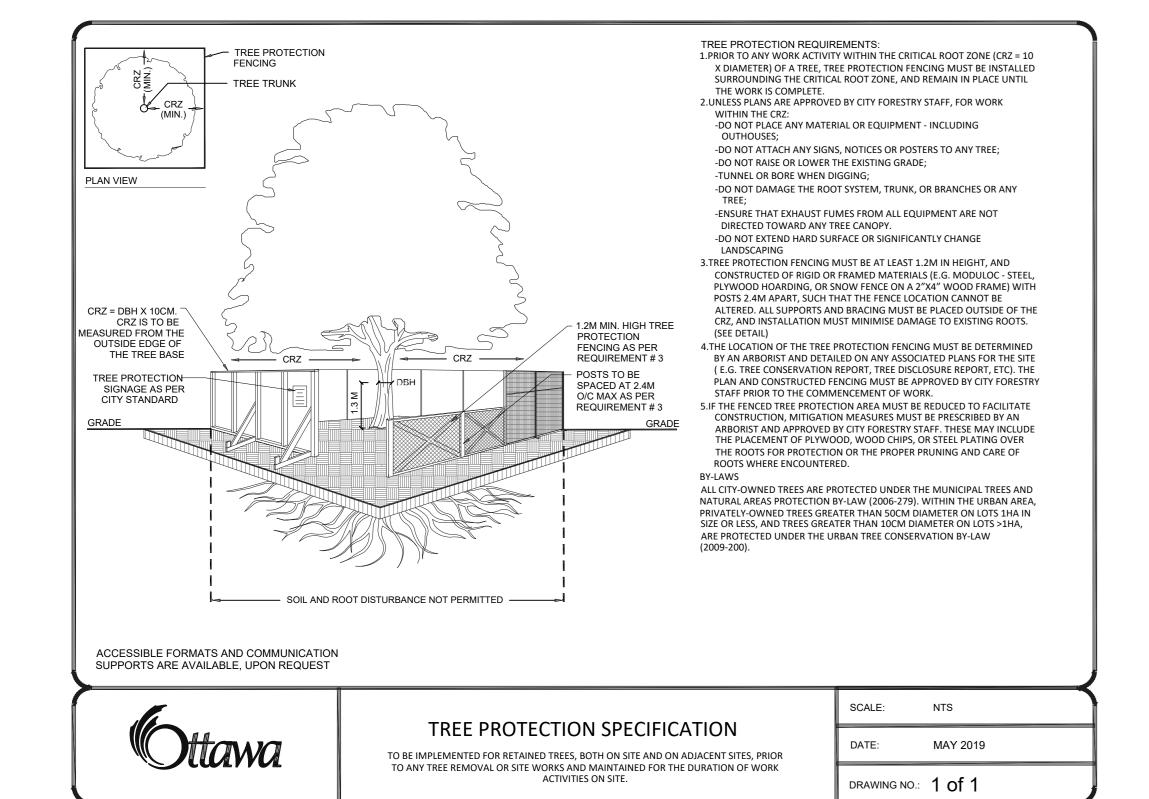
CHECKED: M.R.

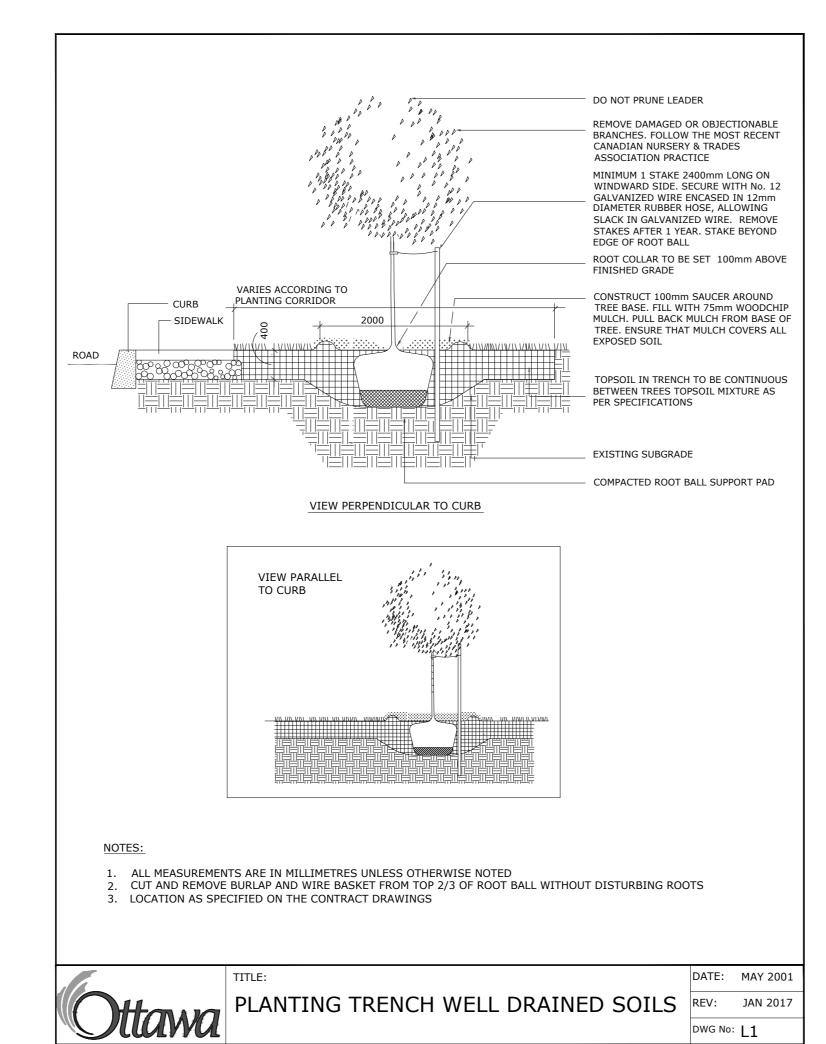
PLOTTED:

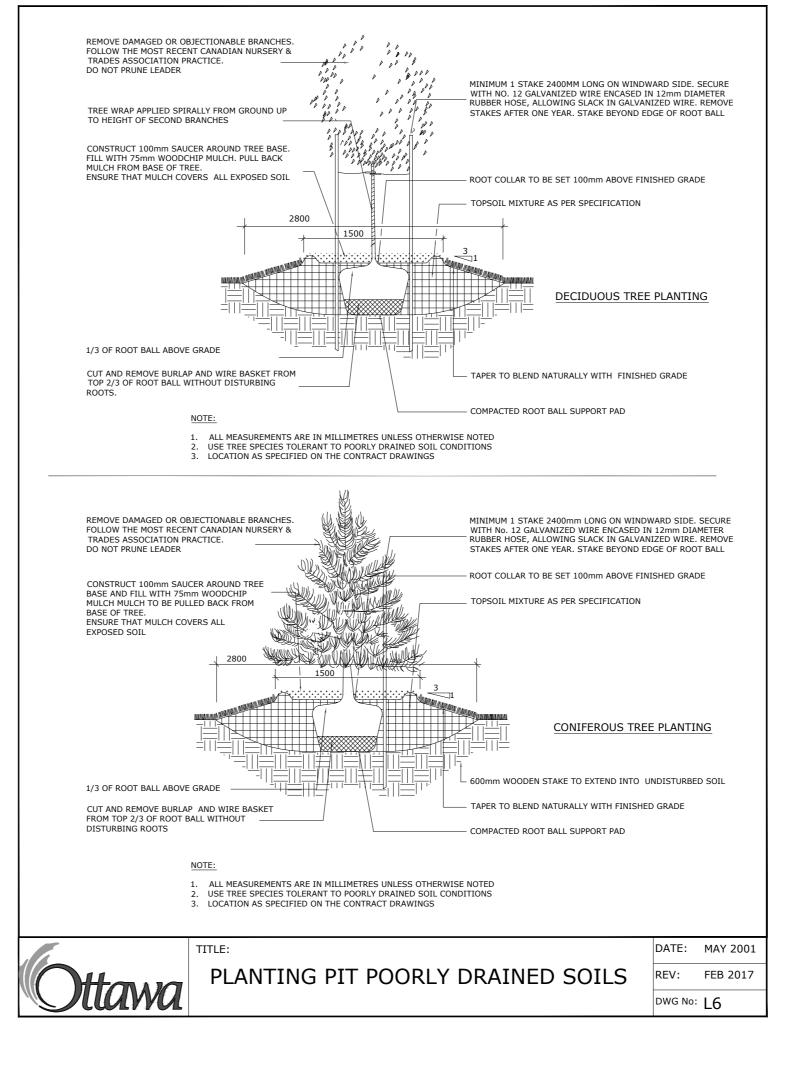
DRAWING NO:

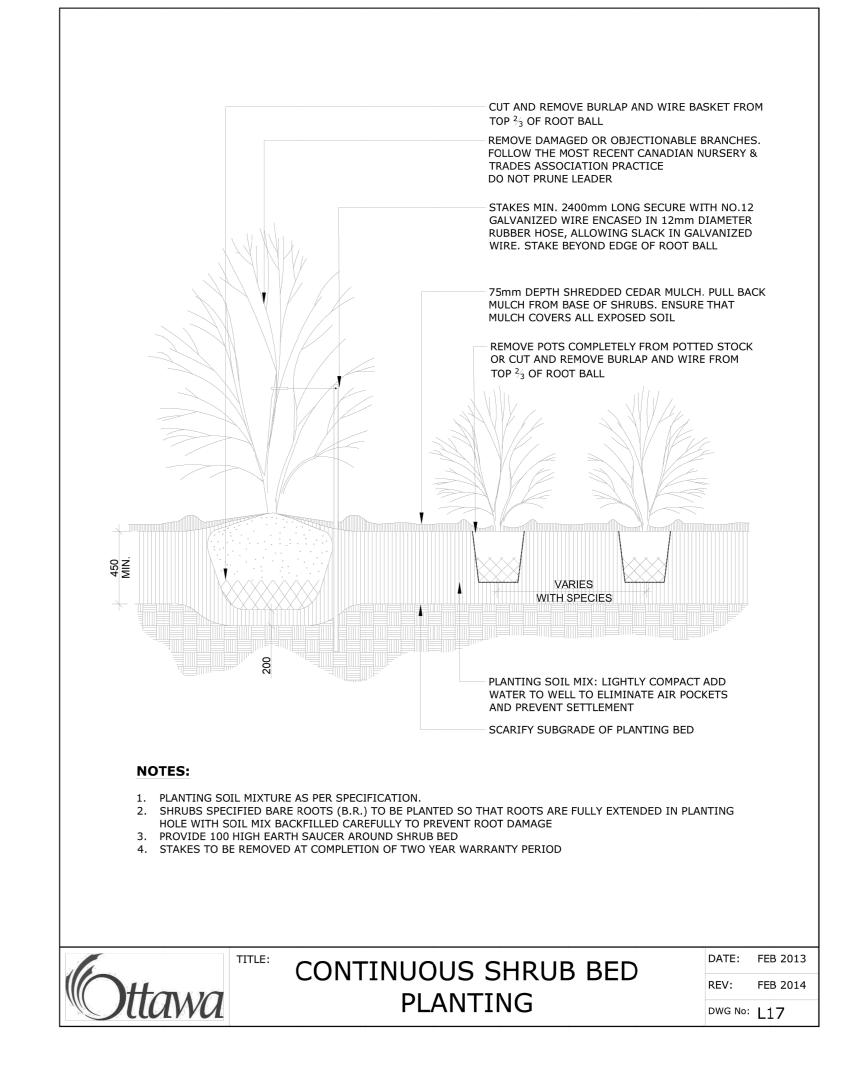
L-01

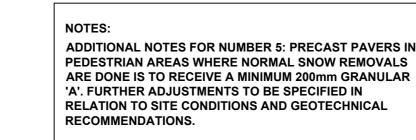
G-C NO:

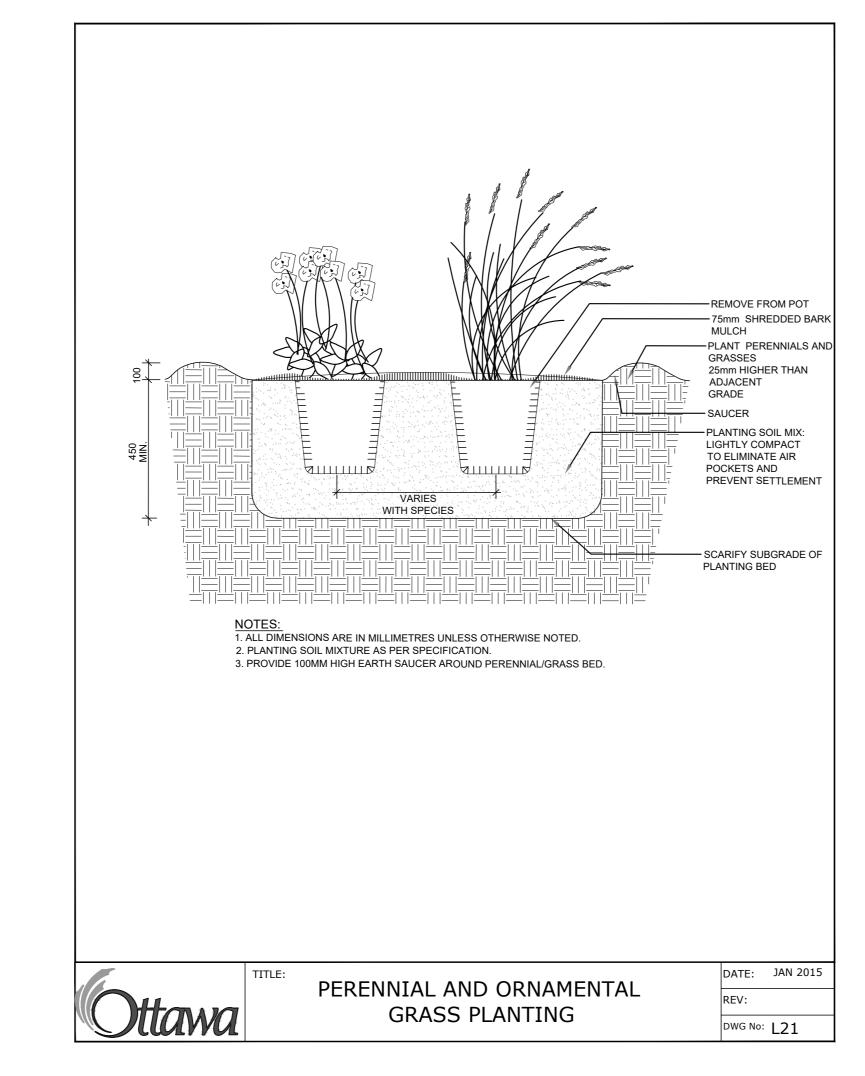


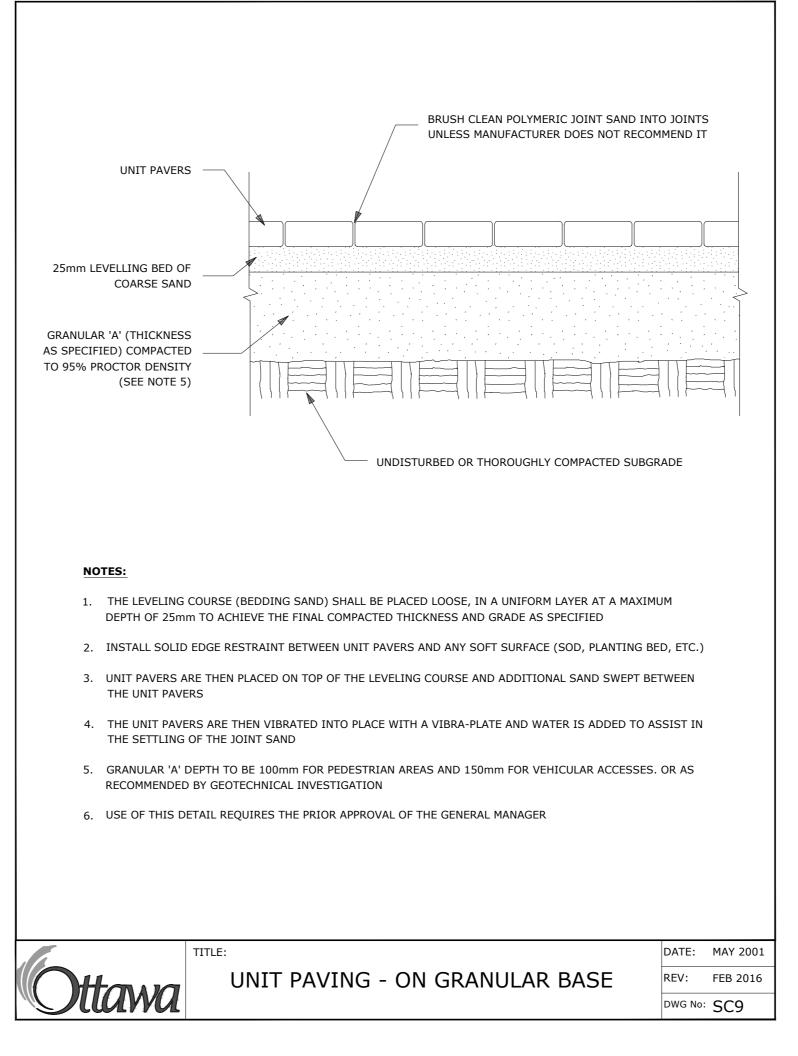


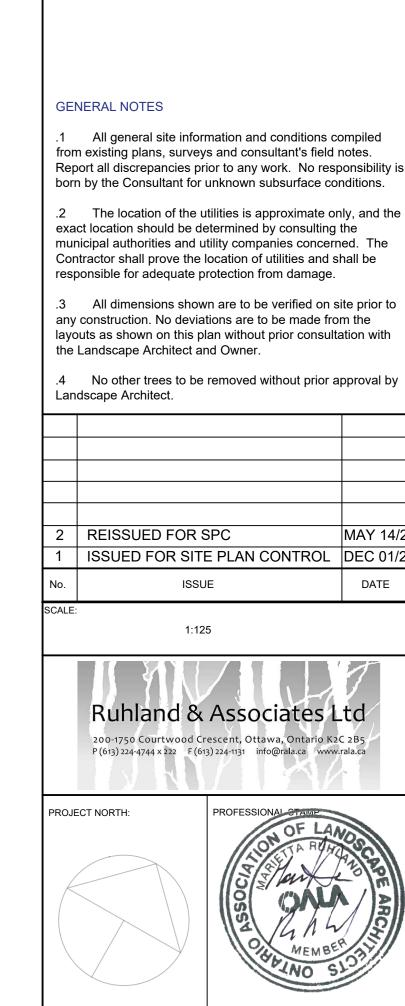













Developer: Concorde Properties
Architect: Project 1 Studio
Civil Engineer: D.B. Gray Engineering

CONCORDE

exact location should be determined by consulting the municipal authorities and utility companies concerned. The Contractor shall prove the location of utilities and shall be responsible for adequate protection from damage. .3 All dimensions shown are to be verified on site prior to any construction. No deviations are to be made from the layouts as shown on this plan without prior consultation with the Landscape Architect and Owner. .4 No other trees to be removed without prior approval by

REISSUED FOR SPC ISSUED FOR SITE PLAN CONTROL | DEC 01/2



PROFESSIONAL STAMP: PROFESSIONAL STAMP:

> **2506 Innes OTTAWA ON**

LANDSCAPE PLAN

M.R. L-02 PRAWN: M.M. / D.A. ECKED: M.R.

