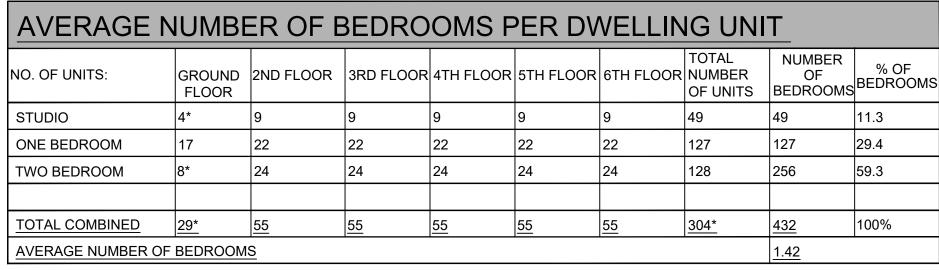
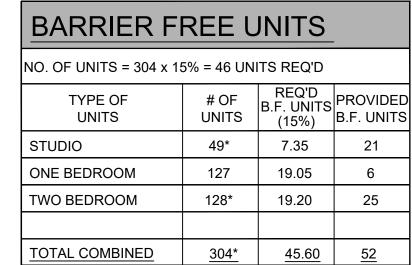
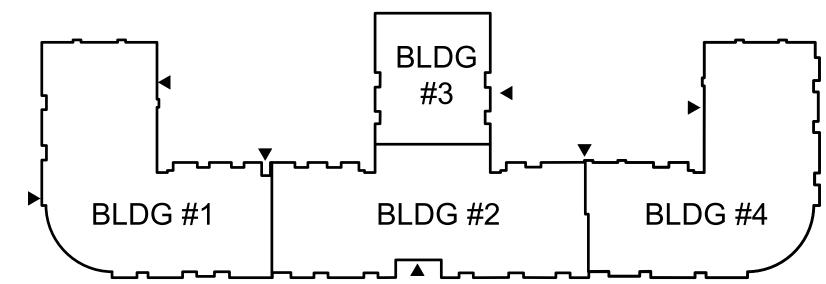
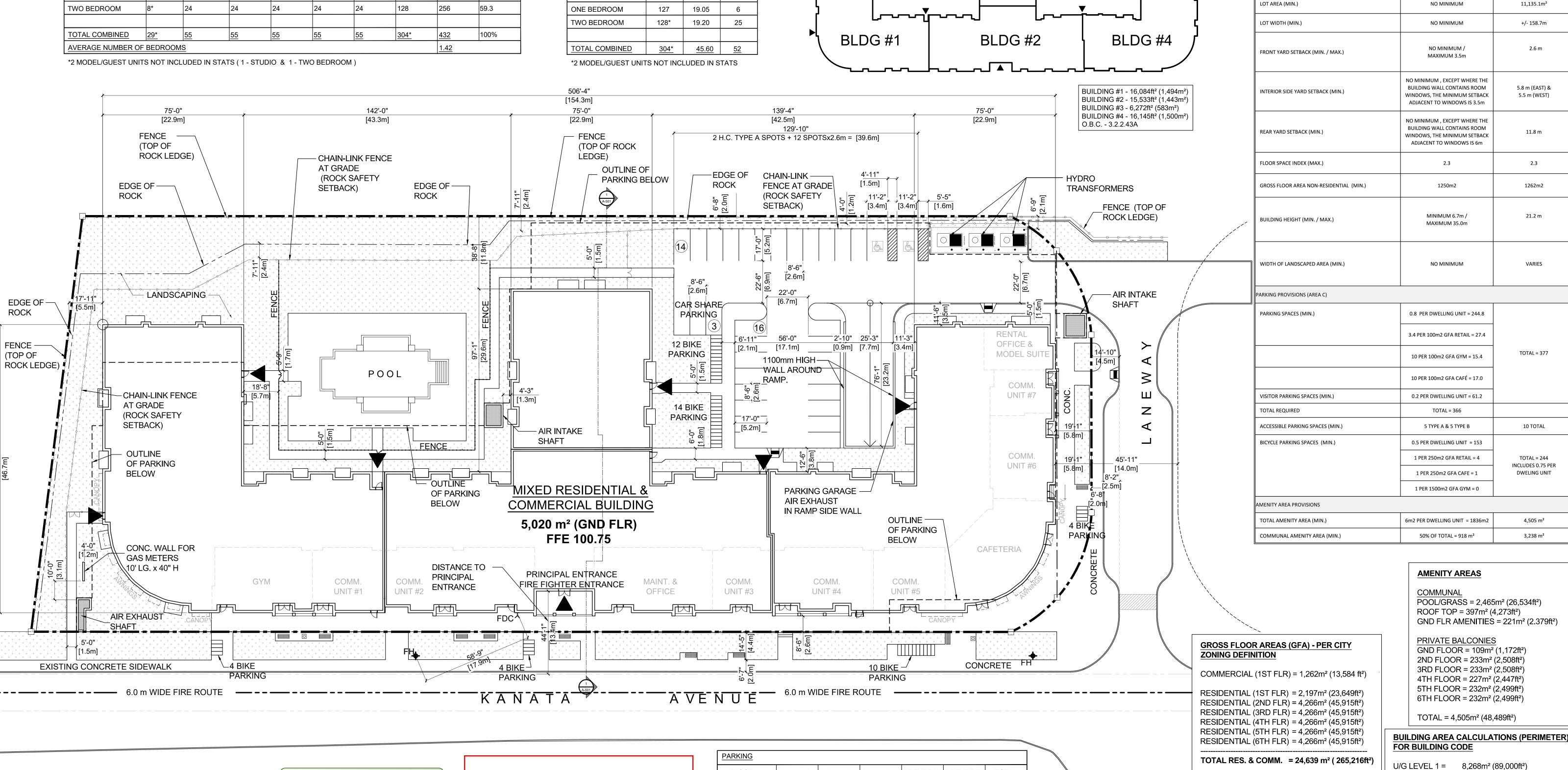
-12-21-0098











**APPROVED** By Allison Hamlin at 9:16 am, Nov 18, 2022

**ALLISON HAMLIN** MANAGER (A), DEVELOPMENT REVIEW WEST

**PLANNING, REAL ESTATE & ECONOMIC DEVELOPMENT DEPARTMENT, CITY OF OTTAWA** 

FLOOR	2.6m x 5.2m		2.6m x 4.6m SMALL CAR		BF TYPE 'B' 2.6m x 5.2m	TOTAL
SITE	31	0	0	2	0	<u>33</u>
U/G LVL 1	188	64	1	2	2	<u>257</u>
U/G LVL 2	63	19	1	2	2	<u>87</u>
TOTAL	290	<u>83</u>	2	<u>6</u>	4	<u>377</u>

FLOOR	2.6m x 5.2m	2.4m x 5.2m			BF TYPE 'B' 2.6m x 5.2m	<u>TOTAL</u>
SITE	31	0	0	2	0	<u>33</u>
U/G LVL 1	188	64	1	2	2	<u>257</u>
U/G LVL 2	63	19	1	2	2	<u>87</u>
<u>TOTAL</u>	<u>290</u>	<u>83</u>	<u>2</u>	<u>6</u>	<u>4</u>	<u>377</u>

5	DEC. 09.21	SPA RESUBMISSION	10			15	k
4	OCT. 27.21	RE-ZONING	9	JULY 6.22	SPA SUBMISSION	14	
3	OCT. 20.21	UDRP	8	MAY.09.22	SPA SUBMISSION	13	8
2	JUNE 30.21	ZONING	7	MAR.11.22	PLANNING RESUBMISSION	12	
1	JUNE 11.21	REVIEW	6	FEB. 22.22	FOUNDATION PERMIT	11	
							4

project:	THE WOODS	
 address:	KANATA AVE., OTTAWA	
 sheet name	SITE PLAN	

U/G LEVEL 2=

2ND FLR =

3RD FLR =

4TH FLR =

5TH FLR =

6TH FLR =

ROOF =

GROUND FLR =

2,934m<sup>2</sup> (31,577ft<sup>2</sup>)

5,020m<sup>2</sup> (54,035ft<sup>2</sup>)

5,019m<sup>2</sup> (54,021ft<sup>2</sup>)

5,019m<sup>2</sup> (54,021ft<sup>2</sup>)

5,013m<sup>2</sup> (53,963ft<sup>2</sup>)

5,013m<sup>2</sup> (53,963ft<sup>2</sup>)

5,013m<sup>2</sup> (53,963ft<sup>2</sup>)

project no.:

146m<sup>2</sup> (1,576ft<sup>2</sup>)

CITY OF OTTAWA ZONING BY-LAW 2008-250 MC5[2785] H(35) (MIXED-USE CENTRE ZONE PROPOSED MID-RISE MIXED-USE DEVELOPMENT

REQUIRED

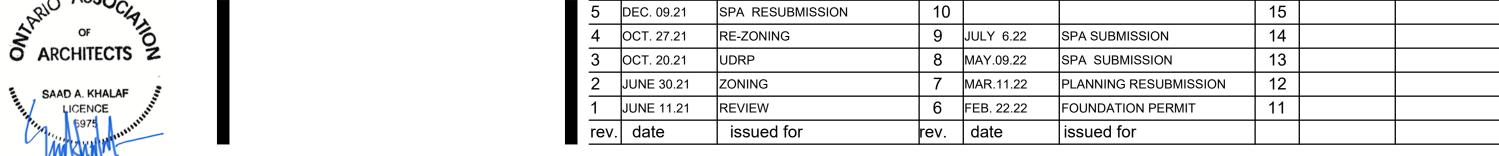
PROVIDED

ZONING PROVISION

MIXED-USE CENTRE ZONE PROVISIONS

PROGRESSIVE ARCHITECTS, LTD. 5255 COUNTY RD. 42, UNIT C, WINDSOR ON, N8N2M1 TEL: 519-256-1607

LL DRAWINGS, SPECIFICATIONS AND OTHER RELATED DOCUMENTS ARE HE COPYRIGHT PROPERTY OF THE ARCHITECT AND SHALL BE RETURNED RT IS FORBIDDEN WITHOUT THE WRITTEN PERMISSION OF THE EPORT ANY DISCREPANCIES TO THE ARCHITECT BEFORE PROCEEDING HIS DRAWING SHALL NOT BE USED FOR CONSTRUCTION UNLESS IT IS SSUED FOR CONSTRUCTION AND STAMPED BY THE ARCHITECT. DO NOT SCALE DRAWINGS. USE FIGURED DIMENSIONS ONLY.



sheet no.: A001

21-0044