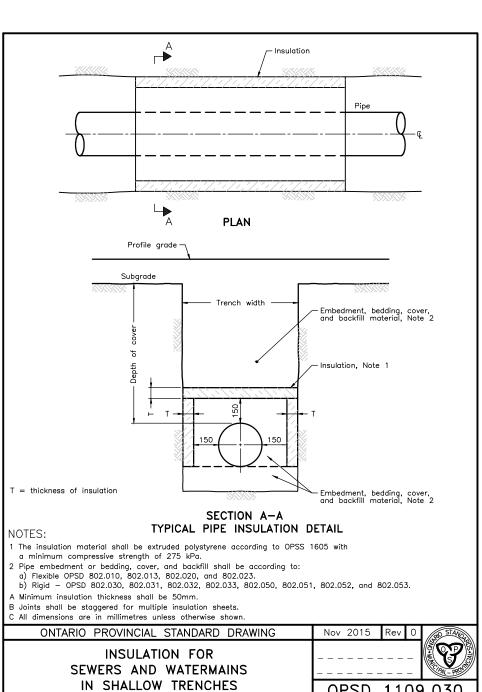


FRAME PLAN

76 305 305 29 76

SLOT DETAIL

SECTION B-B



SECTION C-C

SECTION E-E

| | -| | -- 25r

-19mm dia hinge pin, Typ

SECTION A-A

CAST IRON, SQUARE FRAME

WITH SQUARE FLAT GRATE FOR

MILL EXISTING

TACK COAT

ASPHALT SURFACE TO MIN. 50mm DEPTH

EXISTING HEAVY DUTY

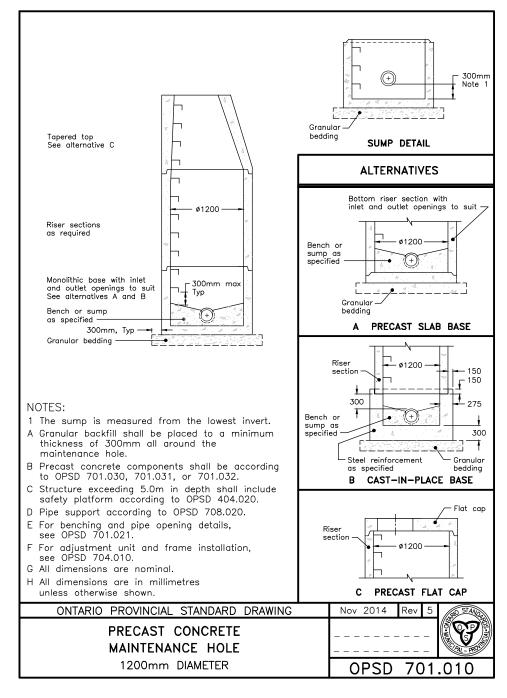
ASPHALT PROFILE

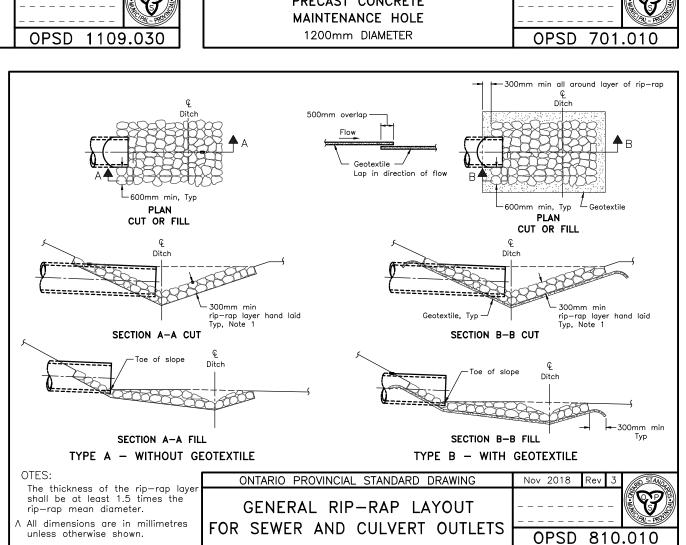
GRATE PLAN

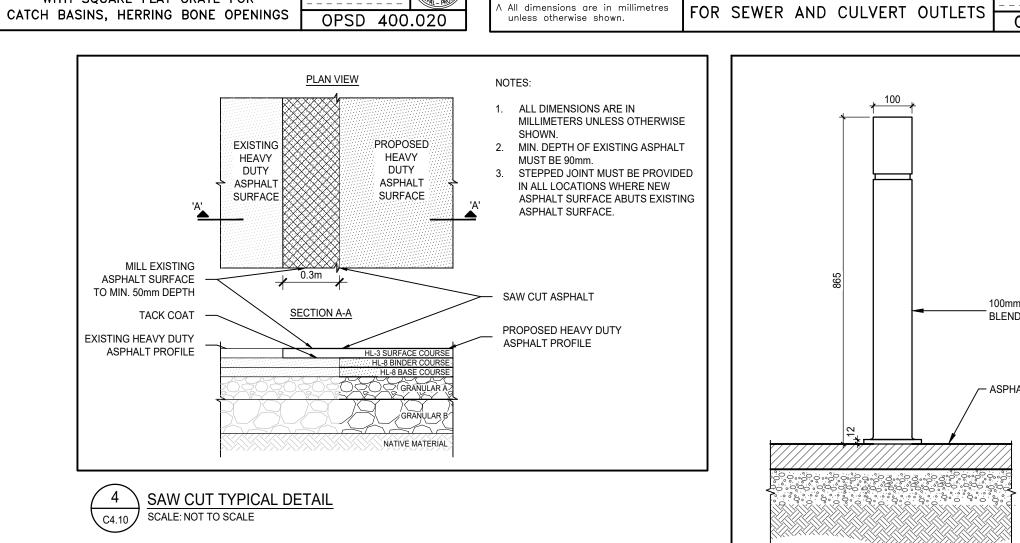
SECTION D-D

A This OPSD shall be read in conjunction with OPSD 610.010 and 610.020.

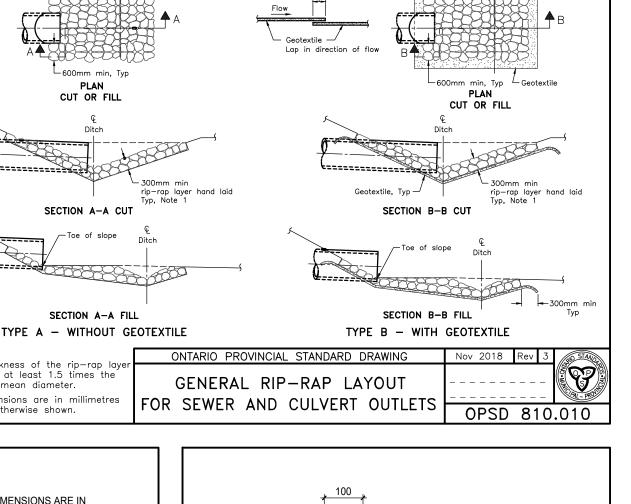
ONTARIO PROVINCIAL STANDARD DRAWING Nov 2013 Rev 2

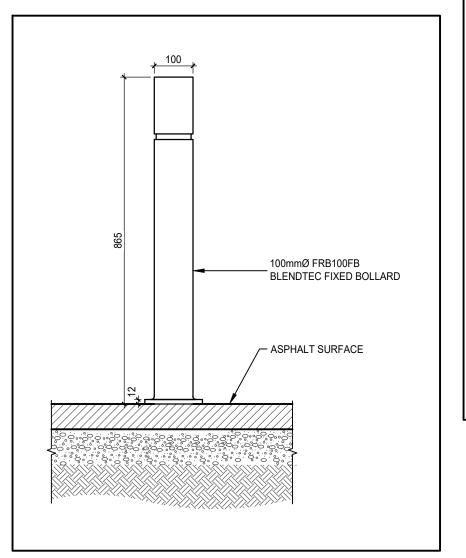




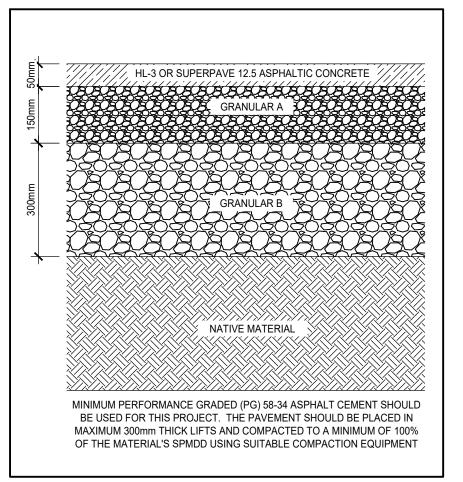




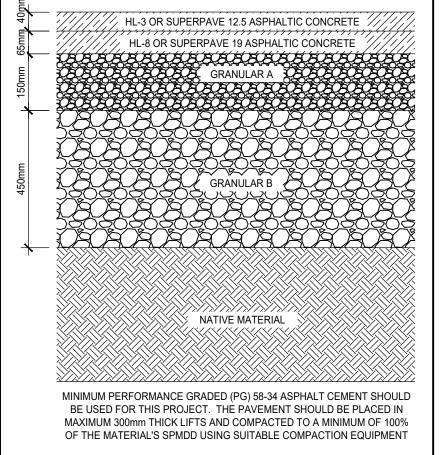




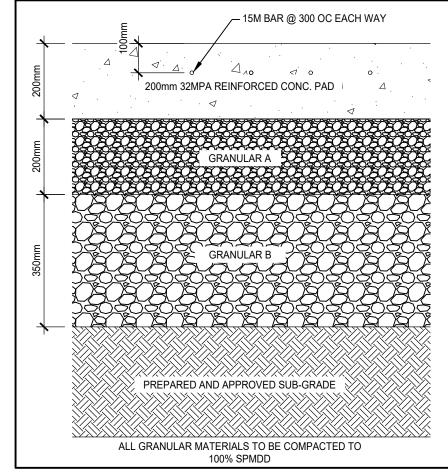




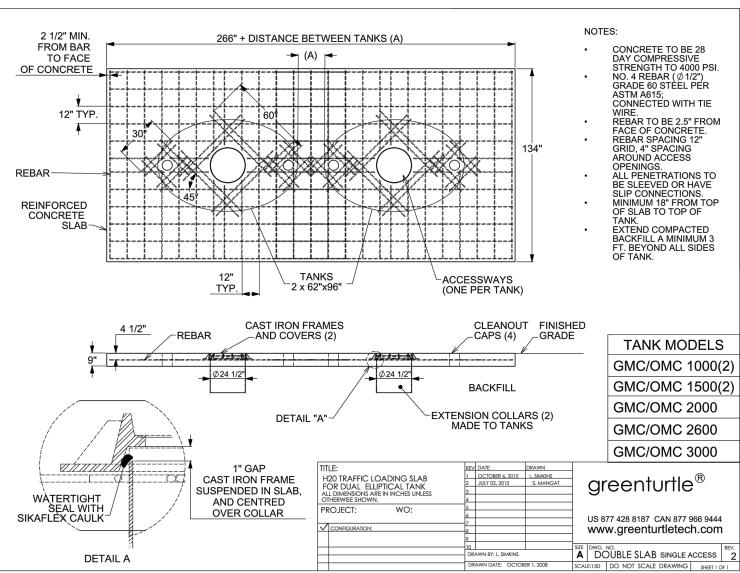


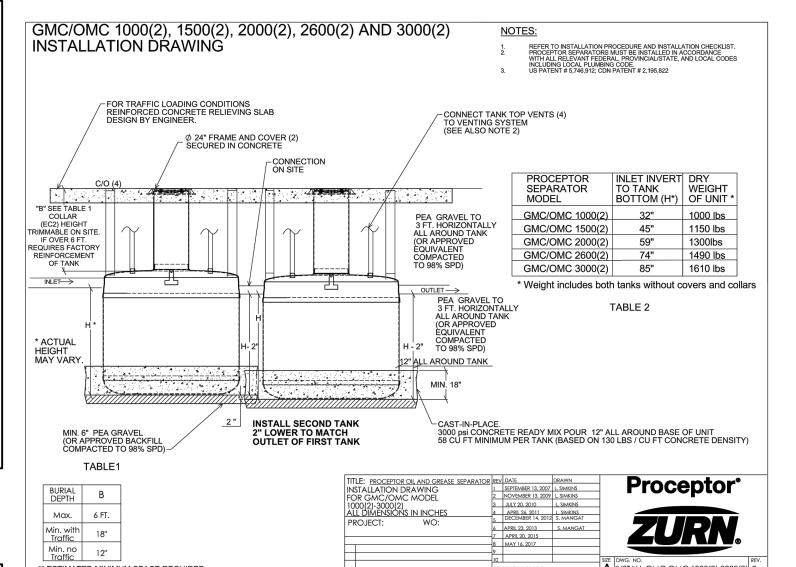


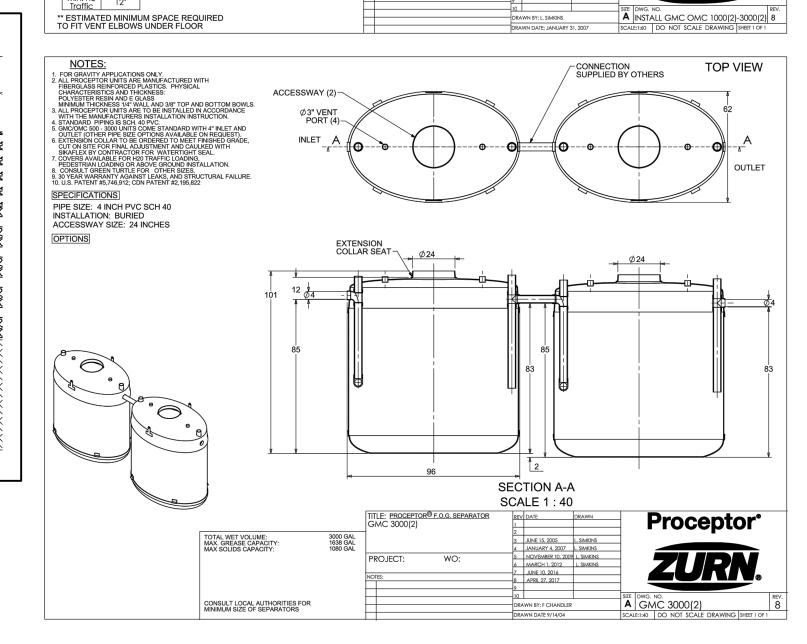
2 \ HEAVY-DUTY ASPHALT DETAIL

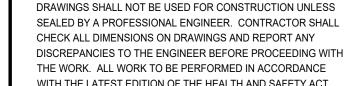


3 CONCRETE DETAIL C4.10 SCALE: NOT TO SCALE









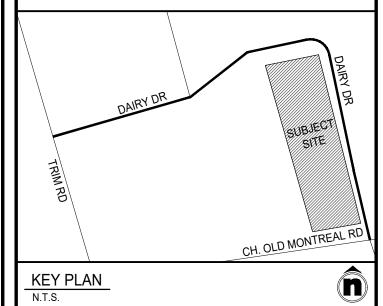
WITH THE LATEST EDITION OF THE HEALTH AND SAFETY ACT.			
No.	DATE	REVISION	BY
1	2021.09.10	ISSUED FOR SITE PLAN APPROVAL	GB
2	2022.08.24	ISSUED FOR OWNER'S REVIEW	AT
3	2022.09.07	ISSUED FOR SECOND SPA SUBMISSION	AT

LEGAL INFORMATION

LOT 29 CONCESSION 1 (OLD SURVEY) GEOGRAPHIC TOWNSHIP OF CUMBERLAND CITY OF OTTAWA FORMERLY IN THE CITY OF CUMBERLAND

DRAWING REFERENCES

- TOPOGRAPHICAL INFORMATION SHOWN ON THIS PLAN WAS COLLECTED BY MALLOT CREEK GROUP INC.
- LEGAL BOUNDARY INFORMATION SHOWN ON THIS PLAN WAS TAKEN FROM A PLAN PREPARED BY WEBSTER & SIMMONDS SURVEYING LTD., 2002, PLAN 4R-1795
- GEOTECHNICAL INFORMATION SHOWN ON THIS PLAN WAS TAKEN FROM A REPORT PREPARED BY PATERSON GROUP INC., DATED JUNE 28TH 2021, REPORT: PG5861-1
- INFORMATION RELATED TO THE EXISTING SERVICES ON DAIRY DRIVE WAS TAKEN FROM PLANS PREPARED BY ROBINSON CONSULTANTS FOR THE CITY OF OTTAWA, TITLED DAIRY DRIVE EXTENSION AND TRIM ROAD PARK & RIDE EXPANSION, GRADING AND DRAINAGE, DATED APRIL 26TH 2013, PROVIDED BY THE CITY OF OTTAWA.
- ARCHITECTURAL INFORMATION SHOWN ON THIS PLAN WAS TAKEN FROM PLANS PREPARED BY MALLOT CREEK GROUP
- EXISTING SERVICES FOR THE SITE WAS TAKEN FROM A PLAN PREPARED BY DAVID MCMANUS ENGINEERING LTD., TITLED SITE SERVICING AND GRADING PLAN, DATED MARCH 25TH
- LANDSCAPING PLANS PREPARED BY THAKAR ASSOCIATES DESIGN. TREE CONSERVATION REPORT PREPARED BY ARBORSPHERE





Mallot Creek Group inc.

294 Mill Street East, Suite 201 Elora, ON N0B 1S0 T: 519•846•1830 F: 519•846•1833 info@mallotcreek.com www.mallotcreek.com



APETITO HFS 1010 DAIRY DR OTTAWA, ON K4A 3N3

PROPOSED EXPANSIONS

DETAILS



CURRENT REVISION: