



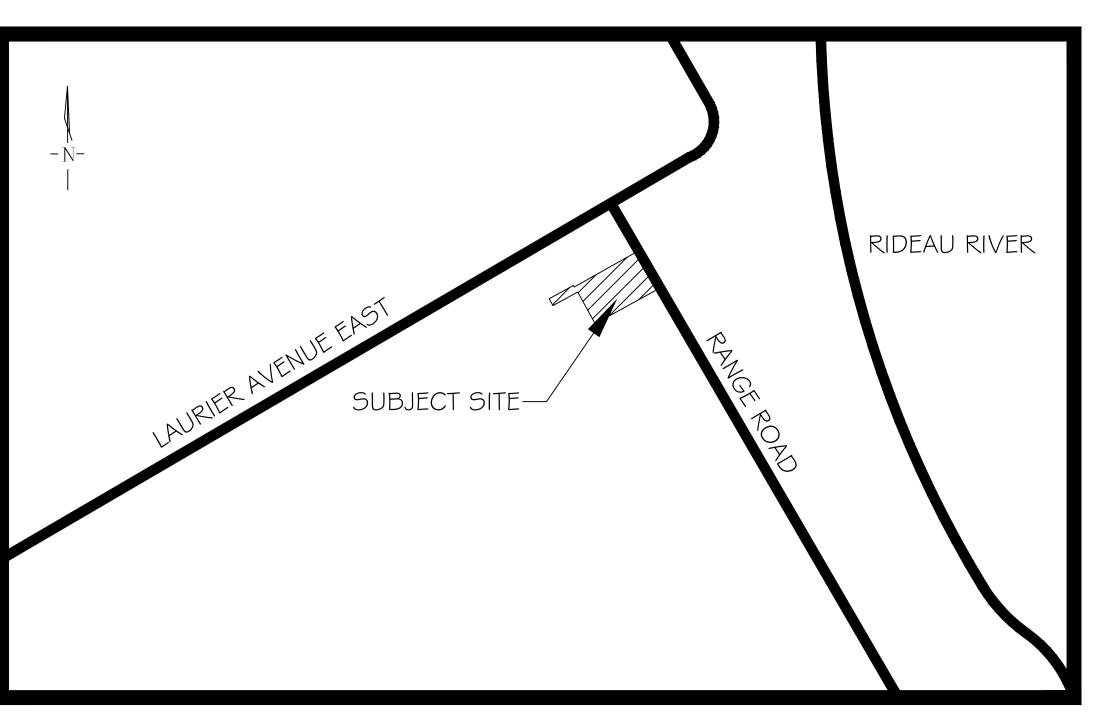
JMCD OTTAWA RANGE ROAD HOLDINGS INC. 81 PATTERMEAD CRESCENT OTTAWA, ON KIV OB9



# 4 RANGE ROAD, OTTAWA, ON MUNICIPAL FILE:

LANDMARK ENVIRONMENTAL GROUP LTD.

PROJECT NO. LA 473-20



KEY PLAN N.T.S.

MUNICIPALITY:

CITY OF OTTAWA I I O LAURIER AVENUE WEST, OTTAWA, ON KIPIJI

## DRAWING LIST:

- ARBORIST PLAN MAP I
- MAP 2 ARBORIST PLAN LP-1 OVERALL LANDSCAPE PLAN
- D-1 DETAILS
- D-2 DETAILS

# LANDSCAPE ARCHITECT:



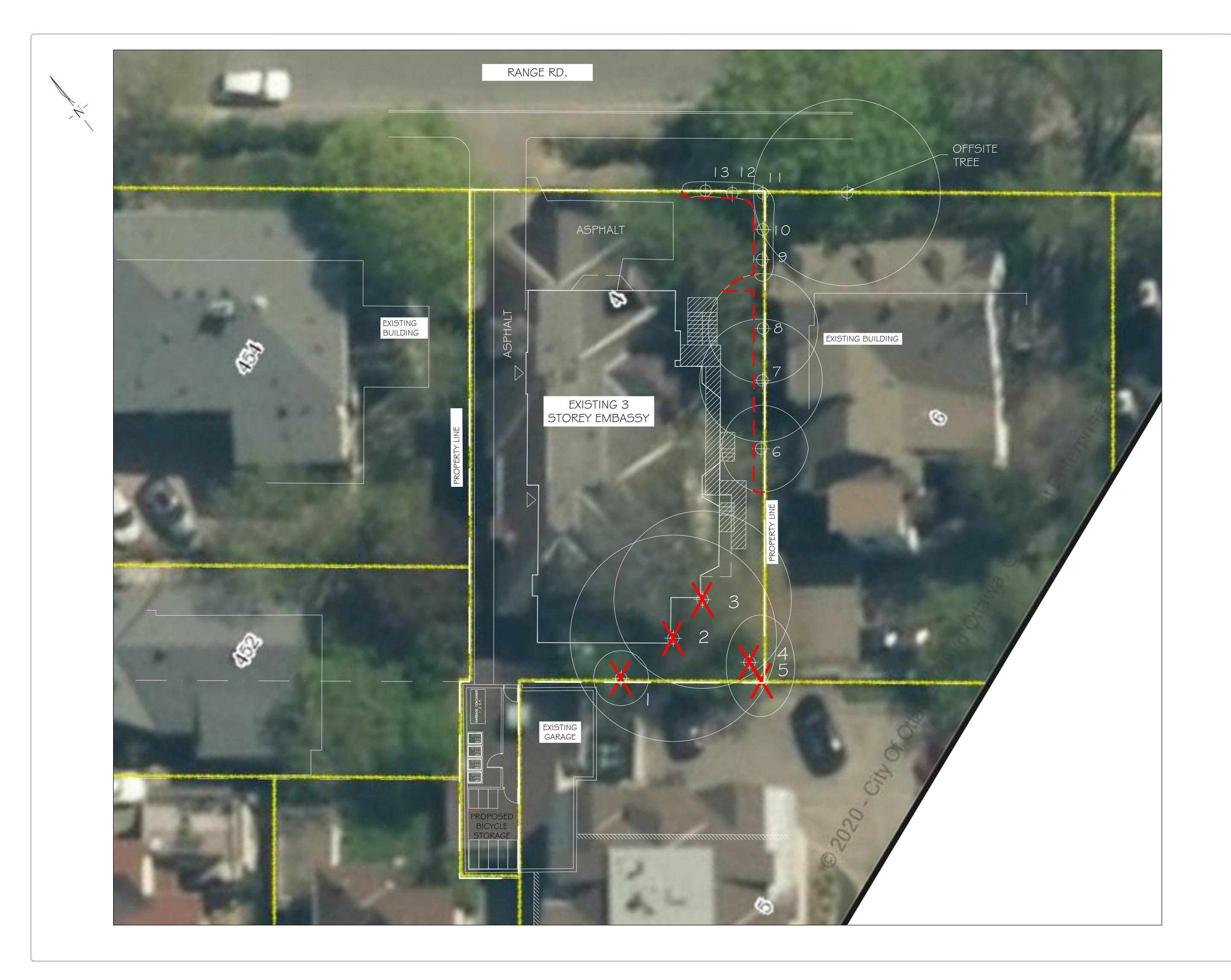
### LANDSCAPE ARCHITECTS & CONSULTING ARBORISTS

OFFICE: 705-796-1122

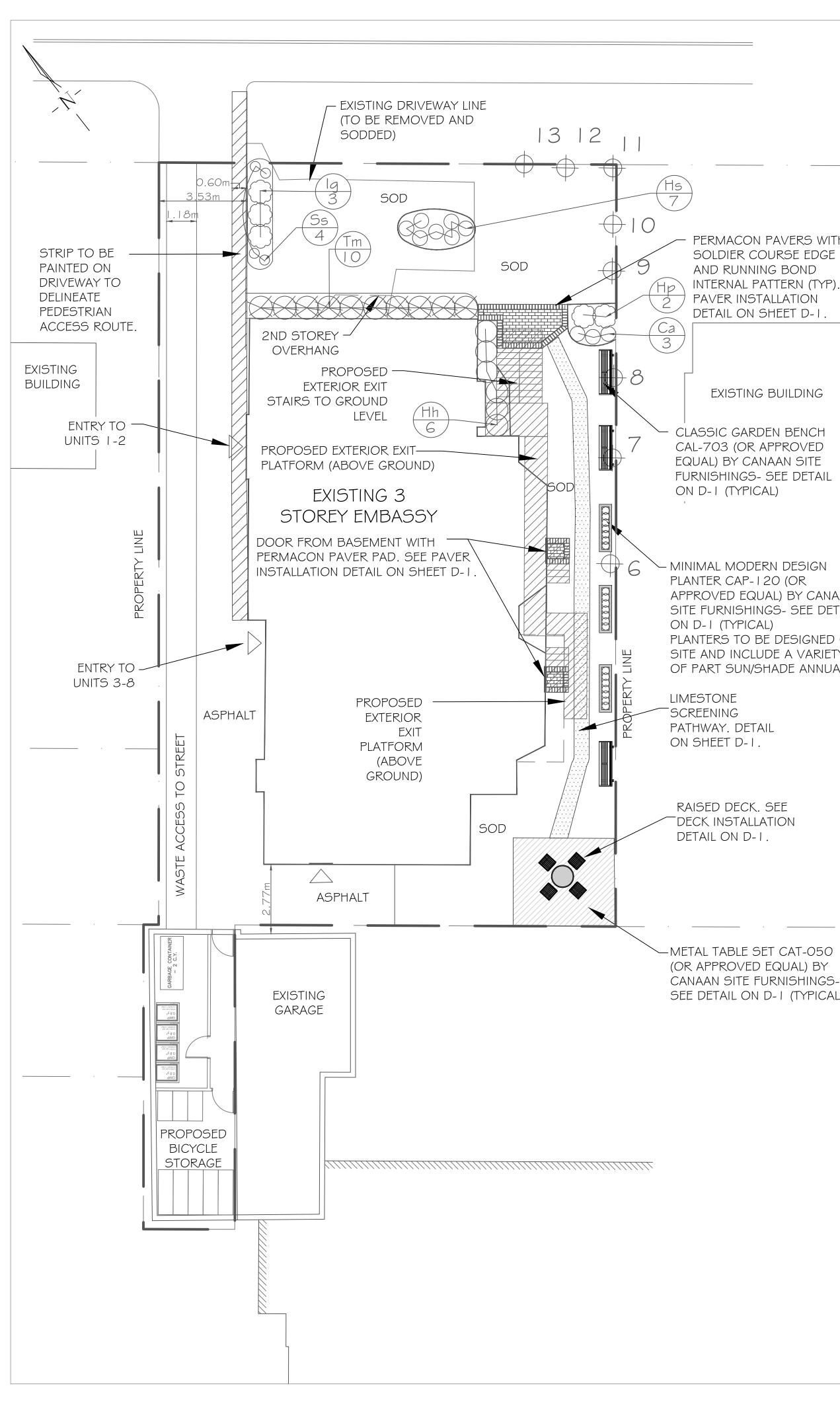
info@LEGroupLtd.com www.LEGroupLtd.com



-N-					
	RIDEAU RIVER				
LAURIER AVENUE EAST SUBJECT SI	TF PR				
I I I I I I I I I I I I I I I I I I I	re-				
GENERAL NOTES					
The Client and its contractors are responsib setbacks, elevations, grades, etc. prior to i					
The Contractor is to report any discrepancies prior to proceeding with the works to deter proposed works. The Landscape Architect	mine the impact and suitability of the				
adjustments on site.	Authority requirements and applicable codes				
where they have jurisdiction. All specifications and drawings are instrumer					
modified or reproduced without the express Environmental Group Ltd. or they will be con	sidered void. The said drawings are for Site				
The Landmark Environmental Group Ltd. is no	Plan approval only and may require additional detailing prior to tender and construction. The Landmark Environmental Group Ltd. is not liable for errors or omissions from the use				
of these drawings prior to approval, seal, si void.	~ 				
It is advised that the Contractor contact the commencement of the construction works to approved drawings.					
	I, Engineering, etcO. If there are any he appropriate base drawing information and				
report discrepancies on the Landscape Drav © Drawing set is protected under copywrite					
LEGEND					
$\left( \bigoplus^{2} \right)$ Tree Location v	vith Canopy				
NO DATE BY	REVISIONS				
STAMP	APPROVAL				
SON OF LANDE	CITY OF OTTAWA				
S Toster BE					
AUG 5 2020 /S					
ALINO SIGHT	NAME				
BASE PLAN PROVIDED B	NAME				
BASE PLAN PROVIDED BY (20-069 A00.02 SITEP	NAME DATE SIGNATURE Y SHEAN ARCHITECTS INC.				
BASE PLAN PROVIDED BY (20-069 A00.02 SITEP	NAME DATE SIGNATURE Y SHEAN ARCHITECTS INC. LAN) RECV'D JULY 30-20) LANDSCAPE ARCHITECTS CONSULTING ARBORISTS				
BASE PLAN PROVIDED BY (20-069 A00.02 SITEP	NAME DATE SIGNATURE Y SHEAN ARCHITECTS INC. LAN) RECV'D JULY 30-20) LANDSCAPE ARCHITECTS CONSULTING ARBORISTS OFFICE: 705-796-1122 info@LEGroupLtd.com				
BASE PLAN PROVIDED BY (20-069 A00.02 SITEP)	NAME DATE SIGNATURE Y SHEAN ARCHITECTS INC. LAND RECV'D JULY 30-20) LANDSCAPE ARCHITECTS CONSULTING ARBORISTS OFFICE: 705-796-1122				
BASE PLAN PROVIDED BY (20-0G9 A00.02 SITEP I LANDMARK ENVIRONMENTAL GROUP LTD	NAME DATE SIGNATURE Y SHEAN ARCHITECTS INC. LAND RECV'D JULY 30-20) LANDSCAPE ARCHITECTS CONSULTING ARBORISTS OFFICE: 705-796-1122 info@LEGroupLtd.com www.LEGroupLtd.com				
BASE PLAN PROVIDED BY (20-0G9 A00.02 SITEP I LANDMARK ENVIRONMENTAL GROUP LTD	NAME DATE SIGNATURE Y SHEAN ARCHITECTS INC. LAN) RECV'D JULY 30-20) LANDSCAPE ARCHITECTS CONSULTING ARBORISTS OFFICE: 705-796-1122 info@LEGroupLtd.com www.LEGroupLtd.com				
BASE PLAN PROVIDED BY (20-069 A00.02 SITEP I KANDMARK ENVIRONMENTAL GROUP LTD CLIENT: JMCD OTTAWA HOLDIN	NAME DATE SIGNATURE Y SHEAN ARCHITECTS INC. LAND RECV'D JULY 30-20) LANDSCAPE ARCHITECTS CONSULTING ARBORISTS OFFICE: 705-796-1122 info@LEGroupLtd.com www.LEGroupLtd.com WWW.LEGroupLtd.com				
BASE PLAN PROVIDED BY (20-069 A00.02 SITEP I KANDMARK ENVIRONMENTAL GROUP LTD CLIENT: JMCD OTTAWA HOLDIN PROJECT: 4 RANG	NAME DATE SIGNATURE Y SHEAN ARCHITECTS INC. LAND RECV'D JULY 30-20) LANDSCAPE ARCHITECTS CONSULTING ARBORISTS OFFICE: 705-796-1122 info@LEGroupLtd.com www.LEGroupLtd.com				
BASE PLAN PROVIDED BY (20-069 A00.02 SITEP I LANDMARK ENVIRONMENTAL GROUP LTD CLIENT: JMCD OTTAWA HOLDIN PROJECT: 4 RANG OTTAW	NAME DATE SIGNATURE Y SHEAN ARCHITECTS INC. LANDSCAPE ARCHITECTS CONSULTING ARBORISTS OFFICE: 705-796-1122 info@LEGroupLtd.com www.LEGroupLtd.com WWW.LEGroupLtd.com CANGE ROAD GS INC. E ROAD, VA, ON				
BASE PLAN PROVIDED BY (20-069 A00.02 SITEP I ENVIRONMENTAL GROUP LTD CLIENT: JMCD OTTAWA HOLDIN PROJECT: 4 RANG OTTAV DRAWING: ARBORI	NAME DATE SIGNATURE Y SHEAN ARCHITECTS INC. LANDSCAPE ARCHITECTS CONSULTING ARBORISTS OFFICE: 705-796-1122 info@LEGroupLtd.com www.LEGroupLtd.com WWW.LEGroupLtd.com GS INC. E ROAD, VA, ON ST PLAN				
BASE PLAN PROVIDED BY (20-069 A00.02 SITEP (20-069 A00.02 SITEP) I ENVIRONMENTAL GROUP LTD CLIENT: JMCD OTTAWA HOLDIN PROJECT: 4 RANG OTTAV DRAWING: SCALE BAR: <sup>2m</sup> 0	NAME DATE SIGNATURE Y SHEAN ARCHITECTS INC. LANDSCAPE ARCHITECTS CONSULTING ARBORISTS OFFICE: 705-796-1122 info@LEGroupLtd.com www.LEGroupLtd.com WWW.LEGroupLtd.com				
BASE PLAN PROVIDED BY (20-069 A00.02 SITEP I ENVIRONMENTAL GROUP LTD CLIENT: JMCD OTTAWA HOLDIN PROJECT: 4 RANG OTTAV DRAWING: ARBORI	NAME DATE SIGNATURE Y SHEAN ARCHITECTS INC. LANDSCAPE ARCHITECTS CONSULTING ARBORISTS OFFICE: 705-796-1122 info@LEGroupLtd.com www.LEGroupLtd.com WWW.LEGroupLtd.com GS INC. E ROAD, VA, ON ST PLAN				
BASE PLAN PROVIDED BY (20-069 A00.02 SITEP (20-069 A00.02 SITEP) (20-069 A00.02 SITEP) (	NAME DATE SIGNATURE Y SHEAN ARCHITECTS INC. LANDSCAPE ARCHITECTS CONSULTING ARBORISTS OFFICE: 705-796-1122 info@LEGroupLtd.com www.LEGroupLtd.com A RANGE ROAD GS INC. E ROAD, VA, ON ST PLAN 2 4 6				
BASE PLAN PROVIDED BY (20-069 A00.02 SITEP LANDMARK ENVIRONMENTAL GROUP LTD CLIENT: JMCD OTTAWA HOLDIN PROJECT: A RANG OTTAV DRAWING: ARBORI SCALE BAR: <sup>2m</sup> 0 Scale = 1:100 PROJECT NO.:	NAME DATE SIGNATURE Y SHEAN ARCHITECTS INC. LAND SCAPE ARCHITECTS CONSULTING ARBORISTS OFFICE: 705-796-1122 info@LEGroupLtd.com www.LEGroupLtd.com A RANGE ROAD GS INC. E ROAD, VA, ON ST PLAN 2 4 6 SCALE: I:IOO DATE:				
BASE PLAN PROVIDED BY (20-069 A00.02 SITEP LANDMARK ENVIRONMENTAL GROUP LTD CLIENT: JMCD OTTAWA HOLDIN PROJECT: A RANG OTTAV DRAWING: ARBORI SCALE BAR: 2m 0 Scale = 1:100 PROJECT NO.: LA 473-20	NAME DATE SIGNATURE Y SHEAN ARCHITECTS INC. LANDSCAPE ARCHITECTS CONSULTING ARBORISTS OFFICE: 705-796-1122 info@LEGroupLtd.com www.LEGroupLtd.com www.LEGroupLtd.com STPLAN 2 4 6 SCALE: JUNE 18, 2020				



KEY PLAN NTS				
-Ň- 	RIDEAU RIVER			
UNURIER AVENUE EAST SUBJECT S				
UNURER' SUBJECT S	ITTE			
GENERAL NOTES The Client and its contractors are responsi setbacks, elevations, grades, etc. prior to				
The Contractor is to report any discrepand prior to proceeding with the works to dete	cies in writing to the Landscape Architect ermine the impact and suitability of the			
adjustments on site.	will not be responsible for any unapproved Authority requirements and applicable codes			
Construction of the works must conform to Authority requirements and applicable codes where they have jurisdiction. All specifications and drawings are instruments of service and are the property and				
ownership of the Landmark Environmental Group Ltd. As such, the drawings shall not be modified or reproduced without the expressed written consent of Landmark Environmental Group Ltd. or they will be considered void. The said drawings are for Site Plan approval only and may require additional detailing prior to tender and construction.				
The Landmark Environmental Group Ltd. is n of these drawings prior to approval, seal, s void.	ot liable for errors or omissions from the use signature and date, and will be considered			
It is advised that the Contractor contact th commencement of the construction works t	ne Landscape Architect prior to so ensure that the Contractor has the latest			
approved drawings. The Landmark Environmental Group Ltd. is n drawing information (eq Survey, Architectur	ot responsible for the accuracy of the base			
	the appropriate base drawing information and wings to the Landscape Architect.			
LEGEND				
$\left( \bigoplus^{2} \right)^{2}$ Tree Location	with Canopy			
X Tree to be Rer	noved			
🗕 🗕 🗕 Tree Preservat	ion Fencing			
NO DATE BY	REVISIONS			
STAMP	APPROVAL			
The second secon	CITY OF OTTAWA NAME			
AUG 5 2020	DATE			
AND SLOP	SIGNATURE			
	BY SHEAN ARCHITECTS INC. PLAN) RECV'D JULY 30-20)			
	LANDSCAPE ARCHITECTS			
<b>LANDMARK</b> ENVIRONMENTAL GROUP LTD	CONSULTING ARBORISTS OFFICE: 705-796-1122			
	info@LEGroupLtd.com www.LEGroupLtd.com			
CLIENT: JMCD OTTAW	A RANGE ROAD			
	IGS INC.			
PROJECT: 4 RANG	GE ROAD,			
	WA, ON			
DRAWING: ARBOR	IST PLAN			
SCALE BAR: <sup>2m</sup> 0	2 4 6			
Scale = $1:100$	SCALE:			
PROJECT NO.: LA 473-20	· · · · · · · · · · · · · · · · · · ·			
	I:100			
MUNICIPAL FILE NO.:	I:IOO DATE:			
MUNICIPAL FILE NO.: DRAWN BY: CHECKED BY: E.F/ K.S J.H	I:100 DATE: June 18, 2020 DRAWING No.:			



# PERMACON PAVERS WITH SOLDIER COURSE EDGE

AND RUNNING BOND INTERNAL PATTERN (TYP). PAVER INSTALLATION DETAIL ON SHEET D-1.

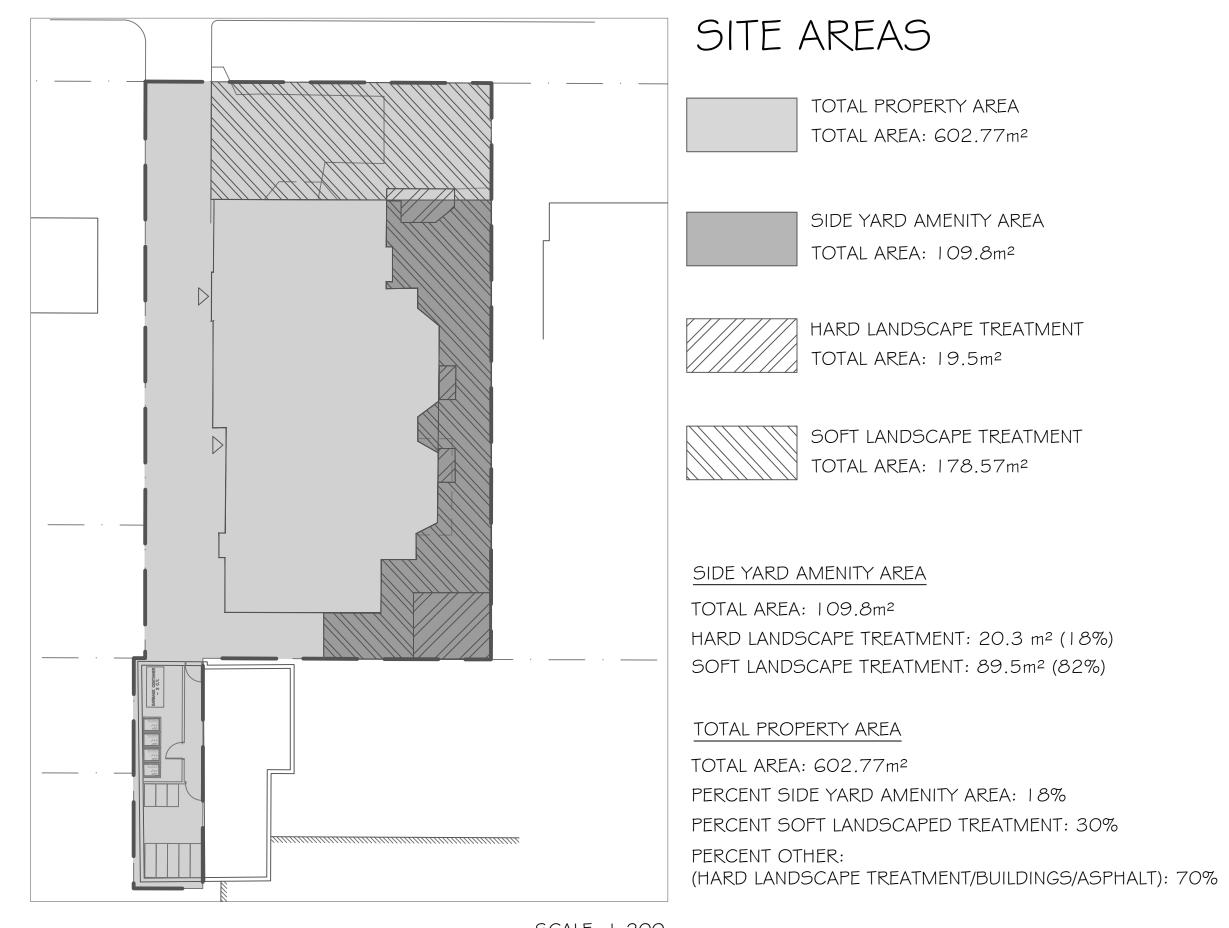
### EXISTING BUILDING

· CLASSIC GARDEN BENCH CAL-703 (OR APPROVED EQUAL) BY CANAAN SITE FURNISHINGS- SEE DETAIL

- MINIMAL MODERN DESIGN PLANTER CAP-120 (OR APPROVED EQUAL) BY CANAAN SITE FURNISHINGS- SEE DETAIL PLANTERS TO BE DESIGNED ON SITE AND INCLUDE A VARIETY OF PART SUN/SHADE ANNUALS


(OR APPROVED EQUAL) BY CANAAN SITE FURNISHINGS-SEE DETAIL ON D-1 (TYPICAL)

KEY	QTY	BOTANICAL NAME	COMMON NAME	SIZE/CONDITION
		SHRUBS		
Нр	2	Hydrangea panıculata 'ILVOBO'	Bobo Hydrangea	3 gal pot/60cm ht
lg	3	llex glabra 'Shamrock'	Shamrock Inkberry	3 gal pot/60cm ht
Tm	10	Taxus x media 'Densiformis'	Dense Spreading Yew	3 gal pot/60cm ht
		PERENNIALS		
Ca	3	Calamagrostis x acutiflora 'Karl Foerster'	Feather Reed Grass	I gal pot/30cm ht
Hs	7	Hemerocallis 'Stella de Oro'	Stella de Oro Daylıly	I gal pot/30cm ht
Hh	6	Hosta x 'Halcyon'	Halcyon Hosta	I gal pot/30cm ht
Ss	4	Sedum spectabile 'Neon'	Showy Stonecrop	I gal pot/30cm ht



SCALE 1:200

- N-	
E LET	RIDEAU RIVER
UNURER AVENUE FAST	DITE PROVIDENT
	$\backslash \backslash$
GENERAL NOTES The Client and its contractors are responsi setbacks, elevations, grades, etc. prior to	
The Contractor is to report any discrepand prior to proceeding with the works to dete	ermine the impact and suitability of the
adjustments on site.	a will not be responsible for any unapproved
where they have jurisdiction. All specifications and drawings are instrume	ents of service and are the property and
modified or reproduced without the express Environmental Group Ltd. or they will be co	roup Ltd. As such, the drawings shall not be used written consent of Landmark onsidered void. The said drawings are for Site nal detailing prior to tender and construction.
of these drawings prior to approval, seal, s void.	
It is advised that the Contractor contact the commencement of the construction works to approved drawings.	he Landscape Architect prior to to ensure that the Contractor has the latest
drawing information (eg Survey, Architectur discrepancies, the Contractor will refer to report discrepancies on the Landscape Dra	the appropriate base drawing information and awings to the Landscape Architect.
© Drawing set is protected under copywrit	~~.
2 Fuicting Tage to	he Retained
Existing Tree to	
Proposed Decia	luous Iree
Proposed Decid	luous Shrubs
Proposed Conife	erous Shrubs
Proposed Peren	inials
(Bc) Plant Kard	
Plant Key	
NO DATE BY	REVISIONS
NO DATE BY STAMP	REVISIONS
STAMP	APPROVAL CITY OF OTTAWA
	APPROVAL CITY OF OTTAWA NAME DATE
STAMP	APPROVAL CITY OF OTTAWA NAME DATE SIGNATURE
STAMP STAMP AUG 5 2020	APPROVAL CITY OF OTTAWA NAME DATE SIGNATURE SHEAN ARCHITECTS INC.
STAMP STAMP AUG 5 2020 BASE PLAN PROVIDED BY (20-069 A00.02 SITEPL	APPROVAL CITY OF OTTAWA NAME DATE SIGNATURE SHEAN ARCHITECTS INC.
STAMP STAMP AUG 5 2020 BASE PLAN PROVIDED BY (20-069 A00.02 SITEPL	APPROVAL CITY OF OTTAWA NAME DATE SIGNATURE SIGNATURE C SHEAN ARCHITECTS INC. AN) RECV'D JULY 30-20) LANDSCAPE ARCHITECTS CONSULTING ARBORISTS OFFICE: 705-796-1122
STAMP STAMP AUG 5 2020 BASE PLAN PROVIDED BY (20-069 A00.02 SITEPL	APPROVAL CITY OF OTTAWA NAME DATE SIGNATURE SIGNATURE SHEAN ARCHITECTS INC. AN) RECV'D JULY 30-20) LANDSCAPE ARCHITECTS CONSULTING ARBORISTS
STAMP STAMP STAMP STAMP STAMP AUG 5 2020 AUG 5 2020 AUG 5 2020 AUG 5 2020 STAMP AUG 5 2020 STAMP CLIENT:	APPROVAL CITY OF OTTAWA NAME DATE SIGNATURE SIGNATURE C SHEAN ARCHITECTS INC. AN) RECV'D JULY 30-20) LANDSCAPE ARCHITECTS CONSULTING ARBORISTS OFFICE: 705-796-1122 info@LEGroupLtd.com
STAMP STAMP STAMP STAMP STAMP AUG 5 2020 AUG 5 2020 AUG 5 2020 STAMP BASE PLAN PROVIDED BY (20-069 A00.02 SITEPL CLIENT: JMCD OTTAWA	APPROVAL CITY OF OTTAWA NAME DATE SIGNATURE SIGNATURE C SHEAN ARCHITECTS INC. AN) RECV'D JULY 30-20) LANDSCAPE ARCHITECTS CONSULTING ARBORISTS OFFICE: 705-796-1122 info@LEGroupLtd.com www.LEGroupLtd.com
STAMP STAMP AUG 5 2020 AUG 5 2020 BASE PLAN PROVIDED BY (20-069 A00.02 SITEPL CLIENT: JMCD OTTAWA HOLDIN	APPROVAL CITY OF OTTAWA NAME DATE JATE SIGNATURE SIGNATURE SIGNATURE SHEAN ARCHITECTS INC. AN) RECV'D JULY 30-20) LANDSCAPE ARCHITECTS CONSULTING ARBORISTS OFFICE: 705-796-1122 info@LEGroupLtd.com www.LEGroupLtd.com WWW.LEGROUPLtd.com
STAMP STAMP AUG 5 2020 AUG 5 2020 BASE PLAN PROVIDED BY (20-069 A00.02 SITEPL CLIENT: JMCD OTTAWA HOLDIN PROJECT: 4 RANG	APPROVAL CITY OF OTTAWA NAME DATE JATE SIGNATURE
STAMP ST	APPROVAL CITY OF OTTAWA NAME DATE JATE SIGNATURE SIGNATURE SIGNATURE CSHEAN ARCHITECTS INC. AN) RECVID JULY 30-20) LANDSCAPE ARCHITECTS CONSULTING ARBORISTS OFFICE: 705-796-1122 info@LEGroupLtd.com www.LEGroupLtd.com WWW.LEGroupLtd.com SE ROAD,
STAMP ST	APPROVAL CITY OF OTTAWA NAME DATE SIGNATURE SIGNATURE SHEAN ARCHITECTS INC. AN) RECVID JULY 30-20) LANDSCAPE ARCHITECTS CONSULTING ARBORISTS OFFICE: 705-796-1122 info@LEGroupLtd.com www.LEGroupLtd.com WWW.LEGroupLtd.com SE ROAD, WA, ON
STAMP STAMP BASE PLAN PROVIDED BY (20-069 A00.02 SITEPL CLIENT: JMCD OTTAWA HOLDIN PROJECT: A RANG OTTAM	APPROVAL CITY OF OTTAWA NAME DATE SIGNATURE SHEAN ARCHITECTS INC. AN) RECV'D JULY 30-20) LANDSCAPE ARCHITECTS OFFICE: 705-796-1122 info@LEGroupLtd.com www.LEGroupLtd.com WWW.LEGroupLtd.com A RANGE ROAD JGS INC. DE ROAD, WA, ON
STAMP STAMP STAMP BASE PLAN PROVIDED BY (20-069 A00.02 SITEPL CLIENT: JMCD OTTAWA HOLDIN PROJECT: 4 RANG OTTAM DRAWING: CALE BAR: 2m 0 Scale = 1:100 PROJECT NO.: LA 473-20	APPROVAL CITY OF OTTAWA NAME DATE DATE SIGNATURE SIGNATURE CONSULTING ARBORISTS OFFICE: 705-796-1122 info@LEGroupLtd.com www.LEGroupLtd.com WWW.LEGroupLtd.com CONSULTING ARBORISTS OFFICE: 705-796-1122 DFFICE: 705-796-1126 DFFICE: 705-796-1126 DFFIC
STAMP STAMP STAMP BASE PLAN PROVIDED BY (20-0G9 A00.02 SITEPL CLIENT: JMCD OTTAWA HOLDIN PROJECT: 4 RANG OTTAM DRAWING: CLIE BAR: 2m 0 Scale = 1:100 PROJECT NO.:	APPROVAL CITY OF OTTAWA NAME DATE DATE SIGNATURE SIGNATURE CSHEAN ARCHITECTS INC. AN) RECVID JULY 30-20) LANDSCAPE ARCHITECTS CONSULTING ARBORISTS OFFICE: 705-796-1122 info@LEGroupLtd.com www.LEGroupLtd.com WWW.LEGroupLtd.com CONSULTING ARBORISTS OFFICE: 705-796-1122 DEGROAD, A RANGE ROAD JGS INC. DE ROAD, WA, ON ANDSCAPE PLAN 2 4 6 SCALE:
STAMP STAMP STAMP BASE PLAN PROVIDED BY (20-069 A00.02 SITEPL CLIENT: JMCD OTTAWA HOLDIN PROJECT: 4 RANG OTTAM DRAWING: CALE BAR: 2m 0 Scale = 1:100 PROJECT NO.: LA 473-20	APPROVAL CITY OF OTTAWA NAME DATE DATE SIGNATURE SIGNATURE CSHEAN ARCHITECTS INC. AN) RECVID JULY 30-20) LANDSCAPE ARCHITECTS CONSULTING ARBORISTS OFFICE: 705-796-1122 info@LEGroupLtd.com www.LEGroupLtd.com WWW.LEGroupLtd.com WWW.LEGROUPLT.com A RANGE ROAD JGS INC. CE ROAD, WA, ON ANDSCAPE PLAN 2 4 6 SCALE: I:IOO DATE: JUNE I 8, 2020 DRAWING No.:



4. All plant material and operations shall meet or exceed current horticultural standards of the Canadian Nursery Landscape Association. All plant material to be No. 1 Grade Nursery Stock. All unsatisfactory stock including field grown will be refused on site.

5. The Landscape Architect reserves the right to reject any material, plantings and sod prior to or after installation which does not conform to approved specifications in accordance with approved details. The Contractor will be asked to remove any unapproved material which does not conform to specifications unless there is prior written agreement with the Landscape Architect.

6. Trees and shrubs shall have an uncut, strong central leader, be sound, healthy, vigorous, well-branched, densely foliated, free of disease, insects and have well-developed root systems. 7. Where applicable, sod to be Canada No. 1 Nursery Sod, meeting Ontario Sod Growers Association Standards. All Areas to receive 100mm minimum depth of topsoil under sod unless otherwise indicated. See Drawings and Specifications for areas to be mulched.

after two mowings.

II. Unwrap or do not wrap tree trunks. Stake trees in accordance with required specifications. 12. Provide sufficient rodent protection on all new planting so as to deter bark or shoot damage by rodents. Significant rodent damage, as determined by the Landscape Architect will require plant replacement.



			K	EY PLAN NTS		
"L" META BRICK F STONE 25mm ( STONED 150mm EXTEND	D GRADE AL STRIP WITH DUST SWEPT I ") SAND OR DUST SETTING (6") AGGREGA I 50mm (6") ED SUBGRAD	SAND OR JOINT BED ATE BASE	T S P P a C W	etbacks, elevations, grades The Contractor is to report a prior to proceeding with the proposed works. The Landso adjustments on site. Construction of the works mu where they have jurisdiction. All specifications and drawing	ES s are responsible , etc. prior to ir any discrepancie works to deterr cape Architect v ust conform to A ust conform to A	e for all utility locates and confirming all estallation of the constructed works. It is in writing to the Landscape Architect mine the impact and suitability of the vill not be responsible for any unapproved withority requirements and applicable codes to of service and are the property and up Ltd. As such, the drawings shall not be
PAVER INSTALLATION DETAIL	aprd: J.H. drawn: J.R.	DATE: JULY 30, '20 SCALE: N.T.S.	r E P T c v It	nodified or reproduced with Invironmental Group Ltd. or t Plan approval only and may re The Landmark Environmental ( of these drawings prior to ap roid. t is advised that the Contrac	but the expression they will be cons equire additional Group Ltd. is no oproval, seal, sig ottor contact the	ed written consent of Landmark indered void. The said drawings are for Site detailing prior to tender and construction. It liable for errors or omissions from the use gnature and date, and will be considered Landscape Architect prior to
SCREENII LANDSCA 150mm D AGGREGA 2 LAYERS AFTER PL 4.8mm X L-SHAPEL RESTRAIN LANDSCA 30cm (12 STAKES 0	APE FABRIC EPTH GRANUI ATE BASE. INS ROLL AND S ACED 89mm ( <sup>3</sup> / <sub>16</sub> " X 3 0 ALUMINUM NT APE FABRIC 2") ALUMINUM ON EDGING TED SUBGRA	LAR 'A' STALL IN TABILIZE 3 <sup>1</sup> / <sub>2</sub> ") PAVING	a T c c n (@	approved drawings. The Landmark Environmental ( drawing information (eg Surve discrepancies, the Contracto	Group Ltd. is no ey, Architectural ir will refer to th Landscape Draw	ensure that the Contractor has the latest t responsible for the accuracy of the base , Engineering, etcO. If there are any e appropriate base drawing information and ings to the Landscape Architect.
RIOR TO EENINGS FINES MESTONE SCREENING PATHWAY	APR'D: J.H.	DATE: JULY 30, '20				
BEAMS G"XG" PR POSTS 2"X I O" F JOISTS PRESSU BOARDS	PRESSURE TREA RESSURE TREA RESSURE TREA RE TREATED E CONCRETE FO	ATED EATED DECK		O DATE BY STAMP	SCAPE ARCHI	REVISIONS APPROVAL CITY OF OTTAWA NAME DATE SIGNATURE
ARE APPR TREATED 2. CONCR	AM IST	. PRESSURE EN. S TO	P	roject: 4	RK OTTAWA IOLDING RANGI OTTAW	ANDSCAPE ARCHITECTS CONSULTING ARBORISTS OFFICE: 705-796-1122 info@LEGroupLtd.com www.LEGroupLtd.com CRANGE ROAD GS INC. E ROAD, /A, ON
DECK INSTALLATION DETAIL	apr:D: J.H. drawn: K.S	DATE: JULY 30, '20 SCALE: N.T.S.	F	PROJECT NO.:		SCALE: N.T.S
				LA 473-20 JUNICIPAL FILE NO	.:	N.1.5 DATE: June 18, 2020

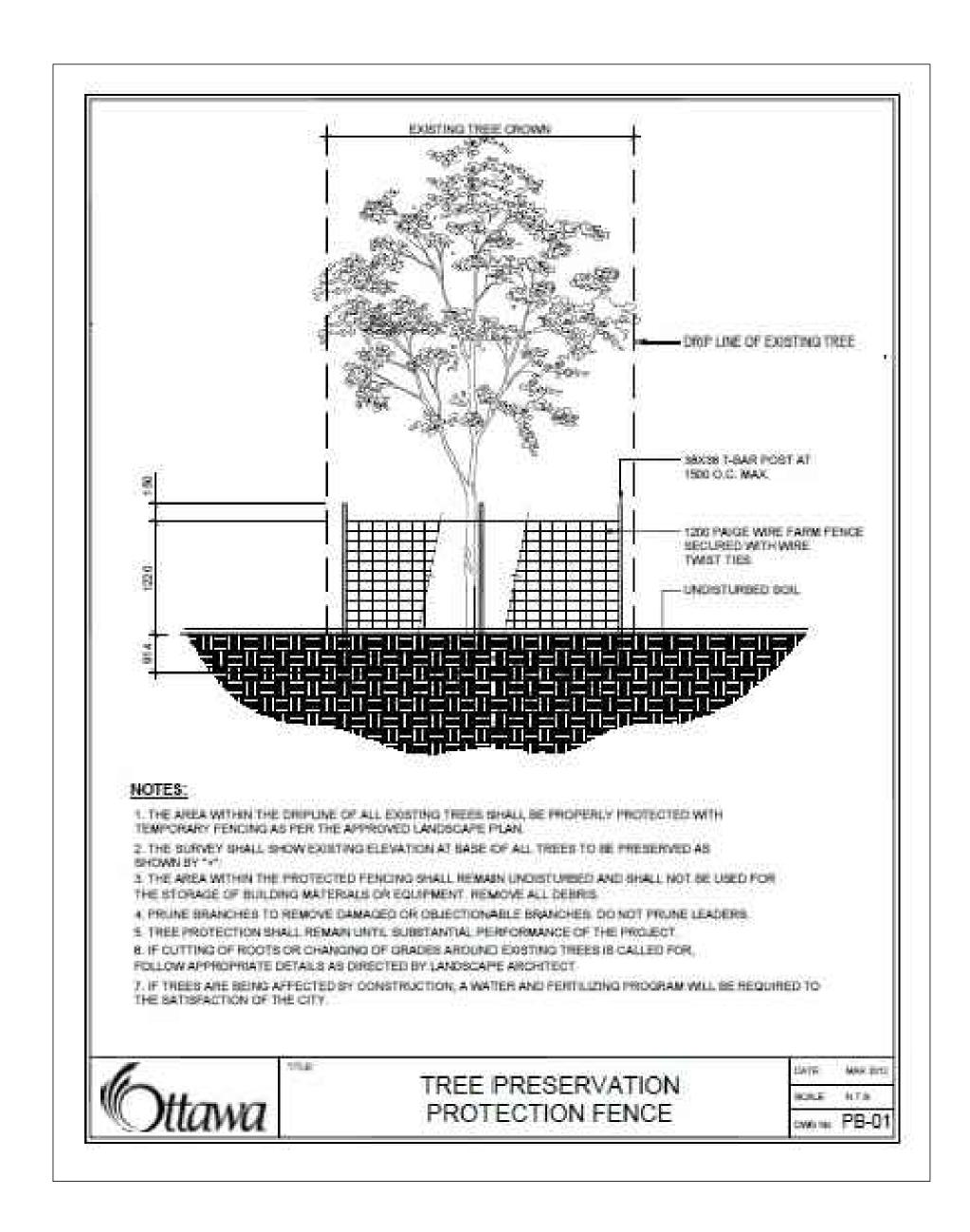
DRAWN BY: CHECKED BY: DRAWING No .:

J.H

D-1

E.F/ K.S

LANDMARK



### TREE PRESERVATION NOTES

I. THE INTENT OF THE TREE PRESERVATION PLAN IS TO PROVIDE PROTECTION AND PRESERVATION FOR EXISTING TREES ON THE SUBJECT PROPERTY. THEREFORE, ALL TREES ARE TO BE PRESERVED UNLESS OTHERWISE INDICATED IN THE PLAN OR THE ARBORIST'S REPORT. CONTACT THE LANDSCAPE ARCHITECT TO CONFIRM THE REMOVAL/RETENTION STATUS OF ANY TREES ON SITE, PRIOR TO CLEARING AND GRUBBING. THE OWNER WILL TAKE EVERY PRECAUTION TO PROTECT AND PRESERVE THE TREES APPROVED TO BE RETAINED IN ACCORDANCE WITH THE APPROVED PLANS.

2. PRIOR TO THE COMMENCEMENT OF ANY CLEARING, GRUBBING OR CONSTRUCTION WORKS, THE REQUIRED HOARDING WILL BE ERECTED 5M OUTSIDE OF THE OUTERMOST DRIPLINE OF ANY TREE TO BE RETAINED, IN ACCORDANCE WITH THE HOARDING DETAIL, AND TO THE SATISFACTION OF THE LANDSCAPE ARCHITECT. ERECTION OF ANY PROTECTION FENCING LESS THAN 5M SHALL BE UNDER THE DIRECTION OF THE LANDSCAPE ARCHITECT.

3. IT IS THE RESPONSIBILITY OF THE CONTRACTOR TO ERECT AND MAINTAIN ALL HOARDING AS PER THE APPROVED DETAIL, PRESERVATION NOTES AND LOCATIONS SHOWN ON THE DRAWINGS.

4.NO STORAGE OF EQUIPMENT OR VEHICLES, NOR ANY STOCKPILING OF MATERIAL IS TO OCCUR WITHIN THE AREA OF PRESERVATION/PROTECTION. TREES SLATED FOR PROTECTION WILL NOT BE USED FOR RIGGING OR WRAPPING. THE PROTECTION/PRESERVATION AREA SHALL NOT BE USED TO EMPTY CONTAMINANTS, REFUELING OR REPAIR OF VEHICLES OR EQUIPMENT.

5. TREES LOCATED ON THE IMMEDIATE EDGE OF THE CONSTRUCTION WORKS ARE TO BE PRUNED IN THE INTEREST OF SAFETY, IN ACCORDANCE WITH APPROVED ARBORICULTURAL PRACTICES.

6. TREE LOCATIONS ARE APPROXIMATE AND THEREFORE VERIFICATION ON SITE IS REQUIRED.

7. SHOULD A TREE REQUIRED TO BE PROTECTED BECOME DAMAGED OR REMOVED WITHOUT WRITTEN PERMISSION OF THE CITY OF OTTAWA OR THE LANDSCAPE ARCHITECT, THE CONTRACTOR OR OWNER WILL BE RESPONSIBLE FOR REPLACEMENT OF THE TREE OF EQUAL CALIPER AND ACCEPTABLE TREE SPECIES AT THE DISCRETION AND SATISFACTION OF THE LANDSCAPE ARCHITECT.

8. THE WORK COMPLETED BY THE CONTRACTOR WILL NOT CAUSE OR EXACERBATE FLOODING CONDITIONS OR CAUSE SEDIMENT BUILDUP OVER THE ROOTZONE OF PROTECTED TREES. NO GRADING SHALL TAKE PLACE WITHIN THE TREE PRESERVATION AREA UNLESS OTHERWISE APPROVED BY THE LANDSCAPE ARCHITECT.

9. ANY REQUIRED LIMB TRIMMING SHALL BE UNDER THE DIRECT SUPERVISION OF THE LANDSCAPE ARCHITECT OR A QUALIFIED ARBORIST.

IO. PRESERVATION FENCING TO BE INSTALLED IN ACCORDANCE WITH THE APPROVED DETAIL. FILTER FABRIC TO BE INSTALLED IN CONJUNCTION WITH THE APPROVED ENGINEERING DRAWINGS.

I I. HOARDING/TREE PRESERVATION MAY BE COMPLETED IN CONJUNCTION WITH SEDIMENTATION CONTROL.



