

PROPOSED PLANT LIST (REY)						
KEY	QTY.	BOTANICAL NAME	COMMON NAME	SIZE	CONDITION	REMARKS
DW PG SB	1 1 1	Cornus sericea Hydrangea paniculata 'PeeGee' Amelanchier canadensis	Red Osier Dogwood PeeGee Hydrangea Serviceberry	800mm Ht. 5 gallon pot 60mm ø	Potted Potted B&B	Single Leader

## **GENERAL NOTES:**

1. It is the responsibility of the appropriate contractor or official to report any errors, omissions or discrepancies on this plan with actual site conditions to the Landscape Architect before proceeding with construction.

2. The contractor is to notify all utility companies and authorities prior to any excavation and ascertain locations of underground services.

3. The contractor is to reinstate all areas and items damaged as a result of construction activity.

5. The contractor is to maintain a positive surface run-off throughout the entire construction period.

6. The Landscape Architect is not responsible for subsurface conditions.

4. The contractor is to comply with all pertinent codes and by-laws.

7. The contractor is to identify all existing trees to remain on site with the Landscape Architect prior to construction.

8. The contractor is to stake the proposed location of all plant material in conjunction with the Landscape Architect prior to excavation.

9. Minimum distances for selected deciduous trees are as follows: Building Foundations 7.5m

Sidewalks 1.5m Public Streets 2.5m

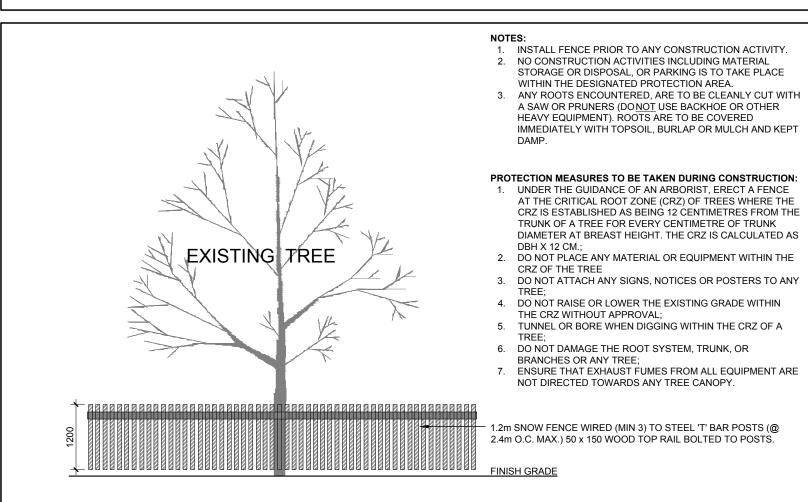
Underground Infrastructure 2.0m

10. All trees within 1m of underground utility trenches are to be excavated by hand.

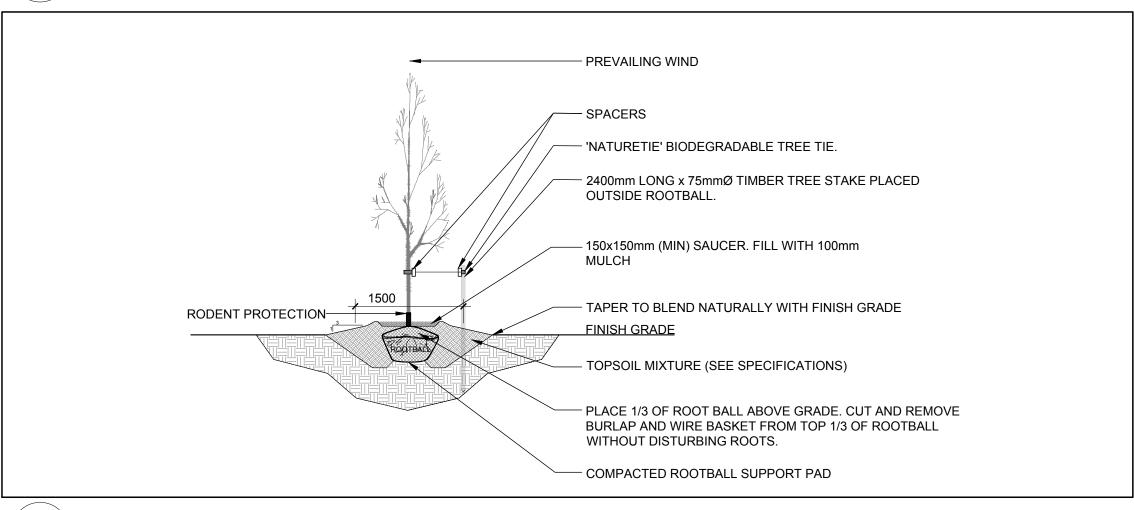
11. Remove all protective wrapping from tree trunks after installation.

12. Staking of trees shall only be performed if necessary.

13. Ensure that mulch is pulled back a min. distance of 75mm from base of tree trunk.



TREE PROTECTION FENCE L.1 / SCALE: NTS



DECIDUOUS TREE PLANTING

L.1 SCALE: NTS



CONSULTANTS



SURVEYORS:



EXISTING TREE TO REMAIN



**\* \* \* \* \*** 

EXISTING TREE TO BE REMOVED

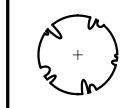
TREE PROTECTION FENCE

PROPOSED SOD

PROPOSED RIVERSTONE MULCH

PROPOSED PRECAST CONCRETE **PAVERS** 

PROPOSED PLANTS AT OWNER'S



PROPOSED PLANT

REVISED PER NEW CIVIL DRAWING 03/03/2020 ML J REVISED PER NEW SITE PLAN 12/20/2019 ML REVISED PER CITY COMMENTS 10/18/2019 ML ISSUED FOR SITE PLAN CONTROL 07/22/2019 ML Date DR C

JAMES B. LENNOX & ASSOCIATES INC. LANDSCAPE ARCHITECTS 3332 CARLING AVE. OTTAWA, ONTARIO Tel. (613) 722-5168 Fax. 1(866) 343-3942

PROPOSED THREE STOREY LOW-RISE APARTMENT

58 FLORENCE STREET, OTTAWA ON

TREE CONSERVATION REPORT & LANDSCAPE PLAN

SCALE AS SHOWN START DATE APRIL 2019

PROJECT NO.

19MIS1945 DRAWING NO.