

# **EXISTING VEGETATION SCHEDULE**

PLANT BOTANICAL NAME / COMMON

B14 Juglans cinerea / Butternut

TREE ASSESSMENT CONDUCTED APRIL 20, 2016, June 22,2017 (Butternut trees) and AUGUST 9, 2019

REMARKS

Category 2; Twig dieback; 80% Live Crown

Besserer Park; Located within 50m from property;

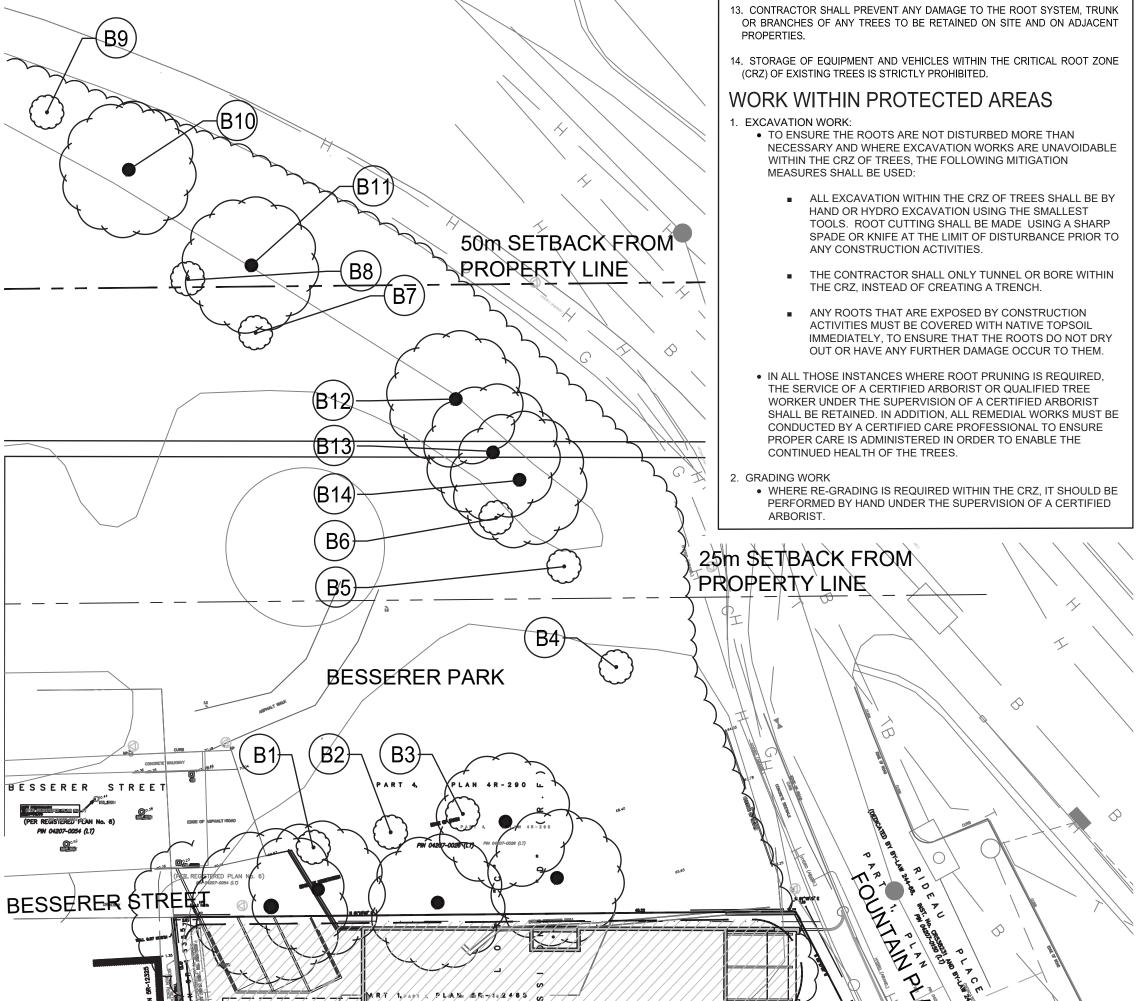
Category 1; Twig dieback; Heavily cankered; 80% Live

BUTTERNUT TREES IN BESSERER PARK

PLANT ID	REMARKS	
Acer negundo / Manitoba maple	Invasive species. Branches have tendency to lean and break easily.	Moderate to Poor
Acer platanoides / Norway maple	Invasive species. Tolerant to poor soils, compaction and pollution. Once established, Norway maples form a dense forest canopy that shades out other species. The seedlings, which are shade tolerant, can form a thick mat on the forest floor that will further limit regeneration of other species.	High
Rhamnus spp. / Buckthorn	Invasive species.	Not recommended
Ulmus americana / American elm	Tolerant to some fill. Root system is tolerant of excavation works. Sensitive to Dutch elm disease.	Moderate to Poor

טו	IVAIVIL	(cm)	CONDITION	
1	Acer negundo / Manitoba Maple - 45% Acer platanoides / Norway Maple - 45% Rhamnus cathartica / Buckthorn - 7.5% Ulmus americana / American Elm - 2.5%	15-40	Good to Poor	GROUPING; Trees located closer to Fountain Place are generally in good health condition with stressed and damaged trees being at the back of the property near 612 Besserrer Street; GROUPING TO BE REMOVED
2	Acer negundo / Manitoba Maple	50	Fair to Poor	Tree is located on or close to the property line; TO BE REMOVED
3	Ulmus americana / American Elm	40	Good	Growing on hill; TO BE REMOVED
4	Acer negundo / Manitoba Maple	60	Fair	Canopy extends over Besserer Street and Besserer Park; Tree is located in Besserer Park; Tree growing on a hill; TO BE REMOVED
5	Acer negundo / Manitoba Maple	50	Fair	Tree in Besserer Park; TO BE REMOVED
6	Acer negundo / Manitoba Maple	35	Fair	Tree in Besserer Park; growing on a hill; TO BE REMOVED
7	Acer negundo / Manitoba Maple	50	Fair	Tree in Besserer Park; TO BE REMOVED
8	Ulmus americana / American Elm	20	Good	Tree in Besserer Park; growing on a hill; TO BE REMOVED
9	Acer negundo / Manitoba Maple	50	Fair	Tree in Besserer Park; growing on a hill; TO BE REMOVED
10	Acer platanoides / Norway Maple	20	Good	Tree on property line; growing on a hill; TO BE REMOVED
11	Acer platanoides / Norway Maple	20	Good	Growing on hill; TO BE REMOVED
12	Acer negundo / Manitoba Maple	60	Fair	Tree in Besserer Park; TO BE PROTECTED
13	Acer platanoides / Norway Maple	20	Good	Tree in Besserer Park; Adjacent to existing stone wall; TO BE REMOVED
14	Acer platanoides / Norway Maple	15	Good	Tree in Besserer Park; TO BE REMOVED
15	Acer platanoides / Norway Maple	20	Good	Tree in Besserer Park; Adjacent on/in existing stone wall; TO BE REMOVED
16	Acer platanoides / Norway Maple	25	Good	Tree in Besserer Park; Adjacent on/in existing stone wall; TO BE REMOVED
17	Acer platanoides / Norway Maple	25	Good	Tree in Besserer Park; Adjacent on/in existing stone wall; TO BE REMOVED
18	Acer platanoides / Norway Maple	25	Good	Tree in Besserer Park; Adjacent on/in existing stone wall; TO BE REMOVED
19	Acer negundo / Manitoba Maple	50	Fair	250 Fountain Place; TO BE PROTECTED
20	Acer negundo / Manitoba Maple	35	Fair	250 Fountain Place; TO BE PROTECTED
21	Acer negundo / Manitoba Maple	20	Good	250 Fountain Place; TO BE PROTECTED
B1 to B9	Juglans cinerea / Butternut	n/a	Dead to Poor	Besserer Park; Planted saplings
B10	Juglans cinerea / Butternut	6	Fair	Besserer Park; Located more than 50m from property; Category 1; Twig and branch dieback; 70% Live Crown
B11	Juglans cinerea / Butternut	3	Fair	Besserer Park; Located more than 50m from property; Category 2; twig dieback; 90% Live Crown
B12	Juglans cinerea / Butternut	23	Fair	Besserer Park; Located within 50m from property; Category 3; 100% Live Crown
B13	Juglans cinerea / Butternut	17	Fair	Besserer Park; Located within 50m from property;

<sup>1.</sup> DATA RELATED TO BUTTERNUT TREES WERE PROVIDE BY ANDREW BOYD, CONSULTING URBAN FORESTER WITH IFS ASSOCIATES INC.





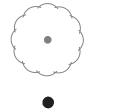
Stantec Consulting Ltd. 400 - 1331 Clyde Avenue Ottawa ON

# www.stantec.com

Copyright Reserved

Tel. 613.722.4420

The Contractor shall verify and be responsible for all dimensions. DO NOT scale the drawing - any errors or omissions shall be reported to The Copyrights to all designs and drawings are the property of Stantec. Reproduction or use for any purpose other than that



authorized by Stantec is forbidden.

EXISTING SIGNIFICANT TREE

CRITICAL ROOT ZONE

EXISTING VEGETATION

PROPOSED CONCRETE

PROPOSED RIVERSTONE

DETAILS 1 & 2/L101B

PROPERTY LINE

PROPOSED TEMPORARY TREE

PROTECTION FENCE, REFER TO

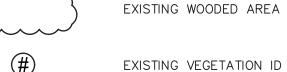
EXISTING TREE TO BE REMOVE

GROUPING TO BE REMOVED

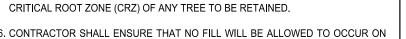
PROPOSED CONCRETE UNIT PAVERS

EXISTING TREE





TREES TO BE REMOVED AND LOCATED INSIDE BESSERER PARK SHALL ONLY BE CUT AT GRADE AND STUMP RETAINED. THIS WILL LIMIT DAMAGES TO THE



KEY PLAN

N.T.S.

ALL EXCAVATED MATERIAL, INCLUDING IMPORTED MATERIAL, MUST BE REMOVED IMMEDIATELY AND NOT PLACED ON GRASS OR NEAR TREES IN ORDER TO PREVENT ROOT DAMAGE, ACCIDENTAL HITTING OF ADJACENT TREES, AND TURF DAMAGE OUTSIDE OF WORK AREA.

B. CONTRACTOR SHALL MINIMIZE SOIL COMPACTION BY KEEPING OPERATION OF MACHINERY AND EQUIPMENT CONFINED TO DESIGNATED WORK AREA.

# 10. CONTRACTOR SHALL DEVELOP AN EMERGENCY RESPONSE PLAN.

1. CONTRACTOR SHALL AVOID SOIL CONTAMINATION AND FUTURE LIABILITY BY CONFINING THE OILING AND REFUELING OF MACHINERY AND EQUIPMENT TO DESIGNATED STAGING AREA.

12. NO FUEL IS TO BE STORED WITHIN THE CRITICAL ROOT ZONE (CRZ) OF ANY TREE AND EXHAUST FUMES FROM ALL EQUIPMENT MUST NOT BE DIRECTED TOWARDS ANY TREE'S CANOPY.

> REVISED SITE PLAN LZ IL 18.10.26 REVISED SITE PLAN ADDED BUTTERNUT TREE LOCATION REVISED SITE PLAN BD IL 16.10.19 ISSUED TO SITE PLAN CONTROL APPROVAL By Appd. YY.MM.DD Revision Dwn. Chkd. Dsgn. YY.MM.DD

### Permit-Seal



Client/Project

TC UNITED GROUP

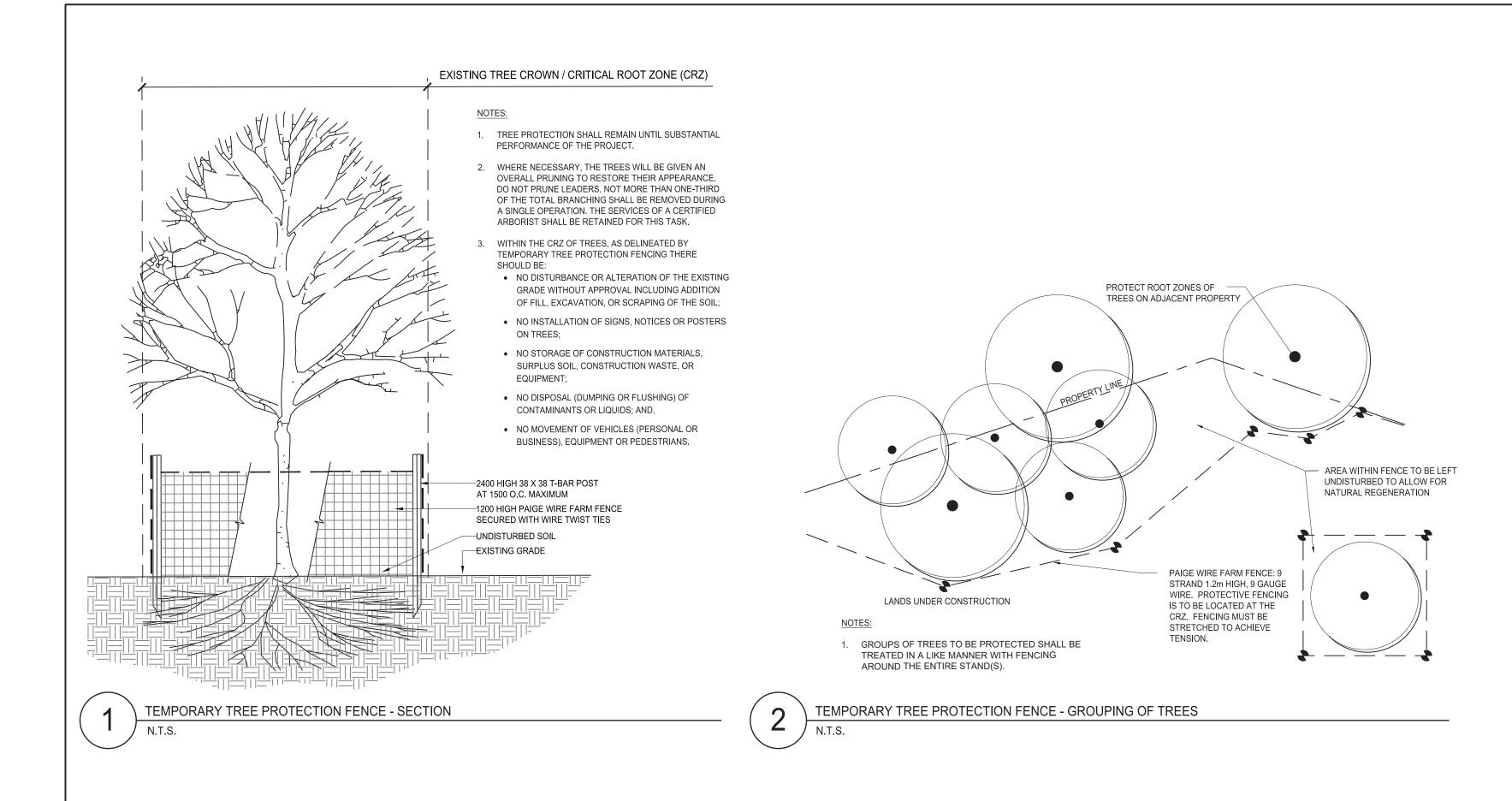
244 FOUNTAIN PLACE

OTTAWA, ON

TREE PRESERVATION PLAN

Project No. 160401234	Scale 0 1 1:100	3 5m
Drawing No.	Sheet	Revision
L101A	1of 3	5

ORIGINAL SHEET - ARCH D



Stanted

Stantec Consulting Ltd. 400 - 1331 Clyde Avenue Ottawa ON Tel. 613.722.4420 www.stantec.com

Copyright Reserved

The Contractor shall verify and be responsible for all dimensions. DO NOT scale the drawing - any errors or omissions shall be reported to Stantec without delay.

The Copyrights to all designs and drawings are the property of Stantec. Reproduction or use for any purpose other than that authorized by Stantec is forbidden.

Legend

5 REVISED SITE PLAN		GM	IL	19.10.11
4 REVISED SITE PLAN		LZ	IL	18.10.26
3 ADDED BUTTERNUT TREE LOCATION		IL	IL	17.06.23
2 REVISED SITE PLAN		IL	IL	17.01.23
1 ISSUED TO SITE PLAN CONTROL APPROVA	BD	IL	16.10.19	
Revision		Ву	Appd.	YY.MM.DD
File Name: 160401234-LB BD		IL	IL	16.08.24
	Dwn.	Chkd.	Dsgn.	YY.MM.DD

Permit-Seal



Client/Project
TC UNITED GROUP

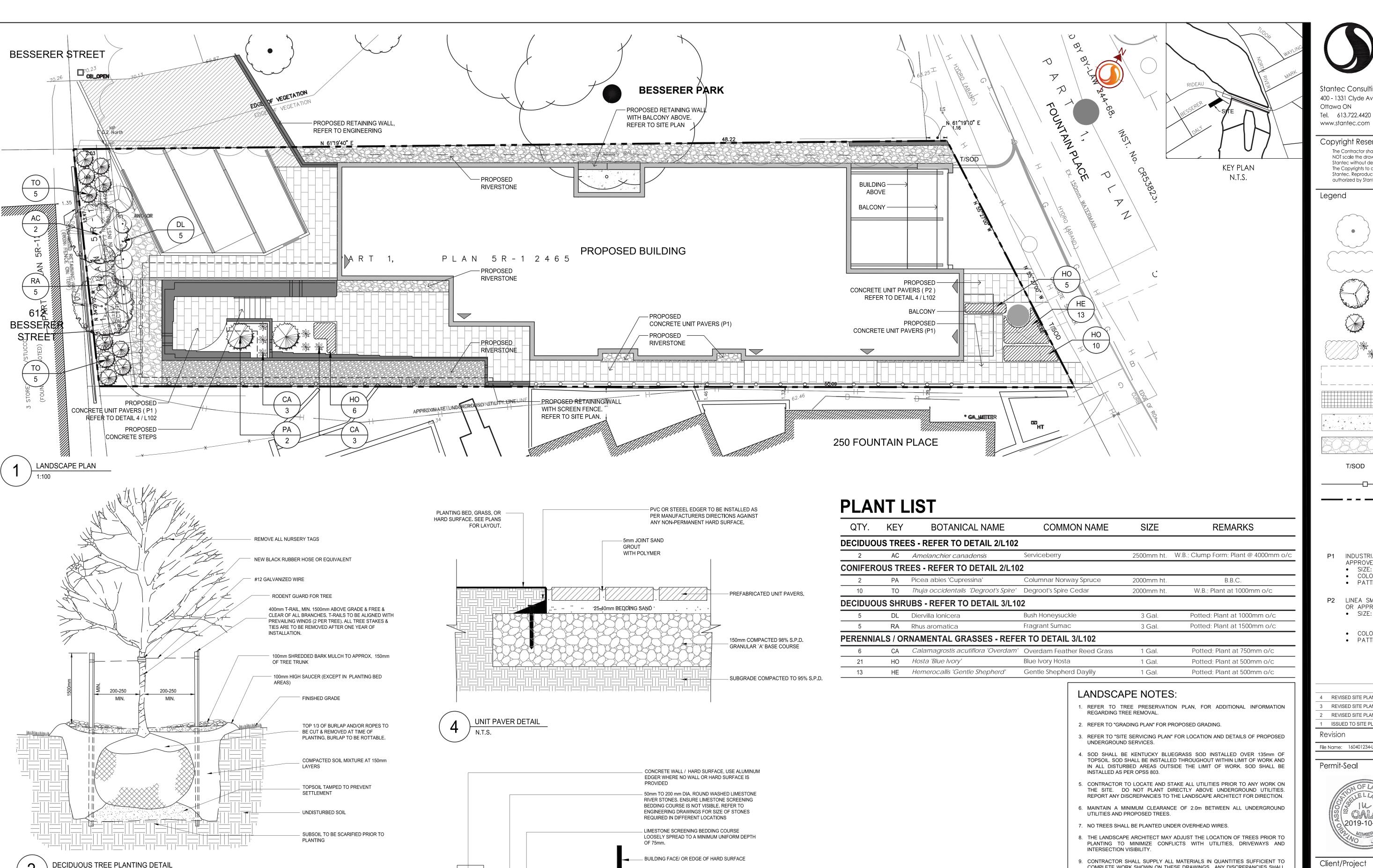
244 FOUNTAIN PLACE

OTTAWA, ON

Title

TREE PRESERVATION PLAN

Project No. 160401234	Scale 0 1	3 5m
Drawing No.	Sheet	Revision
L101B	2of 3	5



TERRATRACK WOVEN GEOTEXTILE #24-15 OR

- MINIMUM 150mm WELL COMPACTED GRANULAR "A"

NOTES: ROUND WASHED STONES SHALL BE FREE

FROM SAND CLAY AND OTHER DELETERIOUS

VOIDS. BEACHSTONES SHALL THEN BE LIGHTLY

COMPACTED TO EMBED INTO BEDDING COURSE.

FROM CRACKS AND FISSURES, AND SHALL BE FREE

ROUND WASHED STONES SHALL BE PLACED OVER THE

LIMESTONE SCREENING BEDDING COURSE SUCH THAT

AN OVERALL LEVEL APPEARANCE IS ACHIEVED WITHOUT

APPROVED EQUAL

BASE COURSE

RIVERSTONE DETAIL

WELL COMPACTED SUBGRADE

N.T.S.

ORIGINAL SHEET - ARCH D

SHRUB AND PERENNIAL PLANTING DETAIL

REMOVE ALL NURSERY TAGS

BED AREAS)

APPLICABLE

UNDISTURBED SOIL

SOIL MIXTURE (TRIPLE MIX)

FINISHED GRADE

BORE TO PREVIOUS EXISTING GRADE

100mm SHREDDED BARK MULCH

SHRUBS SHALL BEAR SAME RELATION TO FINISHED GRADE AS IT

100mm HIGH SAUCER (EXCEPT IN PLANTING

TOPSOIL TAMPED TO PREVENT SETTLEMENT

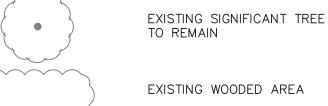
SUBSOIL SCARIFIED PRIOR TO PLANTING

POT TO BE CUT & REMOVED FROM ROOT BALL WHERE

Stantec Consulting Ltd. 400 - 1331 Clyde Avenue Ottawa ON Tel. 613.722.4420

#### Copyright Reserved

The Contractor shall verify and be responsible for all dimensions. DO NOT scale the drawing - any errors or omissions shall be reported to Stantec without delay The Copyrights to all designs and drawings are the property of Stantec. Reproduction or use for any purpose other than that authorized by Stantec is forbidden.








PROPOSED PERENNIALS AND ORNAMENTAL GRASSES

PROPOSED PLANTING BED



PROPOSED CONCRETE UNIT PAVERS REFER TO DETAIL 4/L102 PROPOSED CONCRETE

REFER TO ARCHITECTURAL DRAWINGS

PROPOSED RIVERSTONE REFER TO DETAIL 5/L102 T/SOD

TOPSOIL AND SOD PROPOSED BOARD ON BOARD WOODEN FENCE

PROPERTY LINE

- P1 INDUSTRIA POLISHED PAVERS BY TECHO-BLOC OR APPROVED EQUIVALENT
  - SIZE: 98mm X 150mm X 300mm COLOUR: BEIGE CREAM PATTERN: LINEAR GRID
- P2 LINEA SMALL RECTANGLE PAVERS BY TECHO-BLOC OR APPROVED EQUIVALENT • SIZE: 100mm X 100mm X 225mm 100mm X 100mm X 325mm
  - 100mm X 100mm X 425mm COLOUR: CHESTNUT BROWN PATTERN: LINEAR; PARALLEL TO BUILDING

4 REVISED SITE PLAN		GM	IL	19.10.11	
3 REVISED SITE PLAN		LZ	IL	18.10.26	
2 REVISED SITE PLAN		IL	IL	17.01.23	
1	ISSUED TO SITE PLAN CONTROL APPROVAL		BD	IL	16.10.19
Re	vision		Ву	Appd.	YY.MM.DD
File	Name: 160401234-LB	BD	IL	IL	16.08.24
		Dwn.	Chkd.	Dsgn.	YY.MM.DD

### Permit-Seal



Client/Project

COMPLETE WORK SHOWN ON THESE DRAWINGS. ANY DISCREPANCIES SHALL

10. DO NOT MAKE SUBSTITUTIONS OF MATERIALS, PRODUCTS OR QUANTITIES WITHOUT PRIOR WRITTEN PERMISSION OF THE LANDSCAPE ARCHITECT.

11. THE CONTRACTOR TO MAKE GOOD TO THE SATISFACTION OF THE LANDSCAPE

12. UPON THE COMPLETION OF WORK EACH DAY, REMOVE ALL DEBRIS, GARBAGE

13. ALL WORKMANSHIP AND MATERIALS (INCLUDING PLANTS) TO BE GUARANTEED FOR <u>ONE</u> FULL YEAR FOLLOWING FINAL ACCEPTANCE OF THE PROJECT.

14. THE CONTRACTOR SHALL REMOVE ALL T-BAR AND WOODEN TREE STAKES

15. AT THE TIME OF INSPECTION FOR ACCEPTANCE ALL TREE PITS SHALL BE CULTIVATED, FREE OR WEEDS, LEAVES, BROKEN BRANCHES AND DEBRIS.

AND SURPLUS MATERIALS FROM THE SITE. KEEP THE SITE CLEAN AND

BE REPORTED TO THE LANDSCAPE ARCHITECT FOR DIRECTION.

ARCHITECT ANY AREAS DAMAGED BY THE WORK.

PRIOR TO ASSUMPTION BY THE OWNER.

TC UNITED GROUP

244 FOUNTAIN PLACE

OTTAWA, ON

LANDSCAPE PLAN

Project No. 160401234	Scale 0 1 1:100	3 5m
Drawing No.	Sheet	Revision
L102	3of 3	4